

January 22, 2021

Michael Powers Client Company One Lincoln Centre 18W140 Butterfield Road, Suite 750 Oakbrook Terrace, Illinois 60181

**RE:** Phase I Environmental Site Assessment

Edgemont Assemblage Southwest of Bay Avenue and Day Street Moreno Valley, Riverside County, California 92553 V3 Project No.: 20758

Dear Mr. Powers:

V3 Companies (V3) has completed a Phase I *Environmental Site Assessment (ESA)* of the above-referenced Site. The results of this assessment are provided in the enclosed project report. This environmental assessment has been conducted under the guidance and protocols of the *American Society of Testing and Materials (ASTM) Standard Practice for Environmental Site Assessments: Phase I Environmental Site Assessment Process (Standard E1527-13)* and the U.S. EPA December 30, 2013 Standards and Practices for "All Appropriate Inquiries"; Final Rule (40 CFR Part 312).

V3 is providing this electronic version of the report for your review. If you have any questions regarding the findings provided in this document, please contact us at (630) 724-9200. V3 has enjoyed working with you on this project, and hopes to be of further service in the future.

Sincerely, V3 COMPANIES

Elaine Petkovsek, P.E. Project Manager

EP/vh/aa

Enclosure: Phase I Environmental Site Assessment Report

Petkovsik

# PHASE I ENVIRONMENTAL SITE ASSESSMENT



#### **PROJECT SITE:**

Edgemont Assemblage
Southwest of Bay Avenue and Day Street
18W140 Butterfield Road, Suite 750
Moreno Valley, Riverside County, California 92553

#### **PREPARED FOR:**

Client Company
One Lincoln Centre
Oakbrook Terrace, Illinois 60181

#### **PREPARED BY:**

V3 Companies 7325 Janes Avenue Woodridge, Illinois 60517 (630) 724-9200

January 22, 2021

V3 Project Number: 20758

# SIGNATURES OF ENVIRONMENTAL PROFESSIONALS THAT PERFORMED PHASE I ENVIRONMENTAL SITE ASSESSMENT

This Phase I Environmental Site Assessment report has been prepared by V3 Companies (V3), on behalf of the User, in general conformance with the scope and limitations of *American Society of Testing and Materials (ASTM) Standard Practice for Environmental Site Assessments: Phase I Environmental Site Assessment Process (Standard E1527-13)* and the U.S. EPA December 30, 2013 Standards and Practices for "All Appropriates Inquiries"; Final Rule (40 CFR Part 312), unless otherwise noted herein.

We declare that, to the best of our professional knowledge and belief, we meet the definition of *environmental professional* as defined in the "All Appropriate Inquiries", Final Rule (40 CFR 312.10), and have the required specific qualifications related to education, training, and experience. We have developed and performed all appropriate inquiry in general conformance with the standards and practices set forth in 40 CFR, Part 312.

Valerie Hofmann, CHMM, Project Scientist

Valer Hofmann

Elaine A. Petkovsek, P.E., Project Manager

## **TABLE OF CONTENTS**

1.0	<b>EXECUT</b>	IVE SUMMARY	1
	1.1 Re	ecognized Environmental Conditions	1
	1.2 Cd	ontrolled Recognized Environmental Conditions	2
	1.3 Hi	storical Recognized Environmental Conditions	2
	1.4 Id	entified Data Gaps	2
	1.5 Liı	miting Conditions or Deviations from Scope of Services	2
	1.7 AS	STM E 1527 Non-Scope Considerations	3
	1.8 Liı	mitations	3
2.0	INTROD	UCTION	3
	2.1 Sit	te Location and Legal Description	3
	2.2 Cu	urrent Use and Site Description	3
	2.3 Pu	urpose & Standards	4
	2.4 Sc	ope of Services	4
	2.5 As	ssumptions, Limitations & Exceptions	5
	2.6 Sp	pecial Terms and Conditions	5
	2.7 Us	ser Reliance	6
	2.8 De	efinitions and Acronyms	6
	2.9 Pu	ublished References	6
3.0	IISER PE	ROVIDED INFORMATION	7
4.0		OS REVIEW	
		ecords Pertaining to Physical Setting	
		ate and Federal Database Search	
	4.2.1		
	4.2.2		
		ocal Records	
		revious ESA and/or Site Investigation Reports	
		tle Records	
		storical Records ReviewRecords Reviewed	
	4.6.1		
	4.6.2		
	4.6.3	Past Use of the Adjoining Properties	
	4.7 V	apor Encroaciment Screen	. 14
5.0	SITE REC	CONNAISSANCE	. 14
	5.1 Liı	miting Conditions Regarding Methodology	. 15
	5.2 G	eneral Characteristics of Site Vicinity	. 15
	5.3 Ad	djoining Properties	. 15
	5.4 De	escription of Site, Site Structures, Roadways and Other Improvements	. 15
		te Utilities	
	5.6 Ha	azardous Substances and Petroleum Products	. 16
	5.7 Sc	olid Waste Storage and Disposal	. 16
	5.8 St	ormwater/Wastewater	. 16
		oor Drains or Sumps	
	5.10 St	orage Tanks	. 16

	5.11	Polychlorinated Biphenyls (PCBs)	16
	5.12	Pits, Ponds or Lagoons	17
	5.13	Other Conditions Observed	17
6.0	INTE	RVIEWS	17
	6.1	Interviews with User, Owners and Occupants	17
	6.2	Interviews with Federal, State and Local Government Officials	18
7.0	FIND	PINGS AND CONCLUSIONS	18
	7.1	Recognized Environmental Conditions	19
	7.2	Controlled Recognized Environmental Conditions	
	7.3	Historical Recognized Environmental Conditions	
	7.4	Identified Data Gaps	19
	7.5	Limiting Conditions or Deviations from Scope of Services	20
8.0	ASTI	M E1527 NON-SCOPE SERVICES	20

#### LIST OF FIGURES

Figure 1 - Site Location Map

Figure 2 – Surrounding Properties Map

Figure 3 – Site Details Map

#### LIST OF APPENDICES

• •	Qualifications of Environmental ProfessionalsSite Legal Description/Plat of Survey/Site Plan
• •	.Assumptions, Limitations & Exceptions
Appendix D	.User/Owner Questionnaires & Interview Documentation
Appendix E	.Regulatory Records Database Report
Appendix F	.Federal, State & Local Records
Appendix G	.Previous Reports
Appendix H	.Title Records
Appendix I	.Historical Records & Maps
Appendix J	.Vapor Encroachment Screening Document
Appendix K	Site Photographs
Appendix L	.Definitions & Acronyms

#### **LIST OF ACRONYMS**

AST	Abovograund Storago Tank			
ASTM	Aboveground Storage Tank			
ASTIVI	American Society for Testing and Materials			
	Activity and Use Limitations			
BFPP	Bona Fide Prospective Purchaser			
BGS	Below Ground Surface			
CERCLA	Comprehensive Environmental Response, Compensation and Liability Act			
CFR	Code of Federal Regulations			
CREC	Controlled Recognized Environmental Condition			
EPCRA	Emergency Planning and Community Right to Know Act			
ERNS	Emergency Response Notification System of Spills			
ESA	Environmental Site Assessment			
FOIA	Freedom of Information Act			
HREC	Historical Recognized Environmental Condition			
LLPs	Landowner Liability Protections			
NFA				
NFR	No Further Remediation			
NPDES	National Pollutant Discharge Elimination System			
NPL	National Priorities List (Superfund Sites)			
OSHA	OSHA Occupational Safety and Health Administration			
RCRA Resource Conservation and Recovery Act				
REC Recognized Environmental Condition				
SARA	Superfund Amendments and Reauthorization Act			
SPCC	Spill Prevention, Control and Countermeasures			
TRI	Toxic Release Inventory			
TSCA	Toxic Substances Control Act			
TSDF	Treatment, Storage or Disposal Facility			
USEPA	United States Environmental Protection Agency			
USGS	United States Geologic Survey			
UST	Underground Storage Tank			
VEC	Vapor Encroachment Condition			
VES	Vapor Encroachment Screen			
	1 '			

A list of definitions and acronyms pertinent to regulatory records database is provided in the EDR regulatory database record report in **Appendix E** and those pertinent to the AAI/ASTM ESA process are provided in **Appendix L**.

#### 1.0 EXECUTIVE SUMMARY

V3 Companies (V3) has completed a Phase I *Environmental Site Assessment (ESA)* of the Edgemont Assemblage located at sSouthwest of Bay Avenue and Day Street, Moreno Valley, California (Site). This *environmental site assessment* has been conducted under the guidance and protocols of the *American Society of Testing and Materials (ASTM) Standard Practice for Environmental Site Assessments: Phase I Environmental Site Assessment Process (Standard E1527-13) and the U.S. EPA December 30, 2013 Standards and Practices for "All Appropriate Inquiries"; Final Rule (40 CFR, Part 312).* 

V3 prepared this Executive Summary solely to provide a general overview. The Executive Summary omits a number of details, any one of which could be crucial to the proper application of this report. The full report should be reviewed for further information about findings, recommendations, and other concerns identified during this assessment.

#### **Site History and Description**

The 9.92-acre Site is referred to as the Edgemont Assemblage and consists of three lots: Kelly's Legacy, Bansal, and Sun. The Kelly's Legacy lot is on the east portion of the Site; the Bansal lot is on the west portion and bisects the Sun lot in a north/south direction. Information on each lot is summarized below.

#### Kelly's Legacy:

The lot was vacant land since at least 1938 to approximately 1949 when development began. Buildings with unknown use were on the lot from approximately 1949 to approximately 1978. The lot has been vacant land since approximately 1978 when the buildings were razed.

#### Bansal:

The lot was vacant land since at least 1938 to approximately 1959 and has since been used for residential purposes. The north portion of the lot is improved with seven, single-story residences and two freestanding automobile garages; the south portion is vacant land.

#### Sun:

The east and west portions of the Sun lot were used for residential purposes since at least 1938 to approximately 1994 when the residences were razed and has since been vacant land.

The Site is currently located in a residential area. The findings of this assessment are summarized below.

#### 1.1 Recognized Environmental Conditions

A Recognized Environmental Condition (REC) is defined by ASTM E1527-13 as "the presence or likely presence of any hazardous substances or petroleum products in, on, or at a property: (1) due to release to the environment; (2) under conditions indicative of a release to the environment; or (3) under conditions that pose a material threat of a future release to the environment. De minimis conditions are not recognized environmental conditions." (Italics denote terms with specific ASTM definitions).

This assessment has revealed no evidence of RECs in connection with the Site.

#### 1.2 Controlled Recognized Environmental Conditions

A Controlled Recognized Environmental Condition (CREC) is defined by ASTM E1527-13 as "a recognized environmental condition resulting from a past release of hazardous substances or petroleum products that has been addressed to the satisfaction of the applicable regulatory authority (for example, as evidenced by the issuance of a no further action letter or equivalent, or meeting risk-based criteria established by regulatory authority), with hazardous substances or petroleum products allowed to remain in place subject to the implementation of required controls (for example, property use restrictions, activity and use limitations, institutional controls, or engineering controls)."

This assessment has revealed no evidence of CRECs in connection with the Site.

#### 1.3 Historical Recognized Environmental Conditions

A Historical Recognized Environmental Condition (HREC) is defined by ASTM E 1527-13 as "a past release of any hazardous substances or petroleum products that has occurred in connection with the property and has been addressed to the satisfaction of the applicable regulatory authority or meeting unrestricted use criteria established by a regulatory authority, without subjecting the property to any required controls (for example property use restrictions, activity and use limitations, institutional controls, or engineering controls)" and is not considered a REC in connection with the past release at the time this Phase I ESA was conducted.

This assessment has revealed no evidence of HRECs in connection with the Site.

#### 1.4 Identified Data Gaps

Under the ASTM/AAI standards, if *data gaps* are identified during the ESA process, the *environmental professional must* comment on their significance and whether such gaps affect the overall findings. A *data gap* is defined by ASTM E1527-13 as "a lack of or inability to obtain information required this practice despite *good faith* efforts by the *environmental professional* to gather such information." A *data gap* is significant if other information and/or professional experience raises reasonable concerns involving the *data gap*.

The following significant data gaps were identified:

- The *User* did not complete the *User* Questionnaire inquiries required by 40 CFR 312.25, 312.28, 312.29, 312.30 and 312.31 as part of "*All Appropriate Inquires*" and in order to qualify for one of the *Landowner Liability Protections* under *CERLCA*.
- The Owner Questionnaires for Kelly's Legacy lot and the Bansal lot were not completed.

#### 1.5 Limiting Conditions or Deviations from Scope of Services

During the performance of this ESA, there were limiting conditions with site reconnaissance activities listed below:

 Access to the interior of the residences was not permitted; therefore, the interior of the residences was not viewed.

#### 1.6 ASTM E 1527 Non-Scope Considerations

The *User* did not elect to inquire into Non-Scope Considerations in connection with this practice and non-scope considerations are not required for appropriate inquiry as defined in this practice.

#### 1.7 Limitations

The findings, opinions and conclusions of this ESA are not scientific certainties, but rather, probabilities based on professional judgment concerning the significance of the data gathered during the course of the environmental investigation. V3 is not able to represent that the Site or adjoining land contains no hazardous waste, oil, or other latent conditions beyond that detected or observed by V3 during the ESA. The possibility always exists for contaminants to migrate through surface water, air, or groundwater. The ability to completely address the environmental risk associated with transport in these media is beyond the scope of this investigation.

#### 2.0 INTRODUCTION

V3 Companies (V3) performed a Phase I Environmental Site Assessment (*ESA*) of the Edgemont Assemblage located Southwest of Bay Avenue and Day Street in Moreno Valley, California (Site). The assessment was performed by the following *environmental professionals*: Ms. Valerie Hofmann, CHMM, Project Scientist, Ms. Elaine A. Petkovsek, P.E., Project Manager of V3, and Mr. Rick Darwicki, of AES Due Diligence, Inc. and representative of V3. The professional credentials of the project team are provided in **Appendix A**. A Site Location Map is provided as **Figure 1**, Surrounding Properties Map as **Figure 2** and a Site Details Map as **Figure 3**.

#### 2.1 Site Location and Legal Description

Site Name	Edgemont Assemblage			
Site Address / Location	Southwest of Bay Avenue and Day Street, Moreno Valley, California, 92553			
Township & Range	Section 10, Township 3S, Range 4W, of the San Bernardino, CA Meridian			
Legal Description See Appendix B for Site legal description.				
PIN #(s)	263-230-025	263-230-001	263-230-004	263-230-003

An ALTA/NSPS Land Title Survey prepared by Thienes Engineering, Inc., dated 12/30/2020, is included in **Appendix B**.

#### 2.2 Current Use and Site Description

Example 2 Ind and residential.  The 9.92-acre Site is referred to as the Edgemont Assemblage and consists of three lots: Kelly's Legacy, Bansal, and Sun. The Kelly's Legacy lot is on the east portion of the Site; the Bansal lot is on the west portion and bisects the Sun lot in a north/south direction. Kelly's Legacy and both Sun lots are vacant land with scattered trees. The north portion of the Bansal lot is improved with seven residences with two freestanding automobile garages, and landscaped areas; the south portion is vacant land. The Site is located in a residential area.	Current Occupants	The east portion of the Site is vacant land; and the west portion of the Site partially vacant
Kelly's Legacy, Bansal, and Sun. The Kelly's Legacy lot is on the east portion of the Site; the Bansal lot is on the west portion and bisects the Sun lot in a north/south direction. Kelly's Legacy and both Sun lots are vacant land with scattered trees. The north portion of the Bansal lot is improved with seven residences with two freestanding automobile garages, and landscaped areas; the south portion is vacant land. The Site is located in a residential	& Current Use	land and residential.
	Site Description	The 9.92-acre Site is referred to as the Edgemont Assemblage and consists of three lots: Kelly's Legacy, Bansal, and Sun. The Kelly's Legacy lot is on the east portion of the Site; the Bansal lot is on the west portion and bisects the Sun lot in a north/south direction. Kelly's Legacy and both Sun lots are vacant land with scattered trees. The north portion of the Bansal lot is improved with seven residences with two freestanding automobile garages, and landscaped areas; the south portion is vacant land. The Site is located in a residential

#### 2.3 Purpose & Standards

#### Purpose of the Phase I ESA

V3 understands that the *User* intends to purchase the Site. This Phase I ESA was conducted for the purpose of assessing the environmental condition of, and identifying *recognized environmental conditions* in connection with, the Site taking into account commonly known and *reasonably ascertainable* information. The Phase I ESA might also allow a *User* to satisfy one of the requirements related to qualifying as an innocent landowner, contiguous property owner, or *bona fide prospective purchaser*, relative to potential CERCLA liability.

#### **Applicable Standards**

The Phase I ESA process constitutes all appropriate inquiries into the previous ownership and uses of the property, consistent with good commercial or customary practice – as defined in 42 U.S.C §9601(35)(B), and provides defenses referred to as "landowner liability protections" ("LLPs").

Nationwide ESA procedures and protocols have been established relative to the content, performance, and documentation of the environmental assessment process. These procedures are defined in the standards identified below.

- American Society of Testing and Materials (ASTM) Standard Practice for Environmental Site Assessments: Phase I Environmental Site Assessment Process (Standard E1527-13).
- U.S. EPA December 30, 2013 Standards and Practices for "All Appropriate Inquiries"; Final Rule (40 CFR Part 312).

These standards are referred to throughout this report as "ASTM" and "AAI", respectively. The goal of the processes established in these standards is to identify recognized environmental conditions (RECs) in connection with the Site. RECs are defined by ASTM E1527-13 as "the presence or likely presence of any hazardous substances or petroleum products in, on, or at a property (1) due to any release to the environment; (2) under conditions indicative of a release to the environment; or (3) under conditions that pose a material threat of a future release to the environment. De minimis conditions are not recognized environmental conditions." (Italics denote terms with specific ASTM definitions). V3 has conducted and developed this ESA in general accordance with these standards.

ASTM defines *property* as "...the real *property* that is the subject of the *environmental site* assessment...". For purposes of this report, the term "Site" has the same meaning as *property*.

#### 2.4 Scope of Services

This ESA has been prepared and conducted under the guidance and protocols of the ASTM/AAI standards identified above, as set forth in the Service Agreement between V3 and Molto Properties Fund III, LLC Service Agreement dated November 3, 2020. In general, the evaluation process primarily consists of a review of historical and current records and information, a site visit, and an interview of informed individuals. V3 has conducted this assessment consistent with that level of care and skill that is standard to the industry. The ASTM standards are not intended to represent or replace the standard of care by which the adequacy of a given professional service must be judged.

#### Limiting Conditions or Deviations from Scope of Services

During the performance of this ESA, there were limiting conditions with site reconnaissance activities identified in **Section 5.1**.

#### **Non-ASTM Scope Considerations**

The ASTM standard specifically identifies the services listed in the table below as Non-Scope Considerations (i.e., not within the standard scope of work). As such, the evaluation of these factors is considered an additional service. Non-scope considerations requested by the User, to be performed in conjunction with this assessment, are identified below. The specific scope of work for any requested additional services performed is documented in **Section 8.0**.

Non-Scope Activities	Performed	Not Requested
Asbestos-Containing Building Materials		X
Radon		X
Wetlands		X
Regulatory Compliance		X
Industrial Hygiene		X
Ecological Resources		X
Indoor Air Quality		X
Lead-based Paint		X
Mold		X
Lead in Drinking Water		X
Cultural and Historic Resources		X
Health and Safety		X
Endangered Species		X
Biological Agents		X

#### 2.5 Assumptions, Limitations & Exceptions

Assumptions, Limitations and Exceptions are documented in Appendix C.

#### 2.6 Special Terms and Conditions

V3 is not affiliated with the borrower or any other parties to this transaction. This Phase I ESA report is intended to be used in its entirety. No portion of it may be deleted or used out of context without the written consent of V3. The information and opinions contained in this report are time-sensitive and represent our evaluation of the environmental Site conditions at the time the services were provided. This report was prepared for a limited use involving a single transaction, as set forth herein, and may not be used for any other purpose without the written consent of V3.

Both the ASTM and AAI standards identify certain individuals as having specific obligations related to completion of the ESA process, as noted below:

<u>User</u> - the party seeking to use Practice E 1527-13 to complete an *environmental site* assessment of the *property*. A *User* may include, without limitation, a potential purchaser of property, a potential tenant of property, an owner of property, a lender, or a property manager. The *User* has specific obligations for completing a successful application of the practice as outlined in *Section 6* of the *ASTM E1527-13* standard.

<u>Environmental Professional (EP)</u> — a person who possesses sufficient specific education, training, and experience necessary to exercise professional judgment or develop opinions and conclusions regarding conditions indicative of releases or threatened releases on, at, in, or to a property, sufficient to meet the objectives and performance factors specified in the ASTM standard.

The following table identifies the responsibilities of these individuals relative to the execution of the ESA. The *User* is identified later in this report, and information provided by this individual is included and identified within this ESA report.

AAI Component	User	EP
Inquiry		Х
Visual Inspections		Х
Interviews		Х
Reviews of Historical Sources		Х
Reviews of Government Records		Х
Search for Environmental Liens and Activity and Use Limitations (AULs)	Х	
Consider "specialized knowledge or Experience"	Х	
Consider relationship of purchase price to fair market value of property, if contaminated	Х	
Consider "commonly known" or "reasonably ascertainable" information	Х	Х
Consider "degree of obviousness of contamination"	Х	Х

#### 2.7 User Reliance

This report has been prepared on behalf of Client Company and Molto Properties, and may not be relied upon or disseminated to any third person or entity, other than a commercial financial institution or other lender providing financing for the acquisition or improvement of the Site, as of the date of this report. Use of this report by any third party or entity is expressly prohibited without the written authorization of Client Company and V3. As a condition precedent to such use, such third party or entity shall agree to be bound by the same contractual terms as those between V3 and Client Company, including those regarding indemnification and limitation of liability.

#### 2.8 Definitions and Acronyms

An abbreviated list of acronyms pertinent to the AAI/ASTM ESA process and pertinent to regulatory records precedes the Executive Summary herein and a comprehensive list of definitions and acronyms is provided in the regulatory records database report in **Appendix E** and in **Appendix L**.

#### 2.9 Published References

The following published documents are referenced in relationship to the execution of this ESA:

#### **ASTM Standards:**

E1527-13 Standard for Phase I Environmental Site Assessments

E2091 Guide for Use of Activity and Use Limitations, Including Institutional and Engineering Controls

E2600-15 Standard Guide for Vapor Encroachment Screening on Property Involved in Real Estate Transactions

#### Federal Statutes:

Comprehensive Environmental Response, Compensation, and Liability Act of 1980 ("CERCLA" or "Superfund"), as amended by Superfund Amendments and Reauthorization Act of 1986 ("SARA") and Small Business Liability Relief and Brownfields Revitalization Act of 2002 ("Brownfields Amendments"), 42 U.S.C. §9601 et seq.

Emergency Planning and Community Right-To-Know Act of 1986 ("EPCRA"), 42, U.S.C. §1101 et seq.

Freedom of Information Act, 5 U.S.C. §552, as amended by Public Law No. 104-231, 110 Stat. 3048

Resource Conservation and Recovery Act (also referred to as the Solid Waste Disposal Act), as amended ("RCRA"), 42 U.S.C §9601 et seq.

#### **USEPA Regulations:**

"All Appropriate Inquiries" Final Rule, 40 C.F.R. Part 312

Chapter 1 EPA, Subchapter J-Superfund, Emergency Planning, and Community Right-To-Know Programs, 40 C.F.R Parts 300-399

National Oil and Hazardous Substances Pollution Contingency Plan, 40 C.F.R. Part 300

#### Other Federal Regulations:

OSHA Hazardous Communication Regulation, 29 C.F.R. §1910.1200

Additional documents reviewed as part of this assessment are identified in the appropriate sections of this report.

#### 3.0 USER PROVIDED INFORMATION

Under the ASTM standard, the *User* is defined as "the party seeking to use Practice E1527 to complete an environmental site assessment of the *property*. A *User* may include, without limitation, a potential purchaser of *property*, a potential tenant of *property*, an *owner* of *property*, a lender, or a *property* manager."

In the context of this ESA, the *User* is Client Company. The ASTM standard specifies that the *User* is required to identify any special terms and conditions which must be agreed upon by the EP prior to the initiation of the ESA. In addition, the *User* must provide specific information to the EP during the performance of the ESA and is required to complete a questionnaire related to their individual knowledge of environmental issues at the Site.

The *User* did not return the questionnaire which represents a *significant data gap*. Any previous reports provided by the *User* are documented in **Section 4.4**. Other pertinent information obtained from the *User* is documented in appropriate sections of this report including **Section 6.1**.

#### 4.0 RECORDS REVIEW

#### 4.1 Records Pertaining to Physical Setting

A variety of data pertaining to the physical setting of the Site is provided in the "Geocheck" section of the Environmental Data Resources, Inc. (EDR) report dated 01/07/2021 in **Appendix E**. Additional data was obtained through observations made during the site visit and a review of maps and other published documents identified below. The physical setting of the Site is summarized as follows:

USGS Topographic Map	2012 Riverside East, CA, 7.5 Minute
<b>Property Elevation</b>	Approximately 1550 to 1560 feet above mean sea level (based on USGS Topographic Map)
Surface Topography	Relatively flat
<b>Regional Topography</b>	The regional topography appears to slope in a general northwesterly direction
	The Site consists of 9.92-acres and three lots: Kelly's Legacy, Bansal, and Sun. Kelly's Legacy and both Sun lots are vacant land with scattered trees. The north portion of the Bansal lot is improved with seven residences with two freestanding automobile garages, and landscaped areas; the south portion is vacant land. The Site is located in a residential area.

Regional/Local Geology: Based on a review of the USDA Soil Resource Conservation Service (SCS) and National Cooperative Soil Survey (NCSS) data obtained from the EDR Geocheck Physical Setting Source Map Findings Report, the predominant soil type(s) in the area of the Site is comprised of Monserate sandy loam, well drained soils, with slow infiltration rates. The AASHTO Group soil classification is silt-clay materials.

<u>Hydrogeology</u>: Based on regional topography and physical setting, inferred groundwater flow within the near surface sediments of the Site is assumed to follow topography and would likely flow to the northwest towards tributaries of the Santa Ana River. However, several groundwater studies conducted on a property approximately 0.3-miles to the south of the Site indicates groundwater flow towards the south. Refer to **Section 4.2** and **4.2.2** for more information.

#### 4.2 State and Federal Database Search

An ASTM radius search was performed by EDR regulatory database record search, which obtains updated environmental database information from *Standard Federal, State, and Tribal Environmental Record Sources and* supplemental federal, state, tribal, and local record sources. The following sections provide a summary of State and Federal regulatory record review related to the Site and nearby properties and notable EDR regulatory database listings. V3 determined that listed properties that are not discussed herein are not likely to impact the Site. The complete list of databases reviewed by EDR and a summary of their results are provided in EDR's report in **Appendix E**.

#### State and Federal Regulatory Record Review

The following table summarizes State and Federal agency regulatory record review. Pertinent information is incorporated into the appropriate sections below. The documentation received and reviewed is presented in **Appendix F**.

Agency	Requested	Received	Comment
California Environmental Protection Agency	Х	l X	Requested Superfund technical files for former March Air Force (MAF) Base located south of the Site.
US EPA Region 9	Х	Х	Records obtained online via US EPA and California EPA databases.

Records were not received via FOIA request prior to the issuance of this report, which represents a data gap; however, V3 obtained Superfund technical files and historical information for MAF Base online at the US EPA website at <a href="https://cumulis.epa.gov/supercpad/cursites/csitinfo.cfm?id=0902761">https://cumulis.epa.gov/supercpad/cursites/csitinfo.cfm?id=0902761</a>, and the California Department of Toxic Substances Control EnviroStor data portal website at <a href="https://www.envirostor.dtsc.ca.gov">www.envirostor.dtsc.ca.gov</a>. Based on review of these sources, the data gap is not significant.

Because of their large volume, only select copies of reports and documents obtained from the California Envirostor database for MAF are provided in **Appendix F**; copies of all reports may be viewed at the Envirostor website at <a href="https://www.envirostor.dtsc.ca.gov">www.envirostor.dtsc.ca.gov</a>. Refer to Section **4.2.2** for more information.

#### 4.2.1 Site

The Site was not listed in EDR's database report for Standard Federal, State, and Tribal Environmental records.

#### 4.2.2 Adjoining and Nearby Properties

V3 identified the following adjoining/nearby properties that have a potential to impact the Site.

Facility Name:	March Air Force Base				
Address:	22 CSG/CC, Riverside, CA 92518				
Distance/Direction:	Approximately 0.2-miles southwest and 0.5-mile	es south	of the Site.		
<b>Gradient:</b>	Down-gradient				
RCRA:	CA4570024527, Large Quantity Generator (LQG) of ignitable, corrosive, and reactive wastes; metals; methyl ethyl ketone; spent halogenated and nonhalogenated solvents; potassium cyanide; phenol & trichloroethane.	Status	Violations found 1984 to 1995. Dates achieved compliance: 1995 to 2000.		
SEMS/CERCLIS:	CA4570024527  Status Start Date: 11/21/1989 Currently on the Final NPL				
US INST CONTROLS /US ENG CONTROLS:	ROLS Record of Decision (ROD) Amendment: Contamination media: soil, soil gas, and groundwater.  Status Curre		Currently on Final NPL		
Comments:	March Air Force Base (MAFB) covers approximately 6,600 acres and is located immediately east of Interstate 215 (I-215) and south of Cactus Avenue. MAFB was established in 1918 as the Alessandro Aviation Field. Operations at the Base included: aircraft repair and maintenance; degreasing; drycleaning; engine testing/repair; fire training; aircraft refueling; domestic landfilling; machine shops; and paint/depainting. MAFB has historically generated the following hazardous wastes: petroleum, oil and lubricants, chlorinated and non-chlorinated solvents.  MAFB is participating in the Installation Restoration Program (IRP). Under this program, the Department of Defense (DOD) identifies, investigates, and remediates contamination from hazardous materials at IRP sites. Previous environmental reports obtained from Envirostor				

document 42 IRP sites located at the MAFB. The Base has been divided into five groups, referred to as operable units (OUs), that consist of the IRP sites.

Several environmental investigations were conducted since 1989 involving the collection of soil, soil gas, and groundwater samples for analysis of chemical of concern, including: volatile organic compounds (VOCs); petroleum hydrocarbons; polynuclear aromatic hydrocarbons (PNAs); PCBs; heavy metals; and dioxins. According to previous environmental reports, groundwater, soil, and soil gas have been impacted. Environmental investigation reports document groundwater flow to the south/southeast and plumes of groundwater contamination either remain on the MAFB or have migrated offsite to the east/south/southeast. Figures extracted from previous environmental reports showing the IRP sites, OUs, and groundwater contamination plumes are provided in **Appendix F**. Based on the information presented in the previous environmental reports, it is not apparent that impact has migrated onto the Site; therefore, this facility does not represent evidence of a REC in connection with the Site.

#### 4.3 Local Records

The following local agencies were contacted and databases reviewed with regard to pertinent information and potential environmental issues related to the Site or adjoining properties. Copies of applicable data and records of phone conversations (if any) are provided in **Appendix F** and summarized below.

<u>Riverside County Assessor</u>: Records included land size, PINs and associated addresses, and legal descriptions for each lot comprising the Site. Records for the Site are summarized below:

Lot	Land Size	PIN	Address
Kelly's Legacy	4.57-acres	263-230-025	No address
Sun (east portion)	2.29-acres	263-230-004	21917 Bay Avenue
Sun (west portion)	0.77-acres	263-230-001	21875 Bay Avenue
Bansal	2.29-acres	263-230-003	21891 Bay Avenue

<u>Riverside County Planning Department</u>: Records included permits for residence alterations, ventilation system, and electrical utilities for the Bansal lot, and electrical utilities for the west portion of the Sun lot. The building department did not have records of USTs, spills, releases or dumping for the Site. Records returned pose no environmental concern.

<u>Riverside County Fire Department</u>: The fire department did not have records of USTs, spills, releases or dumping for the Site. V3 was referred to the Riverside County – Department of Environmental Health for records.

<u>Riverside County Department of Environmental Health:</u> The health department did not have records of landfills/dumping, septic systems, wells, permits, spills, releases, complaints or violations for the site.

#### 4.4 Previous ESA and/or Site Investigation Reports

Previous environmental reports were not provided.

#### 4.5 Title Records

The *User* provided title commitment documents for each lot comprising the Site. V3 reviewed the documents relative to applicable site information including records related to environmental liens or activity and use limitations (AULs). The commitment documents are included in **Appendix H** and the pertinent information is provided below.

Kelly's Legacy lot Property Record, prepared by First American Title Insurance Company, dated 10/01/2020

Property Record	Comment
Current Title Holder	Kelly's Legacy LLC, a California limited liability company
Leases	Leases suggesting environmental concerns were not apparent.
<b>Environmental Liens</b>	Environmental Liens were not recorded.
Activity and Use Limitations (AULs)	Institutional/engineering controls were not recorded.

#### Sun lot Property Record, prepared by First American Title Insurance Company, dated 10/01/2020

Property Record	Comment
Current Title Holder	David Sun and Diana Sun, as Co-Trustees of the Declaration of Trust of David Sun and Diana Sun dated February 26, 1986
Leases	Leases suggesting environmental concerns were not apparent.
Environmental Liens	Environmental Liens were not recorded.
Activity and Use Limitations (AULs)	Institutional/engineering controls were not recorded.

#### Bansal lot Property Record, prepared by First American Title Insurance Company, dated 12/11/2020

Property Record	Comment
	Jagan N. Bansal and Madhu B. Bansal, or the Survivor of them, Trustees or Successor Trustees U/D/T March 11, 1998 FBO The Bansal Family
Leases	Leases suggesting environmental concerns were not apparent.
Environmental Liens	Environmental Liens were not recorded.
Activity and Use Limitations (AULs)	Institutional/engineering controls were not recorded.

No environmental concerns indicative of RECs were identified in the title commitment documents.

#### 4.6 Historical Records Review

#### 4.6.1 Records Reviewed

Multiple historic sources were reviewed to gain an understanding of the Site history, including standard ASTM E1527-13 historical sources. In accordance with the standard, those sources that were both reasonably ascertainable and available within project constraints, and/or that were judged likely to be useful for the purposes of this ESA, are listed on the following table. Copies of these documents are provided in **Appendix I** and other appendices, as appropriate.

Historical Document	Reasonably Ascertainable/ Available	Source/dates (if applicable)	Comments
Aerial Photographs	Yes	EDR (1938-2016)	Limited in usefulness due to scale/resolution Sections 4.6.2 and 4.6.3
Fire Insurance Maps	No	EDR (01/07/2021)	No map coverage
<b>Property Tax Files</b>	Yes	Riverside County Assessor	Section 4.3
Recorded Land Title Records	Yes	First American Title Insurance Company (Kelly's Legacy lot 10/01/2020) (Sun lot 10/01/2020) (Bansal lot 12/11/2020)	Section 4.5
<b>Topographic Maps</b>	Yes	EDR (1901-2012)	Sections 4.6.2 and 4.6.3
Local Street Directories	Yes	EDR (1973-2017)	Limited in usefulness due to no address listings for Kelly's Legacy lot Sections 4.6.2 and 4.6.3
<b>Regulatory Records</b>	Yes	EDR (01/07/2021)	Section 4.2
Interviews	Yes	Various	Section 6.0
Other Historical Data	Yes	N/A	Section 4.4

N/A – Not Applicable

#### 4.6.2 Past Use of the Site

Based on review of the available sources/records reviewed, historical uses of the Site are identified below:

YEAR(s)	SITE USE
1901	The Site is vacant land. An unnamed road traverses the Kelly's Legacy lot in a
	northwest/southeast direction.
	The unnamed road on the Kelly's Legacy lot is gone. Day Street and Bay Avenue are present. Kelly's Legacy lot is vacant land. The east portion of the Sun lot is improved with suspected
1938	residences on the north side and vacant land to the south; the west portion of the Sun lot is
	improved with a suspected residence. The Bansal lot is vacant land.
	Land disturbance is present on the north portion of the Kelly's Legacy lot with a mound of
1949	suspected construction debris, indicative of development; a building is on the northwest
	portion of the lot, the use is unknown. No significant changes are on the remaining lots.
	Two structures and suspected mounds of construction debris are on the north portion of the
	Kelly Legacy's lot. The buildings previously noted on the east portion of the Sun lot have been
1953-1976	razed and a new suspected residence has been constructed. The 1959 aerial photograph shows
1555-1570	residences on the north portion of the Bansal lot, and vehicular tracks extending onto the Site
	from the southern adjoining property. City Directories list resident names for the Bansal and
	Sun lots.
	The structures on the Kelly's Legacy lot have been razed and a mound of construction debris
1978	still present. No significant changes have occurred on the remaining portions of the Site. City
	Directories list resident names for the Bansal lot and the west Sun lot.
	The Kelly's Legacy lot is vacant land with no structures and no mounds of construction debris.
1985-1989	No significant changes have occurred on the remaining portions of the Site. City Directories list
	resident names for the Bansal lot and the west Sun lot.

1994-present	The Kelly's Legacy and Sun lots are vacant land with scattered trees. Increased residential
	development occurred on the Bansal lot. The vehicular tracks on the Site are less pronounced
	over the years and are no longer present in the 2016 aerial photograph. City Directories list
	resident names for the Bansal lot.

The reviewed historical information related to the Site indicates the following for each lot:

#### Kelly's Legacy:

The lot was vacant land since at least 1938 to approximately 1949 when development began. Mounds of suspect construction debris and buildings with unknown use were observed on the lot from approximately 1949 to approximately 1978. The lot has been vacant land since approximately 1978 when the debris was removed and buildings razed. The unknown use of Kelly's Legacy lot represents a data gap; however, no indications of apparent petroleum products, chemicals or deleterious materials were observed during the site visit and there were no reported releases on the lot. For these reasons, the unknown use of Kelly's Legacy lot from 1949 to approximately 1978 is not a significant gap.

#### Bansal:

The lot has been used for residential purposes since approximately 1959, prior to which was vacant land.

#### Sun:

The east and west portions of the lot were used for residential purposes since at least 1938 to approximately 1994 when the residences were razed and has since been vacant land.

Based on a review of the above references, the historical use and operations on the Site do not represent evidence of a REC.

#### 4.6.3 Past Use of the Adjoining Properties

Historical information associated with adjoining properties is summarized below:

YEAR(s)	ADJOINING PROPERTY USE		
North Adjoining	North Adjoining Property		
1901	The property is vacant land. Unnamed roads traverse the property.		
1938	Day Street and Bay Avenue are present. The northwest portion of the property is heavily wooded with dense vegetation. An unnamed road extends from Bay Avenue onto the northeast portion of the property. The remainder of the northeast portion of the property is vacant land with no apparent structures.		
1949-present	Residences and sections of vacant land with scattered trees are on the property. City Directories list resident names.		
South Adjoining	g Property		
1901	The property is vacant land. An unnamed road traverses the southern portion of the property.		
1938	Day Street and Bay Avenue are present. The property is vacant land with no structures.		
1949-1953	Residences are on the southeast portion of the property. The remainder of the property is vacant land.		
1959	The property to the southeast, past Day Street, appears as a parking lot. Vehicular tracks extend		
1959	onto the property from the Site. The remainder of the property remains unchanged.		
1967-present	The parking lot to the southeast, past Day Street, is gone and is vacant land. The vehicular		
1307-present	tracks are less pronounced over the years. The remainder of the property remains unchanged.		

East Adjoining Property			
1901	The property is vacant land. An unnamed road traverses the southern portion of the property.		
1938	Day Street and Bay Avenue are present. A residence is on the north portion of the property. The remaining portion of the property is vacant land.		
1949-present	Sherman Avenue is south of the property. Increased residential development occurs to the north. The south portion of the property remains vacant land. City Directories list resident names.		
<b>West Adjoining</b>	West Adjoining Property		
1901	The property is vacant land. An unnamed road traverses the southern portion of the property.		
1938-present	Residences are on the north portion of the property. The remainder of the property is vacant land with vehicular tracks. City Directories list resident names.		

Past use and operations on the adjoining properties do not represent evidence of a REC.

#### 4.7 Vapor Encroachment Screen

The ASTM standard requires consideration of potential sources of subsurface volatile chemical vapor encroachment at/onto the *property* is required by the ASTM standard when evaluating the potential for RECs in association with the property. A *vapor encroachment screen* (VES) has been conducted at the Site in general accordance with *ASTM E2600-15 Standard Guide for Vapor Encroachment Screening on Property Involved in Real Estate Transactions*.

The objective of a VES is to identify a vapor encroachment condition (VEC), which is defined as follows:

"...the presence or likely presence of COC (chemical of concern) vapors in the vadose zone of the target property (TP) caused by a release of vapors from contaminated soil and/ or groundwater either on or near the TP..."

Screening identified potential off-site sources of vapor encroachment from a CERS Hazardous Waste site located northwest of the Site, and the former March Air Force Reserve Base south of the Site. The EDR report lists the CERS description as household hazardous waste collection site. Based on distance and suspected chemical of concern, the potential for a VEC from the CERS site does not exist at the Site. Based on previous environmental investigations conducted on the March Air Force Base, no apparent evidence of contamination plumes migrated towards or onto the Site; therefore, a VEC does not exist on the Site. Refer to **Section 4.2.2** for more information. The VES is documented in the *Vapor Encroachment Screen* report in **Appendix J**.

#### 5.0 SITE RECONNAISSANCE

Mr. Rick Darwicki, of AES Due Diligence, Inc. and representative of V3 conducted a *site reconnaissance* on January 11, 2021. The purpose of the reconnaissance was to observe the Site for conditions that indicate potential environmental impact. Such conditions might include signs of stressed vegetation, stained soil, uncontrolled dumping, the presence of underground storage tanks, or indications of a release of hazardous wastes and/or regulated substance(s). The *site reconnaissance* included observations of adjoining properties from the Site or surrounding roads. Mr. Darwicki was unaccompanied during the field inspection. Photographic documentation of V3's field inspection is provided in **Appendix K**.

#### 5.1 Limiting Conditions Regarding Methodology

The following limiting conditions interfered with performance of site reconnaissance activities:

 Access to the interior of the residences was not permitted; therefore, the interior of the residences was not viewed.

#### 5.2 General Characteristics of Site Vicinity

The Site is located in a predominately residential area. See **Section 5.4** for more detailed information.

#### 5.3 Adjoining Properties

Observations of the adjoining properties were made from the Site and from public thoroughfares. The following operations were observed on the adjoining properties:

_	
North	Vacant lots and residential homes along Bay Avenue with posted addresses: 21850, 21852, 21818,
	21948, and 22020 Bay Avenue.
East	Residential home with posted address 22007 Bay Avenue; vacant land; and residential homes along
	Day Street with posted addresses: 13740, 13790, 13804, 13806 and 13808 Day Street.
South	Vacant lot and residential homes along Alessandro Avenue with posted addresses: 21024, 21894,
	21872, 21874, 21826, 21828, and 21882 Alessandro Avenue. Long narrow lots, mostly vacant on the
	northern half.
West	Vacant land with narrow access from Bay Avenue, followed by residential home with posted address
	21827 Bay Avenue.

Small quantities of fly dumping of domestic garbage and debris was observed, which represents a *de minimis* condition. No RECs were noted in connection with the Site.

#### 5.4 Description of Site, Site Structures, Roadways and Other Improvements

The 9.92-acre Site consists of three lots: Kelly's Legacy, Bansal, and Sun. The Kelly's Legacy lot is on the east portion of the Site; the Bansal lot is on the west portion and bisects the Sun lot in a north/south direction; therefore, the Sun lot is on both the east and west portions of the Site. Kelly's Legacy and both Sun lots are vacant land, with scattered trees and grassy and exposed soil ground surfaces. Vehicular tracks were observed on the soil ground surface on the east portion of the Sun lot. The north portion of the Bansal lot is improved with seven, single-story, approximately 1,100 to 3,700 square foot residential homes of wood frame construction; two automobile garages; and landscaped areas. An asphalt paved driveway extends south onto the Bansal lot from Bay Avenue. The south portion of the Bansal lot is vacant land with a grassy and exposed soil ground surface. The Site can be accessed to the south from Bay Avenue and to the west from Day Street. The Site is located in a residential area.

#### 5.5 Site Utilities

The following utility services are present at the Site:

Electricity	Moreno Valley Electric Utility
Natural Gas	The Gas Company
Heating/Cooling-	Window air conditioning units and presumed natural gas furnaces for the residences on the
HVAC	Bansal lot.
Fuel Oil	No
Propane	No
Potable Water	Municipal

Source	
Sewage Disposal	
System	Municipal

#### 5.6 Hazardous Substances and Petroleum Products

Based on observations during the site visit and evidence from interviews and records review, hazardous substances and petroleum products were not used, treated, stored, disposed of, or generated at the Site.

#### 5.7 Solid Waste Storage and Disposal

Solid waste, other than *de minimis* debris, was not observed. Small quantities of fly dumping of domestic garbage and broken concrete was observed on the east portion of the Site.

#### 5.8 Stormwater/Wastewater

Туре	Description	
Waste Water (other than sanitary)	Not generated on site.	
Stormwater	Stormwater runoff from the Site flows in a southerly direction. No environmental concerns were identified.	

#### 5.9 Floor Drains or Sumps

Floor drains or sumps were not observed.

#### 5.10 Storage Tanks

The likely presence of underground storage tanks (USTs), aboveground storage tanks (ASTs), or vent pipes, fill pipes or access ways indicating USTs was evaluated based on observations during the site visit and from interviews and records review.

Evidence of USTs and ASTs was not observed. Furthermore, UST or AST regulatory records were not found for the Site address (**See Section 4.2.1**).

#### 5.11 Polychlorinated Biphenyls (PCBs)

The presence of electrical or hydraulic equipment known to contain PCBs or likely to contain PCBs was evaluated based on observations during the site visit and from interviews and records review.

The following equipment that potentially contains PCBs was observed during V3's site visit and is tabulated below. Please note that this list is limited to common potential PCB sources observed during the Site visit, which include dielectric fluids used in electrical equipment such as transformers and capacitors, and is not intended to be a comprehensive list of potentially PCB-containing equipment. Dry transformers do not contain PCBs and are therefore are not listed.

Location	Equipment	PCB Labeling	Equipment Owner	Staining / Releases
Along Bay Avenue	Pole-mounted transformers	None observed	Moreno Valley Electric Utility	No

Prior to their federal ban in 1979, PCB compounds were widely used in various industrial and manufacturing applications due to their dielectric, lubricating, and fire-retardant properties. Transformers and PCB-containing equipment manufactured after July 1, 1979 are certified Non-PCB by the manufacturer as required by the US EPA. Under US EPA rules, mineral oil transformers manufactured prior to July 1, 1979 that have not been tested are classified as "PCB-contaminated transformers." If a transformer or PCB-containing equipment is unlabeled and manufactured prior to July 1, 1979, it is assumed to be PCB containing until tested and determined to be otherwise.

#### 5.12 Pits, Ponds or Lagoons

Pits, ponds or lagoons were not observed on the Site.

#### 5.13 Other Conditions Observed

Other conditions of concern based on observations during site reconnaissance of the Site are noted and described below, as warranted.

Visual and/or Physical Observations	Yes	No	Comment
Odors- Strong, Pungent, or Noxious		Х	
Pools of Liquid or Standing Surface Water		Х	
Drums		Х	
Hazardous Substance and Petroleum Product Containers with unidentified uses		Х	
Unidentified Substance Containers		Χ	
Stains or Corrosion		Χ	
Stressed Vegetation		Χ	
Wells		Х	No on-site wells were listed on the EDR Geocheck map. No wells were observed while onsite.
Natural Gas Pipelines		Х	
Oil Pipelines		Х	
Raw Materials		Х	

#### 6.0 INTERVIEWS

The objective of interviews is to obtain information indicating RECs in connection with the Site.

#### 6.1 Interviews with User, Owners and Occupants

The following *users*, owners, and occupants were interviewed. Relevant information obtained is incorporated in the report and in **Appendix D**.

Interviewee	Company / Entity Name	Representative Name	Comments / Documented Information
User	Molto Properties Fund III LLC	N/A	User Questionnaire Was not completed, which represents a significant data gap.

	Kelly's Legacy	N/A	The Owner Questionnaire was not completed, which represents a significant data gap due to the unknown use of the onsite structures between 1949 and 1978.	
Site Owners	Sun	Thomas P. Harris	Refer to <b>Appendix D</b> for Owner Questionnaire.	
	Bansal	N/A	The Owner Questionnaire was not completed, which represents a significant data gap since the interior of the residence could not be observed.	
Site Occupants	Kelly's Legacy	N/A	The lot is vacant.	
	Sun	N/A	The lot is vacant.	
	Bansal Residents	N/A	Interviews not warranted based on information provided by other sources.	
Past Site Owners	N/A	N/A	Interviews not warranted based on information provided by other sources.	
Past Site Occupants	N/A	N/A	Interviews not warranted based on information provided by other sources.	
Adjoining Property Owner or Occupant	N/A	N/A	Interviews not warranted based on	

N/A - Not Applicable

#### 6.2 Interviews with Federal, State and Local Government Officials

The following government officials were interviewed as part of this assessment. Relevant information obtained from these individuals is included in **Appendix D** and/or is documented in other sections herein or below in this section.

Title	Name	Agency	Documented Information
Federal Government Officials	Charnjit Bhullar		Email sent on 12/21/2020 requesting information for March Air Force (MAF) Base. No response has been received to date.
	David Yogi	US EPA Superfund Division	Voicemail left on 01/07 2021 requesting information for MAF. Mr. Yogi referred V3 to Mr. Bhullar.
	Harold Ball		Email sent on 12/21/2020 requesting information for MAF. Mr. Ball did not have information regarding the Site.

#### 7.0 FINDINGS AND CONCLUSIONS

V3 has performed a Phase I ESA in conformance with the scope and limitations of ASTM Practice E1527-13 of the Edgemont Assemblage located at Southwest of Bay Avenue and Day Street, Moreno Valley, California. Exceptions to, or deletions from this practice are described in **Section 7.5** of this report.

The findings and conclusions of this assessment have revealed no evidence of RECs, CRECs, or HRECs in connection with the Site.

#### 7.1 Recognized Environmental Conditions

A Recognized Environmental Condition (REC) is defined by ASTM E1527-13 as "the presence or likely presence of any hazardous substances or petroleum products in, on, or at a property: (1) due to release to the environment; (2) under conditions indicative of a release to the environment; or (3) under conditions that pose a material threat of a future release to the environment. De minimis conditions are not recognized environmental conditions." (Italics denote terms with specific ASTM definitions).

This assessment has revealed no evidence of RECs in connection with the Site.

#### 7.2 Controlled Recognized Environmental Conditions

A Controlled Recognized Environmental Condition (CREC) is defined by ASTM E1527-13 as "a recognized environmental condition resulting from a past release of hazardous substances or petroleum products that has been addressed to the satisfaction of the applicable regulatory authority (for example, as evidenced by the issuance of a no further action letter or equivalent, or meeting risk-based criteria established by regulatory authority), with hazardous substances or petroleum products allowed to remain in place subject to the implementation of required controls (for example, property use restrictions, activity and use limitations, institutional controls, or engineering controls)."

This assessment has revealed no evidence of CRECs in connection with the Site.

#### 7.3 Historical Recognized Environmental Conditions

A Historical Recognized Environmental Condition (HREC) is defined by ASTM E 1527-13 as "a past release of any hazardous substances or petroleum products that has occurred in connection with the property and has been addressed to the satisfaction of the applicable regulatory authority or meeting unrestricted use criteria established by a regulatory authority, without subjecting the property to any required controls (for example property use restrictions, activity and use limitations, institutional controls, or engineering controls)" and is not considered a REC in connection with the past release at the time this Phase I ESA was conducted.

This assessment has revealed no evidence of HRECs in connection with the Site.

#### 7.4 Identified Data Gaps

Under the ASTM/AAI standards, if *data gaps* are identified during the ESA process, the *environmental professional* (EP) must comment on their significance and whether such gaps affect the overall findings. A *data gap* is defined by ASTM E1527-13 as "a lack of or inability to obtain information required this practice despite *good faith* efforts by the *environmental professional* to gather such information." A *data gap* is significant if other information and/or professional experience raises reasonable concerns involving the *data gap*.

Identified significant data gaps:

- The User did not complete the User Questionnaire inquiries required by 40 CFR 312.25, 312.28, 312.29, 312.30 and 312.31 as part of "All Appropriate Inquires" and in order to qualify for one of the Landowner Liability Protections under CERLCA.
- The Owner Questionnaires for Kelly's Legacy lot and the Bansal lot were not completed.


#### 7.5 Limiting Conditions or Deviations from Scope of Services

During the performance of this ESA, there were limiting conditions with site reconnaissance activities listed below:

• Access to the interior of the residences was not permitted; therefore, the interior of the residences was not viewed.

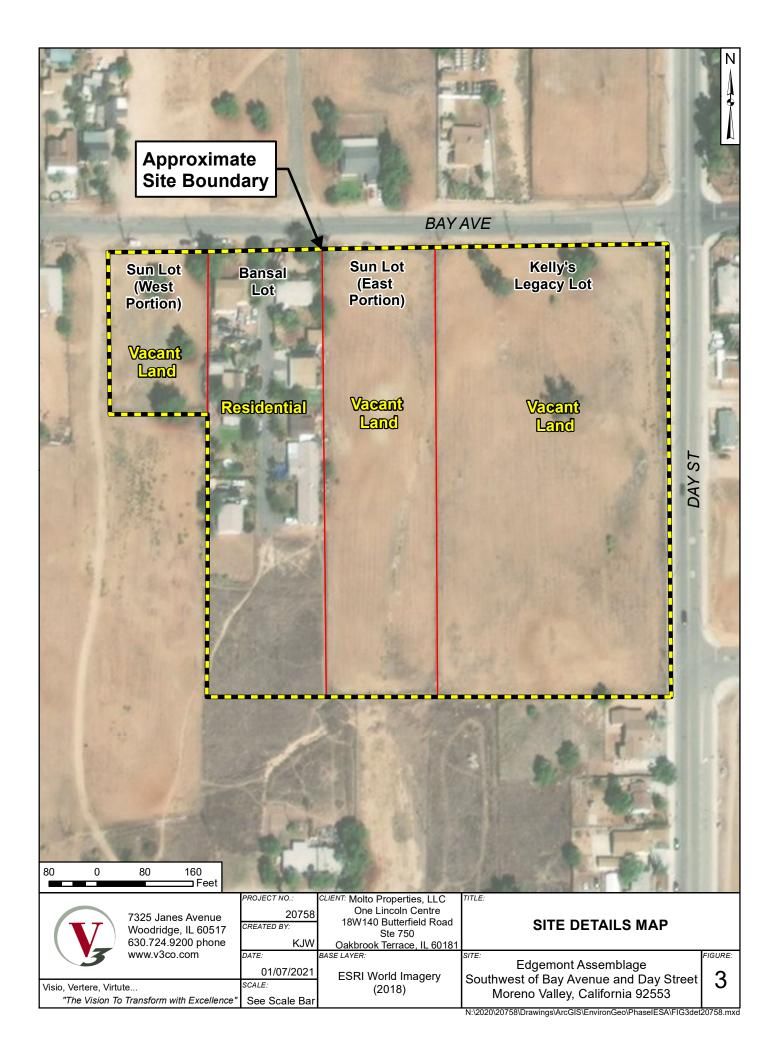
#### 8.0 ASTM E1527 NON-SCOPE SERVICES

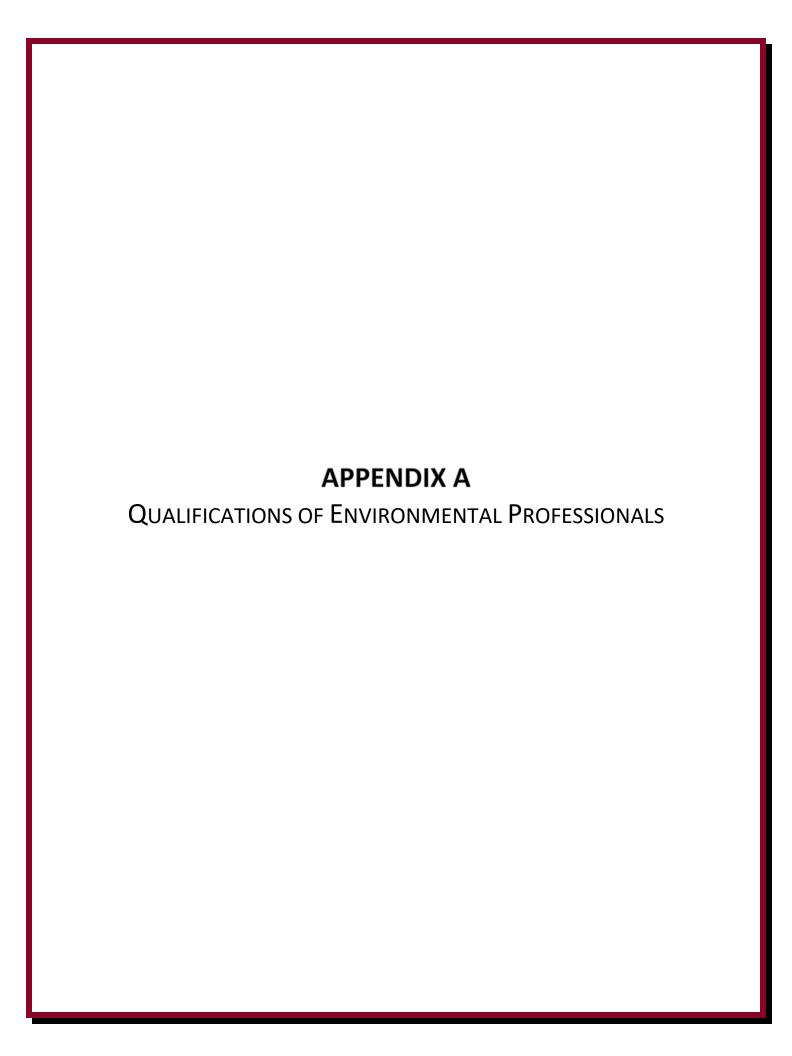
Issues such as asbestos, radon, lead-based paint, lead in drinking water, wetlands, regulatory compliance, cultural and historic resources, industrial hygiene, health and safety, ecological resources, endangered species, indoor air quality and high voltage power lines are beyond the scope of ASTM E 1527. Such services are considered additional services and have <u>not</u> been investigated in this assessment.











# VALERIE HOFMANN, CHMM

PROJECT SCIENTIST



water standards. water contaminants and ensuring compliance with the US EPA's primary drinking quality evaluations at facilities. Valerie is also V3's expert for sampling drinking Act compliance, Superfund Amendments and Reauthorization Act and indoor air water quality evaluation, Emergency Planning and Community Right-to-Know site assessments, underground storage tank removal and remediation, drinking compliance-related tasks. She specializes in Phase I site assessments, Phase II consulting services in Phase I and II site assessments, remediation and Valerie is a Project Scientist with experience in providing environmental



Theodore Street Corridor

Crawford Generating Station, 39 redevelopment activities. that may impact construction and and current uses of surrounding sites offsite sources by reviewing historical potential environmental concerns from Phase I is complete. Valerie evaluated future construction funding once the tax funds and the City will apply for l engineering is utilizing motor fuel traffic signals along the corridor. Phase turn lane as well as two additional turn lane. The project will add a center crashes due to the lack of a center roadway experiences a number of widening. Currently this segment of I engineering of the one-mile roadway Illinois | Project Scientist for the Phase Improvements, City of Joliet – Joliet,

groundwater has been remediated. conducted and impact to soil and I ESA, several site investigations were due diligence efforts from the Phase Based on the thoroughness of the soil and groundwater contamination. that assisted in the identification of operations and from surrounding sites concerns from historical onsite identified potential environmental Sanitary and Ship Canal. Valerie on the north side of the Chicago former coal-fired power plant located environmental services for a 70-acre, Scientist providing Phase I preliminary North LLC - Chicago, Illinois | Project

## County Division of Transportation 143rd Street Phase I Study, Will

offsite sources by reviewing historical potential environmental concerns from hydraulic studies. Valerie evaluated involvement and the preparation of environmental coordination, public assessment, a location drainage study, crash studies, wetland delineation and report, alternate geometrics studies, preparation of a project development median. Project included the facility with a continuous mountable lane rural facility to a four-lane urban -owt a morf teet from a tworeconstruction of approximately 3.5 engineering services for the Scientist providing Phase I preliminary - Homer Glen, Illinois | Project

improvements. Valerie evaluated street parking and traffic control improvements, new bike lanes, new include full curb replacement, sidewalk along Forest Boulevard. Project this one-mile roadway reconstruction preliminary engineering services for | Project Scientist providing Phase | of Transportation – Park Forest, Illinois Phase I Study, Cook County Division Forest Boulevard Improvements

and current uses of surrounding sites.

redevelopment activities.

that may impact construction and and current uses of surrounding sites

offsite sources by reviewing historical

potential environmental concerns from

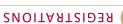
YEARS OF EXPERIENCE



**EDUCATION** 

V3: 3 | Total: 15


Champaign Science, University of Illinois Urbana-Resources and Environmental Bachelor of Science in Natural





Manager: #17334 Certified Hazardous Materials

## CONTINUING EDUCATION



Stormwater Trends & Issues

## VALERIE HOFMANN, CHMM

#### PROJECT SCIENTIST



### Various Environmental Projects, Hygieneering, Inc. – Willowbrook,

*Illinois* | Senior Environmental Consultant responsible for design and execution of projects involving Phase I and II site assessments, leaking underground storage tank sites and site remediation, drinking water evaluations, Emergency Planning and Community Right-to-Know Act Tier I/ Tier II reporting and indoor air quality assessments for commercial and industrial properties. Valerie managed projects, client communications, employee and subcontractor oversite, fieldwork, interpretation of project results, technical report writing and budgetary analysis.\*

# Various Phase I & Phase II Assessments, Environmental Protection Industries – South Holland,

Illinois | Project Manager conducting Phase I and II environmental site assessments and assisting with closure of leaking underground storage tank sites, as well as all reports affiliated with such projects.\*

#### **Leaking Underground Storage Tanks**

- Illinois | Project Scientist assisting with remediation of contaminated soil and groundwater from leaking underground storage tanks at residential, commercial and industrial facilities. Responsibilities include oversight of underground storage tank removal, remediation of impacted soils and groundwater from leaking underground storage tank. Valerie interfaces with regulatory agencies on a local and state level for tank removal and closure of leaking underground storage tank incidents.

#### **Environmental Site Assessments for Property Transactions – Illinois,**

Indiana, Iowa, Minnesota, Nebraska, Wisconsin | Project Scientist responsible for performing more than 100 Phase I Environmental Site Assessments in accordance to the ASTM E 1527-13 Standard. Valerie qualifies as an Environmental Professional per the federal All Appropriate Inquiry rule (40 CFR Part 312.10(b)) and is responsible for all aspects of Phase I investigations. She has performed site assessments on properties ranging from agricultural farmland, commercial, educational, city-owned, industrial, and manufacturing facilities in various states in the Midwest region as well as multi-site portfolio transactions and local municipal DOTs. Representative clients include:

- McDonalds USA
- BMO Harris Bank
- Molto Properties, LLC
- Sears Holdings Management Corp.
- Molto Properties, LLC
- Central Steel & Wire Company
- Sterling Bay
- Ryan Companies
- Metropolitan Water Reclamation District
- Ozinga Brothers, Inc.
- John Hancock Real Estate
- Joliet Township School District 204
- University of Illinois at Chicago
- Rush University Medical Center
- North Palos School District 117
- Weaver Consultants
- South Chicago Packing
- Jones Lang LaSalle

# **Emergency Planning & Community Right-to-Know Act Compliance**

Projects – Illinois, Iowa, Utah, | Project Scientist providing Phase I ESA nonscope environmental, health and safety services. Valerie conducts site visits and chemical inventories to complete Section 302 Notices, Section 311 and Section 312 as well as TRI in accordance to the Emergency Planning and Community Right-to-Know Act. She has provided compliance services at industrial facilities in various states in the Midwest region as well as multisite portfolios.

Various Phase II & III Environmental Site Assessments – Illinois | Project Scientist assisting with redevelopment of properties that have multiple environmental issues. Valerie performs subsurface investigations involving the collection of soil and groundwater to evaluate contaminated sites for property transactions, redevelopment and remediation.

# ELAINE A PETKOVSEK, P.E.

PROJECT MANAGER



closure on a variety of projects. to approve work plans, set appropriate risk-based clean-up criteria and attain successfully worked and negotiated with municipal, state and federal agencies a variety of brownfield and leaking underground storage tank sites. She has and successful closure of projects to attain no further remediation letters for assessments, soil and groundwater remediation design and implementation in a variety of environmental areas including Phase I and II environmental site experience in the field of environmental engineering. She has extensive expertise Elaine is a Project Manager with consulting, project management and technical



- Westmont & Morton Grove, Illinois Kensington Development Partners Shopping Center Redevelopments,

for potential lessors. environmental summaries and updates closure documentation. She provided remediation coordination and I and II environmental assessments, for two properties including Phase all aspects of environmental closure Elaine coordinated and conducted former gas stations and dry cleaners. malls with impacts associated with closure of two suburban shopping | Project Engineer for environmental

- Cicero, Illinois | Project Engineer for Property, Meridian Rail Products Corp. Remediation of Former Industrial

successfully transferred. potential buyers until the property was environmental documentation to the remediation and also provided She coordinated and documented remediate petroleum saturated soils. ot nelq e beqoleveb bne tnemssesse conducted a limited environmental the site. Using this information, she evaluate the environmental status of 40 documents spanning 20 years to compiled and reviewed more than vacant industrial property. Elaine positioning and sale of a 32-acre and remediation planning for the review, environmental assessment environmental consulting, document

> development and report review all set-up, client coordination, template properties. Work included project while coordinating the remaining five I environmental site assessments states. Elaine conducted three Phase eight active retail properties in three for the expedited assessment of Ohio | Project Manager and Assessor Management Corp. – Indiana, lowa & Phase I ESA Portfolio, Sears Holdings

for environmental assessment, LLC - Chicago, Illinois | Project Engineer Crawford Generating Station, 39 North

within a four week time frame.

provided updates to the project team. environmental site investigation and debris sampling, conducted a Phase I coordinated and conducted demolition developed remediation specifications, remediation program reporting, action plan and also performed site objectives report and remediation supplemental investigation, remedial the IEPA, planned and coordinated a investigation report. She worked with and authored the comprehensive site analysis plan, coordinated field work Elaine developed the sampling and plant for future redevelopment. of a 70-acre, former coal-fired power remediation and regulatory closure

YEARS OF EXPERIENCE

V3: 3 | Total: 39

**EDUCATION** 

Cleveland State University Bachelor of Science, Civil Engineering,

CONTINUING EDUCATION



■ 40-Hour HAZWOPER :AHSO

■ 8-Hour Supervisor Certification

REGISTRATIONS

Z002 '642450-Z90# 'siouilli • Professional Engineer:

**∠**007 'T∠\$ZZ# '0!YO ■

**ASSOCIATIONS** 

Society of Women Engineers Professionals Illinois Association of Environmental

## ELAINE A PETKOVSEK, P.E.

#### PROJECT MANAGER



Portfolio Management, DeNovo Constructors, Inc. – *Nationwide* |

Senior Project Manager responsible for all aspects of environmental liability associated with a portfolio of 16 former industrial properties located across ten states. Elaine was responsible for organizing and reviewing existing environmental and contract documents and developing plans, cost estimates and schedules for each site. She negotiated with state agencies, developed soil and groundwater remediation plans and coordinating resources within DeNovo to conduct remediation activities.\*

**Various Projects, Chicago Housing Authority –** *Chicago, Illinois* | Senior Project Manager for multiple projects for Chicago Housing Authority. Elaine conducted and coordinated environmental investigations and enrolled multiple sites in the IEPA SRP for closure. She developed soil management plans, coordinated remediation oversight, negotiated quantities and scope with contractors and conducted closure reporting to achieve no further remediation letters for the Sites. Elaine also conducted U.S. Department of Housing and Urban Development NEPA reviews, noise studies and provided OSHA training to construction workers for contaminated construction sites.\*

Various Projects, Chicago Public Schools – Chicago, Illinois | Senior Project Manager for environmental project for more than 200 public and charter schools including Phase I and II environmental site assessments, underground storage tank removals, remediation oversight, hazardous materials surveys and removals, and closure documentation.\* **Leaking Underground Storage Tanks** | Project Engineer assisting with remediation of contaminated soil and groundwater from leaking underground storage tanks at residential, commercial and industrial facilities. Responsibilities include oversight of underground storage tank removal, remediation of impacted soils and groundwater from leaking underground storage tanks. Elaine interfaces with regulatory agencies on a local and state level for tank removal and closure of leaking underground storage tank incidents.

**Site Characterization, Risk Assessment & Remediation** | Project Engineer responsible for developing, coordinating and performing environmental site investigations. Elaine also performs risk assessments, remedial design and implementation, and site closure under state and federal regulatory programs. Plans and completes site characterizations using soil borings, monitoring wells, soil-gas testing and slug and pump testing. She analyze resulting data, develops remediation plans and specifications to address contaminated soil and groundwater and supervises remedial actions that include the removal of underground storage tanks, installation of engineered barriers, in-situ chemical oxidation and dig-and-haul remediation. She conducts site closure under state and federal programs including Illinois' Leaking Underground Storage Tank Program, Illinois' Site Remediation Program, and EPA's PCBs cleanup program.

Various Phase I & II Environmental Site Assessments | Elaine utilizes her extensive knowledge of American Society for Testing Materials standards to conducting Phase I and II environmental site assessments (ESAs). She has conducted and reviewed more than 200 Phase I ESAs and provides consulting to clients concerning recognized environmental conditions. Elaine handles environmental issues associated with property transfers and assists clients with problem solving for challenging sites, as well as multi-site portfolio transactions. In addition, she performs subsurface investigations involving the collection of soil, groundwater and soil gas samples to evaluate contaminated sites for property transactions, redevelopment and remediation.

# Barrie Park Manufactured Gas Plant Remediation, Commonwealth

**Edison –** *Oak Park, Illinois* | Project Engineer for air monitoring and confirmation sampling services. This former manufactured gas plant site was located in a densely populated residential neighborhood and required full time monitoring of the perimeter of the site and along the rail siding. All work and results needed careful documentation and public presentations of the methods used and the results. Elaine managed a team of eight project professionals to provide air monitoring 24 hours per day, seven days per week to provide real-time and time-integrated air monitoring.\*

Various Projects, Environmental **Design International, Inc.** – *Chicago,* 

*Illinois* | Section Manager and Senior Environmental Engineer responsible for developing and managing a staff of ten employees. Elaine conducted and provided quality assurance for environmental site assessments on commercial and industrial properties as well as permitting and coordinating underground storage tank removals and leaking underground storage tank closures. Projects included remediation of contaminated soil and closure using risk based analysis and pathway exclusion as well as including drainage studies, pollution prevention evaluations and preparation of environmental overviews for an airport master plan.\*

# KEITH OSWALD, P.E.

## TECHNICAL DIRECTOR OF ENVIRONMENT & GEOSCIENCES

and leads multi-disciplinary project teams. and policy, maintains productive relationships with the regulatory community, environmental issues. Keith has a strong understanding of applicable regulations Keith develops innovative, practical and cost-effective solutions for challenging and natural resources. As a trusted advisor to public and private sector clients, related to the environmental impairment of land and water, land use, reuse resource management. Keith's professional focus is resolving complex issues expertise is in civil and environmental engineering, hydrogeology and natural Keith is the Technical Director of V3's geo-environmental practice area. His



Environmental Due Diligence | Principal Consultant and Project Manager for

intrusion risks. Representative transactions include: materials, lead-based paint, PCBs, universal wastes and indoor air-quality/vapor of soil, sediments, wastes, soil gas and groundwater, as well as asbestos-containing desktop evaluations and document reviews. Keith directs investigation programs Phase I and Phase II environmental site assessments, remedial cost estimation, and communicates solutions to lenders and investors. His experience includes management alternatives, supports negotiation of purchase and sale agreements, projects. As a trusted advisor, Keith outlines liabilities, financial risks and risk redevelopment, real estate transfer, mergers and acquisitions and transportation more than 1,000 environmental site assessments supporting remediation,

- Sterling Bay Companies Various redevelopments
- Hudson Advisors Lincoln Yards redevelopment
- First Industrial Realty Trust Industrial
- US Bancorp JV investment remediation oversight
- Atlas Oil Service station portfolios
- McDonalds USA Midwest locations
- Kensington Development Partners Various redevelopment
- BMO Harris Bank Distressed assets disposition
- A. Finkl & Sons Steel mill acquisitions
- Lincoln Property Company Various residential infill
- Molto Properties Various industrial/redevelopment
- Ryan Companies US Various commercial infill/redevelopment

strategies that achieve redevelopment objectives while minimizing cleanup Brownfields & Urban Redevelopment | Principal Consultant for environmental

experience working on brownfield grant projects under IEPA and USEPA programs. sites through state and federal cleanup programs. He has more than a decade of implementing remediation programs. Keith negotiates cleanup plans and processes for redevelopment, designing advanced and innovative risk assessments and costs and future liabilities. Keith's expertise includes positioning properties

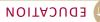
■ City of Blue Island – 90-acre landfill and industrial redevelopment Representative brownfields programs include:

- Barrington Park District Legacy manufacturing to Citizens Park
- City of Sterling Northwestern Steel & Wire 700-acre remediation and reuse
- Chicago Park District Van Vlissingen Prairie ecological reuse
- County of Winnebago / City of South Beloit Heavy industrial conversion to commercial

and recreational

## YEARS OF EXPERIENCE



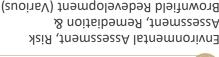


Graduate School of Management (Post-Graduate Coursework), Keller Master of Business Administration

Northeastern Illinois University (Post-Graduate Coursework), Master of Science, Earth Science

of Wisconsin Environmental Engineering, University Bachelor of Science, Civil &

## CONTINUING EDUCATION



Fundamentals of Urban Real Estate Contaminants of Concern (Various) Water Quality & Emerging

## REGISTRATIONS



9661 '286050-790# Professional Engineer: Illinois,

## **ASSOCIATIONS**

Urban Land Institute

# KEITH OSWALD, P.E.

# TECHNICAL DIRECTOR OF ENVIRONMENT & GEOSCIENCES



**Sims Metal Management, Sterling** 

Bay – Chicago, Illinois | Project
Principal and Senior Consultant for
the environmental assessment,
remediation and regulatory closure
of a five-acre former scrap metal
recycling site located along the
North Branch of the Chicago River.
Environmental conditions included
leaking petroleum underground
storage tanks, bailer hydraulic oil
releases, TSCA PCBs, PNAs and various
heavy metals. Keith was responsible
for remedial strategies, approval and
negotiation of cleanup plans with IEPA
and USEPA.

**Lincoln Yards Remediation, Sterling** 

**Bay –** *Chicago, Illinois* | Project Principal and Senior Consultant for the environmental assessment, remediation and regulatory closure of this 70-acre redevelopment along the North Branch of the Chicago River. The site includes the former Finkl Steel mill, Lakin General Corporation and Sims Metal Management scrap metal recycling facilities, the former Illinois Steel North Works land and numerous metals recovery and scrap metal yards. Keith is responsible for land acquisition environmental due diligence and processing voluntary Site Remediation Program enrolled properties. In addition, Keith provides solutions that satisfy redevelopment objectives including master planning input, direction of V3 project teams, schedule and budget management, developing remedial strategies, negotiating cleanup plans with the IEPA and USEPA and overall project reporting.

**Environmental Site Assessments for Public Improvement Projects** | Principal Consultant and Project Manager for transportation and infrastructure investigations including special waste assessments (SWAs), preliminary environmental site assessments (PESAs) and preliminary site investigations (PSIs), in accordance with IDOT requirements and uncontaminated soil certification investigations in accordance with 35 IAC Part 1100 (CCDD) requirements. Keith directs soil and

groundwater investigation programs and provides waste classification, waste management and construction worker health and safety guidance. Representative transportation, infrastructure environmental assessments and consultation include:

- IDOT, District 1 Special waste contract manager and special assignments
- Illinois Tollway, Tri-State Tollway (I-294) Special waste investigations
- DuPage County, 75th Street, Adams to Plainfield Roadway Improvements SWA/PESA/PSI
- Village of Bensenville, Green Street and York Road Watermain Replacement PSI/CCDD
- Village of Orland Park, 143rd & LaGrange Improvements Owner's environmental representation and oversight, LUST and CCDD
- Village of Glenview, Greenwood & Glenview Road Improvements Owner's environmental representation and oversight
- METRA/UPRR North Line Environmental review and baseline investigation
- City of Chicago Water & Sewer Rehabilitation Environmental investigations and CCDD

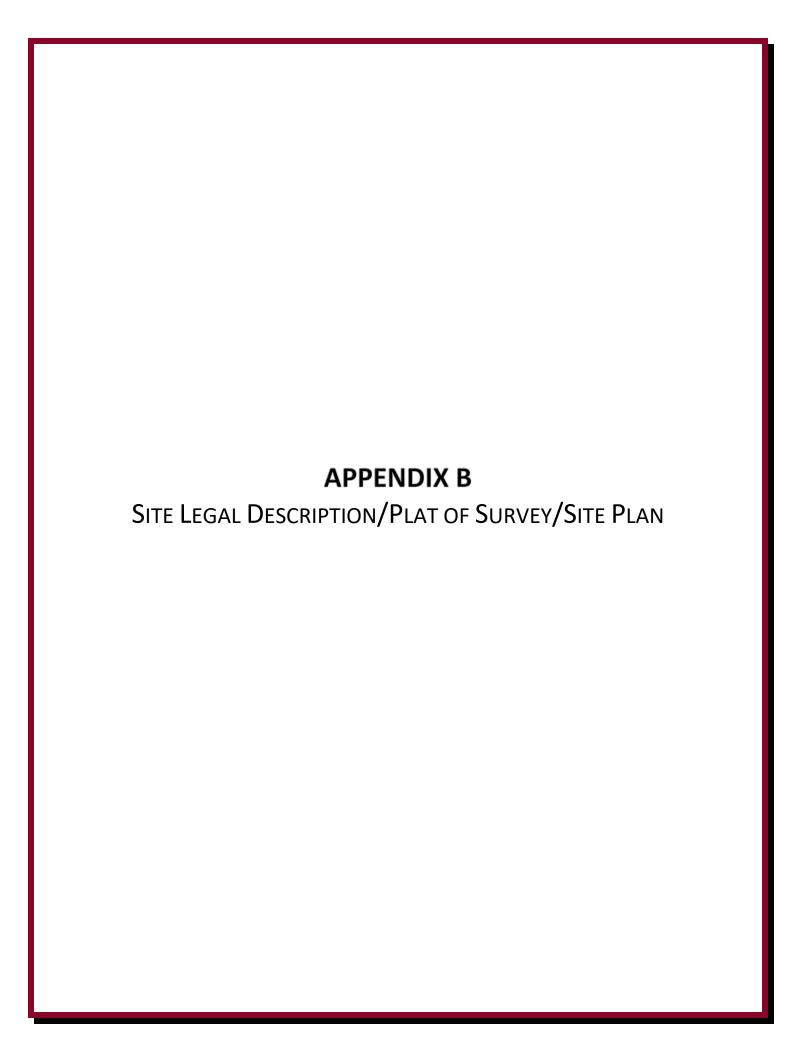
Risk Assessment, Remediation & Site Closure | Project Manager for state leaking underground storage tank and voluntary cleanup programs, and federal toxic substance cleanup act/PCBs and Resource Conservation and Recovery Act (RCRA) hazardous wastes. Keith applies RCRA area of contamination and contained-in policy to beneficially manage remediation wastes. His expertise includes contaminant fate and transport modeling, risk assessment using risk based corrective action, soil screening levels and J&E models, and ecological risk assessment programs. Keith specializes in the suitability and selection of soil and groundwater remediation technologies. His remediation projects have included geosynthetics, earthen barriers, SVE/IAS, steam injection and recovery, bioremediation, in situ chemical oxidation, enhanced natural attenuation, soil stabilization, electrical resistance heating and removal and disposal.

**Lincoln Mall Subsurface Remediation, Realty America Group, LP** – *Matteson,* 

Illinois | Senior Consultant and Technical Lead for investigation, site closure and remediation during the planned redevelopment of the mall. Former automotive service operations resulted in several acres of gasoline contamination. Keith's closure strategy included the design and installation of an HPDE liner (vapor barrier), the first approved by IEPA as a deep burial gas impermeable barrier for the mitigation of volatile organic vapor risks. Project achieved the 2008 Illinois Section American Society of Civil Engineering Outstanding Civil Engineering Achievement of the Year – Under \$5 Million.

South Kedzie Avenue Industrial Property Reuse, RTC Industries, Inc. –

Chicago, Illinois | Principal Consultant for the investigation, remediation and regulatory closure of an industrial property under Illinois' Voluntary Site Remediation Program. Project included evaluation and remediation of PCBs, hazardous lead and PCE to site soils as well as property redevelopment, demolition and waste consultation. Keith managed the soil remediation program for PCBs and hazardous lead.



WEST
WITH
WESTERLY
WATER ASSEMBLY
WOOD FENCE
WROUGHT IRON FENCE
WATER METER
WATER SHUT OFF VALVE
WATER VALVE
WATER VALUT
CROSS APM

# Service Alert Call: TOLL FREE 1-800 227-2600 TWO WORKING DAYS BEFORE YOU DIG

REVISIONS

**DESCRIPTION** 

1-800-422-4133

AT LEAST TWO DAYS

# TITLE REPORT (TR 3) NO. NCS-1044471-0NT1:

TITLE REPORT EXCEPTIONS:

THE FOLLOWING EASEMENTS, STATEMENTS AND MATTERS AS DISCLOSED IN FIRST AMERICAN TITLE COMPANY COMMITMENT FOR TITLE INSURANCE NO. NCS-1044471-ONT1 WITH A COMMITMENT DATE OF DECEMBER 11, 2020. NO RESPONSIBILITY FOR COMPLETENESS, ACCURACY OR CONTENT OF SAID COMMITMENT FOR TITLE INSURANCE IS ASSUMED BY THIS MAP.

NO
angle indicates item number per schedule "B" part 2, exceptions to coverage, of ABOVE COMMITMENT FOR TITLE INSURANCE. 1. ANY DEFECT, LIEN, ENCUMBRANCE, ADVERSE CLAIM, OR OTHER MATTER THAT APPEARS FOR THE FIRST TIME IN THE PUBLIC RECORDS OR IS CREATED, ATTACHES, OR IS

DISCLOSED BETWEEN THE COMMITMENT DATE AND THE DATE ON WHICH ALL OF THE SCHEDULE B. PART I—REQUIREMENTS ARE MET.  $\langle 2 
angle$  2. (A) TAXES OR ASSESSMENTS THAT ARE NOT SHOWN AS EXISTING LIENS BY THE RECORDS OF ANY TAXING AUTHORITY THAT LEVIES TAXES OR ASSESSMENTS ON REAL PROPERTY OR BY THE PUBLIC RECORDS; (B) PROCEEDINGS BY A PUBLIC AGENCY THAT

MAY RESULT IN TAXES OR ASSESSMENTS, OR NOTICES OF SUCH PROCEEDINGS, WHETHER OR NOT SHOWN BY THE RECORDS OF SUCH AGENCY OR BY THE PUBLIC RECORDS.  $\langle$  3 angle 3. ANY FACTS, RIGHTS, INTERESTS, OR CLAIMS THAT ARE NOT SHOWN BY THE PUBLIC RECORDS BUT THAT COULD BE ASCERTAINED BY AN INSPECTION OF THE LAND OR THAT MAY BE ASSERTED BY PERSONS IN POSSESSION OF THE LAND.

 $\langle$  4  $\rangle$  4. EASEMENTS, LIENS OR ENCUMBRANCES, OR CLAIMS THEREOF, NOT SHOWN BY THE

 $\langle 5 \rangle$  5. ANY ENCROACHMENT, ENCUMBRANCE, VIOLATION, VARIATION, OR ADVERSE CIRCUMSTANCE AFFECTING THE TITLE THAT WOULD BE DISCLOSED BY AN ACCURATE AND COMPLETE LAND SURVEY OF THE LAND AND NOT SHOWN BY THE PUBLIC RECORDS.

 $\langle 6 \rangle$  6. (A) UNPATENTED MINING CLAIMS: (B) RESERVATIONS OR EXCEPTIONS IN PATENTS OR IN ACTS AUTHORIZING THE ISSUANCE THEREOF; (C) WATER RIGHTS, CLAIMS OR TITLE TO WATER, WHETHER OR NOT THE MATTERS EXCEPTED UNDER (A), (B), OR (C) ARE SHOWN BY THE PUBLIC RECORDS.

 $\langle$  7 angle7. General and special taxes and assessments for the fiscal year 2020–2021. FIRST INSTALLMENT: \$5.027.31. DELINQUENT PENALTY: \$502.73 SECOND INSTALLMENT: \$5,027.31, OPEN PENALTY: \$0.00 TAX RATE AREA: 021-006 A. P. NO.: 263-230-003

 $\langle 8 \rangle$  8. A NOTICE OF ASSESSMENT RECORDED DECEMBER 27, 1996 AS INSTRUMENT NO. 1996-486483 OF OFFICIAL RECORDS, EXECUTED BY ALICIA CHAVEZ, CITY CLERK.

 $\langle$  9 angle9. The Lien of Supplemental taxes, if any, assessed pursuant to chapter 3.5 COMMENCING WITH SECTION 75 OF THE CALIFORNIA REVENUE AND TAXATION CODE.  $\langle 10 
angle$  10. A RIGHT OF WAY GRANTED TO THE SOUTHERN SIERRAS POWER COMPANY TO ERECT

AND MAINTAIN ITS POLES OR OTHER SUPPORTS WITH WIRES AND FIXTURES THEREON ALONG, OVER, ACROSS AND UPON SAID PROPERTY, AS SET OUT IN AN AGREEMENT RECORDED DECEMBER 20, 1926 IN BOOK 698, PAGE 298 OF DEEDS, A LEASE RECORDED DECEMBER 20, 1926 IN BOOK 11, PAGE 450 OF LEASES, A DEED RECORDED DECEMBER 21, 1926 IN BOOK 698, PAGE 313 OF DEEDS OF RIVERSIDE COUNTY, CALIFORNIA, AND A DEED RECORDED DECEMBER 4, 1931 IN BOOK 69, PAGE 67 OF OFFICIAL RECORDS OF RIVERSIDE COUNTY, CALIFORNIA, TOGETHER WITH ANY OTHER RIGHTS OF WAY AND EASEMENTS REFERRED TO IN SAID INSTRUMENTS AND AS SHOWN ON PLATS OR MAPS ATTACHED TO AND MADE A PART OF SAID AGREEMENT AND SAID

(SAID EASEMENTS IN STREETS, BAY AVENUE AND DAY STREET, PLOTTED HEREON AS  $\langle A \rangle$ ) (SAID EASEMENTS ALONG LOT LINES OF EDGMONT TRACT, WIDTH NOT SPECIFIED, PLOTTED HEREON AS (B), NO WIRES OBSERVED IN THOSE LOCATIONS)

 $\langle 11 
angle$  11. RIGHTS OF WAY, CONDITIONS, AND RESTRICTIONS, WITH REVERSION OF TITLE UPON VIOLATION THEREOF, AS SET OUT IN A DEED FROM EDGEMONT RANCH COMPANY, A CORPORATION, RECORDED MAY 27, 1927 IN BOOK 716, PAGE 541 OF DEEDS, RECORDS OF RIVERSIDE COUNTY, CALIFORNIA. (SAID BUILDING RESTRICTION SUPERCEDED BY CURRENT ZONING CODES, NOTHING PLOTTED) SPECIFIC LOCATION OF EASEMENTS FOR PIPES, CONDUITS, POLES AND WIRES NOT DESCRIBED IN DOCUMENT, NOTHING PLOTTED HEREON)

 $\langle 12 
angle$  12. The Terms and Provisions contained in the document entitled "declaration" OF TRUST" RECORDED JULY 08, 1930 IN BOOK 869 OF DEEDS, PAGE 42. (NO SPECIFIC PLOTTABLE SURVEY MATTERS IDENTIFIED WITH THIS EXCEPTION)

 $\langle 13 
angle$  13. AN EASEMENT FOR PERPETUAL RIGHT OF WAY, RIGHT TO CONSTRUCT MAINTAIN AND OPERATE THEREIN OR THEREON DRAINAGE PIPES OR CONDUITS, NECESSARY WATER AND SEWAGE AND INCIDENTAL PURPOSES, RECORDED APRIL 28, 1933 AS BOOK 120, PAGE 490 OF OFFICIAL RECORDS IN FAVOR OF: BOX SPRINGS MUTUAL WATER COMPANY, A CORPORATION, ITS SUCCESSORS AND ASSIGNS AFFECTS: AS DESCRIBED THEREIN

(said easement located in bay avenue and day street and plotted hereon as  $\langle$  C  $\rangle$   $\rangle$  $\langle 14 
angle$  14. COVENANTS, CONDITIONS, RESTRICTIONS AND EASEMENTS IN THE DOCUMENT RECORDED MARCH 04. 1935 AS BOOK 217. PAGE 546 OF OFFICIAL RECORDS. WHICH PROVIDE THAT A VIOLATION THEREOF SHALL NOT DEFEAT OR RENDER INVALID THE LIEN OF ANY FIRST MORTGAGE OR DEED OF TRUST MADE IN GOOD FAITH AND FOR VALUE, BUT DELETING ANY COVENANT, CONDITION, OR RESTRICTION, IF ANY, INDICATING A PREFERENCE, LIMITATION, OR DISCRIMINATION BASED ON RACE, COLOR, RELIGION, SEX, GENDER, GENDER IDENTITY, GENDER EXPRESSION, SEXUAL ORIENTATION, FAMILIAL STATUS, MARITAL STATUS, DISABILITY, HANDICAP, VETERAN OR MILITARY STATUS, GENETIC INFORMATION, NATIONAL ORIGIN, SOURCE OF INCOME AS DEFINED IN SUBDIVISION (P) OF SECTION 12955, OR ANCESTRY, TO THE EXTENT THAT SUCH COVENANTS, CONDITIONS OR RESTRICTIONS VIOLATE APPLICABLE STATE OR FEDERAL LAWS. LAWFUL RESTRICTIONS UNDER STATE AND FEDERAL LAW ON THE AGE OF OCCUPANTS IN SENIOR HOUSING OR HOUSING FOR OLDER PERSONS SHALL NOT BE CONSTRUED AS RESTRICTIONS BASED ON FAMILIAL STATUS. (LAND DESCRIBED IN DOCUMENT IS PARCEL 2 OF TR 1. NOT TR 3)

 $\langle 15 
angle$ 15. AN EASEMENT FOR PIPELINES AND INCIDENTAL PURPOSES, RECORDED AUGUST 22, 1963 AS INSTRUMENT NO. 88734 OF OFFICIAL RECORDS. IN FAVOR OF: SOUTHERN CALIFORNIA GAS COMPANY AFFECTS: AS DESCRIBED THEREIN (SAID EASEMENT PLOTTED HEREON AS  $\langle H \rangle$ )

 $\langle 16 \rangle$  16. AN EASEMENT FOR SEWER PIPELINE AND INCIDENTAL PURPOSES, RECORDED MAY 06, 1964 AS INSTRUMENT NO. 56196 OF OFFICIAL RECORDS. IN FAVOR OF: EDGEMONT COMMUNITY SERVICES DISTRICT AFFECTS: AS DESCRIBED THEREIN (SAID EASEMENT PLOTTED HEREON AS (K))

 $\langle 17
angle$  17. AN EASEMENT FOR SEWER PIPELINE AND INCIDENTAL PURPOSES, RECORDED MAY 06, 1964 AS INSTRUMENT NO. 56197 OF OFFICIAL RECORDS IN FAVOR OF: FOGFMONT COMMUNITY SERVICES DISTRICT AFFECTS: AS DESCRIBED THEREIN (SAID EASEMENT LOCATED ON PARCEL 2 OF TR 1, PLOTTED HEREON AS  $\langle D \rangle$  )

 $\langle 18 
angle$  18. ANY LIEN, ASSESSMENT, AND /OR VIOLATION OR ENFORCEMENT OF ANY LAW, ORDINANCE, PERMIT OR GÓVERNMENTAL REGULATION ARISING FROM THE DOCUMENT ENTITLED NOTICE OF CODE VIOLATION NON COMPLIANCE RECORDED JULY 29, 1996 AS INSTRUMENT NO. 1996-282331 OF OFFICIAL RECORDS. (NO SPECIFIC PLOTTABLE SURVEY MATTERS IDENTIFIED WITH THIS EXCEPTION)  $\langle 19 
angle$  19. Any Lien, assessment, and /or violation or enforcement of any LAW,

ORDINANCE, PERMIT OR GOVERNMENTAL REGULATION ARISING FROM THE DOCUMENT ENTITLED NOTICE OF CODE VIOLATION NON COMPLIANCE RECORDED AUGUST 15, 2003 AS INSTRUMENT NO. 2003-624699 OF OFFICIAL RECORD (NO SPECIFIC PLOTTABLE SURVEY MATTERS IDENTIFIED WITH THIS EXCEPTION)  $\langle 20 
angle$  20. ANY LIEN, ASSESSMENT, AND /OR VIOLATION OR ENFORCEMENT OF ANY LAW,

ORDINANCE. PERMIT OR GOVERNMENTAL REGULATION ARISING FROM THE DOCUMENT ENTITLED NOTICE OF CODE VIOLATION NON COMPLIANCE RECORDED OCTOBER 26, 2006 AS INSTRUMENT NO. 2006-788459 OF OFFICIAL RECORDS (NO SPECIFIC PLOTTABLE SURVEY MATTERS IDENTIFIED WITH THIS EXCEPTION)  $\langle 21 
angle$  21. WATER RIGHTS, CLAIMS OR TITLE TO WATER, WHETHER OR NOT SHOWN BY THE

 $\langle 22 
angle$  22. We find no outstanding voluntary liens of record affecting subject PROPERTY. AN INQUIRY SHOULD BE MADE CONCERNING THE EXISTENCE OF ANY UNRECORDED LIEN OR OTHER INDEBTEDNESS WHICH COULD GIVE RISE TO ANY SECURITY INTEREST IN THE SUBJECT PROPERTY

 $\langle 23 
angle$  23. RIGHTS OF PARTIES IN POSSESSION.

# LEGAL DESCRIPTION.

**BENCH MARK:** 

DATE

THE LAND REFERRED TO HEREIN BELOW IS SITUATED IN THE CITY OF MORENO VALLEY, COUNTY OF RIVERSIDE, STATE OF CALIFORNIA, AND IS DESCRIBED AS FOLLOWS: THE WEST ONE-HALF OF LOT 34 OF EDGEMONT NO. 2, AS SHOWN BY MAP ON FILE IN BOOK 12 PAGE 19 OF MAPS, RECORDS OF RIVERSIDE COUNTY, CALIFORNIA; EXCEPTING THEREFROM THE SOUTHERLY 50 FEET THEREOF CONVEYED AND DEDICATED O THE PUBLIC FOR ROAD PURPOSES IN DEED RECORDED JANUARY 24, 1964 IN BOOK 3592 PAGE 514 OF OFFICIAL RECORDS OF RIVERSIDE COUNTY CALIFORNIA. FOR CONVEYANCING PURPOSES ONLY: APN 263-230-003

THE UNDERSIGNED BELIEVES THE DEED RECORDED JANUARY 24, 1964 IN BOOK 3592 PAGE 514 OF OFFICIAL RECORDS OF RIVERSIDE COUNTY, CITED ABOVE, HAS SEVERAL LATENT ABIGUITIES. SEE SURVEYOR'S NOTE 19.

# TITLE REPORT (TR 2) NO. NCS-1015359-ONT1: TITLE REPORT EXCEPTIONS:

THE FOLLOWING EASEMENTS, STATEMENTS AND MATTERS AS DISCLOSED IN FIRST AMERICAN TITLE COMPANY COMMITMENT FOR TITLE INSURANCE NO. NCS-1015359-ONT WITH A COMMITMENT DATE OF OCTOBER 01, 2020 AND NOTED AS REVISION NO.: 01. NO RESPONSIBILITY FOR COMPLETENESS, ACCURACY OR CONTENT OF SAID COMMITMENT FOR TITLE INSURANCE IS ASSUMED BY THIS MAP.

ABOVE COMMITMENT FOR TITLE INSURANCE.

1. ANY DEFECT, LIEN, ENCUMBRANCE, ADVERSE CLAIM, OR OTHER MATTER THAT APPEARS FOR THE FIRST TIME IN THE PUBLIC RECORDS OR IS CREATED, ATTACHES, OR IS DISCLOSED BETWEEN THE COMMITMENT DATE AND THE DATE ON WHICH ALL OF THE SCHEDULE B, PART I—REQUIREMENTS ARE MET.

(2) 2. (A) TAXES OR ASSESSMENTS THAT ARE NOT SHOWN AS EXISTING LIENS BY THE ECORDS OF ANY TAXING AUTHORITY THAT LEVIES TAXES OR ASSESSMENTS ON REAL PROPERTY OR BY THE PUBLIC RECORDS; (B) PROCEEDINGS BY A PUBLIC AGENCY THAT MAY RESULT IN TAXES OR ASSESSMENTS, OR NOTICES OF SUCH PROCEEDINGS, WHETHER OR NOT SHOWN BY THE RECORDS OF SUCH AGENCY OR BY THE PUBLIC RECORDS.

 $\langle \overline{\it 3} 
angle$  3. ANY FACTS, RIGHTS, INTERESTS, OR CLAIMS THAT ARE NOT SHOWN BY THE PUBLIC RECORDS BUT THAT COULD BE ASCERTAINED BY AN INSPECTION OF THE LAND OR THAT MAY BE ASSERTED BY PERSONS IN POSSESSION OF THE LAND.  $\langle 4 
angle$  4. EASEMENTS, LIENS OR ENCUMBRANCES, OR CLAIMS THEREOF, NOT SHOWN BY THE

 $\overline{\langle 5 \rangle}$  5. ANY ENCROACHMENT, ENCUMBRANCE, VIOLATION, VARIATION, OR ADVERSE CIRCUMSTANCE AFFECTING THE TITLE THAT WOULD BE DISCLOSED BY AN ACCURATE AND COMPLETE LAND SURVEY OF THE LAND AND NOT SHOWN BY THE PUBLIC RECORDS.

 $\langle 6 \rangle$  6. (A) UNPATENTED MINING CLAIMS; (B) RESERVATIONS OR EXCEPTIONS IN PATENTS OR IN ACTS AUTHORIZING THE ISSUANCE THEREOF; (C) WATER RIGHTS, CLAIMS OR TITLE TO WATER, WHETHER OR NOT THE MATTERS EXCEPTED UNDER (A), (B), OR (C) ARE SHOWN

BY THE PUBLIC RECORDS.  $\langle$  7  $\rangle$  7. GENERAL AND SPECIAL TAXES AND ASSESSMENTS FOR THE FISCAL YEAR 2020—2021,

 $\langle 8 
angle$  8. THE LIEN OF SUPPLEMENTAL TAXES, IF ANY, ASSESSED PURSUANT TO CHAPTER 3.5 OMMENCING WITH SECTION 75 OF THE CALIFORNIA REVENUE AND TAXATION CODE.  $\langle$  9 angle 9. A RIGHT OF WAY GRANTED TO THE SOUTHERN SIERRAS POWER COMPANY, ALONG, OVER, ACROSS AND UPON ALL THE STREETS, ALLEYS, HIGHWAYS AND PUBLIC PLACES, AND OVER, ALONG AND UPON ALL DIVISION PROPERTY LINES OF THE PROPERTY HEREIN DESCRIBED (EXCEPT THOSE PROPERTY LINES WHICH COINCIDE WITH THE BOUNDARY

LINES OF THE VARIOUS STREETS AND ALLEYS) AS PARTICULARLY SET OUT IN AGREEMENT RECORDED DECEMBER 20, 1926 IN BOOK 698 PAGE 298 OF DEEDS, LEASE RECORDED DECEMBER 20, 1926 IN BOOK 11 PAGE 450 OF LEASES, DEED RECORDED DECEMBER 21, 1926 IN BOOK 698 PAGE 313 OF DEEDS AND DEED RECORDED DECEMBER 4, 1931 IN BOOK 59 PAGE 67 OF OFFICIAL RECORDS, AND AS SHOWN ON PLATS OR MAPS ATTACHED TO AND MADE A PART OF SAID INSTRUMENTS. (SAID EASEMENTS IN STREETS, BAY AVENUE AND DAY STREET, PLOTTED HEREON AS  $\langle {\sf A} 
angle$  ) SAID EASEMENTS ALONG LOT LINES OF EDGMONT TRACT, WIDTH NOT SPECIFIED, PLOTTED HEREON AS (B), NO WIRES OBSERVED IN THOSE LOCATIONS)

 $\overline{\langle 10
angle}$  10. AN EASEMENT FOR PERPETUAL AND PUBLIC HIGHWAY AND INCIDENTAL PURPOSES, RECORDED NOVEMBER 05, 2008 AS INSTRUMENT NO. 2008-0587817 OF OFFICIAL IN FAVOR OF: CITY OF MORENO VALLEY, A MUNICIPAL CORPORATION AFFECTS: AS DESCRIBED THEREIN (SAID EASEMENT PLOTTED HEREON AS  $\langle E \rangle$ )

 $\overline{\langle 11 \rangle}$ 11. AN EASEMENT FOR DRAINAGE AND INCIDENTAL PURPOSES, RECORDED NOVEMBER 05, 2008 AS INSTRUMENT NO. 2008-0587818 OF OFFICIAL RECORDS. IN FAVOR OF: CITY OF MORENO VALLEY AFFECTS: AS DESCRIBED THEREIN (SAID EASEMENT PLOTTED HEREON AS  $\langle f \rangle$ )

 $\langle 12 \rangle$  12. AN EASEMENT FOR PONDING AND INCIDENTAL PURPOSES. RECORDED NOVEMBER 05. 2008 AS INSTRUMENT NO. 2008-0587819 OF OFFICIAL RECORDS. IN FAVOR OF: CITY OF MORENO VALLEY AFFECTS: AS DESCRIBED THEREIN (SAID EASEMENT PLOTTED HEREON AS  $\langle G \rangle$ )

 $\langle \overline{13} 
angle$  13. WE FIND NO OUTSTANDING VOLUNTARY LIENS OF RECORD AFFECTING SUBJECT PROPERTY. AN INQUIRY SHOULD BE MADE CONCERNING THE EXISTENCE OF ANY UNRECORDED LIEN OR OTHER INDEBTEDNESS WHICH COULD GIVE RISE TO ANY SECURITY INTEREST IN THE SUBJECT PROPERTY.

(14) 14. WATER RIGHTS, CLAIMS OR TITLE TO WATER, WHETHER OR NOT SHOWN BY THE PUBLIC RECORDS.  $\langle 15 \rangle$  15. RIGHTS OF PARTIES IN POSSESSION.

# LEGAL DESCRIPTION:

THE LAND REFERRED TO HEREIN BELOW IS SITUATED IN THE CITY OF MORENO VALLEY, COUNTY OF RIVERSIDE, STATE OF CALIFORNIA, AND IS DESCRIBED AS FOLLOWS: LOT 35 OF EDGEMONT 2 AS SHOWN BY MAP ON FILE IN BOOK 12, PAGE 19 OF MAPS, RECORDS OF RIVERSIDE COUNTY, CALIFORNIA. FOR CONVEYANCING PURPOSES ONLY: APN 263-230-025

# TITLE REPORT (TR 1) NO. NCS-1033339-ONT1:

TITLE REPORT EXCEPTIONS:

THE FOLLOWING EASEMENTS, STATEMENTS AND MATTERS AS DISCLOSED IN FIRST AMERICAN TITLE COMPANY COMMITMENT FOR TITLE INSURANCE NO. NCS-1033339-ONT1 WITH A COMMITMENT DATE OF OCTOBER 01, 2020. NO RESPONSIBILITY FOR COMPLETENESS, ACCURACY OR CONTENT OF SAID COMMITMENT

FOR TITLE INSURANCE IS ASSUMED BY THIS MAP.  $\overline{{\cal O}}$  indicates item number per schedule "B" part 2, exceptions to coverage, of ABOVE COMMITMENT FOR TITLE INSURANCE.

1) 1. ANY DEFECT, LIEN, ENCUMBRANCE, ADVERSE CLAIM, OR OTHER MATTER THAT APPEARS FOR THE FIRST TIME IN THE PUBLIC RECORDS OR IS CREATED, ATTACHES, OR IS DISCLOSED BETWEEN THE COMMITMENT DATE AND THE DATE ON WHICH ALL OF THE SCHEDULE B, PART I—REQUIREMENTS ARE MET.

(2) 2. (A) TAXES OR ASSESSMENTS THAT ARE NOT SHOWN AS EXISTING LIENS BY THE RFCÓRDS OF ANY TAXING AUTHORITY THAT LEVIES TAXES OR ASSESSMENTS ON REAL PROPERTY OR BY THE PUBLIC RECORDS; (B) PROCEEDINGS BY A PUBLIC AGENCY THAT MAY RESULT IN TAXES OR ASSESSMENTS, OR NOTICES OF SUCH PROCEEDINGS, WHETHER OR NOT SHOWN BY THE RECORDS OF SUCH AGENCY OR BY THE PUBLIC RECORDS.  $\langle$  3 angle 3. ANY FACTS, RIGHTS, INTERESTS, OR CLAIMS THAT ARE NOT SHOWN BY THE PUBLIC

RECORDS BUT THAT COULD BE ASCERTAINED BY AN INSPECTION OF THE LAND OR THAT MAY BE ASSERTED BY PERSONS IN POSSESSION OF THE LAND. (4) 4. EASEMENTS, LIENS OR ENCUMBRANCES, OR CLAIMS THEREOF, NOT SHOWN BY THE

 $\langle \, 5 \, 
angle$  5. ANY ENCROACHMENT, ENCUMBRANCE, VIOLATION, VARIATION, OR ADVERSE CIRCUMSTANCE AFFECTING THE TITLE THAT WOULD BE DISCLOSED BY AN ACCURATE AND

COMPLETE LAND SURVEY OF THE LAND AND NOT SHOWN BY THE PUBLIC RECORDS. (6) 6. (A) UNPATENTED MINING CLAIMS: (B) RESERVATIONS OR EXCEPTIONS IN PATENTS OR IN ACTS AUTHORIZING THE ISSUANCE THEREOF; (C) WATER RIGHTS, CLAIMS OR TITLE TO WATER, WHETHER OR NOT THE MATTERS EXCEPTED UNDER (A), (B), OR (C) ARE SHOWN

BY THE PUBLIC RECORDS.  $\langle$  7  $\rangle$  7. GENERAL AND SPECIAL TAXES AND ASSESSMENTS FOR THE FISCAL YEAR 2020–2021,

 $\langle$  8  $\rangle$  8. A NOTICE OF ASSESSMENT RECORDED DECEMBER 27, 1996 AS INSTRUMENT NO. 486484 OF OFFICIAL RECORDS, EXECUTED BY CITY OF MORENO VALLEY.

(9) 9. THE LIEN OF SUPPLEMENTAL TAXES, IF ANY, ASSESSED PURSUANT TO CHAPTER 3.5 COMMENCING WITH SECTION 75 OF THE CALIFORNIA REVENUE AND TAXATION CODE. (10) 10. AN EASEMENT FOR POLE LINES, CONDUITS AND INCIDENTAL PURPOSES, RECORDED DECEMBER 20. 1926 AS BOOK 11, PAGE 450 OF LEASES; DECEMBER 21, 1926 IN BOOK 698. PAGE 298 AND BOOK 698. PAGE 313. BOTH OF DEEDS. IN FAVOR OF: SOUTHERN SIERRAS POWER COMPANY AFFECTS: PARCEL ONE. AS DESCRIBED THEREIN THE LOCATION OF THE EASEMENT CANNOT BE DETERMINED FROM RECORD INFORMATION. (SAID EASEMENTS IN STREETS, BAY AVENUE AND DAY STREET, PLOTTED HEREON AS  $\langle$  A  $\rangle$  )

(AFFECTS PARCEL TWO)

HEREON AS (B), NO WIRES OBSERVED IN THOSE LOCATIONS)  $\langle {\cal T} 
angle$  ) 11. AN EASEMENT FOR ERECT AND MAINTAIN ITS POLES OR OTHER SUPPORTS WITH WIRES AND FIXTURES THEREON ALONG. OVER. ACROSS AND UPON AND INCIDENTAL PURPOSES RECORDED DECEMBER 20, 1926 AS BOOK 11, PAGE 450 OF LEASES DECEMBER 21. 1926 IN BOOK 698, PAGE 298 AND BOOK 698, PAGE 313; DECEMBER 04. 1931 IN BOOK 59. PAGE 67. ALL OF DEEDS. IN FAVOR OF: SOUTHERN SIERRAS POWER COMPANY AFFECTS: PARCEL TWO, AS DESCRIBED THEREIN

THE LOCATION OF THE EASEMENT CANNOT BE DETERMINED FROM RECORD INFORMATION. (SAID EASEMENTS IN STREETS, BAY AVENUE AND DAY STREET, PLOTTED HEREON AS  $\langle$  A  $\rangle$ (SAID EASEMENTS ALONG LOT LINES OF EDGMONT TRACT, WIDTH NOT SPECIFIED, PLOTTED HEREON AS (B), NO WIRES OBSERVED IN THOSE LOCATIONS)

(SAID EASEMENTS ALONG LOT LINES OF EDGMONT TRACT, WIDTH NOT SPECIFIED, PLOTTED

\$\langle 12 \rangle 12. AN EASEMENT FOR EITHER OR BOTH POLE LINES, CONDUITS OR UNDERGROUND FACILITIES AND INCIDENTAL PURPOSES, RECORDED FEBRUARY 09, 1927 AS BOOK 703, PAGE 376 OF DEEDS. IN FAVOR OF: EDGEMONT RANCH COMPANY, A CORPORATION AFFECTS: PARCEL ONE, AS DESCRIBED THEREIN THE LOCATION OF THE EASEMENT CANNOT BE DETERMINED FROM RECORD INFORMATION. (SAID BUILDING RESTRICTION SUPERCEDED BY CURRENT ZONING CODES, NOTHING PLOTTED) (SPECIFIC LOCATION OF EASEMENTS FOR PIPES, CONDUITS, POLES AND WIRES NOT DESCRIBED IN DOCUMENT, NOTHING PLOTTED HEREON)

 $\langle {ar I} 3 
angle$  13. Conditions and provisions as set out in declaration of trust executed by CALIFORNIA HOTFL FARM COMPANY, A CORPORATION, AND FDGFMONT RANCH COMPANY, A CORPORATION. TO SECURITY—FIRST NATIONAL BANK OF LOS ANGELES. A NATIONAL BANKING ASSOCIATION AND FIRST TRUST AND SAVINGS BANK OF PASADENA, A CORPORATION, AS TRUSTEE, AND RECORDED JULY 8, 1930 IN BOOK 869 PAGE 42 OF DEEDS, RECORDS OF RIVERSIDE COUNTY, CALIFORNIA. (AFFECTS PARCEL TWO) (NO SPECIFIC PLOTTABLE SURVEY MATTERS IDENTIFIED WITH THIS EXCEPTION)

\$\langle 14 \rangle 14. AN EASEMENT FOR RIGHT TO CONSTRUCT, MAINTAIN AND OPERATE THEREIN OR THEREON DRAINAGE PIPES OR CONDUITS AND OTHER MEANS OF CONVEYING TO AND FROM LOTS AND INCIDENTAL PURPOSES, RECORDED APRIL 28, 1933 AS BOOK 120, PAGE 490 OF OFFICIAL RECORDS. IN FAVOR OF: BOX SPRINGS MUTUAL WATER COMPANY, A CORPORATION AFFECTS: PARCEL TWO. AS DESCRIBED THEREIN THE LOCATION OF THE EASEMENT CANNOT BE DETERMINED FROM RECORD INFORMATION

(SAID EASEMENT LOCATED IN BAY AVENUE AND DAY STREET AND PLOTTED HEREON AS & C  $\langle \overline{15} 
angle$  15. COVENANTS, CONDITIONS, RESTRICTIONS AND EASEMENTS IN THE DOCUMENT RECORDED MARCH 04. 1935 AS BOOK 217. PAGE 546 OF OFFICIAL RECORDS. WHICH PROVIDE THAT A VIOLATION THEREOF SHALL NOT DEFEAT OR RENDER INVALID THE LIEN OF ANY FIRST MORTGAGE OR DEED OF TRUST MADE IN GOOD FAITH AND FOR VALUE. BUT DELETING ANY COVENANT CONDITION OR RESTRICTION INDICATING A PREFERENCE LIMITATION OR DISCRIMINATION BASED ON RACE, COLOR, RELIGION, SEX, HANDICAP, FAMILIAL STATUS. NATIONAL ORIGIN. SEXUAL ORIENTATION. MARITAL STATUS. ANCESTRY. SOURCE OF INCOME OR DISABILITY, TO THE EXTENT SUCH COVENANTS, CONDITIONS OR RESTRICTIONS VIOLATE TITLE 42, SECTION 3604(C), OF THE UNITED STATES CODES OR SECTION 12955 OF THE ALIFORNIA GOVERNMENT CODE. LAWFUL RESTRICTIONS UNDER STATE AND FEDERAL LAW ON HE AGE OF OCCUPANTS IN SENIOR HOUSING OR HOUSING FOR OLDER PERSONS SHALL NOT BE CONSTRUED AS RESTRICTIONS BASED ON FAMILIAL STATUS. (AFFECTS PARCEL TWO) IN FAVOR OF: FIRST TRUST AND SAVINGS BANK OF PASADENA (SAID BUILDING RESTRICTION SUPERCEDED BY CURRENT ZONING CODES, NOTHING PLOTTED) (SPECIFIC LOCATION OF EASEMENTS FOR PIPES, CONDUITS, POLES AND WIRES NOT

(16) 16. AN EASEMENT FOR SEWER PIPELINES AND INCIDENTAL PURPOSES, RECORDED MAY 6, 1964 AS INSTRUMENT NO. 56197 OF OFFICIAL RECORDS. IN FAVOR OF: EDGEMONT COMMUNITY SERVICES DISTRICT AFFECTS: PARCEL TWO. AS DESCRIBED THEREIN (SAID EASEMENT PLOTTED HEREON AS  $\langle D \rangle$ )

DESCRIBED IN DOCUMENT, NOTHING PLOTTED HEREON)

 $\langle 17 
angle$  17. ANY LIEN, ASSESSMENT, AND /OR VIOLATION OR ENFORCEMENT OF ANY LAW ORDINANCE, PERMIT OR GOVERNMENTAL REGULATION ARISING FROM THE DOCUMENT ENTITLED NOTICE OF CODE VIOLATION NON COMPLIANCE RECORDED SEPTEMBER 20, 1996 AS INSTRUMENT NO. 362095 OF OFFICIAL RECORDS. (AFFECTS PARCEL TWO)

(NO SPECIFIC PLOTTABLE SURVEY MATTERS IDENTIFIED WITH THIS EXCEPTION)  $\langle 18 
angle$  18. ANY LIEN, ASSESSMENT, AND /OR VIOLATION OR ENFORCEMENT OF ANY LAW, ORDINANCE, PERMIT OR GOVERNMENTAL REGULATION ARISING FROM THE DOCUMENT NTITLED NOTICE OF CODE VIOLATION NON COMPLIANCE RECORDED SEPTEMBER 18, 1998 AS INSTRUMENT NO. 397700 OF OFFICIAL RECORDS. (AFFECTS PARCEL TWO) (NO SPECIFIC PLOTTABLE SURVEY MATTERS IDENTIFIED WITH THIS EXCEPTION)

 $\langle 19 
angle$  19. Any Lien, assessment, and /or violation or enforcement of any law, ORDINANCE, PERMIT OR GOVERNMENTAL REGULATION ARISING FROM THE DOCUMENT ENTITLED NOTICE OF CODE VIOLATION NON COMPLIANCE RECORDED SEPTEMBER 19, 2008 AS INSTRUMENT NO. 2008-0512415 OF OFFICIAL RECORDS. (AFFECTS PARCEL ONE)

(NO SPECIFIC PLOTTABLE SURVEY MATTERS IDENTIFIED WITH THIS EXCEPTION)  $\langle 20 
angle$  20. ANY DEFECTS. LIENS. FNCUMBRANCES OR OTHER MATTERS WHICH NAME PARTIES WITH THE SAME OR SIMILAR NAMES AS DAVID SUN. THE NAME SEARCH NECESSARY T ASCERTAIN THE EXISTENCE OF SUCH MATTERS HAS NOT BEEN COMPLETED. IN ORDER TO COMPLETE THIS PRELIMINARY REPORT OR COMMITMENT, WE WILL REQUIRE A STATEMENT

 $\langle 21 
angle$  21. WE FIND NO OUTSTANDING VOLUNTARY LIENS OF RECORD AFFECTING SUBJECT PROPERTY. AN INQUIRY SHOULD BE MADE CONCERNING THE EXISTENCE OF ANY UNRECORDED LIEN OR OTHER INDEBTEDNESS WHICH COULD GIVE RISE TO ANY SECURITY INTEREST IN THE SUBJECT PROPERTY.

(22) 22. WATER RIGHTS, CLAIMS OR TITLE TO WATER, WHETHER OR NOT SHOWN BY THE PUBLIC RECORDS.

 $\langle 23 \rangle$  23. RIGHTS OF PARTIES IN POSSESSION

# LEGAL DESCRIPTION:

THE LAND REFERRED TO HEREIN BELOW IS SITUATED IN THE CITY OF MORENO VALLEY, COUNTY OF RIVERSIDE, STATE OF CALIFORNIA, AND IS DESCRIBED AS FOLLOWS: PARCEL ONE:

THE NORTH 225 FEET OF THE EASTERLY 150 FEET OF LOT 25 OF EDGEMONT #2 AS PER MAP RECORDED IN BOOK 12, PAGE 19, OF MAPS, IN THE OFFICE OF THE COUNTY RECORDER OF RIVERSIDE COUNTY.

THE EAST ONE-HALF (1/2) OF LOT 34 OF EDGEMONT #2 AS PER MAP RECORDED IN BOOK 12, PAGE 19, OF MAPS. IN THE OFFICE OF THE"COUNTY RECORDER OF FOR CONVEYANCING PURPOSES ONLY: APN 263-230-001 (AFFECTS: PARCEL ONE) AND

263-230-004 (AFFECTS: PARCEL TWO)

PREPARED BY:

SURVEYOR'S NOTES:

NET AREA =

1. TITLE REPORT 1 (TR 1) TITLE COMMITMENT NO. NCS-1033339-ONT1: TITLE TO SAID ESTATE OR INTEREST AT THE DATE HEREOF IS VESTED IN DAVID SUN AND DIANA SUN AS CO-TRUSTEES OF THE DECLARATION OF TRUST OF DAVID SUN AND DIANA SUN DATED FEBRUARY 26. 1986 TITLE REPORT 2 (TR 2) TITLE COMMITMENT NO. NCS-1015359-ONT1: TITLE TO SAID ESTATE OR INTEREST AT THE DATE HEREOF IS VESTED IN

KELLY'S LEGACY LLC, A CALIFORNIA LIMITED LIABILITY COMPANY TITLE REPORT 3 (TR 3) TITLE COMMITMENT NO. NCS-1044471-ONT1: TITLE TO SAID ESTATE OR INTEREST AT THE DATE HEREOF IS VESTED IN JAGAN N. BANSAL AND MADHU B. BANSAL, OR THE SURVIVOR OF THEM, TRUSTEES OR SUCCESSOR TRUSTEES U/D/T MARCH 11, 1998 FBO THE BANSAL FAMILY

2. PROJECT ADDRESSES: TR 1 - 21875 BAY AVENUE 21917 BAY AVENUE

VACANT LAND 21891 BAY AVENUE MORENO VALLEY, CALIFORNIA 3. ASSESSOR'S PARCEL NUMBERS: TR 1-1 - APN: 263-230-00 TR 1-2 - APN: 263-230-004 - APN: 263-230-025 - APN: 263-230-003

LAND DESCRIBED IN TITLE REPORT 1 (TR 1) NCS-1033339-ONT1: 133,608 S.F./ 3.069 ACRES LEGAL DESCRIPTION FFF: **EXISTING STREET DEDICATION AREA:** 0 S.F./ 0.000 ACRES PROPOSED STREET DEDICATION AREA: 925 S.F./ 0.021 ACRES

132,755 S.F./ 3.048 ACRES - PROP ST DED LAND DESCRIBED IN TITLE REPORT 2 (TR 2) NCS-1015359-ONT1: LEGAL DESCRIPTION FEE: 199,828 S.F./ 4.587 ACRES EXISTING STREET DEDICATION AREA: 160 S.F./ 0.003 ACRES 9,872 S.F./ 0.227 ACRES 189,796 S.F./ 4.357 ACRES PROPOSED STREET DEDICATION AREA: - EXIST ST DED - PROP ST DED

LAND DESCRIBED IN TITLE REPORT 3 (TR 3) NCS-1044471-ONT1. 92,036 S.F./ 2.113 ACRES LEGAL DESCRIPTION FEE: EXISTING STREET DEDICATION AREA: 0 S.F./ 0.000 ACRES 475 S.F./ 0.011 ACRES 91,551 S.F./ 2.102 ACRES PROPOSED STREET DEDICATION AREA: - PROP ST DED

SUM OF THE LAND SHOWN ABOVE DESCRIBED HEREON: LEGAL DESCRIPTION FEE: 425,534 S.F./ 9.769 ACRES EXISTING STREET DEDICATION AREA: 160 S.F./ 0.003 ACRES PROPOSED STREET DEDICATION AREA: <u>11.272 S.F./ 0.259 ACRES</u> 414,102 S.F./ 9.507 ACRES - EXIST ST DED - PROP ST DED

TITLE COMMITMENT TR 3 CONTAINS AN EXCEPTION FROM THE FEE AREA BEING THE SOUTHERLY 50' THEREOF. THIS AREA REQUIRES FURTHER RESEARCH AND/OR CITY ACTION TO BE INCLUDED BACK INTO THE FEE PARCEL, SUCH AS VACATION OR QUITCLAIM. SEE SURVEYOR'S NOTE 19. THE AREA ASSOCIATED WITH THE EXCEPTION IS 7,913 S.F. (0.181 AC). IT WOULD BRING THE TOTAL NET AREA OF THE PROJECT TO 422,015 S.F. (9.688 AC)

5. ZONING INFORMATION: (THE FOLLOWING ZONE DESIGNATIONS ARE PER CITY OF MORENO VALLEY DEPARTMENT OF ENGINEERING / MAPPING) GENERAL PLAN DESIGNATION: BP - BUSINESS PARK/LIGHT INDUSTRIAL ZONING DESIGNATION: BP - INDUSTRIAL/ BUSINESS PARK MARB COMPATIBILITY ZONE C1 SPECIAL ZONE:

NOTE: FOLLOWING ARE SELECTED ZONING AND/OR DEVELOPMENT REQUIREMENTS OF PARTICULAR RELEVANCE TO THE PROPERTY SHOWN HEREON, AND SHOULD NOT B CONSTRUED AS REPRESENTING THE TOTALITY OF SUCH REQUIREMENTS THAT MAY B ASSOCIATED WITH SAID PROPERTY. IT IS RECOMMENDED THAT INTERESTED PARTIES CONSULT AN OFFICIAL COPY OF THE COMPLETE MUNICIPAL ZONING CODE, AS WELL AS ANY EXISTING AGREEMENTS OR OTHER SIMILAR DOCUMENTS, FOR A GREATER DEMONSTRATION OF THE REQUIREMENTS ASSOCIATED WITH THE PROPERTY SHOWN

6. SELECTED ZONING REQUIREMENTS (BP-BUSINESS PARK/LIGHT INDUSTRIAL). (THE FOLLOWING REQUIREMENTS ARE PER CITY OF MORENO VALLEY ZONING CODE) 1) BUILDING SETBACK REQUIREMENTS (SECTION 9.05.040, TABLE 9.05.040-8): A MINIMUM FRONT SETBACK (PLOTTED HEREON) 20

(3' SETBACK PLOTTED HEREON)

THE MINIMUM LOT DEPTH: 200 FEET

B. MINIMUM INTERIOR SIDE SETBACK: STRUCTURES SHALL BE CONSTRUCTED ON THE PROPERTY LINE OR A MINIMUM OF THREE FEET FROM THE PROPERTY LINE. MINIMUM STREET SIDE SETBACK: 20' MINIMUM REAR SETBACK: STRUCTURES SHALL BE CONSTRUCTED ON THE PROPERTY LINE OR A MINIMUM OF THREE FEET FROM THE PROPERTY LINE.

T. WHEN ANY INDUSTRIAL DISTRICT ABUTS A PROPERTY IN ANY RESIDENTIAL DISTRICT. A MINIMUM BUILDING SETBACK EQUAL TO THE BUILDING HEIGHT, BUT NOT LESS THAN TWENTY (20) FEET SHALL BE REQUIRED FROM SUCH RESIDENTIAL DISTRICT. FURTHER, THE TEN (10) FEET OF SUCH SETBACK NEAREST THE DISTRICT BOUNDARY LINE SHALL BE LANDSCAPED. F. IN THE LI DISTRICT, INDUSTRIAL AND WAREHOUSE, STRUCTURES GREATER THAN FIFTY THOUSAND (50,000) SQUARE FEET IN BUILDING AREA SHALL BE SEPARATED FROM ANY RESIDENTIAL DISTRICT AS DETERMINED BY AN AIR QUALITY AND NOISE IMPACT ANALYSIS. THE MINIMUM SEPARATION DISTANCE FOR SUCH USES SHALL BE TWO HUNDRED FIFTY (250) FEET BETWEEN THE RESIDENTIAL DISTRICT AND THE TRUCK COURT OR LOADING AREA.

2) HEIGHT RESTRICTIONS. MAXIMUM HEIGHT = NONE STRUCTURE HEIGHT SHALL NOT EXCEED THE PROVISIONS ESTABLISHED BY THE MARCH AIR RESERVE BASE AIR INSTALLATION COMPATIBLE USE STUDY AND FEDERAL AVIATION ADMINISTRATION (FAA) PART 77 STANDARDS (CONICAL SURFACES REQUIREMENT—SEE MARCH ÍNLAND PORT AIRPORT LÀYOUT PLAN-APPROXIMATELY SHOWN ON MORENO VALLEY INDUSTRIAL PLAN MAP II-2 LOT AREA. WIDTH AND DEPTH (SECTION 9.05.040, TABLE 9.05.040-8): THE MINIMUM LOT AREA SHALL BE 1 ACRE. THE MINIMUM LOT WIDTH: 200 FFFT

4) PARKING SPACE REQUIREMENTS (SECTION 9.11.040, Table 9.11.040C-12): A. MANUFACTURING 1/500 SQ. FT. OF GROSS FLOOR AREA. RESEARCH AND DEVELOPMENT 1/350 SQ. FT. OF GROSS FLOOR AREA. WAREHOUSE AND DISTRIBUTION 1/1,000 SQ. FT. OF GROSS FLOOR AREA FOR THE FIRST 20,000 SQ. FT.; 1/EA. 2,000 SQ. FT. OF GROSS FLOOR AREA FOR THE SECOND 20,000 SQ. FT.; 1/EA. 4,000 SQ. FT. OF GROSS FLOOR AREA FOR AREAS IN EXCESS OF THE INITIAL 40,000 SQ. FI NOTE: TRAILER PARKING: PARKING STALLS FOR TRAILERS SHALL BE PROVIDED AT A

RATIO OF 1 STALL PER TRUCK LOADING DOCK DOOR. THIS IS IN ADDITION TO THE LOADING PARKING STALL ALREADY PROVIDED AT THE DOCK DOOR. MARCH AIR RESERVE BASE / INLAND PORT AIRPORT LAND USE COMPATIBILITY PLAN DATED: NOVEMBER 13, 2014. COMPATIBILITY ZONE FACTORS FOR C1 (TABLE MA-1) A. NOISE AND OVERFLIGHT FACTORS: NOISE IMPACT: MODERATE TO HIGH

WITHIN OR NEAR 60-CNEL CONTOUR SINGLE-EVENT NOISE MAY BE DISRUPTIVE TO NOISE-SENSITIVE LAND USE ACTIVITIES; AIRCRAFT <2,000 FEET ABOVE RUNWAY ELEVATION ON ARRIVAL AND GENERALLY <3,000 FEET ABOVE RUNWAY ELEVATION ON DEPARTURE SAFETY AND AIRSPACE PROTECTION FACTORS RISK LEVEL: MODERATE

1. BENEATH OR ADJACENT TO LOW ALTITUDE OVERFLIGHT CORRIDORS BASIC COMPATIBILITY CRITERIA FOR C1 (TABLE MA-2) DENSITY/INTENSITY STANDARDS RESIDENTIAL = ≤3.0 D.U./AC 2. OTHER USES = AVERAGE: 100 PEOPLE/AC; SINGLE ACRE: 250

3. NO REQUIREMENT FOR OPEN LAND PROHIBITED USES CHILDREN'S SCHOOLS, DAY CARE CENTERS, LIBRARIES HOSPITALS, CONGREGATE CARE FACILITIES, PLACES OF ASSEMBLY NOISE-SENSITIVE OUTDOOR NONRESIDENTIAL USES

4. HAZARDS TO FLIGHT D. OTHER DEVELOPMENT CONDITIONS CRITICAL COMMUNITY INFRASTRUCTURE FACILITIES DISCOURAGED ABOVEGROUND BULK STORAGE OF HAZARDOUS MATERIALS 3. SOUND ATTENUATION AS NECESSARY TO MEET INTERIOR NOISE LEVEL 4. AIRSPACE REVIEW REQ'D FOR OBJECTS >70 FT. TALL

ELECTROMAGNETIC RADIATION NOTIFICATION

6. DEED NOTICE AND DISCLOSURE

7. THE PROPERTY INDICATED HEREON IS SITUATED WITHIN THE FLOOD INSURANCE RATE MAP (F.I.R.M.) WITH MAP NO. 06065C0745G. EFFECTIVE DATE: AUGUST 28, 2008. COMMUNITY NUMBER: 065074 FOR CITY OF MORENO VALLEY. PANEL NUMBER: 0745. SUFFIX: "G", ZONE "X-UNSHADED" (AREAS DETERMINED TO BE OUTSIDE THE 0.2% ANNUAL CHANCE FLOODPLAIN).

8. SUBJECT SITE DESCRIBED AS TITLE REPORT TR 1 AND TR 2 ARE CURRENTLY UNDEVELOPED VACANT LAND AND HAVE ZERO PAVED AND PAINTED PARKING SPACES. SUBJECT SITE DESCRIBED AS TITLE REPORT TR 3 IS CURRENTLY DEVELOPED WITH SEVEN RESIDENTIAL UNITS AND HAS ZERO PAVED AND PAINTED PARKING SPACES ABOVE AND BEYOND THOSE USED FOR RESIDENTIAL PURPOSES.

9. GEOLOGICAL HAZARDS:

A. ALQUIST-PRIOLO SPECIAL STUDIES ZONES: THE STATE OF CALIFORNIA HAS NOT PROVIDED SUFFICIENT INFORMATION TO DETERMINE IF THE SUBJECT PROPERTY IS OUTSIDE OF ANY ALQUIST PRIOLO SPECIAL STUDIES

ZONES BECAUSE NO SPECIAL STUDIES ZONES OFFICIAL MAP FOR RIVERSIDE EAST QUADRANGLE HAS BEEN PUBLISHED AS OF THIS DATE.

B. SEISMIC HAZARD ZONES: THE STATE OF CALIFORNIA HAS NOT PROVIDED SUFFICIENT INFORMATION TO DETERMINE IF THE SUBJECT PROPERTY IS OUTSIDE OF ANY ZONE REQUIRING INVESTIGATION FOR LIQUEFACTION OR FOR EARTHQUAKE-INDUCED LANDSLIDES BECAUSE NO SEISMIC HAZARD ZONES OFFICIAL MAP FOR RIVERSIDE EAST QUADRANGLE HAS BEEN PUBLISHED AS OF

10. THIENES ENGINEERING, INC. HAS PERFORMED NO INDEPENDENT TITLE INVESTIGATION NOR OTHERWISE SEARCHED FOR EASEMENTS OF RECORD, ENCUMBRANCES, RESTRICTIVE COVENANTS. OWNERSHIP. TITLED EVIDENCE OR ANY OTHER SIMILAR INFORMATION THA MAY BE DISCLOSED BY AN ACCURATE AND CURRENT "ABSTRACT OF TITLE" OR "TITLE POLICY." EASEMENTS ARE SHOWN HEREON BASED ON INFORMATION DISCLOSED BY A TITLE REPORT, LISTED HEREON, WHICH HAS BEEN DRAFTED, AND IN SOME CASES UPDATED AND/OR REVISED, BY A TITLE INSURANCE COMPANY, ALSO LISTED HEREON, AND

11. SUBSURFACE AND ENVIRONMENTAL CONDITIONS WERE NOT EXAMINED OR CONSIDERED AS PART OF THIS SURVEY. 12. THIS SURVEY DOES NOT INCLUDE LOCATIONS OF OR ENCROACHMENTS BY SUB-SURFACE FOOTINGS AND/OR FOUNDATIONS OF BUILDINGS, WALLS OR OTHER IMPROVEMENTS SHOWN

SUPPLIED TO THE UNDERSIGNED THEREBY

ON THIS MAP. 13. SUBSTRUCTURE UTILITIES ARE SHOWN HEREON BASED SOLELY ON INFORMATION DISCLOSED TO UNDERSIGNED BY LOCAL, STATE AND FEDERAL GOVERNMENTAL AGENCIES AND/OR INFORMATION DISCLOSED TO UNDERSIGNED BY PRIVATE UTILITY COMPANIES. ALTHOUGH SAIL SUBSTRUCTURE UTILITIES SHOWN HEREON ARE BELIEVED TO BE REASONABLY ACCURATE PHYSICAL FIELD VERIFICATION OF THE CHARACTER AND LOCATIONS OF SAID SUBSTRUCTUR, UTILITIES IS REQUIRED. THIENES ENGINEERING, INC. MAKES NO GUARANTEE, WARRANTY O OTHER REPRESENTATION, EITHER EXPRESSLY OR IMPLIED, AS TO THE ACCURACY AND/OR THOROUGHNESS OF SUCH INFORMATION. THEREFORE, ALL GENERALIZED STATEMENTS SHOWN HEREON, INCLUDING BUT NOT LIMITED TO, "ALL UTILITIES," "ALL KNOWN UTILITIES," "A UTILITIES KNOWN TO THE UNDERSIGNED," AND THE LIKE, AS WELL AS REFERENCES TO LIS

OF UTILITIES ARE TO BE CONSTRUED AS BEING STRICTLY REFERENCES TO ONLY THOSE

UTILITIES DISCLOSED TO THE UNDERSIGNED BY SAID LOCAL, STATE AND FEDERAL

GOVERNMENTAL AGENCIES AND/OR INFORMATION DISCLOSED BY SAID PRIVATE UTILITY

COMPANIES, AND EXCLUDES ALL UTILITIES AND UTILITY—RELATED INFORMATION, IF ANY, WHICH HAS NOT BEEN DISCLOSED TO THE UNDERSIGNED.

14. AS A MATTER OF POLICY, ONLY OFFICIALLY RELEASED COPIES OF THIS SURVEY HAVE A SIGNATURE TOGETHER WITH THE RELEASE/REVISION DATE(S) SHOWN. ANY MODIFICATIONS, UPDATES, OR REVISIONS WITH THEIR EFFECTIVE RELEASE DATES WILL BE SHOWN THEREON. ANY PARTIES REQUIRING INFORMATION WHICH CANNOT BE DERIVED FROM THIS SURVEY AFTER THE INITIAL RELEASE DATE ARE ADVISED TO CONTACT THE OFFICE OF THE PREPARER TO INQUIRE ON THE PRESENT STATUS OF THE SURVEY AND IF LATER VERSIONS HAVE BEEN RELEASED. COPIES OF THIS SURVEY LACKING THE HEREIN ABOVE MENTIONED SIGNATURE ARE TO BE CONSIDERED AS UNOFFICIAL VERSIONS.

15. PHOTOGRAMMETRIC MAPPING PROCEDURES MAY HAVE BEEN UTILIZED AS THE BASIS FOR THE LOCATION OF CERTAIN FEATURES SHOWN HEREON (EXCLUDING BOUNDARIES) WHERE GROUND MEASUREMENTS ARE NOT OTHERWISE NECESSÀRY TO LOCATE THOSE FEATURES TO AN APPROPRIATE AND ACCEPTABLE ACCURACY RELATIVE TO A NEARBY BOUNDARY. THE MAP ACCURACY STANDARD SUPPLIED BY THE PHOTOGRAMMETRIST INDICATES THAT NINETY (90) PERCENT OF ALL PLANIMETRIC FEATURES WHICH ARE WELL-DEFINED ON THE PHOTOGRAPHS ARE PLOTTED SO THAT THEIR POSITION ON THE FINISHED MAPS SHALL BE ACCURATE TO WITHIN 0.5 FEET OF THEIR TRUE COORDINATE POSITION, WHICH COULD B. DETERMINED BY TEST SURVEYS. NONE OF THE FEATURES TESTED SHOULD BE MISPLACED BY MORE THAN 1.0 FEET IN SUCH A TEST SURVEY. IF CONTOURS ARE SHOWN HEREON AND IF SAID CONTOURS WERE PLOTTED BY PHOTOGRAMMETRIC MAPPING PROCEDURES, THEN NINETY (90) PERCENT OF THE ELEVATIONS DETERMINED FROM THE SOLID-LINE CONTOURS SHALL HAVE ACCURACY WITH RESPECT TO TRUE ELEVATION OF ONE—HALF (1/2) CONTOUR INTERVAL OR BETTER. THE REMAINING TEN (10) PERCENT OF SUCH LEVATIONS SHALL BE NOT IN ERROR BY MORE THAN ONE CONTOUR INTERVAL. IN DENSELY WOODED AREAS WHERE HEAVY BRUSH OR TREE COVER OBSCURES THE GROUND. THE CONTOURS ARE SHOWN AS DASHED LINES AND THEY ARE PLOTTED AS ACCURATELY AS POSSIBLE UNDER THOSE CONDITIONS. NINETY (90) PERCENT OF ALL SPOT ELEVATIONS PLOTTED BY PHOTOGRAMMETRIC MAPPING PROCEDURÉS SHALL HAVE AN ACCURACY OF AT LEAST ONE-FORTH (1/4) THE CONTOUR INTERVAL. THE REMAINING TEN (10) PERCENT SHALL BE NOT IN ERROR BY MORE THAN ONE-HALF (1/2) THE CONTOUR INTERVAL.

16. IN THE PROCESS OF CONDUCTING OUR FIFLDWORK WE DID NOT FIND EVIDENCE OF RECENT EARTH MOVING WORK, BUILDING CONSTRUCTION OR BUILDING ADDITIONS OVER AND ABOVE SITE IMPROVEMENTS DELINEATED HEREON.

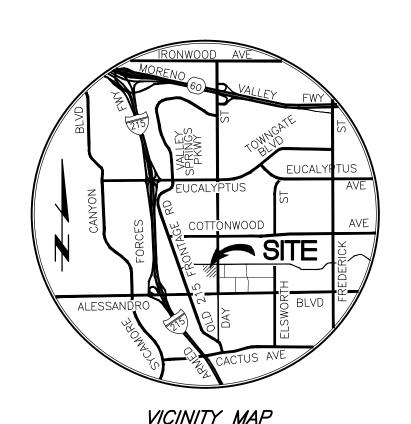
17. THERE IS NO OBSERVABLE EVIDENCE OF CHANGES IN STREET RIGHT-OF-WAY LINES. RECENT STREET OR SIDEWALK CONSTRUCTION OR REPAIRS OVER AND ABOVE SI IMPROVEMENTS DELINEATED HEREON

18. IN CONDUCTING OUR FIELDWORK WE DID NOT FIND ANY MARKERS PLACED ON THE SITE BY A QUALIFIED SPECIALIST TO DELINEATE WETLANDS. 19. THE UNDERSIGNED BELIEVES THE DEED RECORDED JANUARY 24, 1964 IN BOOK 3592

PAGE 514 OF OFFICIAL RECORDS OF RIVERSIDE COUNTY CALIFORNIA CITED ABOVE HAS


SEVERAL LATENT AMBIGUITIES AS FOLLOWS: 1. IT DOES NOT HAVE A NAMED AN ENTITY TO WHICH THIS DEDICATION WAS MADE T WAS NOT ACCEPTED BY ANY GOVERNMENTAL ENTITY. 3. IT IS NOT RECOGNIZED BY THE COUNTY ASSESSOR AS A PUBLIC ROAD DEDICATION. SUCH, THE TITLE COMPANY IS REQUESTED TO REVIEW DOCUMENT TO CONSIDER IF

IT SHOULD BE TREATED AS AN OFFER OF DEDICATION THAT HAS NOT YET BEEN ACCEPTED AND THAT THE LAND BE RETAINED AS PART OF THE ORIGINAL FEE PARCEL



# SURVEYOR'S CERTIFICATE:

TO MOLTO PROPERTIES, LLC; AND TO FIRST AMERICAN TITLE INSURANCE COMPANY: THIS IS TO CERTIFY THAT THIS MAP OR PLAT AND THE SURVEY ON WHICH IT IS BASED WERE MADE IN ACCORDANCE WITH THE 2016 MINIMUM STANDARD DETAIL REQUIREMENTS FOR ALTA/NSPS LAND TITLE SURVEYS, JOINTLY ESTABLISHED AND ADOPTED BY ALTA AND NSPS, AND INCLUDES ITEMS 2, 3, 4, 6(A), 6(B), 7(A), 7(B)(1), 7(C), 8, 9, 11, 13, 14, 15, 16, 17, 18 AND 20 OF TABLE A THEREOF. HÉ FIELDWORK WAS COMPLETED ON DECEMBER 07, 2020.



SHEET INDEX: SHEET 1: SURVEYOR'S NOTES, CERTIFICATE & TITLE REPORT SHEET 2: BOUNDARY ESTABLISHMENT & EASEMENTS SHEET 3: DETAIL MAP SHEET

Last Update: 12/30/20 0:\3900-3999\3930\3930ALTA1.dwg

Thienes Engineering, Inc.

BAY and DAY INDUSTRIAL BUILDING

ALTA/NSPS LAND TITLE SURVEY SOUTHWEST CORNER OF BAY AVENUE

AND DAY STREET DRAWN BY: KCP CHECKED BY: DHH SCALE: NONE DATE: DECEMBER, 2020

J.N. 3930

SHEET 1 OF 2

CALIFORNIA

ALESSANDRO BLVD. 175 FEET WEST OF FREDERICK STREET, 48 FEET NORTH OF ALESSANDRO BLVD., 4 FEET SOUTHWEST OF A GAS STATION LIGHT STANCHION AT THE SOUTH END AND INSIDE OF A 4 INCH HIGH CONCRETE PLANTER SET A BRASS DISK MARKED M-61-69 IN THE TOP OF A CONCRETE POST. "NO MARKER POST SET". ELEVATION = 1569.963

RIVERSIDE COUNTY BENCHMARK DESIGNATION "M-61-69

BRASS DISK AT THE NORTHWEST CORNER OF FREDERICK STREET AND

PLANE COORDINATE SYSTEM (CCS83), ZONE 6, NORTH AMERICAN DATUM 1983 (NAD83) BASED LOCALLY ON CONTINUOUSLY OPERATING REFERENCE STATIONS (CORS) "MLFP" AND "P584" AS BEING NORTH 84°41'07.4104" WEST (BASIS OF BEARINGS) (GRID) AND REPRESENTED HEREON BY THE CENTERLINE OF ALESSANDRO AVENUE AS BEING NORTH 89°14'42" EAST. (2010.0 EPOCH)

THE BASIS OF BEARINGS FOR THIS SURVEY IS THE CALIFORNIA STATE

BASIS OF BEARINGS:

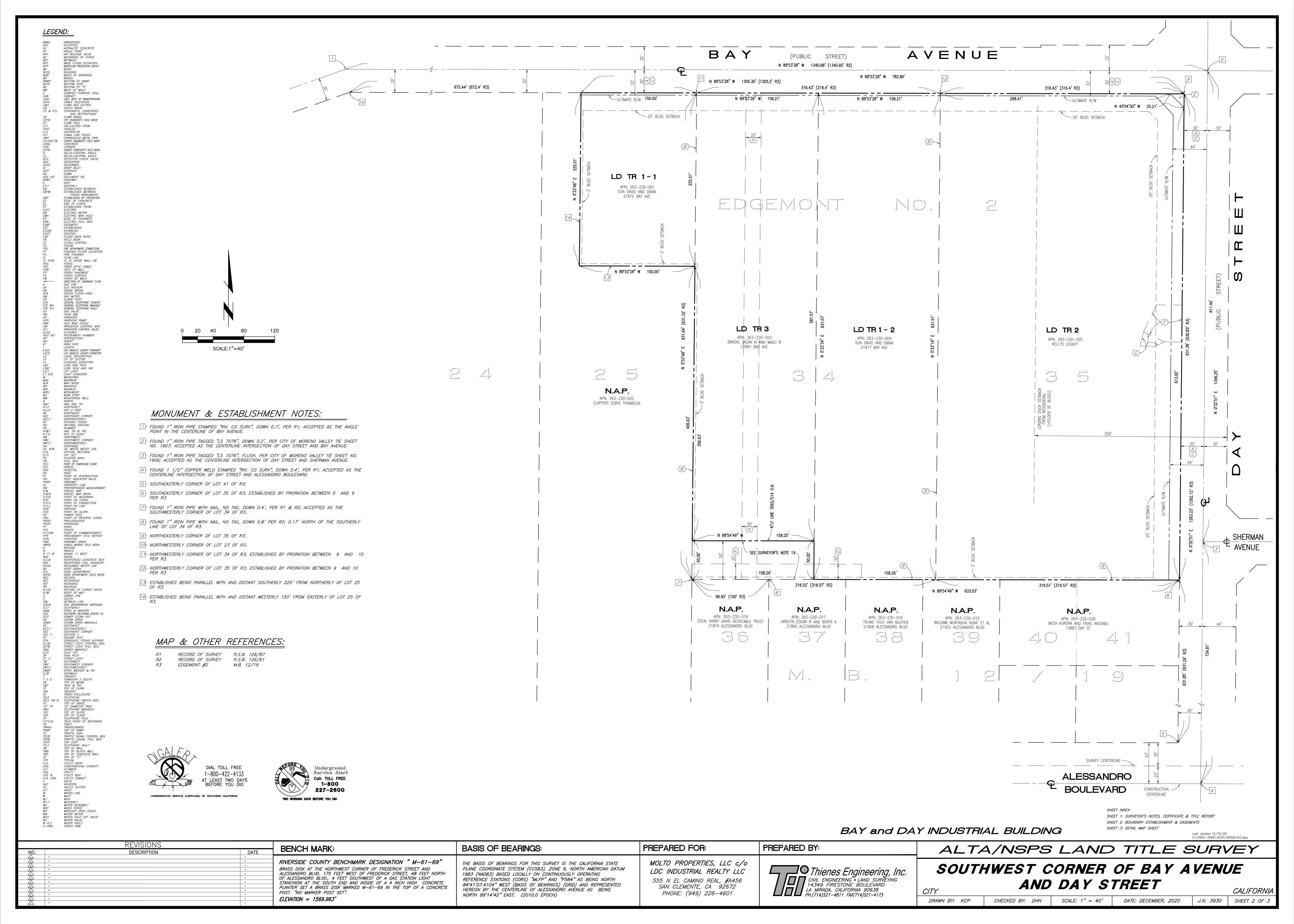
LDC INDUSTRIAL REALTY LLC 555 N EL CAMINO REAL, #A456 SAN CLEMENTE, CA 92672 PHONE: (949) 226-4601

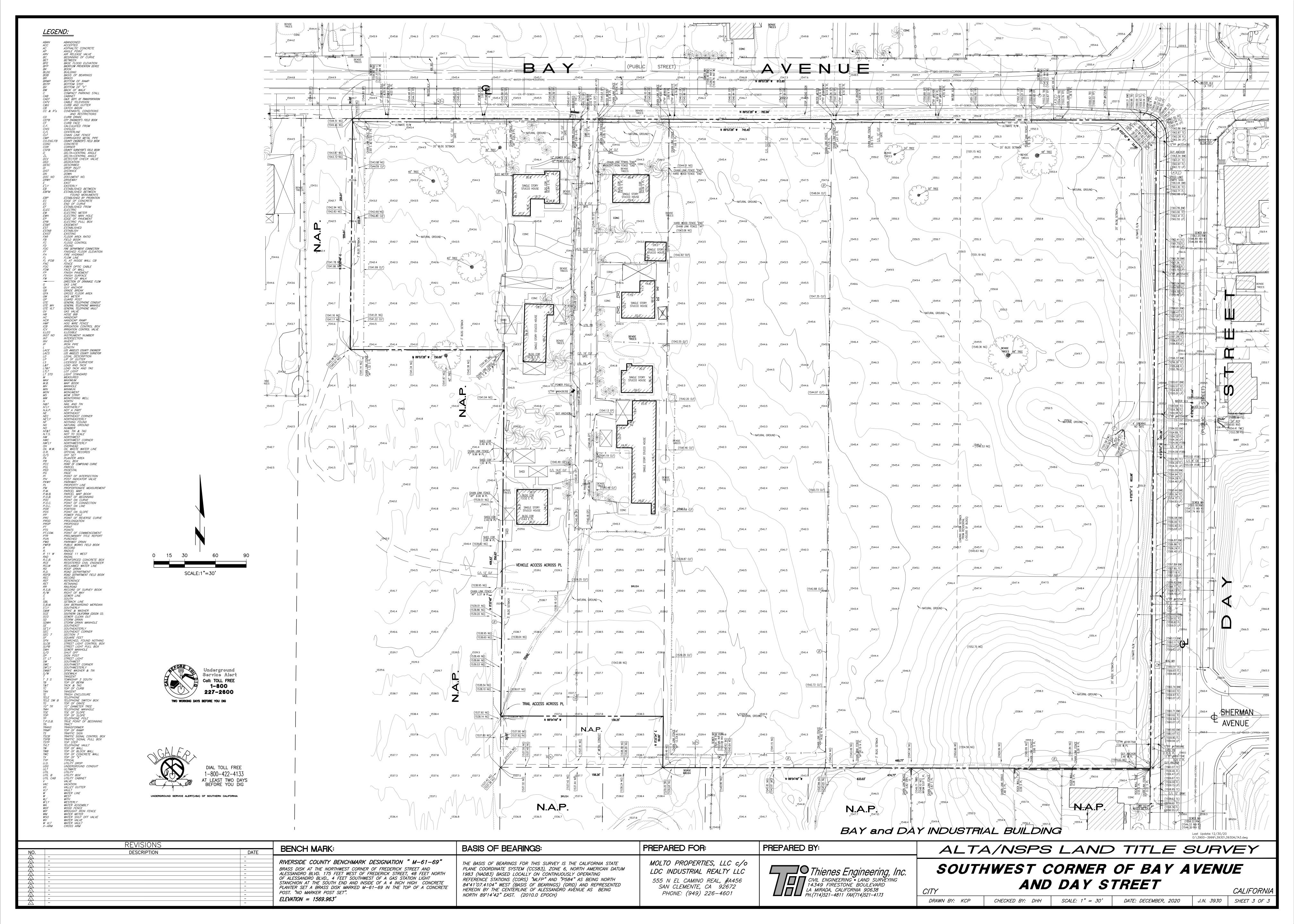
MOLTO PROPERTIES, LLC c/o

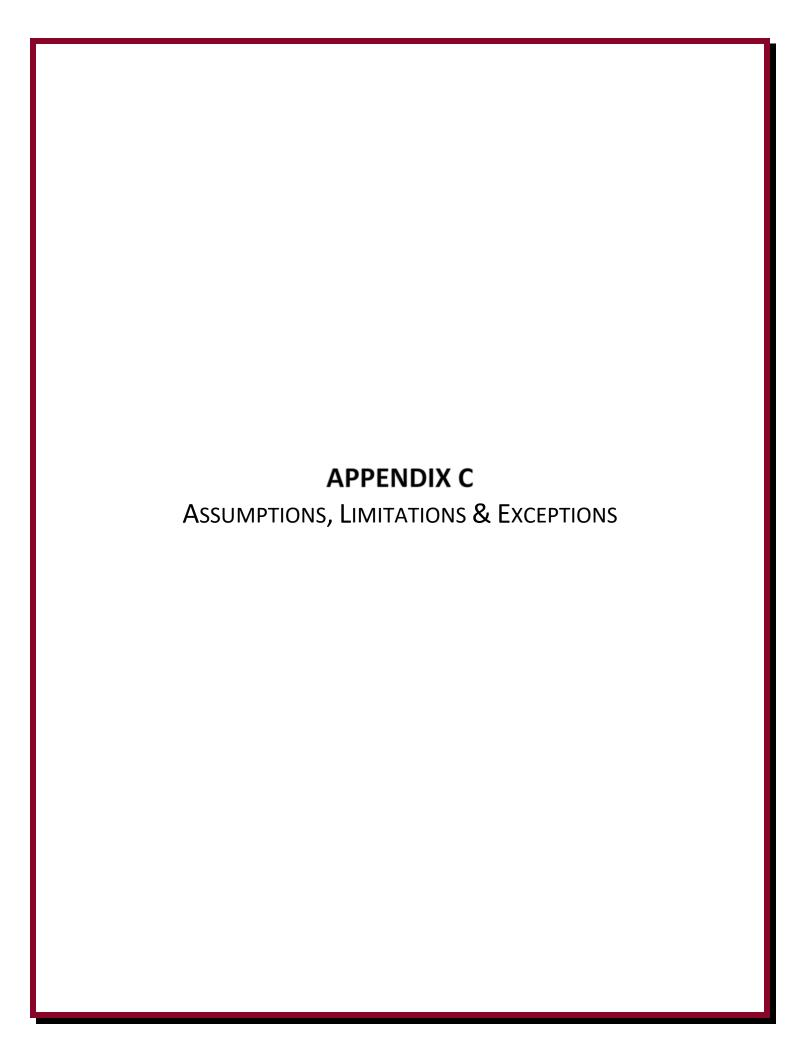
PREPARED FOR:

CIVIL ENGINEERING • LAND SURVEYING LA MIRADA, CALIFORNIA 90638

14349 FIRESTONE BOULEVARD PH.(714)521-4811 FAX(714)521-4173







# **Assumptions, Limitations & Exceptions**

This ESA represents V3's professional experience and judgment, and a good faith effort to obtain all available information. Information provided to V3 by the USER, User representatives, site contacts, and others contacted in this regard, have been accepted in good faith and assumed to be accurate, unless contradicted by more credible information. It is to be understood that V3 assumes no responsibility or liability for the accuracy of such documents or accuracy or withholding of information by any of the involved parties, that could affect the transaction. A reasonable attempt was made to obtain all information pertinent to the work scope; however, not all such information may have been received by the data of issuance of the report. Such instances are identified within this report. Consideration of such missing information is beyond the scope of this assessment.

State and federal laws and regulations referenced in this report are provided for information purposes and should not be construed as legal opinion or recommendation.

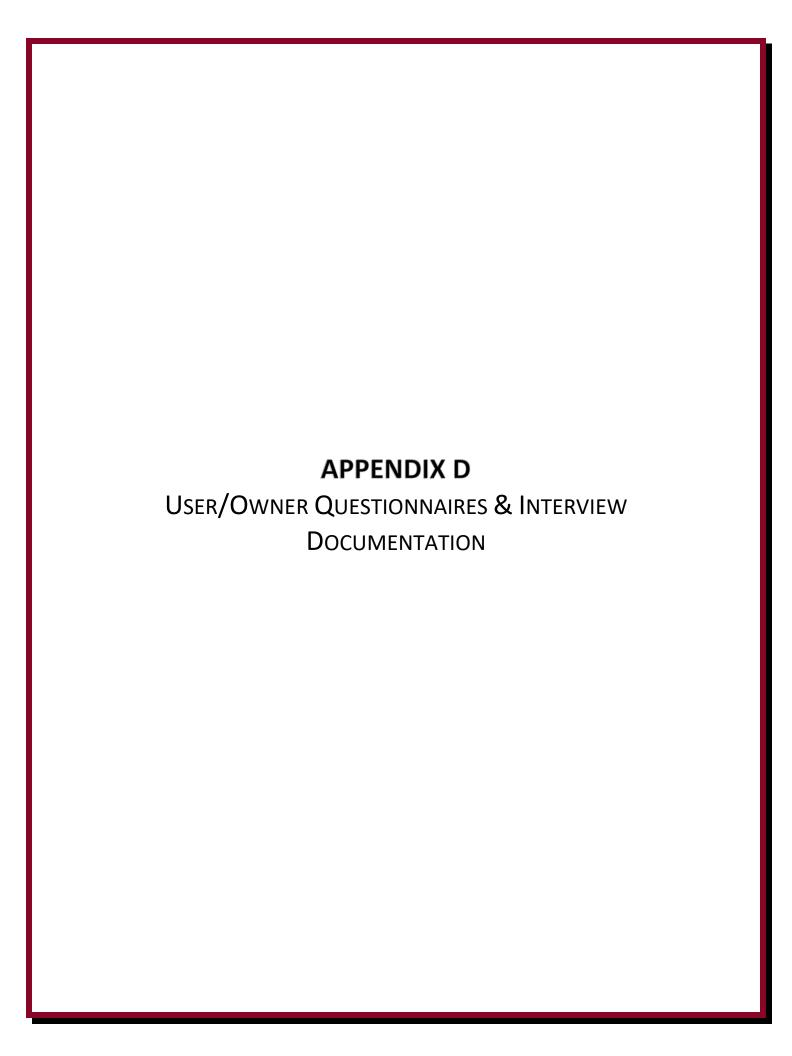
The ASTM Standard and the AAI Rule identify specific limitations to the due diligence process. These limitations provide guidance for the environmental professional and the User, in determining whether all appropriate inquiry has been conducted. The identified limitations include the following:

- No ESA can wholly eliminate uncertainty regarding the potential for RECs in connection with a property. Certain environmental conditions may exist on the site that are beyond the scope of these identified standards, but may warrant consideration.
- All appropriate inquiry does not mean an exhaustive assessment of a clean property.
- Not every property will warrant the same level of assessment.
- It should not be concluded or assumed that an inquiry was not all appropriate inquiry merely because the inquiry did not identify recognized environmental conditions in connection with a property.
- In the event data gaps are identified, the Environmental Professional will endeavor to comment upon the significance of those data gaps. However, the Environmental Professional cannot, and does not warrant or guarantee that no significant events, releases, or conditions arose, during the periods of such data gaps.

The AAI standard indicates that an ESA is valid for a time period of 6 months. Subsequent to this time period, the ESA must be updated in accordance with AAI guidance.

As indicated previously, an ESA is performed for the purpose of satisfying one of the requirements to qualify as an *innocent landowner*, *contiguous property owner*, or *bona fide prospective purchaser*, relative to potential CERCLA liability. It does not address additional requirements in this regard. Such additional requirements include that landowners must meet *Continuing Obligations* to achieve and maintain *LLPs*. Continuing obligations include "(1) complying with *land use restrictions* and *institutional controls*; (2) taking reasonable steps with respect to *hazardous substance* releases; (3) providing full cooperation, assistance, and access to persons that are authorized to conduct response actions or natural resource restoration; (4) complying with information requests and administrative subpoenas; and (5) providing legally required notices.

The findings, opinions and conclusions of this report are not scientific certainties, but rather, probabilities based on professional judgment concerning the significance of the data gathered during the course of the environmental investigation. V3 is not able to represent that the site or adjoining land contains no hazardous waste, oil, or other latent conditions beyond that detected or observed by V3 during the ESA. The possibility always exists for contaminants to migrate through surface water, air, or groundwater. The ability to completely address the environmental risk associated with transport in these media is beyond the scope of this investigation.





# OWNER QUESTIONNAIRE PHASE I ENVIRONMENTAL SITE ASSESSMENT

SITE NA	ME:	2.29 acres +	0.77 acres (Su	ın)
SITE AD	DRESS:	SW of Bay A	venue and Da	y Street, Moreno Valley, CA
Please s	end any a	available or re	asonably asce	ertainable documents listed below to V3.
	-	mation provid		
	F	Available		
	Exists	Available	Unknown	Fig. in a green tel City Assessment Demonts
				Environmental Site Assessment Reports
				Environmental Audit Reports
				Environmental Permits (air, wastewater, etc.)
				Registrations for Underground and Aboveground Storage Tanks
				Material Safety Data Sheets
				Community Right-to-Know Plan
				Safety Plan
				Preparedness and Prevention Plan
				Spill Prevention, Countermeasure and Control Plan
				Reports on Site/Area Geology/Hydrogeology
				Notices of Violation of Environmental Laws
			$\boxtimes$	Environmental Lien Encumbering the Property
				Hazardous Waste Generator Notices or Reports
				Geotechnical Studies
				Chain-of-Title Search (record of historical property ownership, not the same as a title commitment)
				Site Plan\Plat of Survey\Alta Survey
Proceed	dings Invo	olving the Pro	oertv	
			-	ge or experience that is material to recognized environmental conditions
	=	ion with the p	_	e of experience that is material to recognized environmental conditions
	Yes 🛭	No If Yes,	explain.	
	-	ve actual knov omparable pro	_	ne purchase price of the property is significantly less than the purchase
	Yes 🛭	No If Yes,	explain.	

3.	Do you have actual knowledge of any environmental liens or activity and land use limitations encumbering the property?
	☐ Yes ☒ No If Yes, explain.
4.	Do you have actual knowledge or experience that would provide important information about previous ownership or uses of the property that may be material to identifying recognized environmental conditions?
	☐ Yes ☒ No If Yes, explain.
5.	Do you know of any pending, threatened, or past <u>litigation</u> relevant to Hazardous Substances or Petroleum Products in, on or from the Property?
	Yes No If Yes, explain.
6.	Do you know of any pending, threatened, or past <u>administrative</u> proceedings relevant to Hazardous Substances or Petroleum Products in, on or from the Property?
	Yes No If Yes, explain.
7.	Do you know of any pending, threatened, or past notices from any governmental entity regarding any possible violation of environmental laws or possible liability relating to Hazardous Substances or Petroleum Products in, on or from the Property?
	☐ Yes ☒ No If Yes, explain.

#### SITE INFORMATION AND HISTORICAL USE

The following information is used to assist the performance of V3's environmental site assessment of the Site (*property*). Please provide any information to the best of your knowledge; if provided previously, please reference the communication. The following questions are directed to the property owner, key site manager (if any identified), occupants and User (if different from property owner).

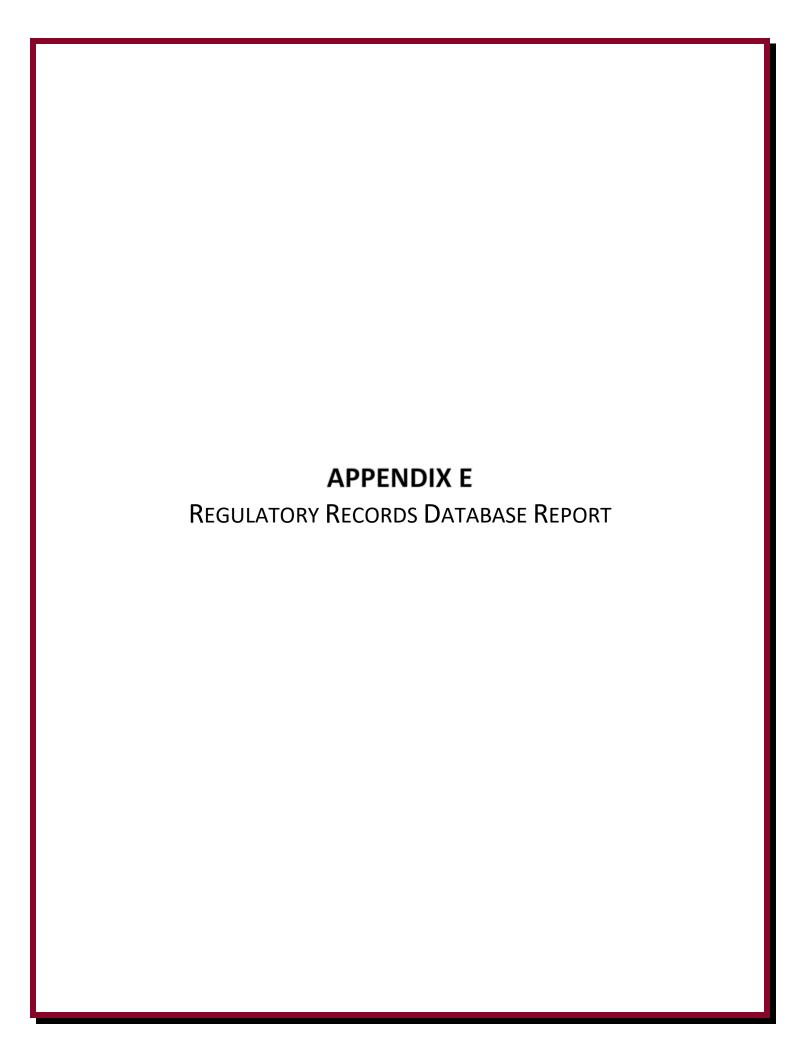
1. To your knowledge, why is this Phase I ESA being performed?

To assist the buyer in determining if the land is suitable for a commercial project.

cumentation showing <i>property</i> location and
cumentation showing <i>property</i> location and
umentation showing <i>property</i> location and
past, land uses of the Site? (If known, please ier). List any known current and past tenants regarding prior occupant business practice(s
rust
than 10 years
(s) of construction? Also give building square
or vapor intrusion associated with on-site oures on nearby adjoining properties? <b>Not to</b>

	Do yo	ou have any knowledge of:	
	a)	underground storage tanks and/or aboveground storage tanks, on or near the plf so, where? What were the contents, tank size, age, etc.? Any known abandoned, what year? <b>Not to my knowledge</b>	
	b)	areas of other chemical storage on or near the property? (Past or present) If chemicals, any known releases? If a release occurred, when? <b>Not to my know</b>	
		nerbicide or pesticide use on land? If so, have any spills or problems occurred or lot to my knowledge	n-site during application?
10.		ou have any knowledge of environmental incidents that have occurred on or no ently lf so, what was the nature of the incident and where did it occur? <b>Not to m</b>	
11.	-	ou have any knowledge of active or abandoned water wells or septic systems on the system of the syst	
	-	on responsible for filling out this form should sign below:	
		ne: Thomas P. Harris	
		pany:	
		5/21	
		mail: 949-293-4395/tom_harris@kingston.com	

9.



Lots#29 Burden, 30 Harris and 31 Bansal Southwest of Bay Avenue and Day Street Moreno Valley, CA 92553

Inquiry Number: 6289206.2s

December 04, 2020

# The EDR Radius Map™ Report with GeoCheck®



# **TABLE OF CONTENTS**

SECTION	PAGE
Executive Summary	ES1
Overview Map.	2
Detail Map.	
Map Findings Summary	4
Map Findings.	9
Orphan Summary.	219
Government Records Searched/Data Currency Tracking	GR-1
GEOCHECK ADDENDUM	
Physical Setting Source Addendum	A-1
Physical Setting Source Summary	A-2
Physical Setting SSURGO Soil Map.	A-5
Physical Setting Source Map.	<b>A-1</b> 1
Physical Setting Source Map Findings	A-13
Physical Setting Source Records Searched	PSGR-1

**Thank you for your business.**Please contact EDR at 1-800-352-0050 with any questions or comments.

#### **Disclaimer - Copyright and Trademark Notice**

This Report contains certain information obtained from a variety of public and other sources reasonably available to Environmental Data Resources, Inc. It cannot be concluded from this Report that coverage information for the target and surrounding properties does not exist from other sources. NO WARRANTY EXPRESSED OR IMPLIED, IS MADE WHATSOEVER IN CONNECTION WITH THIS REPORT. ENVIRONMENTAL DATA RESOURCES, INC. SPECIFICALLY DISCLAIMS THE MAKING OF ANY SUCH WARRANTIES, INCLUDING WITHOUT LIMITATION, MERCHANTABILITY OR FITNESS FOR A PARTICULAR USE OR PURPOSE. ALL RISK IS ASSUMED BY THE USER. IN NO EVENT SHALL ENVIRONMENTAL DATA RESOURCES, INC. BE LIABLE TO ANYONE, WHETHER ARISING OUT OF ERRORS OR OMISSIONS, NEGLIGENCE, ACCIDENT OR ANY OTHER CAUSE, FOR ANY LOSS OF DAMAGE, INCLUDING, WITHOUT LIMITATION, SPECIAL, INCIDENTAL, CONSEQUENTIAL, OR EXEMPLARY DAMAGES. ANY LIABILITY ON THE PART OF ENVIRONMENTAL DATA RESOURCES, INC. IS STRICTLY LIMITED TO A REFUND OF THE AMOUNT PAID FOR THIS REPORT. Purchaser accepts this Report "AS IS". Any analyses, estimates, ratings, environmental risk levels or risk codes provided in this Report are provided for illustrative purposes only, and are not intended to provide, nor should they be interpreted as providing any facts regarding, or prediction or forecast of, any environmental risk for any property. Only a Phase I Environmental Site Assessment performed by an environmental professional can provide information regarding the environmental risk for any property. Additionally, the information provided in this Report is not to be construed as legal advice.

Copyright 2020 by Environmental Data Resources, Inc. All rights reserved. Reproduction in any media or format, in whole or in part, of any report or map of Environmental Data Resources, Inc., or its affiliates, is prohibited without prior written permission.

EDR and its logos (including Sanborn and Sanborn Map) are trademarks of Environmental Data Resources, Inc. or its affiliates. All other trademarks used herein are the property of their respective owners.

A search of available environmental records was conducted by Environmental Data Resources, Inc (EDR). The report was designed to assist parties seeking to meet the search requirements of EPA's Standards and Practices for All Appropriate Inquiries (40 CFR Part 312), the ASTM Standard Practice for Environmental Site Assessments (E 1527-13), the ASTM Standard Practice for Environmental Site Assessments for Forestland or Rural Property (E 2247-16), the ASTM Standard Practice for Limited Environmental Due Diligence: Transaction Screen Process (E 1528-14) or custom requirements developed for the evaluation of environmental risk associated with a parcel of real estate.

#### TARGET PROPERTY INFORMATION

#### **ADDRESS**

SOUTHWEST OF BAY AVENUE AND DAY STREET MORENO VALLEY, CA 92553

#### **COORDINATES**

Latitude (North): 33.9196640 - 33° 55' 10.79" Longitude (West): 117.2800120 - 117° 16' 48.04"

Universal Tranverse Mercator: Zone 11 UTM X (Meters): 474116.6 UTM Y (Meters): 3753089.8

Elevation: 1552 ft. above sea level

#### USGS TOPOGRAPHIC MAP ASSOCIATED WITH TARGET PROPERTY

Target Property Map: 5641312 RIVERSIDE EAST, CA

Version Date: 2012

#### **AERIAL PHOTOGRAPHY IN THIS REPORT**

Portions of Photo from: 20140527 Source: USDA

### MAPPED SITES SUMMARY

Target Property Address: SOUTHWEST OF BAY AVENUE AND DAY STREET MORENO VALLEY, CA 92553

Click on Map ID to see full detail.

MAP ID	SITE NAME	ADDRESS		RELATIVE ELEVATION	DIST (ft. & mi.) DIRECTION
Reg	MARCH AIR FORCE BASE		DOD	Same	1 ft.
Reg	MARCH AIR FORCE BASE	22 CSG/CC	NPL, SEMS, RCRA-LQG, US ENG CONTROLS, US INST.	Same	1026, 0.194, WSW
A1	MOJICA SMOG & TIRES	21866 ALESANDRO BLVD	RCRA NonGen / NLR	Lower	590, 0.112, SSW
A2	BARONS AUTO SERVICE	21866 ALESSANDRO BLV	CERS HAZ WASTE, HAZNET, CERS, HWTS	Lower	590, 0.112, SSW
A3	CHARLEBOIS LIQUORS	21840 ALESSANDRO BLV	LUST, HIST UST, Cortese, HIST CORTESE, CERS	Lower	619, 0.117, SSW
A4	LESSAS AUTO PARTS	21820 ALESSANDRO BLV	EDR Hist Auto	Lower	621, 0.118, SSW
A5	MY TRAN E SHOP LLC	21891 ALESSANDRO BLV	RCRA NonGen / NLR	Lower	775, 0.147, SSW
A6	MY TRAN E SHOP LLC	21891 ALESSANDRO BLV	CERS HAZ WASTE, SWEEPS UST, CA FID UST, HAZNE	T, Lower	775, 0.147, SSW
A7	MY TRAN E SHOP LLC	21891 ALESSANDRO BLV	RCRA-SQG, FINDS, ECHO	Lower	775, 0.147, SSW
B8	URENAS AUTOPART & SV	13718 HWY 215	RCRA-SQG, FINDS, ECHO	Lower	920, 0.174, West
C9	GAS 4 LESS	22144 ALESSANDRO BLV	LUST	Higher	927, 0.176, SE
C10	GAS 4 LESS	22144 ALESSANDRO BLV	LUST, Cortese, HIST CORTESE, CERS	Higher	927, 0.176, SE
C11	FLITE CHIEF	22144 ALESSANDRO BLV	SWEEPS UST, CA FID UST	Higher	927, 0.176, SE
C12	GAS 4 LESS/FLITE CHI	22144 ALESSANDRO BLV	LUST	Higher	1030, 0.195, SE
B13	ACCUTURN CORPORATION	7189 OLD 215 FRONTAG	RCRA NonGen / NLR	Lower	1047, 0.198, West
B14	ACCUTURN CORPORATION	7189 OLD 215 FRONTAG	CERS HAZ WASTE, CERS	Lower	1047, 0.198, West
D15	RIVERSIDE SHELL	2646 E ALESSANDRO BL	CERS HAZ WASTE, CERS TANKS, CERS	Lower	1227, 0.232, WSW
D16	RIVERSIDE SHELL	2646 E ALESSANDRO BL	UST	Lower	1227, 0.232, WSW
17	COUNTY FIRE - EDGEMO	22055 COTTONWOOD AVE	SWEEPS UST, CA FID UST	Lower	1289, 0.244, NNE
18	SUPREME TRUCK BODIES	22135 ALESSANDRO BLV	RCRA-LQG, CERS HAZ WASTE, EMI, NPDES, WDS, CE	RS Higher	1320, 0.250, SE
D19	ARCO AM/PM	2624 ALESSANDRO BLVD	LUST, SWEEPS UST, Cortese, CERS	Lower	1515, 0.287, WSW
D20	ARCO #6345	2624 E ALESSANDRO BL	LUST	Lower	1515, 0.287, WSW
21	ARCO #6345	2624 ALESSANDRO BLVD	LUST	Lower	1532, 0.290, WSW
22	HOWARD LEE PROPERTY	13390 HIGHWAY 215	LUST, Cortese, HIST CORTESE, CERS	Lower	2498, 0.473, NW
23	SHELL MORENO	13260 HIGHWAY 215	LUST, Cortese, Notify 65, CERS	Lower	3120, 0.591, NW
24	ALPER CLEANERS	14420 ELSWORTH ST.,	ENVIROSTOR	Higher	3857, 0.730, SE
25	TOWNGATE ELEMENTARY	ELSWORTH STREET/DRAC	ENVIROSTOR, SCH	Higher	3972, 0.752, NE
26	EDGEMONT ELEMENTARY	21790 EUCALYPTUS AVE	ENVIROSTOR, SCH, CIWQS	Lower	4016, 0.761, NNW
27	UNOCAL #7811/RIVERSI	22255	LUST, Cortese, HIST CORTESE, Notify 65, CERS	Higher	4407, 0.835, NNE
28	ROBERTSONS READY MIX	12890 DAY ST	LUST, CERS HAZ WASTE, SWEEPS UST, CA FID UST,	. Higher	4649, 0.880, North
29	MARCH USAR	3,545 ACRES; E. OF R	ENVIROSTOR	Higher	4678, 0.886, SSW

### TARGET PROPERTY SEARCH RESULTS

The target property was not listed in any of the databases searched by EDR.

### **DATABASES WITH NO MAPPED SITES**

No mapped sites were found in EDR's search of available ("reasonably ascertainable ") government records either on the target property or within the search radius around the target property for the following databases:

#### STANDARD ENVIRONMENTAL RECORDS

Federal NPL site list	
Proposed NPL	Proposed National Priority List Sites
NPL LIENS	- Federal Superiund Liens
Federal Delisted NPL site li	st
Delisted NPL	National Priority List Deletions
Federal CERCLIS list	
FEDERAL FACILITY	Federal Facility Site Information listing
Federal CERCLIS NFRAP s	ite list
SEMS-ARCHIVE	Superfund Enterprise Management System Archive
Federal RCRA CORRACTS	facilities list
CORRACTS	. Corrective Action Report
Federal RCRA non-CORRA	CTS TSD facilities list
RCRA-TSDF	RCRA - Treatment, Storage and Disposal
Federal RCRA generators li	ist
RCRA-VSQG	RCRA - Very Small Quantity Generators (Formerly Conditionally Exempt Small Quantity Generators)
Federal institutional contro	ls / engineering controls registries
LUCIS	Land Use Control Information System
Federal ERNS list	
ERNS	Emergency Response Notification System

State- and tribal - equivalent NPL

RESPONSE...... State Response Sites

State and tribal landfill and/or solid waste disposal site lists

SWF/LF..... Solid Waste Information System

State and tribal leaking storage tank lists

INDIAN LUST..... Leaking Underground Storage Tanks on Indian Land

CPS-SLIC..... Statewide SLIC Cases

State and tribal registered storage tank lists

FEMA UST...... Underground Storage Tank Listing

AST....... Aboveground Petroleum Storage Tank Facilities INDIAN UST....... Underground Storage Tanks on Indian Land

State and tribal voluntary cleanup sites

INDIAN VCP......Voluntary Cleanup Priority Listing VCP.....Voluntary Cleanup Program Properties

State and tribal Brownfields sites

BROWNFIELDS..... Considered Brownfieds Sites Listing

ADDITIONAL ENVIRONMENTAL RECORDS

Local Brownfield lists

US BROWNFIELDS..... A Listing of Brownfields Sites

Local Lists of Landfill / Solid Waste Disposal Sites

WMUDS/SWAT..... Waste Management Unit Database

SWRCY...... Recycler Database

HAULERS...... Registered Waste Tire Haulers Listing

·

Local Lists of Hazardous waste / Contaminated Sites

US HIST CDL..... Delisted National Clandestine Laboratory Register

HIST Cal-Sites Database

SCH..... School Property Evaluation Program

#### Local Land Records

LIENS	Environmental Liens Listing
LIENS 2	CERCLA Lien Information
DEED	Deed Restriction Listing

#### Records of Emergency Release Reports

HMIRS....... Hazardous Materials Information Reporting System
CHMIRS....... California Hazardous Material Incident Report System
LDS....... Land Disposal Sites Listing
MCS...... Military Cleanup Sites Listing

SPILLS 90. SPILLS 90 data from FirstSearch

#### Other Ascertainable Records

FUDS..... Formerly Used Defense Sites

SCRD DRYCLEANERS...... State Coalition for Remediation of Drycleaners Listing

US FIN ASSUR..... Financial Assurance Information

EPA WATCH LIST..... EPA WATCH LIST

TSCA..... Toxic Substances Control Act

TRIS...... Toxic Chemical Release Inventory System

SSTS...... Section 7 Tracking Systems RMP..... Risk Management Plans

RAATS......RCRA Administrative Action Tracking System

ICIS...... Integrated Compliance Information System

Act)/TSCA (Toxic Substances Control Act)

MLTS....... Material Licensing Tracking System COAL ASH DOE....... Steam-Electric Plant Operation Data

COAL ASH EPA..... Coal Combustion Residues Surface Impoundments List

PCB TRANSFORMER\_\_\_\_\_PCB Transformer Registration Database

RADINFO...... Radiation Information Database

HIST FTTS..... FIFRA/TSCA Tracking System Administrative Case Listing

DOT OPS..... Incident and Accident Data

CONSENT..... Superfund (CERCLA) Consent Decrees

INDIAN RESERV..... Indian Reservations

FUSRAP..... Formerly Utilized Sites Remedial Action Program

UMTRA..... Uranium Mill Tailings Sites

LEAD SMELTERS..... Lead Smelter Sites

US AIRS...... Aerometric Information Retrieval System Facility Subsystem

US MINES..... Mines Master Index File ABANDONED MINES..... Abandoned Mines

FINDS\_\_\_\_\_\_Facility Index System/Facility Registry System DOCKET HWC\_\_\_\_\_\_Hazardous Waste Compliance Docket Listing

UXO...... Unexploded Ordnance Sites

ECHO..... Enforcement & Compliance History Information

FUELS PROGRAM..... EPA Fuels Program Registered Listing

CA BOND EXP. PLAN...... Bond Expenditure Plan CUPA Listings...... CUPA Resources List DRYCLEANERS...... Cleaner Facilities

EMI\_\_\_\_\_\_ Emissions Inventory Data ENF.\_\_\_\_\_ Enforcement Action Listing

Financial Assurance Information Listing

HAZNET..... Facility and Manifest Data

ICE.....ICE

HWP..... EnviroStor Permitted Facilities Listing

HWT...... Registered Hazardous Waste Transporter Database

MINES..... Mines Site Location Listing

MWMP..... Medical Waste Management Program Listing

NPDES...... NPDES Permits Listing

PEST LIC...... Pesticide Regulation Licenses Listing

PROC..... Certified Processors Database

UIC......UIC Listing

WIP..... Well Investigation Program Case List MILITARY PRIV SITES...... MILITARY PRIV SITES (GEOTRACKER)

PROJECT.....PROJECT (GEOTRACKER)

WDR...... Waste Discharge Requirements Listing CIWQS..... California Integrated Water Quality System

CERS..... CERS

#### **EDR HIGH RISK HISTORICAL RECORDS**

#### **EDR Exclusive Records**

EDR MGP..... EDR Proprietary Manufactured Gas Plants EDR Hist Cleaners.... EDR Exclusive Historical Cleaners

#### **EDR RECOVERED GOVERNMENT ARCHIVES**

#### Exclusive Recovered Govt. Archives

#### SURROUNDING SITES: SEARCH RESULTS

Surrounding sites were identified in the following databases.

Elevations have been determined from the USGS Digital Elevation Model and should be evaluated on a relative (not an absolute) basis. Relative elevation information between sites of close proximity should be field verified. Sites with an elevation equal to or higher than the target property have been differentiated below from sites with an elevation lower than the target property.

Page numbers and map identification numbers refer to the EDR Radius Map report where detailed data on individual sites can be reviewed.

Sites listed in **bold italics** are in multiple databases.

Unmappable (orphan) sites are not considered in the foregoing analysis.

#### STANDARD ENVIRONMENTAL RECORDS

#### Federal NPL site list

NPL: Also known as Superfund, the National Priority List database is a subset of CERCLIS and identifies over 1,200 sites for priority cleanup under the Superfund program. The source of this database is the U.S. EPA.

A review of the NPL list, as provided by EDR, and dated 10/28/2020 has revealed that there is 1 NPL site within approximately 1 mile of the target property.

Equal/Higher Elevation	Address	Direction / Distance Ma	ap ID Page
MARCH AIR FORCE BASE	22 CSG/CC	WSW 1/8 - 1/4 (0.194 mi.) 0	9
Cerclis ID:: 902761 EPA Id: CA4570024527			

#### Federal CERCLIS list

SEMS: SEMS (Superfund Enterprise Management System) tracks hazardous waste sites, potentially hazardous waste sites, and remedial activities performed in support of EPA's Superfund Program across the United States. The list was formerly know as CERCLIS, renamed to SEMS by the EPA in 2015. The list contains data on potentially hazardous waste sites that have been reported to the USEPA by states, municipalities, private companies and private persons, pursuant to Section 103 of the Comprehensive Environmental Response, Compensation, and Liability Act (CERCLA). This dataset also contains sites which are either proposed to or on the National Priorities List (NPL) and the sites which are in the screening and assessment phase for possible inclusion on the NPL.

A review of the SEMS list, as provided by EDR, and dated 10/28/2020 has revealed that there is 1 SEMS site within approximately 0.5 miles of the target property.

Equal/Higher Elevation	Address	Direction / Distance Map ID	Page
MARCH AIR FORCE BASE Site ID: 0902761	22 CSG/CC	WSW 1/8 - 1/4 (0.194 mi.) 0	9
EPA Id: CA4570024527			

#### Federal RCRA generators list

RCRA-LQG: RCRAInfo is EPA's comprehensive information system, providing access to data supporting the Resource Conservation and Recovery Act (RCRA) of 1976 and the Hazardous and Solid Waste Amendments (HSWA) of 1984. The database includes selective information on sites which generate, transport, store, treat and/or dispose of hazardous waste as defined by the Resource Conservation and Recovery Act (RCRA). Large quantity generators (LQGs) generate over 1,000 kilograms (kg) of hazardous waste, or over 1 kg of acutely hazardous waste per month.

A review of the RCRA-LQG list, as provided by EDR, and dated 06/15/2020 has revealed that there are 2 RCRA-LQG sites within approximately 0.25 miles of the target property.

Equal/Higher Elevation	Address	Direction / Distance	Map ID	Page
MARCH AIR FORCE BASE	22 CSG/CC	WSW 1/8 - 1/4 (0.194 mi.)	0	9

EPA ID:: CA4570024527

SUPREME TRUCK BODIES 22135 ALESSANDRO BLV SE 1/8 - 1/4 (0.250 mi.) 18 126

EPA ID:: CAD982030355

RCRA-SQG: RCRAInfo is EPA's comprehensive information system, providing access to data supporting the Resource Conservation and Recovery Act (RCRA) of 1976 and the Hazardous and Solid Waste Amendments (HSWA) of 1984. The database includes selective information on sites which generate, transport, store, treat and/or dispose of hazardous waste as defined by the Resource Conservation and Recovery Act (RCRA). Small quantity generators (SQGs) generate between 100 kg and 1,000 kg of hazardous waste per month.

A review of the RCRA-SQG list, as provided by EDR, and dated 06/15/2020 has revealed that there are 2 RCRA-SQG sites within approximately 0.25 miles of the target property.

Lower Elevation	Address	Direction / Distance	Map ID	Page
MY TRAN E SHOP LLC EPA ID:: CAR000078865	21891 ALESSANDRO BLV	SSW 1/8 - 1/4 (0.147 mi.)	A7	71
URENAS AUTOPART & SV EPA ID:: CAR000097071	13718 HWY 215	W 1/8 - 1/4 (0.174 mi.)	B8	74

#### Federal institutional controls / engineering controls registries

US ENG CONTROLS: A listing of sites with engineering controls in place.

A review of the US ENG CONTROLS list, as provided by EDR, and dated 10/28/2020 has revealed that there is 1 US ENG CONTROLS site within approximately 0.5 miles of the target property.

Equal/Higher Elevation	Address	Direction / Distance N	lap ID Page
MARCH AIR FORCE BASE	22 CSG/CC	WSW 1/8 - 1/4 (0.194 mi.) 0	9
EPA ID:: CA4570024527 EPA ID:: CA4570024527			

US INST CONTROLS: A listing of sites with institutional controls in place. Institutional controls include administrative measures, such as groundwater use restrictions, construction restrictions, property use restrictions, and post remediation care requirements intended to prevent exposure to contaminants remaining on site. Deed restrictions are generally required as part of the institutional controls.

A review of the US INST CONTROLS list, as provided by EDR, and dated 10/28/2020 has revealed that there is 1 US INST CONTROLS site within approximately 0.5 miles of the target property.

Equal/Higher Elevation	Address	Direction / Distance Map ID	Page
MARCH AIR FORCE BASE EPA ID:: CA4570024527	22 CSG/CC	WSW 1/8 - 1/4 (0.194 mi.) 0	9

#### State- and tribal - equivalent CERCLIS

ENVIROSTOR: The Department of Toxic Substances Control's (DTSC's) Site Mitigation and Brownfields Reuse Program's (SMBRP's) EnviroStor database identifies sites that have known contamination or sites for which there may be reasons to investigate further. The database includes the following site types: Federal Superfund sites (National Priorities List (NPL)); State Response, including Military Facilities and State Superfund: Voluntary Cleanup; and School sites. EnviroStor provides similar information to the information that was available in CalSites, and provides additional site information, including, but not limited to, identification of formerly-contaminated properties that have been released for reuse, properties where environmental deed restrictions have been recorded to prevent inappropriate land uses, and risk characterization information that is used to assess potential impacts to public health and the environment at contaminated sites.

A review of the ENVIROSTOR list, as provided by EDR, and dated 07/27/2020 has revealed that there are 4 ENVIROSTOR sites within approximately 1 mile of the target property.

Equal/Higher Elevation	Address	Direction / Distance	Map ID	Page
ALPER CLEANERS Facility Id: 33720002 Status: Refer: 1248 Local Agency	14420 ELSWORTH ST.,	SE 1/2 - 1 (0.730 mi.)	24	188
TOWNGATE ELEMENTARY Facility Id: 33650012 Status: No Action Required	ELSWORTH STREET/DRAC	NE 1/2 - 1 (0.752 mi.)	25	189
MARCH USAR Facility Id: 71000040 Status: No Further Action	3,545 ACRES; E. OF R	SSW 1/2 - 1 (0.886 mi.)	29	217
Lower Elevation	Address	Direction / Distance	Map ID	Page
EDGEMONT ELEMENTARY Facility Id: 60000888 Status: No Action Required	21790 EUCALYPTUS AVE	NNW 1/2 - 1 (0.761 mi.)	26	192

#### State and tribal leaking storage tank lists

LUST: Leaking Underground Storage Tank (LUST) Sites included in GeoTracker. GeoTracker is the Water Boards data management system for sites that impact, or have the potential to impact, water quality in California, with emphasis on groundwater.

A review of the LUST list, as provided by EDR, has revealed that there are 8 LUST sites within approximately 0.5 miles of the target property.

Equal/Higher Elevation	Address	Direction / Distance	Map ID	Page
GAS 4 LESS	22144 ALESSANDRO BLV	SE 1/8 - 1/4 (0.176 mi.)	C9	77
Database: LUST REG 8, Date of G	Sovernment Version: 02/14/2005	,		
Facility Status: Leak being confirm	ed			
Global ID: T0606599142				
GAS 4 LESS	22144 ALESSANDRO BLV	SE 1/8 - 1/4 (0.176 mi.)	C10	<i>7</i> 8
Database: LUST REG 8, Date of G	Sovernment Version: 02/14/2005	,		

Database: LUST, Date of Government Version: 09/08/2020

Database: RIVERSIDE CO. LUST. Date of Government Version: 10/06/2020

Status: Completed - Case Closed Facility Status: Case Closed

Facility Id: 91630 Facility Id: 9915615 Global ID: T0606500222 Global Id: T0606599142 Facility Status: 9 Facility Status: 0

GAS 4 LESS/FLITE CHI 22144 ALESSANDRO BLV SE 1/8 - 1/4 (0.195 mi.) C12 95

Database: LUST REG 8, Date of Government Version: 02/14/2005

Facility Status: Leak being confirmed

Global ID: T0606599139

**Lower Elevation Address Direction / Distance** Map ID Page **CHARLEBOIS LIQUORS** 21840 ALESSANDRO BLV SSW 0 - 1/8 (0.117 mi.) **A3** 51 Database: LUST REG 8, Date of Government Version: 02/14/2005 Database: LUST, Date of Government Version: 09/08/2020 Database: RIVERSIDE CO. LUST, Date of Government Version: 10/06/2020 Status: Completed - Case Closed Facility Status: Pollution Characterization Facility Id: 89200 Global ID: T0606500010 Global Id: T0606500010 Facility Status: 0

ARCO AM/PM WSW 1/4 - 1/2 (0.287 mi.) D19 2624 ALESSANDRO BLVD 163

Database: RIVERSIDE CO. LUST, Date of Government Version: 10/06/2020

Facility Id: 970696 Facility Status: 9

ARCO #6345 2624 E ALESSANDRO BL WSW 1/4 - 1/2 (0.287 mi.) D20 166

Database: LUST, Date of Government Version: 09/08/2020

Status: Open - Remediation Global Id: T0606500497

ARCO #6345 2624 ALESSANDRO BLVD WSW 1/4 - 1/2 (0.290 mi.) 21 175

Database: LUST REG 8, Date of Government Version: 02/14/2005

Facility Status: Leak being confirmed

Global ID: T0606500497

**HOWARD LEE PROPERTY** NW 1/4 - 1/2 (0.473 mi.) 13390 HIGHWAY 215 22 177

Database: LUST REG 8, Date of Government Version: 02/14/2005 Database: LUST, Date of Government Version: 09/08/2020

Database: RIVERSIDE CO. LUST. Date of Government Version: 10/06/2020

Status: Completed - Case Closed Facility Status: Case Closed Facility Id: 93674 Global ID: T0606500343

Global Id: T0606500343 Facility Status: 9

#### State and tribal registered storage tank lists

UST: The Underground Storage Tank database contains registered USTs. USTs are regulated under Subtitle I of the Resource Conservation and Recovery Act (RCRA). The data come from the State Water Resources Control Board's Hazardous Substance Storage Container Database.

A review of the UST list, as provided by EDR, has revealed that there is 1 UST site within approximately 0.25 miles of the target property.

Lower Elevation	Address	Direction / Distance	Map ID	Page
RIVERSIDE SHELL	2646 E ALESSANDRO BL	WSW 1/8 - 1/4 (0.232 mi.)	D16	125
Database: RIVERSIDE CO. UST, Date	of Government Version: 10/06/2020	)		

Database: UST, Date of Government Version: 09/08/2020

Facility Id: FA43275

#### ADDITIONAL ENVIRONMENTAL RECORDS

#### Local Lists of Hazardous waste / Contaminated Sites

CERS HAZ WASTE: List of sites in the California Environmental Protection Agency (CalEPA) Regulated Site Portal which fall under the Hazardous Chemical Management, Hazardous Waste Onsite Treatment, Household Hazardous Waste Collection, Hazardous Waste Generator, and RCRA LQ HW Generator programs.

A review of the CERS HAZ WASTE list, as provided by EDR, and dated 07/20/2020 has revealed that there are 5 CERS HAZ WASTE sites within approximately 0.25 miles of the target property.

Equal/Higher Elevation	Address	<b>Direction / Distance</b>	Map ID	Page
SUPREME TRUCK BODIES	22135 ALESSANDRO BLV	SE 1/8 - 1/4 (0.250 mi.)	18	126
Lower Elevation	Address	Direction / Distance	Map ID	Page
BARONS AUTO SERVICE	21866 ALESSANDRO BLV	SSW 0 - 1/8 (0.112 mi.)	A2	48
MY TRAN E SHOP LLC	21891 ALESSANDRO BLV	SSW 1/8 - 1/4 (0.147 mi.)	A6	62
ACCUTURN CORPORATION	7189 OLD 215 FRONTAG	W 1/8 - 1/4 (0.198 mi.)	B14	99
RIVERSIDE SHELL	2646 E ALESSANDRO BL	WSW 1/8 - 1/4 (0.232 mi.)	D15	104

### Local Lists of Registered Storage Tanks

SWEEPS UST: Statewide Environmental Evaluation and Planning System. This underground storage tank listing was updated and maintained by a company contacted by the SWRCB in the early 1990's. The listing is no longer updated or maintained. The local agency is the contact for more information on a site on the SWEEPS list.

A review of the SWEEPS UST list, as provided by EDR, and dated 06/01/1994 has revealed that there are 3 SWEEPS UST sites within approximately 0.25 miles of the target property.

Equal/Higher Elevation	Address	Direction / Distance	Map ID	Page
FLITE CHIEF	22144 ALESSANDRO BLV	SE 1/8 - 1/4 (0.176 mi.)	C11	94

Status: A Tank Status: A Comp Number: 56844

Lower Elevation	Address	<b>Direction / Distance</b>	Map ID	Page
MY TRAN E SHOP LLC Status: A Tank Status: A Comp Number: 1837	21891 ALESSANDRO BLV	SSW 1/8 - 1/4 (0.147 mi.)	A6	62
COUNTY FIRE - EDGEMO Status: A Tank Status: A Comp Number: 32208	22055 COTTONWOOD AVE	NNE 1/8 - 1/4 (0.244 mi.)	17	125

HIST UST: Historical UST Registered Database.

A review of the HIST UST list, as provided by EDR, and dated 10/15/1990 has revealed that there is 1 HIST UST site within approximately 0.25 miles of the target property.

Lower Elevation	Address	Direction / Distance	Map ID  A3	Page
CHARLEBOIS LIQUORS	21840 ALESSANDRO BLV	SSW 0 - 1/8 (0.117 mi.)	A3	51
Facility Id: 00000064724				

CA FID UST: The Facility Inventory Database contains active and inactive underground storage tank locations. The source is the State Water Resource Control Board.

A review of the CA FID UST list, as provided by EDR, and dated 10/31/1994 has revealed that there are 3 CA FID UST sites within approximately 0.25 miles of the target property.

Equal/Higher Elevation	Address	<b>Direction / Distance</b>	Map ID	Page
FLITE CHIEF Facility Id: 33000300 Status: A	22144 ALESSANDRO BLV	SE 1/8 - 1/4 (0.176 mi.)	C11	94
Lower Elevation	Address	Direction / Distance	Map ID	Page
MY TRAN E SHOP LLC Facility Id: 33006829 Status: A	21891 ALESSANDRO BLV	SSW 1/8 - 1/4 (0.147 mi.)	A6	62
COUNTY FIRE - EDGEMO Facility Id: 33002779 Status: A	22055 COTTONWOOD AVE	NNE 1/8 - 1/4 (0.244 mi.)	17	125

CERS TANKS: List of sites in the California Environmental Protection Agency (CalEPA) Regulated Site Portal which fall under the Aboveground Petroleum Storage and Underground Storage Tank regulatory programs.

A review of the CERS TANKS list, as provided by EDR, and dated 07/20/2020 has revealed that there is 1 CERS TANKS site within approximately 0.25 miles of the target property.

Lower Elevation	Address	Direction / Distance	Map ID	Page
RIVERSIDE SHELL	2646 E ALESSANDRO BL	WSW 1/8 - 1/4 (0.232 mi.)	D15	104

#### Other Ascertainable Records

RCRA NonGen / NLR: RCRAInfo is EPA's comprehensive information system, providing access to data supporting the Resource Conservation and Recovery Act (RCRA) of 1976 and the Hazardous and Solid Waste Amendments (HSWA) of 1984. The database includes selective information on sites which generate, transport, store, treat and/or dispose of hazardous waste as defined by the Resource Conservation and Recovery Act (RCRA). Non-Generators do not presently generate hazardous waste.

A review of the RCRA NonGen / NLR list, as provided by EDR, and dated 06/15/2020 has revealed that there are 3 RCRA NonGen / NLR sites within approximately 0.25 miles of the target property.

Lower Elevation	Address	Direction / Distance	Map ID	Page
MOJICA SMOG & TIRES EPA ID:: CAC003050054	21866 ALESANDRO BLVD	SSW 0 - 1/8 (0.112 mi.)	A1	45
MY TRAN E SHOP LLC EPA ID:: CAL000412568	21891 ALESSANDRO BLV	SSW 1/8 - 1/4 (0.147 mi.)	A5	59
ACCUTURN CORPORATION EPA ID:: CAL000447741	7189 OLD 215 FRONTAG	W 1/8 - 1/4 (0.198 mi.)	B13	96

DOD: Consists of federally owned or administered lands, administered by the Department of Defense, that have any area equal to or greater than 640 acres of the United States, Puerto Rico, and the U.S. Virgin Islands.

A review of the DOD list, as provided by EDR, and dated 12/31/2005 has revealed that there is 1 DOD site within approximately 1 mile of the target property.

Equal/Higher Elevation	Address	Direction / Distance	Map ID	Page
MARCH AIR FORCE BASE		0 - 1/8 (0.000 mi.)	0	9

ROD: Record of Decision. ROD documents mandate a permanent remedy at an NPL (Superfund) site containing technical and health information to aid the cleanup.

A review of the ROD list, as provided by EDR, and dated 10/28/2020 has revealed that there is 1 ROD site within approximately 1 mile of the target property.

Equal/Higher Elevation	Address	Direction / Distance Map ID	Page
MARCH AIR FORCE BASE	22 CSG/CC	WSW 1/8 - 1/4 (0.194 mi.) 0	9
EPA ID:: CA4570024527			

Cortese: The sites for the list are designated by the State Water Resource Control Board (LUST), the Integrated Waste Board (SWF/LS), and the Department of Toxic Substances Control (Cal-Sites).

A review of the Cortese list, as provided by EDR, and dated 06/22/2020 has revealed that there are 4 Cortese sites within approximately 0.5 miles of the target property.

Equal/Higher Elevation	Address	Direction / Distance	Map ID	Page	
GAS 4 LESS Cleanup Status: COMPLETED - CASE Cl	22144 ALESSANDRO BLV LOSED	SE 1/8 - 1/4 (0.176 mi.)	C10	78	
Lower Elevation	Address	Direction / Distance	Map ID	<u>Page</u> 51	
CHARLEBOIS LIQUORS Cleanup Status: COMPLETED - CASE CI	21840 ALESSANDRO BLV LOSED	SSW 0 - 1/8 (0.117 mi.)			
ARCO AM/PM Cleanup Status: OPEN - REMEDIATION	2624 ALESSANDRO BLVD	WSW 1/4 - 1/2 (0.287 mi.)	D19	163	
HOWARD LEE PROPERTY Cleanup Status: COMPLETED - CASE Cl	<b>13390 HIGHWAY 215</b> LOSED	NW 1/4 - 1/2 (0.473 mi.)	22	177	

HIST CORTESE: The sites for the list are designated by the State Water Resource Control Board [LUST], the Integrated Waste Board [SWF/LS], and the Department of Toxic Substances Control [CALSITES]. This listing is no longer updated by the state agency.

A review of the HIST CORTESE list, as provided by EDR, and dated 04/01/2001 has revealed that there are 3 HIST CORTESE sites within approximately 0.5 miles of the target property.

Equal/Higher Elevation	Address	Direction / Distance	Map ID	Page	
<b>GAS 4 LESS</b> Reg ld: 083301749T	22144 ALESSANDRO BLV	SE 1/8 - 1/4 (0.176 mi.)	C10	78	
Lower Elevation	Address	Direction / Distance	Map ID	Page	
CHARLEBOIS LIQUORS Reg ld: 083300088T	21840 ALESSANDRO BLV	SSW 0 - 1/8 (0.117 mi.)	A3	51	
HOWARD LEE PROPERTY Reg ld: 083302342T	13390 HIGHWAY 215	NW 1/4 - 1/2 (0.473 mi.)	22	177	

Notify 65: Listings of all Proposition 65 incidents reported to counties by the State Water Resources Control Board and the Regional Water Quality Control Board. This database is no longer updated by the reporting agency.

A review of the Notify 65 list, as provided by EDR, and dated 08/21/2020 has revealed that there are 3 Notify 65 sites within approximately 1 mile of the target property.

Equal/Higher Elevation	Address	Direction / Distance	Map ID	Page	
UNOCAL #7811/RIVERSI	IOCAL #7811/RIVERSI 22255		27	195	
ROBERTSONS READY MIX	12890 DAY ST	N 1/2 - 1 (0.880 mi.)	28	198	
Lower Elevation	Address	<b>Direction / Distance</b>	Map ID	Page	
SHELL MORENO	13260 HIGHWAY 215	NW 1/2 - 1 (0.591 mi.)	23	181	

#### **EDR HIGH RISK HISTORICAL RECORDS**

#### **EDR Exclusive Records**

EDR Hist Auto: EDR has searched selected national collections of business directories and has collected listings of potential gas station/filling station/service station sites that were available to EDR researchers. EDR's review was limited to those categories of sources that might, in EDR's opinion, include gas station/filling station/service station establishments. The categories reviewed included, but were not limited to gas, gas station, gasoline station, filling station, auto, automobile repair, auto service station, service station, etc. This database falls within a category of information EDR classifies as "High Risk Historical Records", or HRHR. EDR's HRHR effort presents unique and sometimes proprietary data about past sites and operations that typically create environmental concerns, but may not show up in current government records searches.

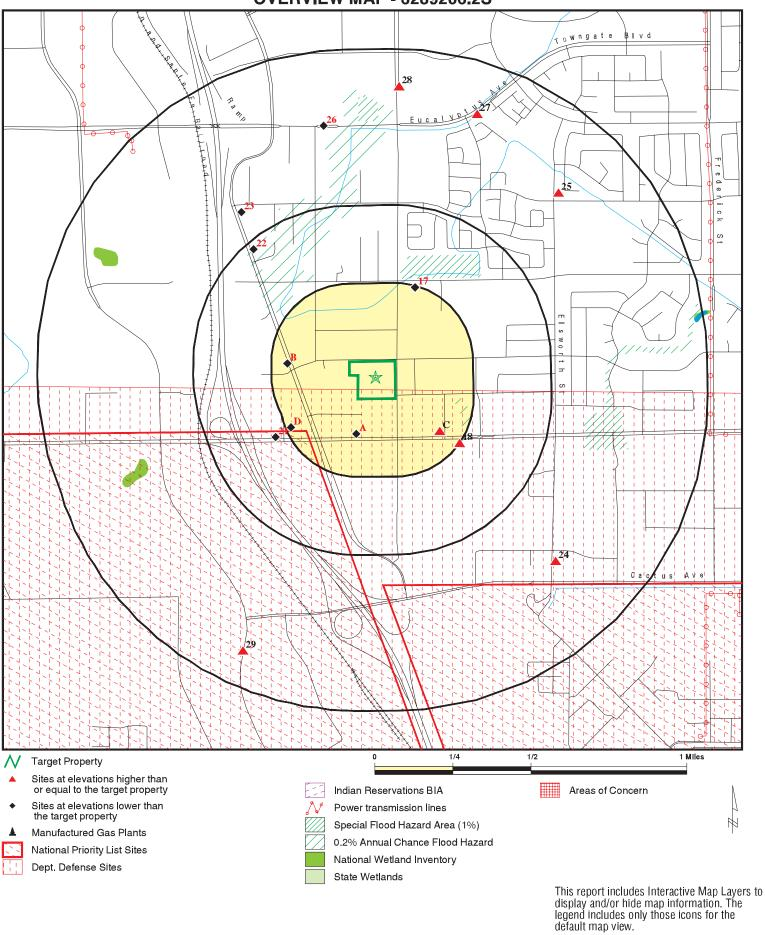
A review of the EDR Hist Auto list, as provided by EDR, has revealed that there is 1 EDR Hist Auto site within approximately 0.125 miles of the target property.

Lower Elevation	Address	Direction / Distance	Map ID	Page
LESSAS AUTO PARTS	21820 ALESSANDRO BLV	SSW 0 - 1/8 (0.118 mi.)	A4	59

Due to poor or inadequate address information, the following sites were not mapped. Count: 14 records.

Site Name	Database(s)
	CDL
SUBURBAN CLEANERS	DRYCLEANERS
UCR - PARKING LOT 6	LUST
ALESSANDRO PROPERTIES	ENVIROSTOR, VCP

# **OVERVIEW MAP - 6289206.2S**



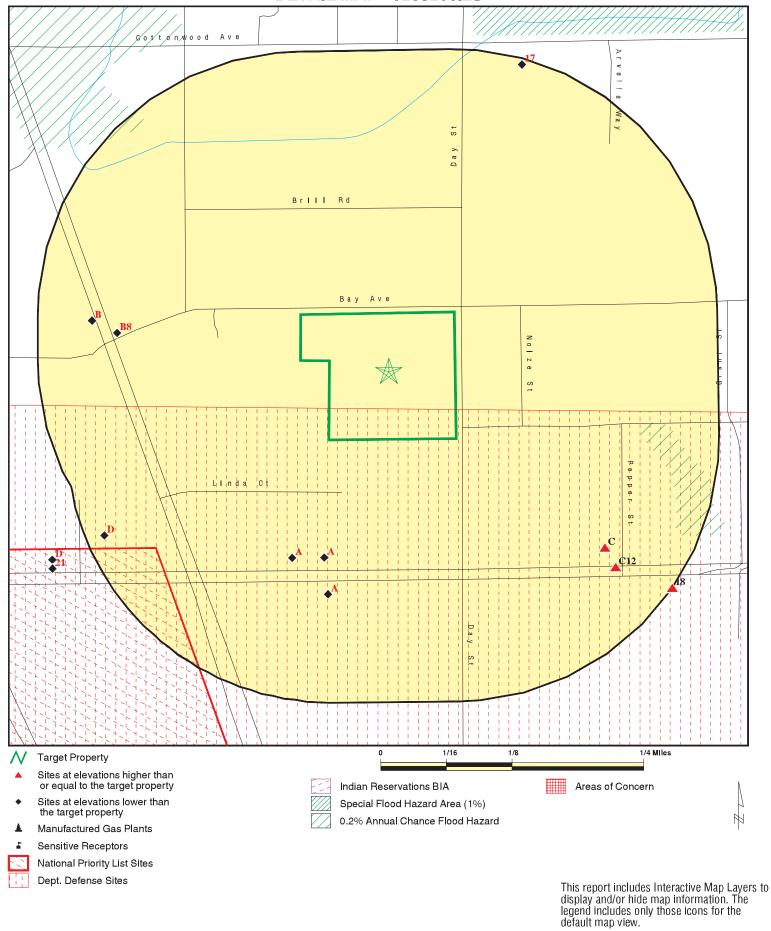
SITE NAME: Lots#29 Burden , 30 Harris and 31 Bansal CLIENT ADDRESS: Southwest of Bay Avenue and Day Street CONTA

Moreno Valley CA 92553 LAT/LONG: 33.919664 / 117.280012 CLIENT: V3 Companies of IL, LTD CONTACT: Ana Apostolopoulos

INQUIRY#: 6289206.2s

DATE: December 04, 2020 8:39 am

# **DETAIL MAP - 6289206.2S**



SITE NAME: Lots#29 Burden, 30 Harris and 31 Bansal ADDRESS: Southwest of Bay Avenue and Day Street

Moreno Valley CA 92553 LAT/LONG: 33.919664 / 117.280012 CLIENT: V3 Companies of IL, LTD CONTACT: Ana Apostolopoulos

INQUIRY #: 6289206.2s

DATE: December 04, 2020 8:40 am

# **MAP FINDINGS SUMMARY**

Database	Search Distance (Miles)	Target Property	< 1/8	1/8 - 1/4	1/4 - 1/2	1/2 - 1	> 1	Total Plotted
STANDARD ENVIRONMENT	TAL RECORDS							
Federal NPL site list								
NPL Proposed NPL NPL LIENS	1.000 1.000 1.000		0 0 0	1 0 0	0 0 0	0 0 0	NR NR NR	1 0 0
Federal Delisted NPL sit	e list							
Delisted NPL	1.000		0	0	0	0	NR	0
Federal CERCLIS list								
FEDERAL FACILITY SEMS	0.500 0.500		0 0	0 1	0 0	NR NR	NR NR	0 1
Federal CERCLIS NFRA	P site list							
SEMS-ARCHIVE	0.500		0	0	0	NR	NR	0
Federal RCRA CORRAC	TS facilities li	st						
CORRACTS	1.000		0	0	0	0	NR	0
Federal RCRA non-COR	RACTS TSD f	acilities list						
RCRA-TSDF	0.500		0	0	0	NR	NR	0
Federal RCRA generator	rs list							
RCRA-LQG RCRA-SQG RCRA-VSQG	0.250 0.250 0.250		0 0 0	2 2 0	NR NR NR	NR NR NR	NR NR NR	2 2 0
Federal institutional con engineering controls reg								
LUCIS US ENG CONTROLS US INST CONTROLS	0.500 0.500 0.500		0 0 0	0 1 1	0 0 0	NR NR NR	NR NR NR	0 1 1
Federal ERNS list								
ERNS	0.001		0	NR	NR	NR	NR	0
State- and tribal - equiva	lent NPL							
RESPONSE	1.000		0	0	0	0	NR	0
State- and tribal - equiva	lent CERCLIS	3						
ENVIROSTOR	1.000		0	0	0	4	NR	4
State and tribal landfill a solid waste disposal site								
SWF/LF	0.500		0	0	0	NR	NR	0
State and tribal leaking	storage tank l	ists						
LUST	0.500		1	3	4	NR	NR	8

# **MAP FINDINGS SUMMARY**

Database	Search Distance (Miles)	Target Property	< 1/8	1/8 - 1/4	1/4 - 1/2	1/2 - 1	> 1	Total Plotted
INDIAN LUST CPS-SLIC	0.500 0.500		0	0 0	0 0	NR NR	NR NR	0 0
State and tribal registere	d storage tan	ık lists						
FEMA UST UST AST INDIAN UST	0.250 0.250 0.250 0.250		0 0 0 0	0 1 0 0	NR NR NR NR	NR NR NR NR	NR NR NR NR	0 1 0 0
State and tribal voluntary	cleanup site	es						
INDIAN VCP VCP	0.500 0.500		0 0	0 0	0 0	NR NR	NR NR	0 0
State and tribal Brownfie	lds sites							
BROWNFIELDS	0.500		0	0	0	NR	NR	0
ADDITIONAL ENVIRONMEN	TAL RECORDS	<u> </u>						
Local Brownfield lists								
US BROWNFIELDS	0.500		0	0	0	NR	NR	0
Local Lists of Landfill / S Waste Disposal Sites	olid							
WMUDS/SWAT SWRCY HAULERS INDIAN ODI DEBRIS REGION 9 ODI IHS OPEN DUMPS	0.500 0.500 0.001 0.500 0.500 0.500 0.500		0 0 0 0 0	0 0 NR 0 0 0	0 0 NR 0 0 0	NR NR NR NR NR NR	NR NR NR NR NR NR	0 0 0 0 0 0
Local Lists of Hazardous Contaminated Sites	waste/							
US HIST CDL HIST Cal-Sites SCH CDL Toxic Pits CERS HAZ WASTE US CDL PFAS	0.001 1.000 0.250 0.001 1.000 0.250 0.001 0.500		0 0 0 0 0 1 0	NR 0 0 NR 0 4 NR 0	NR 0 NR NR 0 NR NR 0	NR 0 NR NR 0 NR NR NR	NR NR NR NR NR NR NR	0 0 0 0 0 5 0
Local Lists of Registered	Storage Tan	ks						
SWEEPS UST HIST UST CA FID UST CERS TANKS	0.250 0.250 0.250 0.250		0 1 0 0	3 0 3 1	NR NR NR NR	NR NR NR NR	NR NR NR NR	3 1 3 1
Local Land Records								
LIENS	0.001		0	NR	NR	NR	NR	0

# **MAP FINDINGS SUMMARY**

Database	Search Distance (Miles)	Target Property	< 1/8	1/8 - 1/4	1/4 - 1/2	1/2 - 1	> 1	Total Plotted		
LIENS 2 DEED	0.001 0.500		0	NR 0	NR 0	NR NR	NR NR	0		
Records of Emergency Release Reports										
HMIRS	0.001		0	NR	NR	NR	NR	0		
CHMIRS	0.001		0	NR	NR	NR	NR	0		
LDS	0.001		0	NR	NR	NR	NR	0		
MCS	0.001		0 0	NR	NR	NR	NR	0		
SPILLS 90	0.001		U	NR	NR	NR	NR	0		
Other Ascertainable Records										
RCRA NonGen / NLR	0.250		1	2	NR	NR	NR	3		
FUDS	1.000		0	0	0	0	NR	0		
DOD	1.000		1	0	0	0	NR	1		
SCRD DRYCLEANERS	0.500		0 0	0 NR	0 NR	NR NR	NR NR	0		
US FIN ASSUR EPA WATCH LIST	0.001 0.001		0	NR NR	NR NR	NR NR	NR NR	0 0		
2020 COR ACTION	0.250		0	0	NR	NR	NR	0		
TSCA	0.001		0	NR	NR	NR	NR	0		
TRIS	0.001		Ö	NR	NR	NR	NR	Ö		
SSTS	0.001		0	NR	NR	NR	NR	Ō		
ROD	1.000		0	1	0	0	NR	1		
RMP	0.001		0	NR	NR	NR	NR	0		
RAATS	0.001		0	NR	NR	NR	NR	0		
PRP	0.001		0	NR	NR	NR	NR	0		
PADS	0.001		0	NR	NR	NR	NR	0		
ICIS	0.001		0	NR	NR	NR	NR	0		
FTTS MLTS	0.001		0	NR NR	NR NR	NR	NR	0		
COAL ASH DOE	0.001 0.001		0 0	NR NR	NR NR	NR NR	NR NR	0 0		
COAL ASH EPA	0.500		0	0	0	NR	NR	0		
PCB TRANSFORMER	0.001		0	NR	NR	NR	NR	0		
RADINFO	0.001		Ő	NR	NR	NR	NR	Õ		
HIST FTTS	0.001		Ö	NR	NR	NR	NR	Ö		
DOT OPS	0.001		Ō	NR	NR	NR	NR	Ö		
CONSENT	1.000		0	0	0	0	NR	0		
INDIAN RESERV	1.000		0	0	0	0	NR	0		
FUSRAP	1.000		0	0	0	0	NR	0		
UMTRA	0.500		0	0	0	NR	NR	0		
LEAD SMELTERS	0.001		0	NR	NR	NR	NR	0		
US AIRS	0.001		0	NR	NR	NR	NR	0		
US MINES ABANDONED MINES	0.250 0.250		0 0	0 0	NR NR	NR NR	NR NR	0 0		
FINDS	0.230		0	NR	NR	NR	NR	0		
DOCKET HWC	0.001		0	NR	NR	NR	NR	0		
UXO	1.000		Ő	0	0	0	NR	0		
ECHO	0.001		Ö	NR	NR	NR	NR	Ö		
FUELS PROGRAM	0.250		0	0	NR	NR	NR	0		
CA BOND EXP. PLAN	1.000		0	0	0	0	NR	0		
Cortese	0.500		1	1	2	NR	NR	4		
CUPA Listings	0.250		0	0	NR	NR	NR	0		

# **MAP FINDINGS SUMMARY**

Database	Search Distance (Miles)	Target Property	< 1/8	1/8 - 1/4	1/4 - 1/2	<u>1/2 - 1</u>	> 1	Total Plotted		
DRYCLEANERS EMI ENF Financial Assurance HAZNET ICE HIST CORTESE HWP HWT MINES MWMP NPDES PEST LIC PROC Notify 65 UIC UIC GEO WASTEWATER PITS WDS WIP MILITARY PRIV SITES PROJECT	0.250 0.001 0.001 0.001 0.001 0.001 0.500 1.000 0.250 0.250 0.250 0.001 0.001 0.500 1.000 0.001 0.500 0.001 0.500 0.001	Рюрену	0 0 0 0 0 0 0 0 0 0 0 0 0 0 0 0 0 0 0	0 NR NR NR NR NR NR O O O O O NR NR O NR O NR NR	NR NR NR NR NR NR NR NR NR NR NR NR NR N	NR N	NR N	0 0 0 0 0 0 0 0 0 0 0 0 0 0 0 0 0 0 0		
WDR CIWQS CERS NON-CASE INFO OTHER OIL GAS PROD WATER PONDS SAMPLING POINT WELL STIM PROJ HWTS MINES MRDS	0.001 0.001 0.001 0.001 0.001 0.001 0.001 0.001 0.001		0 0 0 0 0 0 0	NR NR NR NR NR NR NR NR NR	NR NR NR NR NR NR NR NR	NR NR NR NR NR NR NR NR	NR NR NR NR NR NR NR NR	0 0 0 0 0 0 0		
EDR HIGH RISK HISTORICAL RECORDS  EDR Exclusive Records										
EDR MGP EDR Hist Auto EDR Hist Cleaner	1.000 0.125 0.125		0 1 0	0 NR NR	0 NR NR	0 NR NR	NR NR NR	0 1 0		
EDR RECOVERED GOVERNMENT ARCHIVES										
RGA LF RGA LUST	0.001 0.001		0 0	NR NR	NR NR	NR NR	NR NR	0 0		
- Totals		0	8	28	7	7	0	50		

## **MAP FINDINGS SUMMARY**

Search

Distance (Miles)

Target Property

< 1/8 1/8 - 1/4

1/4 - 1/2

1/2 - 1

> 1

Total Plotted

NOTES:

Database

TP = Target Property

NR = Not Requested at this Search Distance

Sites may be listed in more than one database

Direction Distance

Elevation Site Database(s) EPA ID Number

DOD MARCH AIR FORCE BASE (CLOSED) DOD CUSA143538
Region N/A

MARCH AIR FORCE BASE (CLO (County), CA

< 1/8 1 ft.

DOD:

Feature 1: Air Force DOD
Feature 2: Not reported
Feature 3: Not reported
URL: Not reported

Name 1: March Air Force Base (Closed)

Name 2: Not reported Name 3: Not reported

State: CA DOD Site: Yes

Tile name: CARIVERSIDE

\_\_\_\_

 NPL
 MARCH AIR FORCE BASE
 NPL
 1000169261

 Region
 22 CSG/CC
 SEMS
 CA4570024527

 WSW
 RIVERSIDE, CA 92518
 RCRA-LQG

 1/8-1/4
 US ENG CONTROLS

1/8-1/4

1026 ft.

US ENG CONTROLS

US INST CONTROLS

ROD

PRP

NPL:

EPA Region:

EPA ID: CA4570024527

Site ID: 902761

Name: MARCH AIR FORCE BASE

Address: 22 CSG/CC

City,State,Zip: RIVERSIDE, CA 92518

Federal:

Final Date: 1989-11-21 00:00:00

 Latitude:
 33.906389

 Longitude:
 -117.2557

Site Score: 31.9400000000001

NPL:

NPL Status: Currently on the Final NPL

Substance ID: Not reported CAS Number: Not reported Substance: Not reported Pathway: Not reported Scoring: Not reported

NPL Status: Currently on the Final NPL

Substance ID: A046 CAS Number: 1336-36-3

Substance: POLYCHLORINATED BIPHENYLS Pathway: GROUND WATER PATHWAY

Scoring: 3

NPL Status: Currently on the Final NPL

Substance ID: U210 CAS Number: 127-18-4

Substance: TETRACHLOROETHENE Pathway: GROUND WATER PATHWAY

Scoring: 2

**EDR ID Number** 

Direction
Distance
Elevation

ion Site Database(s) EPA ID Number

## MARCH AIR FORCE BASE (Continued)

1000169261

**EDR ID Number** 

NPL Status: Currently on the Final NPL

Substance ID: U228 CAS Number: 79-01-6

Substance: TRICHLOROETHYLENE (TCE)
Pathway: GROUND WATER PATHWAY

Scoring: 2

#### Summary Details:

Conditions at proposal July 14, 1989): March Air Force Base MAFB) covers approximately 7,000 acres near Riverside in the Moreno Valley in Riverside County, California. MAFB is adjacent to light industrial, agricultural, and residential areas. Established in 1918 as the Alessandro Aviation Field, MAFB has served as a training base and refueling operations base. Industrial operations including aircraft maintenance and repair) involved use of solvents and disposal of solvent wastes. MAFB is participating in the Installation Restoration Program IRP), established in 1978. Under this program, the Department of Defense seeks to identify, investigate, and clean up contamination from ha ardous materials. As part of IRP, the Air Force investigated 28 potentially contaminated disposal areas. MAFB Well No. 1 on-base was found to be contaminated with trichloroethylene, tetrachloroethylene, and cis-1,2-dichloroethylene at levels that exceed State drinking water standards. It was taken out of service. Soils on the base are contaminated with toluene and ben ene. An estimated 11,600 people obtain drinking water from municipal wells within 3 miles of ha ardous substances on MAFB. The Air Forceis conducting a remedial investigation/ feasibility study RI/FS) to determine the type and extent of contamination at the base and identify alternatives for remedial action. Status November 21. 1989): Field work continues on the RI/FS.

NPL:

NPL Status: Currently on the Final NPL

Category Description: Depth To Aquifer-> 50 And <= 100 Feet

Category Value: 65

NPL Status: Currently on the Final NPL

Category Description: Distance To Nearest Population-> 0 And <= 1/4 Mile

Category Value: 10

NPL:

NPL Name: MARCH AIR FORCE BASE

NPL:

 EPA Region:
 09

 Site ID:
 0902761

 Site Status:
 F

 Federal Site:
 Y

Date Deleted: Not reported
Date Finalized: 11/21/89
Date Proposed: 07/14/89

NPL:

Proposed Date: 07/14/1989
Final Date: 11/21/1989
Deleted Date: Not reported
NPL Status: Final

Direction Distance

Elevation Site Database(s) EPA ID Number

## MARCH AIR FORCE BASE (Continued)

1000169261

**EDR ID Number** 

SEMS:

 Site ID:
 0902761

 EPA ID:
 CA4570024527

 Name:
 MARCH AIR FORCE BASE

Address: 22 CSG/CC Address 2: Not reported

City, State, Zip: RIVERSIDE, CA 92518

 Cong District:
 41,43

 FIPS Code:
 06065

 Latitude:
 33.906389

 Longitude:
 -117.255700

 FF:
 Y

NPL: Currently on the Final NPL

Non NPL Status: Not reported

SEMS Detail:

 Region:
 09

 Site ID:
 0902761

 EPA ID:
 CA4570024527

Site Name: MARCH AIR FORCE BASE

 NPL:
 F

 FF:
 Y

 OU:
 00

 Action Code:
 NF

 Action Name:
 NPL FINL

SEQ:

Start Date: 1989-11-21 05:00:00 Finish Date: 11/21/1989 5:00:00 AM

Qual: Not reported Current Action Lead: EPA Perf

 Region:
 09

 Site ID:
 0902761

 EPA ID:
 CA4570024527

Site Name: MARCH AIR FORCE BASE

 NPL:
 F

 FF:
 Y

 OU:
 00

 Action Code:
 NP

Action Name: PROPOSED

SEQ:

Start Date: 1989-07-14 04:00:00 Finish Date: 7/14/1989 4:00:00 AM

Qual: Not reported Current Action Lead: EPA Perf

 Region:
 09

 Site ID:
 0902761

 EPA ID:
 CA4570024527

Site Name: MARCH AIR FORCE BASE

 NPL:
 F

 FF:
 Y

 OU:
 00

 Action Code:
 HR

 Action Name:
 HAZRANK

SEQ:

Start Date: 1987-06-01 04:00:00

Direction Distance

**EDR ID Number** Elevation Site Database(s) **EPA ID Number** 

## MARCH AIR FORCE BASE (Continued)

1000169261

6/1/1987 4:00:00 AM Finish Date: Not reported Qual: **Current Action Lead:** EPA Perf

Region: 09 Site ID: 0902761 EPA ID: CA4570024527 Site Name: MARCH AIR FORCE BASE

NPL: FF: 00 OU: Action Code: AR

Action Name: ADMIN REC

SEQ:

Start Date: 2000-10-24 04:00:00 Finish Date: Not reported Not reported Qual: **Current Action Lead: EPA Perf** 

Region: 09 Site ID: 0902761 EPA ID: CA4570024527

Site Name: MARCH AIR FORCE BASE

NPL: FF: OU: 02 Action Code: RO Action Name: ROD SEQ:

2004-05-11 04:00:00 Start Date: 5/11/2004 4:00:00 AM Finish Date:

Qual: Not reported **Current Action Lead:** Fed Fac

09 Region: Site ID: 0902761 EPA ID: CA4570024527

MARCH AIR FORCE BASE Site Name:

NPL: FF: OU: 02 Action Code: RO Action Name: ROD SEQ:

Start Date: 2005-09-30 04:00:00 Finish Date: 9/30/2005 4:00:00 AM

Qual: Not reported Current Action Lead: Fed Fac

Region: 09 Site ID: 0902761 CA4570024527 EPA ID:

Site Name: MARCH AIR FORCE BASE

NPL: FF: Υ OU: 00 Action Code: SI

Direction Distance

Elevation Site Database(s) EPA ID Number

## MARCH AIR FORCE BASE (Continued)

1000169261

**EDR ID Number** 

Action Name: SI SEQ: 1

Start Date: 1987-06-01 04:00:00 Finish Date: 6/1/1987 4:00:00 AM

Qual: L
Current Action Lead: Fed Fac

 Region:
 09

 Site ID:
 0902761

 EPA ID:
 CA4570024527

Site Name: MARCH AIR FORCE BASE

 NPL:
 F

 FF:
 Y

 OU:
 01

 Action Code:
 LX

 Action Name:
 FF RD

 SEQ:
 1

Start Date: 1996-04-07 05:00:00 Finish Date: 4/18/1996 4:00:00 AM

Qual: Not reported Current Action Lead: Fed Fac

 Region:
 09

 Site ID:
 0902761

 EPA ID:
 CA4570024527

Site Name: MARCH AIR FORCE BASE

 NPL:
 F

 FF:
 Y

 OU:
 04

 Action Code:
 LW

 Action Name:
 FF RI/FS

 SEQ:
 2

 Start Date:
 1990-09-27 04:00:00

 Finish Date:
 9/29/2005 4:00:00 AM

Qual: Not reported Current Action Lead: Fed Fac

 Region:
 09

 Site ID:
 0902761

 EPA ID:
 CA4570024527

Site Name: MARCH AIR FORCE BASE

 NPL:
 F

 FF:
 Y

 OU:
 04

 Action Code:
 RO

 Action Name:
 ROD

 SEQ:
 3

Start Date: 2005-09-29 04:00:00 Finish Date: 9/29/2005 4:00:00 AM

Qual: Not reported Current Action Lead: Fed Fac

 Region:
 09

 Site ID:
 0902761

 EPA ID:
 CA4570024527

Site Name: MARCH AIR FORCE BASE

NPL:

Direction Distance

**EDR ID Number** Elevation Site Database(s) **EPA ID Number** 

MARCH AIR FORCE BASE (Continued)

1000169261

FF: Υ OU: 00 Action Code: DS Action Name: **DISCVRY** SEQ:

Start Date: 1985-02-01 06:00:00 Finish Date: 2/1/1985 6:00:00 AM Not reported Qual: Current Action Lead: Fed Fac

Region: 09 Site ID: 0902761 EPA ID: CA4570024527

Site Name: MARCH AIR FORCE BASE NPL:

FF: OU: 02 Action Code: LW FF RI/FS Action Name:

SEQ:

Start Date: 1995-07-01 04:00:00 Finish Date: 7/1/1997 4:00:00 AM Qual: Not reported **Current Action Lead:** Fed Fac

Region: 09 Site ID: 0902761 EPA ID: CA4570024527

MARCH AIR FORCE BASE Site Name:

NPL: FF: OU: 02 Action Code: RO Action Name: ROD SEQ:

Start Date: 2004-04-01 05:00:00 Finish Date: 4/1/2004 5:00:00 AM Qual: Not reported Current Action Lead: Fed Fac

09 Region: Site ID: 0902761 EPA ID: CA4570024527

MARCH AIR FORCE BASE Site Name:

NPL: FF: Υ OU: 01 Action Code: LW Action Name: FF RI/FS

SEQ: Start Date: 1990-09-27 04:00:00 Finish Date: 6/20/1996 4:00:00 AM

Not reported Qual: Current Action Lead: Fed Fac

Region: 09 Site ID: 0902761

Direction Distance

Elevation Site Database(s) EPA ID Number

MARCH AIR FORCE BASE (Continued)

1000169261

**EDR ID Number** 

EPA ID: CA4570024527

Site Name: MARCH AIR FORCE BASE

 NPL:
 F

 FF:
 Y

 OU:
 01

 Action Code:
 RO

 Action Name:
 ROD

 SEQ:
 1

Start Date: 1996-06-20 04:00:00 Finish Date: 6/20/1996 4:00:00 AM

Qual: Not reported Current Action Lead: Fed Fac

 Region:
 09

 Site ID:
 0902761

 EPA ID:
 CA4570024527

Site Name: MARCH AIR FORCE BASE

 NPL:
 F

 FF:
 Y

 OU:
 00

 Action Code:
 PA

 Action Name:
 PA

 SEQ:
 1

 Start Date:
 1987-02-01 05:00:00

 Finish Date:
 2/1/1987 5:00:00 AM

Qual:

Current Action Lead: Fed Fac

 Region:
 09

 Site ID:
 0902761

 EPA ID:
 CA4570024527

Site Name: MARCH AIR FORCE BASE

 NPL:
 F

 FF:
 Y

 OU:
 02

 Action Code:
 LW

 Action Name:
 FF RI/FS

 SEQ:
 4

Start Date: 1992-01-24 05:00:00 Finish Date: 4/30/1995 4:00:00 AM

Qual: Not reported Current Action Lead: Fed Fac

 Region:
 09

 Site ID:
 0902761

 EPA ID:
 CA4570024527

Site Name: MARCH AIR FORCE BASE

 NPL:
 F

 FF:
 Y

 OU:
 01

 Action Code:
 EE

 Action Name:
 EE/CA

 SEQ:
 1

Start Date: 2018-11-12 06:00:00 Finish Date: 11/12/2018 6:00:00 AM

Qual: Not reported Current Action Lead: Fed Fac

MAP FINDINGS Map ID

Direction Distance

**EDR ID Number** Elevation Site Database(s) **EPA ID Number** 

## MARCH AIR FORCE BASE (Continued)

1000169261

Region: 09 Site ID: 0902761 EPA ID: CA4570024527

Site Name: MARCH AIR FORCE BASE NPL: F FF: Υ

OU: 01 Action Code: LY Action Name: FF RA SEQ:

1996-03-05 05:00:00 Start Date: Finish Date: Not reported Not reported Qual: **Current Action Lead:** Fed Fac

09 Region: Site ID: 0902761 EPA ID: CA4570024527

Site Name: MARCH AIR FORCE BASE

NPL: FF: Υ OU: 05 Action Code: LW Action Name: FF RI/FS SEQ:

Start Date: 2005-10-30 04:00:00 Finish Date: 5/21/2015 5:00:00 AM

Qual: Not reported **Current Action Lead:** Fed Fac

Region: 09 Site ID: 0902761 EPA ID: CA4570024527

Site Name: MARCH AIR FORCE BASE

NPL: FF: OU: 05 Action Code: RO Action Name: ROD SEQ:

2019-04-22 05:00:00 Start Date: Finish Date: 4/22/2019 5:00:00 AM

Qual: R **Current Action Lead:** Fed Fac

RCRA-LQG:

Date Form Received by Agency: 2016-02-29 00:00:00.0

Handler Name: MARCH AIR RESERVE BASE

Handler Address: 610 MEYER DR Handler City, State, Zip: MARCH ARB, CA 92518 EPA ID: CA4570024527 Contact Name: **CRAIG HUNTER** Contact Address: MEYER DR

Contact City, State, Zip: MARCH ARB, CA 92518

Contact Telephone: 951-655-5082 Contact Fax: Not reported

Direction Distance Elevation

ance EDR ID Number ation Site Database(s) EPA ID Number

#### MARCH AIR FORCE BASE (Continued)

Universal Waste Destination Facility:

1000169261

Contact Email: CRAIG.HUNTER.1@US.AF.MIL
Contact Title: HAZWASTE PROGRAM MANAGER

EPA Region: 09
Land Type: Federal

Federal Waste Generator Description: Large Quantity Generator

Non-Notifier:

Not reported
Biennial Report Cycle:

Accessibility:

Active Site Indicator:

State District Owner:

State District:

Mot reported

Not reported

Not reported

Not reported

Mailing Address:

MEYER DR

Mailing City, State, Zip: MARCH ARB, CA 92518

Owner Name: US AIR FORCE

Owner Type: Federal

Operator Name: GEN. RUSSELL A. MUNCY
Operator Type: Federal

Short-Term Generator Activity: No Importer Activity: No Mixed Waste Generator: No Transporter Activity: No Transfer Facility Activity: No Recycler Activity with Storage: No Small Quantity On-Site Burner Exemption: No Smelting Melting and Refining Furnace Exemption: No **Underground Injection Control:** Nο Off-Site Waste Receipt: Nο Universal Waste Indicator: Yes

Federal Universal Waste:

Active Site Fed-Reg Treatment Storage and Disposal Facility:

Active Site Converter Treatment storage and Disposal Facility:

Not reported

Not reported

Active Site State-Reg Handler: -

Active Site State-Reg Treatment Storage and Disposal Facility:

Federal Facility Indicator: The land is federally-owned, The site is federally-owned, The site is

Yes

Not reported

federally-operated Hazardous Secondary Material Indicator: NN

Sub-Part K Indicator: Not reported

Commercial TSD Indicator: No

Treatment Storage and Disposal Type: Not reported 2018 GPRA Permit Baseline: Not on the Baseline 2018 GPRA Renewals Baseline: Not on the Baseline Permit Renewals Workload Universe: Not reported Permit Workload Universe: Not reported Permit Progress Universe: Not reported Post-Closure Workload Universe: Not reported Closure Workload Universe: Not reported

202 GPRA Corrective Action Baseline:

Corrective Action Workload Universe:

Subject to Corrective Action Universe:

No
Non-TSDFs Where RCRA CA has Been Imposed Universe:

TSDFs Potentially Subject to CA Under 3004 (u)/(v) Universe:

TSDFs Only Subject to CA under Discretionary Auth Universe:

No

Corrective Action Priority Ranking: No NCAPS ranking

Environmental Control Indicator:

No
Institutional Control Indicator:

No
Human Exposure Controls Indicator:

N/A

Map ID MAP FINDINGS
Direction

Distance Elevation

EDR ID Number
on Site Database(s) EPA ID Number

MARCH AIR FORCE BASE (Continued)

1000169261

Groundwater Controls Indicator: N/A
Operating TSDF Universe: Not reported
Full Enforcement Universe: Not reported

Significant Non-Complier Universe:

Unaddressed Significant Non-Complier Universe:

No Addressed Significant Non-Complier Universe:

No Significant Non-Complier With a Compliance Schedule Universe:

No

Financial Assurance Required: Not reported

Handler Date of Last Change: 2016-11-04 19:42:33.0

Recognized Trader-Importer:

Recognized Trader-Exporter:

No
Importer of Spent Lead Acid Batteries:

No
Exporter of Spent Lead Acid Batteries:

No
Recycler Activity Without Storage:

No
Manifest Broker:

No

Sub-Part P Indicator: Not reported

Biennial: List of Years

Year: 2015

Click Here for Biennial Reporting System Data: Year: 2013

Click Here for Biennial Reporting System Data: Year: 2011

Click Here for Biennial Reporting System Data: Year: 2009

Click Here for Biennial Reporting System Data: Year: 2007

Click Here for Biennial Reporting System Data: Year: 2005

Click Here for Biennial Reporting System Data: Year: 2003

Click Here for Biennial Reporting System Data: Year: 2001

Click Here for Biennial Reporting System Data:

Hazardous Waste Summary:

Waste Code: D001

Waste Description: IGNITABLE WASTE

Waste Code: D002

Waste Description: CORROSIVE WASTE

Waste Code: D003

Waste Description: REACTIVE WASTE

Waste Code: D004
Waste Description: ARSENIC

Map ID MAP FINDINGS
Direction

Distance

Elevation Site Database(s) EPA ID Number

MARCH AIR FORCE BASE (Continued)

1000169261

**EDR ID Number** 

Waste Code: D005
Waste Description: BARIUM

Waste Code: D006
Waste Description: CADMIUM

Waste Code: D007
Waste Description: CHROMIUM

Waste Code: D008 Waste Description: LEAD

Waste Code: D009
Waste Description: MERCURY

Waste Code: D011
Waste Description: SILVER

Waste Code: D018
Waste Description: BENZENE

Waste Code: D021

Waste Description: CHLOROBENZENE

Waste Code: D035

Waste Description: METHYL ETHYL KETONE

Waste Code: F001

Waste Description: THE FOLLOWING SPENT HALOGENATED SOLVENTS USED IN DEGREASING:

TETRACHLOROETHYLENE, TRICHLORETHYLENE, METHYLENE CHLORIDE, 1,1,1-TRICHLOROETHANE, CARBON TETRACHLORIDE AND CHLORINATED

FLUOROCARBONS; ALL SPENT SOLVENT MIXTURES/BLENDS USED IN DEGREASING CONTAINING, BEFORE USE, A TOTAL OF TEN PERCENT OR MORE (BY VOLUME) OF ONE OR MORE OF THE ABOVE HALOGENATED SOLVENTS OR THOSE SOLVENTS LISTED

IN F002, F004, AND F005; AND STILL BOTTOMS FROM THE RECOVERY OF THESE SPENT SOLVENTS AND SPENT SOLVENT MIXTURES.

Waste Code: F002

Waste Description: THE FOLLOWING SPENT HALOGENATED SOLVENTS: TETRACHLOROETHYLENE,

METHYLENE CHLORIDE, TRICHLOROETHYLENE, 1,1,1-TRICHLOROETHANE,

CHLOROBENZENE, 1,1,2-TRICHLORO-1,2,2-TRIFLUOROETHANE,

ORTHO-DICHLOROBENZENE, TRICHLOROFLUOROMETHANE, AND 1,1,2,

TRICHLOROETHANE; ALL SPENT SOLVENT MIXTURES/BLENDS CONTAINING, BEFORE USE, A TOTAL OF TEN PERCENT OR MORE (BY VOLUME) OF ONE OR MORE OF THE ABOVE HALOGENATED SOLVENTS OR THOSE SOLVENTS LISTED IN F001, F004, AND F005; AND STILL BOTTOMS FROM THE RECOVERY OF THESE SPENT SOLVENTS AND

SPENT SOLVENT MIXTURES.

Waste Code: F003

Waste Description: THE FOLLOWING SPENT NONHALOGENATED SOLVENTS: XYLENE, ACETONE, ETHYL

ACETATE, ETHYL BENZENE, ETHYL ETHER, METHYL ISOBUTYL KETONE, N-BUTYL

ALCOHOL, CYCLOHEXANONE, AND METHANOL; ALL SPENT SOLVENT MIXTURES/BLENDS CONTAINING, BEFORE USE, ONLY THE ABOVE SPENT NONHALOGENATED SOLVENTS; AND ALL SPENT SOLVENT MIXTURES/BLENDS CONTAINING, BEFORE USE, ONE OR MORE OF THE ABOVE NONHALOGENATED SOLVENTS, AND A TOTAL OF TEN PERCENT OR MORE (BY VOLUME) OF ONE OR MORE OF THOSE SOLVENTS LISTED IN F001, F002, F004, AND F005; AND STILL

Direction Distance

Elevation Site Database(s) EPA ID Number

## MARCH AIR FORCE BASE (Continued)

1000169261

**EDR ID Number** 

BOTTOMS FROM THE RECOVERY OF THESE SPENT SOLVENTS AND SPENT SOLVENT

MIXTURES.

Waste Code: F005

Waste Description: THE FOLLOWING SPENT NONHALOGENATED SOLVENTS: TOLUENE, METHYL ETHYL

KETONE, CARBON DISULFIDE, ISOBUTANOL, PYRIDINE, BENZENE,

2-ETHOXYETHANOL, AND 2-NITROPROPANE; ALL SPENT SOLVENT MIXTURES/BLENDS CONTAINING, BEFORE USE, A TOTAL OF TEN PERCENT OR MORE (BY VOLUME) OF ONE OR MORE OF THE ABOVE NONHALOGENATED SOLVENTS OR THOSE SOLVENTS LISTED IN F001, F002, OR F004; AND STILL BOTTOMS FROM THE RECOVERY OF

THESE SPENT SOLVENTS AND SPENT SOLVENT MIXTURES.

Waste Code: P098

Waste Description: POTASSIUM CYANIDE (OR) POTASSIUM CYANIDE K(CN)

Waste Code: U188
Waste Description: PHENOL

Waste Code: U227

Waste Description: 1,1,2-TRICHLOROETHANE (OR) ETHANE, 1,1,2-TRICHLORO-

Handler - Owner Operator:

Owner/Operator Indicator: Owner

Owner/Operator Name: USAF RESERVE COMMAND

Legal Status: Federal

Date Became Current: 2006-07-23 00:00:00.

Date Ended Current: Not reported

Owner/Operator Address: 2145 GRAEBER STREET, ST 117
Owner/Operator City, State, Zip: MARCH AIR RESERVE BASE, CA 92518

Owner/Operator Telephone: 951-655-4520
Owner/Operator Telephone Ext: Not reported
Owner/Operator Fax: Not reported
Owner/Operator Email: Not reported

Owner/Operator Indicator: Owner

Owner/Operator Name: US AIR FORCE

Legal Status: Federal

Date Became Current: 1918-01-01 00:00:00.

Date Ended Current: Not reported

Owner/Operator Address: 2145 GRAEBER ST., SUITE 117

Owner/Operator City, State, Zip: MARCH AIR RESERVE BASE, CA 92518-1667

Owner/Operator Telephone:

Owner/Operator Telephone Ext:

Owner/Operator Fax:

Owner/Operator Email:

Not reported

Not reported

Not reported

Owner/Operator Indicator: Operator

Owner/Operator Name: COLONEL JAMES T. RUBEOR

Legal Status: Federal

Date Became Current: 2003-07-19 00:00:00.

Date Ended Current:

Owner/Operator Address:

Owner/Operator City, State, Zip:

Owner/Operator Telephone:

Owner/Operator Telephone Ext:

Owner/Operator Fax:

Owner/Operator Fax:

Owner/Operator Email:

Not reported

Not reported

Not reported

MAP FINDINGS Map ID Direction

Distance

**EDR ID Number** Elevation Site Database(s) **EPA ID Number** 

Owner

#### MARCH AIR FORCE BASE (Continued)

1000169261

Owner/Operator Indicator:

USAF RESERVE COMMAND Owner/Operator Name:

Legal Status: Federal

Date Became Current: 1918-01-01 00:00:00.

Date Ended Current: Not reported

2145 GRABER STREET SUITE 117 Owner/Operator Address: Owner/Operator City, State, Zip: MARCH ARB, CA 92518-2166

Owner/Operator Telephone: 951-655-4520 Owner/Operator Telephone Ext: Not reported Owner/Operator Fax: Not reported Owner/Operator Email: Not reported

Owner/Operator Indicator: Operator Owner/Operator Name: **COL MARY ARB** 

Legal Status: Federal

Date Became Current: 2010-01-01 00:00:00.

Date Ended Current: Not reported

2145 GRABER STREET SUITE 117 Owner/Operator Address: Owner/Operator City, State, Zip: MARCH ARB, CA 92518-2166

Owner/Operator Telephone: Not reported Owner/Operator Telephone Ext: Not reported Owner/Operator Fax: Not reported Owner/Operator Email: Not reported

Owner/Operator Indicator: Owner

Owner/Operator Name: **US AIR FORCE** 

Legal Status: Federal

Date Became Current: 1945-01-01 00:00:00. Date Ended Current: Not reported Owner/Operator Address: 2145 GRAEBER Owner/Operator City, State, Zip: MARCH ARB, CA 92518

Owner/Operator Telephone: 951-655-4665 Owner/Operator Telephone Ext: Not reported Owner/Operator Fax: Not reported Owner/Operator Email: Not reported

Owner/Operator Indicator: Operator

MULTIPLE OPS - ALL USAF COMMANDS Owner/Operator Name:

Legal Status: Federal Date Became Current: Not reported **Date Ended Current:** Not reported Owner/Operator Address: 22 CSG/CC

Owner/Operator City, State, Zip: CITY NOT REPORTED, CA 99999

Owner/Operator Telephone: 714-655-4735 Owner/Operator Telephone Ext: Not reported Owner/Operator Fax: Not reported Owner/Operator Email: Not reported

Owner/Operator Indicator: Owner Owner/Operator Name: **USAF** Legal Status: Federal Date Became Current: Not reported Not reported Date Ended Current: 452 SPTG CEV Owner/Operator Address:

MARCH ARB, CA 92518-2166 Owner/Operator City, State, Zip:

Owner/Operator Telephone: 909-655-5069 Owner/Operator Telephone Ext: Not reported

Direction Distance Elevation

Site Database(s) EPA ID Number

MARCH AIR FORCE BASE (Continued)

1000169261

**EDR ID Number** 

Owner/Operator Fax: Not reported Owner/Operator Email: Not reported

Owner/Operator Indicator: Owner

Owner/Operator Name: US AIR FORCE Legal Status: Federal

Date Became Current: 1947-01-01 00:00:00.

Date Ended Current: Not reported

Owner/Operator Address: 2145 GRAEBER ST, BLDG 470 Owner/Operator City, State, Zip: MARCH ARB, CA 92518

Owner/Operator Telephone: 951-655-4665
Owner/Operator Telephone Ext: Not reported
Owner/Operator Fax: Not reported
Owner/Operator Email: Not reported

Owner/Operator Indicator: Operator

Owner/Operator Name: GEN. RUSSELL A. MUNCY

Legal Status: Federal

Date Became Current: 2013-11-01 00:00:00.

Date Ended Current:

Owner/Operator Address:

Owner/Operator City, State, Zip:

Owner/Operator Telephone:

Owner/Operator Telephone Ext:

Owner/Operator Telephone Ext:

Owner/Operator Fax:

Owner/Operator Fax:

Not reported

Not reported

Not reported

Not reported

Owner/Operator Indicator: Owner

Owner/Operator Name: UNITED STATES AIR FORCE

Legal Status: Federal

Date Became Current: 1918-01-01 00:00:00.

Date Ended Current: Not reported

Owner/Operator Address: 2145 GRAEBER STREET, SUITE 117
Owner/Operator City, State, Zip: MARCH AIR RESERVE BASE, CA 92518

Owner/Operator Telephone:

Owner/Operator Telephone Ext:

Owner/Operator Fax:

Owner/Operator Fax:

Owner/Operator Email:

Not reported

Not reported

Owner/Operator Indicator: Operator

Owner/Operator Name: GENERAL JAMES L. MELIN

Legal Status: Private

Date Became Current: 2006-07-23 00:00:00.

Date Ended Current:

Owner/Operator Address:

Owner/Operator City, State, Zip:

Owner/Operator Telephone:

Owner/Operator Telephone Ext:

Owner/Operator Telephone Ext:

Owner/Operator Fax:

Owner/Operator Fax:

Not reported

Not reported

Not reported

Not reported

Owner/Operator Indicator: Operator

Owner/Operator Name: GENERAL JAMES L. MELIN

Legal Status: Federal

Date Became Current: 2006-07-23 00:00:00.

Date Ended Current: Not reported Owner/Operator Address: Not reported

Distance Elevation Site

Site Database(s) EPA ID Number

MARCH AIR FORCE BASE (Continued)

1000169261

**EDR ID Number** 

Owner/Operator City,State,Zip:

Owner/Operator Telephone:

Owner/Operator Telephone Ext:

Owner/Operator Fax:

Owner/Operator Fax:

Owner/Operator Email:

Not reported

Not reported

Owner/Operator Indicator: Operator

Owner/Operator Name: COL. RUSSELL A MUNCY

Legal Status: Federal

Date Became Current: 2013-11-01 00:00:00.

Date Ended Current:

Owner/Operator Address:

Owner/Operator City, State, Zip:

Owner/Operator Telephone:

Owner/Operator Telephone Ext:

Owner/Operator Telephone Ext:

Owner/Operator Fax:

Owner/Operator Fax:

Owner/Operator Email:

Not reported

Not reported

Owner/Operator Indicator: Owner

Owner/Operator Name: UNITED STATES AIR FORCE

Legal Status: Private

Date Became Current: 1918-01-01 00:00:00.

Date Ended Current: Not reported

Owner/Operator Address: 2145 GRAEBER STREET, ST 117
Owner/Operator City, State, Zip: MARCH AIR RESERVE BASE, CA 92518

Owner/Operator Telephone:

Owner/Operator Telephone Ext:

Owner/Operator Fax:

Owner/Operator Email:

Not reported

Not reported

Not reported

Owner/Operator Indicator: Operator

Owner/Operator Name: GENERAL JAMES T. RUBEOR

Legal Status: Federal

Date Became Current: 2003-07-19 00:00:00.

Date Ended Current:

Owner/Operator Address:

Owner/Operator City, State, Zip:

Owner/Operator Telephone:

Owner/Operator Telephone Ext:

Owner/Operator Telephone Ext:

Owner/Operator Fax:

Owner/Operator Fax:

Owner/Operator Email:

Not reported

Not reported

Historic Generators:

Receive Date: 2010-07-15 00:00:00.0

Handler Name: MARCH AIR RESERVE BASE

Federal Waste Generator Description: Large Quantity Generator

State District Owner: Not reported

Large Quantity Handler of Universal Waste:

Recognized Trader Importer:

No
Recognized Trader Exporter:

No
Spent Lead Acid Battery Importer:

No
Spent Lead Acid Battery Exporter:

No
Current Record:

No

Non Storage Recycler Activity:

Electronic Manifest Broker:

Not reported

Not reported

Receive Date: 2013-03-20 00:00:00.0

Direction Distance

Elevation Site Database(s) EPA ID Number

MARCH AIR FORCE BASE (Continued)

1000169261

**EDR ID Number** 

Handler Name: MARCH AIR RESERVE BASE

Federal Waste Generator Description: Large Quantity Generator

State District Owner: Not reported

Large Quantity Handler of Universal Waste:

Recognized Trader Importer:

No
Recognized Trader Exporter:

No
Spent Lead Acid Battery Importer:

No
Spent Lead Acid Battery Exporter:

No
Current Record:

No

Non Storage Recycler Activity: Not reported Electronic Manifest Broker: Not reported

Receive Date: 2014-10-22 00:00:00.0

Handler Name: MARCH AIR RESERVE BASE

Federal Waste Generator Description: Large Quantity Generator

State District Owner: Not reported

Large Quantity Handler of Universal Waste: Yes
Recognized Trader Importer: No
Recognized Trader Exporter: No
Spent Lead Acid Battery Importer: No
Spent Lead Acid Battery Exporter: No
Current Record: No

Non Storage Recycler Activity: Not reported Electronic Manifest Broker: Not reported

Receive Date: 2016-02-29 00:00:00.0

Handler Name: MARCH AIR RESERVE BASE

Federal Waste Generator Description: Large Quantity Generator

State District Owner: Not reported Large Quantity Handler of Universal Waste: Yes

Receive Date: 1996-09-01 00:00:00.0

Handler Name: MARCH AIR RESERVE BASE

Federal Waste Generator Description: Large Quantity Generator

State District Owner: Not reported

Large Quantity Handler of Universal Waste:

Recognized Trader Importer:

No
Recognized Trader Exporter:

No
Spent Lead Acid Battery Importer:

No
Spent Lead Acid Battery Exporter:

No
Current Record:

No

Non Storage Recycler Activity:

Electronic Manifest Broker:

Not reported

Not reported

Receive Date: 2000-07-14 00:00:00.0

Handler Name: MARCH AIR RESERVE BASE

Federal Waste Generator Description: Large Quantity Generator

State District Owner: Not reported

Large Quantity Handler of Universal Waste: No Recognized Trader Importer: No

Distance Elevation

ation Site Database(s) EPA ID Number

MARCH AIR FORCE BASE (Continued)

1000169261

**EDR ID Number** 

Recognized Trader Exporter:

No
Spent Lead Acid Battery Importer:

No
Spent Lead Acid Battery Exporter:

No
Current Record:

No

Non Storage Recycler Activity: Not reported Electronic Manifest Broker: Not reported

Receive Date: 1992-03-30 00:00:00.0

Handler Name: MARCH AIR FORCE BASE

Federal Waste Generator Description: Large Quantity Generator

State District Owner: Not reported

Large Quantity Handler of Universal Waste: No Recognized Trader Importer: No Recognized Trader Exporter: No Spent Lead Acid Battery Importer: No Spent Lead Acid Battery Exporter: No Current Record: No

Non Storage Recycler Activity: Not reported Electronic Manifest Broker: Not reported

Receive Date: 1994-03-31 00:00:00.0

Handler Name: MARCH AIR FORCE BASE, CA

Federal Waste Generator Description: Large Quantity Generator

State District Owner: Not reported

Large Quantity Handler of Universal Waste:
Recognized Trader Importer:
No
Recognized Trader Exporter:
No
Spent Lead Acid Battery Importer:
No
Spent Lead Acid Battery Exporter:
No
Current Record:
No

Non Storage Recycler Activity: Not reported Electronic Manifest Broker: Not reported

Receive Date: 1996-03-26 00:00:00.0

Handler Name: MARCH AFB, CA

Federal Waste Generator Description: Large Quantity Generator

State District Owner: Not reported

Large Quantity Handler of Universal Waste: No Recognized Trader Importer: No Recognized Trader Exporter: No Spent Lead Acid Battery Importer: No Spent Lead Acid Battery Exporter: No Current Record: No

Non Storage Recycler Activity: Not reported Electronic Manifest Broker: Not reported

Receive Date: 1999-03-04 00:00:00.0

Handler Name: MARCH ARB, CA

Federal Waste Generator Description: Large Quantity Generator

State District Owner: Not reported

Large Quantity Handler of Universal Waste:

Recognized Trader Importer:

No
Recognized Trader Exporter:

No
Spent Lead Acid Battery Importer:

No
Spent Lead Acid Battery Exporter:

No
Current Record:

Non Storage Recycler Activity: Not reported

Distance Elevation

on Site Database(s) EPA ID Number

MARCH AIR FORCE BASE (Continued)

1000169261

**EDR ID Number** 

Electronic Manifest Broker: Not reported

Receive Date: 2000-10-12 00:00:00.0

Handler Name: MARCH ARB CA

Federal Waste Generator Description: Large Quantity Generator

State District Owner: Not reported

Large Quantity Handler of Universal Waste:

Recognized Trader Importer:

No
Recognized Trader Exporter:

No
Spent Lead Acid Battery Importer:

No
Spent Lead Acid Battery Exporter:

No
Current Record:

No

Non Storage Recycler Activity: Not reported Electronic Manifest Broker: Not reported

Receive Date: 2002-04-10 00:00:00.0

Handler Name: MARCH AIR RESERVE BASE

Federal Waste Generator Description: Large Quantity Generator

State District Owner: Not reported

Large Quantity Handler of Universal Waste:

Recognized Trader Importer:

No
Recognized Trader Exporter:

No
Spent Lead Acid Battery Importer:

No
Spent Lead Acid Battery Exporter:

No
Current Record:

No

Non Storage Recycler Activity: Not reported Electronic Manifest Broker: Not reported

Receive Date: 2004-02-25 00:00:00.0

Handler Name: MARCH AIR RESERVE BASE

Federal Waste Generator Description: Large Quantity Generator

State District Owner: Not reported

Large Quantity Handler of Universal Waste:

Recognized Trader Importer:

No
Recognized Trader Exporter:

No
Spent Lead Acid Battery Importer:

No
Spent Lead Acid Battery Exporter:

No
Current Record:

No

Non Storage Recycler Activity: Not reported Electronic Manifest Broker: Not reported

Receive Date: 2006-02-08 00:00:00.0

Handler Name: MARCH AIR RESERVE BASE

Federal Waste Generator Description: Large Quantity Generator

State District Owner: Not reported

Large Quantity Handler of Universal Waste:

Recognized Trader Importer:

No
Recognized Trader Exporter:

No
Spent Lead Acid Battery Importer:

No
Spent Lead Acid Battery Exporter:

No
Current Record:

No
Non
Storage Recycler Activity:

No

Non Storage Recycler Activity:

Electronic Manifest Broker:

Not reported

Not reported

Receive Date: 2008-03-26 00:00:00.0

Handler Name: MARCH AIR RESERVE BASE

Federal Waste Generator Description: Large Quantity Generator

Distance Elevation

Site Database(s) EPA ID Number

Not reported

Not reported

## MARCH AIR FORCE BASE (Continued)

1000169261

**EDR ID Number** 

State District Owner: Not reported

Large Quantity Handler of Universal Waste: No Recognized Trader Importer: No Recognized Trader Exporter: No Spent Lead Acid Battery Importer: No Spent Lead Acid Battery Exporter: No Current Record: No

Non Storage Recycler Activity: Not reported Electronic Manifest Broker: Not reported

List of NAICS Codes and Descriptions:

NAICS Code: 92811

NAICS Description: NATIONAL SECURITY

NAICS Code: 92812

NAICS Description: INTERNATIONAL AFFAIRS

Facility Has Received Notices of Violation:

Agency Which Determined Violation:

Violation Short Description:

Found Violation: No

Date Violation was Determined: Not reported Actual Return to Compliance Date: Not reported Return to Compliance Qualifier: Not reported Violation Responsible Agency: Not reported Scheduled Compliance Date: Not reported Enforcement Identifier: Not reported Date of Enforcement Action: Not reported Enforcement Responsible Agency: Not reported Enforcement Docket Number: Not reported **Enforcement Attorney:** Not reported Corrective Action Component: Not reported Appeal Initiated Date: Not reported Not reported Appeal Resolution Date: Disposition Status Date: Not reported Disposition Status: Not reported Disposition Status Description: Not reported

Consent/Final Order Sequence Number:Not reported

Consent/Final Order Respondent Name: Not reported Consent/Final Order Lead Agency: Not reported

Enforcement Type: Not reported

Enforcement Responsible Person: Not reported Enforcement Responsible Sub-Organization: Not reported

SEP Sequence Number: Not reported SEP Expenditure Amount: Not reported SEP Scheduled Completion Date: Not reported SEP Actual Date: Not reported SEP Defaulted Date: Not reported SEP Type: Not reported SEP Type Description: Not reported Proposed Amount: Not reported Not reported Final Monetary Amount: Paid Amount: Not reported Final Count: Not reported Final Amount: Not reported

Distance Elevation Site EDR ID Number

Database(s) EPA ID Number

MARCH AIR FORCE BASE (Continued)

1000169261

Found Violation: Yes Agency Which Determined Violation: EPA

Violation Short Description:Generators - GeneralDate Violation was Determined:1995-04-27 00:00:00.0Actual Return to Compliance Date:2000-04-27 00:00:00.0

Return to Compliance Qualifier: Not Resolved Violation Responsible Agency: EPA

Scheduled Compliance Date: Not reported

Enforcement Identifier: 002

Date of Enforcement Action: 1995-04-28 00:00:00.0

Enforcement Responsible Agency: EPA
Enforcement Docket Number: Not reported
Enforcement Attorney: Not reported

Corrective Action Component: No

Appeal Initiated Date:

Appeal Resolution Date:

Disposition Status Date:

Disposition Status:

Not reported

Consent/Final Order Sequence Number:Not reported

Consent/Final Order Respondent Name:

Consent/Final Order Lead Agency:

Not reported

Not reported

Not reported

Not reported

WRITTEN INFORMAL

Enforcement Responsible Person:

Enforcement Responsible Sub-Organization:

Not reported

SEP Sequence Number: Not reported

SEP Expenditure Amount: Not reported SEP Scheduled Completion Date: Not reported SEP Actual Date: Not reported SEP Defaulted Date: Not reported SEP Type: Not reported SEP Type Description: Not reported Proposed Amount: Not reported Final Monetary Amount: Not reported Not reported Paid Amount: Final Count: Not reported Final Amount: Not reported

Found Violation: Yes Agency Which Determined Violation: EPA

Violation Short Description:Generators - GeneralDate Violation was Determined:1984-03-05 00:00:00.0Actual Return to Compliance Date:1995-04-04 00:00:00.0

Return to Compliance Qualifier:

Violation Responsible Agency:

Scheduled Compliance Date:

Unverifiable

EPA

Not reported

Enforcement Identifier: 001

Date of Enforcement Action: 1984-05-18 00:00:00.0

Enforcement Responsible Agency: EPA

Enforcement Docket Number: Not reported Enforcement Attorney: Not reported

Corrective Action Component: No

Appeal Initiated Date:

Appeal Resolution Date:

Disposition Status Date:

Disposition Status:

Not reported

Map ID MAP FINDINGS
Direction

Distance Elevation

Site Database(s) EPA ID Number

Not reported

## MARCH AIR FORCE BASE (Continued)

1000169261

**EDR ID Number** 

Consent/Final Order Sequence Number:Not reported

Consent/Final Order Respondent Name:

Consent/Final Order Lead Agency:

Enforcement Type:

Enforcement Responsible Person:

Enforcement Responsible Sub-Organization:

Not reported

R9EPA

Not reported

Not reported

SEP Sequence Number: Not reported

SEP Expenditure Amount: Not reported SEP Scheduled Completion Date: Not reported SEP Actual Date: Not reported SEP Defaulted Date: Not reported Not reported SEP Type: SEP Type Description: Not reported Proposed Amount: Not reported Final Monetary Amount: Not reported Paid Amount: Not reported Final Count: Not reported Final Amount: Not reported

Found Violation: No

Agency Which Determined Violation: Not reported Violation Short Description: Not reported Date Violation was Determined: Not reported Actual Return to Compliance Date: Not reported Return to Compliance Qualifier: Not reported Violation Responsible Agency: Not reported Scheduled Compliance Date: Not reported Enforcement Identifier: Not reported Date of Enforcement Action: Not reported Enforcement Responsible Agency: Not reported Enforcement Docket Number: Not reported **Enforcement Attorney:** Not reported Corrective Action Component: Not reported Appeal Initiated Date: Not reported Appeal Resolution Date: Not reported Disposition Status Date: Not reported **Disposition Status:** Not reported

Consent/Final Order Sequence Number:Not reported

Disposition Status Description:

Consent/Final Order Respondent Name: Not reported Consent/Final Order Lead Agency: Not reported

Enforcement Type: Not reported

Enforcement Responsible Person:

Enforcement Responsible Sub-Organization:

Not reported

Not reported

SEP Sequence Number: Not reported

SEP Expenditure Amount: Not reported SEP Scheduled Completion Date: Not reported SEP Actual Date: Not reported SEP Defaulted Date: Not reported Not reported SEP Type: SEP Type Description: Not reported Proposed Amount: Not reported Final Monetary Amount: Not reported Paid Amount: Not reported Final Count: Not reported Final Amount: Not reported

Distance Elevation Site EDR ID Number

Database(s) EPA ID Number

MARCH AIR FORCE BASE (Continued)

1000169261

**Evaluation Action Summary:** 

Evaluation Date: 2006-11-02 00:00:00.0

Evaluation Responsible Agency: State Found Violation: No

Evaluation Type Description: COMPLIANCE EVALUATION INSPECTION ON-SITE

Evaluation Responsible Person Identifier: Not reported Evaluation Responsible Sub-Organization: Not reported Actual Return to Compliance Date: Not reported Scheduled Compliance Date: Not reported Date of Request: Not reported Date Response Received: Not reported Request Agency: Not reported Former Citation: Not reported

Evaluation Date: 1995-04-04 00:00:00.0

Evaluation Responsible Agency: EPA Found Violation: Yes

Evaluation Type Description: COMPLIANCE EVALUATION INSPECTION ON-SITE

Evaluation Responsible Person Identifier: R9EPA
Evaluation Responsible Sub-Organization: Not reported

Actual Return to Compliance Date: 2000-04-27 00:00:00.0

Scheduled Compliance Date:

Date of Request:

Not reported
Not reported
Not reported
Request Agency:

Not reported
Not reported
Not reported
Not reported
Not reported

Evaluation Date: 1984-03-05 00:00:00.0

Evaluation Responsible Agency: EPA Found Violation: Yes

Evaluation Type Description: COMPLIANCE EVALUATION INSPECTION ON-SITE

Evaluation Responsible Person Identifier: R9EPA
Evaluation Responsible Sub-Organization: Not reported

Actual Return to Compliance Date: 1995-04-04 00:00:00.0

Scheduled Compliance Date:

Date of Request:

Not reported

Not reported

Not reported

Not reported

Request Agency:

Not reported

Not reported

Not reported

Not reported

Not reported

Not reported

Evaluation Date: 1996-05-06 00:00:00.0

Evaluation Responsible Agency: State Found Violation: No

Evaluation Type Description: FOLLOW-UP INSPECTION

Evaluation Responsible Person Identifier: R9STA Evaluation Responsible Sub-Organization: Not reported Actual Return to Compliance Date: Not reported Scheduled Compliance Date: Not reported Date of Request: Not reported Date Response Received: Not reported Request Agency: Not reported Former Citation: Not reported

Distance Elevation

Site Database(s) EPA ID Number

## MARCH AIR FORCE BASE (Continued)

1000169261

**EDR ID Number** 

SIte:

Name: MARCH AIR FORCE BASE

Address: 22 CSG/CC Address 2: Not reported

City, State, Zip: RIVERSIDE, CA 92518

 Event Code:
 Not reported

 Action Taken Date:
 08/01/2017

 EPA ID:
 CA4570024527

 Action Name:
 ROD Amendment

Action ID: 1
Operable Unit: 01
Contaminated Media: Soil

Contact Name: Not reported
Contact Telephone: Not reported
Event: Not reported

Federal Facility: Y
Fiscal Year: 2017

NPL Status: Currently on the Final NPL

Superfund Alternative Agreement: N

Latitude: 33.906389 Longitude: -117.255700

Media:

EPA ID: CA4570024527 Contaminated Media: Groundwater

Action ID: 3
Operable Unit: 04

Action Name:

Action Taken Date:

Event Code:

Contact Name:

Contact Telephone:

Event:

Action Taken Date:

09/29/2005

Not reported

Not reported

Not reported

Not reported

Not reported

Federal Facility: Y
Fiscal Year: 2005

NPL Status: Currently on the Final NPL

Superfund Alternative Agreement: N

Latitude: 33.906389 Longitude: -117.255700

EPA ID: CA4570024527

Contaminated Media: Soil
Action ID: 3
Operable Unit: 04

Action Name:
Record of Decision
Action Taken Date:
09/29/2005
Event Code:
Not reported
Contact Name:
Not reported
Contact Telephone:
Not reported
Event:
Not reported

Federal Facility: Y
Fiscal Year: 2005

NPL Status: Currently on the Final NPL

Superfund Alternative Agreement: N

Latitude: 33.906389 Longitude: -117.255700

Direction Distance

Elevation Site Database(s) EPA ID Number

#### MARCH AIR FORCE BASE (Continued)

1000169261

**EDR ID Number** 

EPA ID: CA4570024527 Contaminated Media: Groundwater

Action ID: 5
Operable Unit: 02

Action Name: Record of Decision
Action Taken Date: 09/30/2005
Event Code: Not reported
Contact Name: Not reported
Contact Telephone: Not reported
Event: Not reported

Federal Facility: Y
Fiscal Year: 2005

NPL Status: Currently on the Final NPL

Superfund Alternative Agreement: N

Latitude: 33.906389 Longitude: -117.255700

EPA ID: CA4570024527

Contaminated Media: Soil
Action ID: 5
Operable Unit: 02

Action Name:

Action Taken Date:

Event Code:

Contact Name:

Contact Telephone:

Event:

Record of Decision

09/30/2005

Not reported

Not reported

Not reported

Not reported

Not reported

Federal Facility: Y
Fiscal Year: 2005

NPL Status: Currently on the Final NPL

Superfund Alternative Agreement: N

 Latitude:
 33.906389

 Longitude:
 -117.255700

EPA ID: CA4570024527
Contaminated Media: Not reported

Action ID: 7
Operable Unit: 02

Action Name:
Record of Decision
Action Taken Date:
O4/01/2004
Event Code:
Not reported
Contact Name:
Not reported
Contact Telephone:
Not reported
Event:
Not reported

Federal Facility: Fiscal Year:

NPL Status: Currently on the Final NPL

2004

Superfund Alternative Agreement: N
Latitude: 33.906389
Longitude: -117.255700

EPA ID: CA4570024527

Contaminated Media: Soil Action ID: 3
Operable Unit: 04

Action Name: Record of Decision Action Taken Date: 09/29/2005

Direction Distance

Elevation Site Database(s) EPA ID Number

## MARCH AIR FORCE BASE (Continued)

1000169261

**EDR ID Number** 

Event Code: Not reported
Contact Name: Not reported
Contact Telephone: Not reported
Event: Not reported

Federal Facility: Y
Fiscal Year: 2005

NPL Status: Currently on the Final NPL

Superfund Alternative Agreement: N

Latitude: 33.906389 Longitude: -117.255700

EPA ID: CA4570024527

Contaminated Media: Soil
Action ID: 1
Operable Unit: 01

Action Name: Explanation of Significant Differences

Action Taken Date: 08/24/2000

Event Code: Not reported

Contact Name: Not reported

Contact Telephone: Not reported

Event: Not reported

Federal Facility: Y

Fiscal Year: 2000

NPL Status: Currently on the Final NPL

Superfund Alternative Agreement:

Latitude: 33.906389 Longitude: -117.255700

EPA ID: CA4570024527

Contaminated Media: Soil Action ID: 1
Operable Unit: 01

Action Name: ROD Amendment
Action Taken Date: 08/01/2017
Event Code: Not reported
Contact Name: Not reported
Contact Telephone: Not reported
Event: Not reported

Federal Facility: Y
Fiscal Year: 2017

NPL Status: Currently on the Final NPL

Superfund Alternative Agreement: N

Latitude: 33.906389 Longitude: -117.255700

EPA ID: CA4570024527

Contaminated Media: Soil
Action ID: 1
Operable Unit: 01

Action Name: ROD Amendment
Action Taken Date: 08/01/2017
Event Code: Not reported
Contact Name: Not reported
Contact Telephone: Not reported
Event: Not reported

Federal Facility: Y
Fiscal Year: 2017

Distance Elevation

n Site Database(s) EPA ID Number

MARCH AIR FORCE BASE (Continued)

1000169261

**EDR ID Number** 

NPL Status: Currently on the Final NPL

Superfund Alternative Agreement: N

Latitude: 33.906389 Longitude: -117.255700

EPA ID: CA4570024527

Contaminated Media: Soil
Action ID: 1
Operable Unit: 01

Action Name:

Action Taken Date:

Box 08/01/2017

Event Code:

Contact Name:

Contact Telephone:

Event:

Not reported

Not reported

Not reported

Not reported

Not reported

Federal Facility: Y
Fiscal Year: 2017

NPL Status: Currently on the Final NPL

Superfund Alternative Agreement: N

Latitude: 33.906389 Longitude: -117.255700

EPA ID: CA4570024527

Contaminated Media: Soil
Action ID: 1
Operable Unit: 01

Action Name:
Action Taken Date:
O8/01/2017
Event Code:
Not reported
Contact Name:
Not reported
Contact Telephone:
Not reported
Event:
Not reported

Federal Facility: Y
Fiscal Year: 2017

NPL Status: Currently on the Final NPL

Superfund Alternative Agreement: N

Latitude: 33.906389 Longitude: -117.255700

EPA ID: CA4570024527

Contaminated Media: Soil
Action ID: 1
Operable Unit: 01

Action Name:

Action Taken Date:

Box 08/01/2017

Event Code:

Contact Name:

Contact Telephone:

Event:

Not reported

Not reported

Not reported

Not reported

Event:

Not reported

Y

Federal Facility: Y
Fiscal Year: 2017

NPL Status: Currently on the Final NPL

Superfund Alternative Agreement: N

Latitude: 33.906389 Longitude: -117.255700

EPA ID: CA4570024527

Direction Distance Elevation

ation Site Database(s) EPA ID Number

#### MARCH AIR FORCE BASE (Continued)

1000169261

**EDR ID Number** 

Contaminated Media: Soil
Action ID: 1
Operable Unit: 01

Action Name:

Action Taken Date:

Be vent Code:

Contact Name:

Contact Telephone:

Be vent:

Action Taken Date:

08/01/2017

Not reported

Not reported

Not reported

Not reported

Not reported

Federal Facility: Y
Fiscal Year: 2017

NPL Status: Currently on the Final NPL

Superfund Alternative Agreement: N

Latitude: 33.906389 Longitude: -117.255700

EPA ID: CA4570024527
Contaminated Media: Soil Gas
Action ID: 1
Operable Unit: 01

Action Name:
Action Taken Date:

O8/01/2017

Event Code:

Contact Name:

Not reported

Contact Telephone:

Not reported

Event:

Not reported

Not reported

Federal Facility: Y
Fiscal Year: 2017

NPL Status: Currently on the Final NPL

Superfund Alternative Agreement: N

Latitude: 33.906389 Longitude: -117.255700

EPA ID: CA4570024527

Contaminated Media: Soil
Action ID: 3
Operable Unit: 02

Action Name:

Action Taken Date:

Event Code:

Contact Name:

Contact Telephone:

Event:

ROD Amendment

12/12/2016

Not reported

Not reported

Not reported

Not reported

Not reported

Federal Facility: Y

Fiscal Year: 2017

NPL Status: Currently on the Final NPL

Superfund Alternative Agreement:

Latitude: 33.906389 Longitude: -117.255700

EPA ID: CA4570024527 Contaminated Media: Groundwater

Action ID: 1
Operable Unit: 01

Action Name: Record of Decision
Action Taken Date: 06/20/1996
Event Code: Not reported

Map ID MAP FINDINGS
Direction

Distance Elevation

n Site Database(s) EPA ID Number

## MARCH AIR FORCE BASE (Continued)

1000169261

**EDR ID Number** 

Contact Name: Not reported Contact Telephone: Not reported Event: Not reported

Federal Facility: Y
Fiscal Year: 1996

NPL Status: Currently on the Final NPL

Superfund Alternative Agreement: N

Latitude: 33.906389 Longitude: -117.255700

EPA ID: CA4570024527

Contaminated Media: Soil
Action ID: 1
Operable Unit: 01

Action Name:

Action Taken Date:

Contact Name:

Contact Telephone:

Description

Record of Decision

06/20/1996

Not reported

Not reported

Not reported

Not reported

Not reported

Federal Facility: Y
Fiscal Year: 1996

NPL Status: Currently on the Final NPL

Superfund Alternative Agreement:

 Latitude:
 33.906389

 Longitude:
 -117.255700

EPA ID: CA4570024527 Contaminated Media: Groundwater

Action ID: 1
Operable Unit: 01

Action Name:

Action Taken Date:

Contact Name:

Contact Telephone:

Contact Telephone:

Record of Decision

06/20/1996

Not reported

Not reported

Not reported

Not reported

Not reported

Federal Facility: Y
Fiscal Year: 1996

NPL Status: Currently on the Final NPL

Superfund Alternative Agreement: N

Latitude: 33.906389 Longitude: -117.255700

EPA ID: CA4570024527

Contaminated Media: Soil
Action ID: 1
Operable Unit: 01

Action Name:
Record of Decision
Action Taken Date:
06/20/1996
Event Code:
Not reported
Contact Name:
Not reported
Contact Telephone:
Not reported
Event:
Not reported

Federal Facility: Y
Fiscal Year: 1996

NPL Status: Currently on the Final NPL

MAP FINDINGS Map ID Direction

Distance

**EDR ID Number** Elevation Site Database(s) **EPA ID Number** 

## MARCH AIR FORCE BASE (Continued)

1000169261

Superfund Alternative Agreement: Ν

33.906389 Latitude: Longitude: -117.255700

EPA ID: CA4570024527 Contaminated Media: Groundwater

Action ID: Operable Unit: 01

Action Name: Record of Decision Action Taken Date: 06/20/1996 Not reported Event Code: Contact Name: Not reported Not reported Contact Telephone: Event: Not reported

Federal Facility: Fiscal Year: 1996

NPL Status: Currently on the Final NPL

Superfund Alternative Agreement:

Latitude: 33.906389 -117.255700 Longitude:

EPA ID: CA4570024527

Contaminated Media: Soil Action ID: Operable Unit: 01

Action Name: Record of Decision Action Taken Date: 06/20/1996 **Event Code:** Not reported Not reported Contact Name: Contact Telephone: Not reported Not reported Event:

Federal Facility: Fiscal Year: 1996

**NPL Status:** Currently on the Final NPL

Superfund Alternative Agreement:

33.906389 Latitude: Longitude: -117.255700

EPA ID: CA4570024527 Contaminated Media: Free-phase NAPL

Action ID: Operable Unit:

Action Name: Record of Decision 06/20/1996 Action Taken Date: Not reported **Event Code:** Not reported Contact Name: Contact Telephone: Not reported Event: Not reported

Federal Facility: Fiscal Year: 1996

NPL Status: Currently on the Final NPL

Superfund Alternative Agreement: 33.906389 Latitude: Longitude: -117.255700

EPA ID: CA4570024527 Contaminated Media: Groundwater

MAP FINDINGS Map ID

Direction Distance

**EDR ID Number** Elevation Site Database(s) **EPA ID Number** 

#### MARCH AIR FORCE BASE (Continued)

1000169261

Action ID: 1 Operable Unit: 01

Action Name: Record of Decision Action Taken Date: 06/20/1996 **Event Code:** Not reported Not reported Contact Name: Contact Telephone: Not reported Not reported Event:

Federal Facility: Fiscal Year: 1996

NPL Status: Currently on the Final NPL

Superfund Alternative Agreement:

33.906389 Latitude: Longitude: -117.255700

EPA ID: CA4570024527

Contaminated Media: Soil Action ID: Operable Unit: 01

Record of Decision Action Name: Action Taken Date: 06/20/1996 **Event Code:** Not reported Contact Name: Not reported Contact Telephone: Not reported Event: Not reported

Federal Facility: Fiscal Year: 1996

NPL Status: Currently on the Final NPL

Superfund Alternative Agreement:

Latitude: 33.906389 -117.255700 Longitude:

EPA ID: CA4570024527

Contaminated Media: Soil Action ID: Operable Unit: 01

Action Name: Record of Decision Action Taken Date: 06/20/1996 Not reported **Event Code:** Contact Name: Not reported Contact Telephone: Not reported Event: Not reported

Federal Facility: 1996 Fiscal Year:

NPL Status: Currently on the Final NPL

Superfund Alternative Agreement:

Latitude: 33.906389 Longitude: -117.255700

EPA ID: CA4570024527

Contaminated Media: Soil Action ID: Operable Unit: 01

Action Name: Record of Decision Action Taken Date: 06/20/1996 **Event Code:** Not reported Contact Name: Not reported

Map ID MAP FINDINGS
Direction

Distance

Elevation Site Database(s) EPA ID Number

## MARCH AIR FORCE BASE (Continued)

1000169261

**EDR ID Number** 

Contact Telephone: Not reported Event: Not reported

Federal Facility: Y
Fiscal Year: 1996

NPL Status: Currently on the Final NPL

Superfund Alternative Agreement: N

Latitude: 33.906389 Longitude: -117.255700

EPA ID: CA4570024527 Contaminated Media: Groundwater

Action ID: 1
Operable Unit: 01

Action Name:

Action Taken Date:

Contact Name:

Contact Telephone:

Event:

Code:

Contact Telephone:

Code:

Contact Telephone:

Code:

Code:

Contact Telephone:

Code:

Code:

Contact Telephone:

Code:

Fiscal Year: 1996

NPL Status: Currently on the Final NPL

Superfund Alternative Agreement: N

Latitude: 33.906389 Longitude: -117.255700

EPA ID: CA4570024527 Contaminated Media: Groundwater

Action ID: 1
Operable Unit: 01

Action Name:
Record of Decision
Action Taken Date:
06/20/1996
Event Code:
Not reported
Contact Name:
Not reported
Contact Telephone:
Not reported
Event:
Not reported

Federal Facility: Y
Fiscal Year: 1996

NPL Status: Currently on the Final NPL

Superfund Alternative Agreement: N

Latitude: 33.906389 Longitude: -117.255700

EPA ID: CA4570024527 Contaminated Media: Free-phase NAPL

Action ID: 1
Operable Unit: 01

Action Name:

Action Taken Date:

Contact Name:

Contact Telephone:

Action Taken Date:

O6/20/1996

Not reported

Not reported

Not reported

Not reported

Not reported

Not reported

Federal Facility: Y
Fiscal Year: 1996

NPL Status: Currently on the Final NPL

Superfund Alternative Agreement: N

Map ID MAP FINDINGS
Direction

Distance

Elevation Site Database(s) EPA ID Number

MARCH AIR FORCE BASE (Continued)

1000169261

**EDR ID Number** 

Latitude: 33.906389 Longitude: -117.255700

EPA ID: CA4570024527 Contaminated Media: Groundwater

Action ID: 1
Operable Unit: 01

Action Name:

Action Taken Date:

Contact Name:

Contact Telephone:

Action Taken Date:

O6/20/1996

Not reported

Not reported

Not reported

Not reported

Not reported

Not reported

Federal Facility: Y
Fiscal Year: 1996

NPL Status: Currently on the Final NPL

Superfund Alternative Agreement: N

Latitude: 33.906389 Longitude: -117.255700

EPA ID: CA4570024527 Contaminated Media: Free-phase NAPL

Action ID: 1
Operable Unit: 01

Action Name:

Action Name:

Action Taken Date:

Event Code:

Contact Name:

Contact Telephone:

Event:

Action Taken Date:

O6/20/1996

Not reported

Not reported

Not reported

Not reported

Not reported

Federal Facility: Y
Fiscal Year: 1996

NPL Status: Currently on the Final NPL

Superfund Alternative Agreement: N

Latitude: 33.906389 Longitude: -117.255700

EPA ID: CA4570024527

Contaminated Media: Soil Action ID: 1
Operable Unit: 01

Action Name:

Action Taken Date:

Contact Name:

Contact Telephone:

Event:

Contact Telephone:

Record of Decision

06/20/1996

Not reported

Not reported

Not reported

Not reported

Verent:

Not reported

Y

Fiscal Year: 1996

NPL Status: Currently on the Final NPL

Superfund Alternative Agreement: N

Latitude: 33.906389 Longitude: -117.255700

EPA ID: CA4570024527

Contaminated Media: Soil Action ID: 1

MAP FINDINGS Map ID

Direction Distance

**EDR ID Number** Elevation Site Database(s) **EPA ID Number** 

## MARCH AIR FORCE BASE (Continued)

1000169261

Operable Unit: 01

Record of Decision Action Name: Action Taken Date: 06/20/1996 **Event Code:** Not reported Contact Name: Not reported Not reported Contact Telephone: Not reported Event:

Federal Facility: Fiscal Year: 1996

NPL Status: Currently on the Final NPL

Superfund Alternative Agreement:

33.906389 Latitude: -117.255700 Longitude:

US INST CONTROLS:

MARCH AIR FORCE BASE Name: Address: 22 CSG/CC Address 2: Not reported

RIVERSIDE, CA 92518 City,State,Zip: EPA ID: CA4570024527 Action Name: **ROD Amendment** 

Action ID: Operable Unit: 01 08/01/2017 Actual Date: Contaminated Media: Soil Gas Not reported **Event Code:** Contact Name: Not reported Contact Telephone: Not reported Not reported Event: Federal Facility:

Fiscal Year: 2017

NPL Status: Currently on the Final NPL

Superfund Alternative Agreement:

33.906389 Latitude: Longitude: -117.255700

Name: MARCH AIR FORCE BASE Address: 22 CSG/CC

Address 2: Not reported

City,State,Zip: RIVERSIDE, CA 92518 EPA ID: CA4570024527 Action Name: Record of Decision

Action ID: Operable Unit: 04 09/29/2005 Actual Date: Contaminated Media: Soil Not reported **Event Code:** Not reported Contact Name: Contact Telephone: Not reported Not reported

Federal Facility: Fiscal Year: 2005

NPL Status: Currently on the Final NPL

Superfund Alternative Agreement:

Event:

Latitude: 33.906389 Longitude: -117.255700

Direction Distance

**EDR ID Number** Elevation Site Database(s) **EPA ID Number** 

# MARCH AIR FORCE BASE (Continued)

1000169261

Name: MARCH AIR FORCE BASE Address: 22 CSG/CC Address 2: Not reported

City,State,Zip: RIVERSIDE, CA 92518 EPA ID: CA4570024527 Action Name: Record of Decision

Action ID: Operable Unit: 02 Actual Date: 05/11/2004 Contaminated Media: Groundwater Not reported Event Code: Not reported Contact Name: Contact Telephone: Not reported Event: Not reported

Federal Facility: Fiscal Year: 2004

NPL Status: Currently on the Final NPL

Superfund Alternative Agreement:

Latitude: 33.906389 -117.255700 Longitude:

MARCH AIR FORCE BASE Name: Address: 22 CSG/CC Address 2: Not reported

RIVERSIDE, CA 92518 City,State,Zip: EPA ID: CA4570024527 Action Name: Record of Decision

Action ID: Operable Unit: 02 Actual Date: 05/11/2004 Contaminated Media: Soil

**Event Code:** Not reported Contact Name: Not reported Contact Telephone: Not reported Not reported Event:

Federal Facility: Fiscal Year: 2004

NPL Status: Currently on the Final NPL

Superfund Alternative Agreement:

Latitude: 33.906389 Longitude: -117.255700

Name: MARCH AIR FORCE BASE

Address: 22 CSG/CC Address 2: Not reported

City,State,Zip: RIVERSIDE, CA 92518 EPA ID: CA4570024527 Action Name: Record of Decision

Action ID: 5 Operable Unit: 02 09/30/2005 Actual Date:

Contaminated Media: Event Code: Not reported Contact Name: Not reported Contact Telephone: Not reported Not reported Event:

Federal Facility:

Direction Distance

**EDR ID Number** Elevation Site Database(s) **EPA ID Number** 

# MARCH AIR FORCE BASE (Continued)

1000169261

Fiscal Year: 2005

Currently on the Final NPL NPL Status:

Superfund Alternative Agreement: Ν

33.906389 Latitude: Longitude: -117.255700

ROD:

Name: MARCH AIR FORCE BASE

Address: 22 CSG/CC

City,State,Zip: RIVERSIDE, CA 92518 EPA ID: CA4570024527

RG:

Site ID: 902761 Action: FF ESD

Operable Unit Number: EAST MARCH - SOILS/GW

SEQ ID:

Action Completion: 2000-08-24 00:00:00

NPL Status: Final Non NPL Status: Not reported

MARCH AIR FORCE BASE Name:

Address: 22 CSG/CC

City,State,Zip: RIVERSIDE, CA 92518 EPA ID: CA4570024527

RG: Site ID: 902761

FF ROD (RCRA Statement of Basis/RTC) Action:

Operable Unit Number: EAST MARCH - SOILS/GW

SEQ ID:

Action Completion: 1996-06-20 00:00:00

NPL Status: Final Non NPL Status: Not reported

MARCH AIR FORCE BASE Name:

22 CSG/CC Address:

City,State,Zip: RIVERSIDE, CA 92518

EPA ID: CA4570024527

RG: Site ID: 902761

FF ROD (RCRA Statement of Basis/RTC) Action:

Operable Unit Number: **BASEWIDE** 

SEQ ID:

Action Completion: 2005-09-29 00:00:00

NPL Status: Final Non NPL Status: Not reported

MARCH AIR FORCE BASE Name:

22 CSG/CC Address:

City,State,Zip: RIVERSIDE, CA 92518 EPA ID: CA4570024527

RG: Site ID:

FF ROD (RCRA Statement of Basis/RTC) Action:

Operable Unit Number: WEST MARCH - SOILS/GW

SEQ ID:

Action Completion: 2004-05-11 00:00:00

NPL Status: Final

Direction Distance

Elevation Site Database(s) EPA ID Number

# MARCH AIR FORCE BASE (Continued)

1000169261

**EDR ID Number** 

Non NPL Status: Not reported

Name: MARCH AIR FORCE BASE

Address: 22 CSG/CC

City,State,Zip: RIVERSIDE, CA 92518

EPA ID: CA4570024527

RG: 9 Site ID: 902761

Action: FF ROD (RCRA Statement of Basis/RTC)

Operable Unit Number: WEST MARCH - SOILS/GW

SEQ ID: 5

Action Completion: 2005-09-30 00:00:00

NPL Status: Final
Non NPL Status: Not reported

Name: MARCH AIR FORCE BASE

Address: 22 CSG/CC

City,State,Zip: RIVERSIDE, CA 92518 EPA ID: CA4570024527

RG: 9

Site ID: 902761

Action: FF ROD (RCRA Statement of Basis/RTC)

Operable Unit Number: SITEWIDE GW

SEQ ID:

Action Completion: 2019-04-22 00:00:00

NPL Status: Final
Non NPL Status: Not reported

Name: MARCH AIR FORCE BASE

Address: 22 CSG/CC

City, State, Zip: RIVERSIDE, CA 92518

EPA ID: CA4570024527

RG: 9 Site ID: 902761

Action: FF ROD (RCRA Statement of Basis/RTC)

Operable Unit Number: WEST MARCH - SOILS/GW

SEQ ID: 7

Action Completion: 2004-04-01 00:00:00

NPL Status: Final
Non NPL Status: Not reported

Name: MARCH AIR FORCE BASE

Address: 22 CSG/CC

 City,State,Zip:
 RIVERSIDE, CA 92518

 EPA ID:
 CA4570024527

 RG:
 9

Site ID: 902761

Action: FF ROD Amendment

Operable Unit Number: EAST MARCH - SOILS/GW

SEQ ID:

Action Completion: 2017-08-01 00:00:00

NPL Status: Final
Non NPL Status: Not reported

Name: MARCH AIR FORCE BASE

Address: 22 CSG/CC

City,State,Zip: RIVERSIDE, CA 92518

Direction Distance

**EDR ID Number** Elevation Site Database(s) **EPA ID Number** 

MARCH AIR FORCE BASE (Continued)

1000169261

EPA ID: CA4570024527

RG: Site ID: 902761

FF ROD Amendment Action: Operable Unit Number: EAST MARCH - SOILS/GW

SEQ ID:

Action Completion: 2019-02-25 00:00:00

NPL Status: Final Non NPL Status: Not reported

MARCH AIR FORCE BASE Name:

Address: 22 CSG/CC

City,State,Zip: RIVERSIDE, CA 92518 EPA ID: CA4570024527

RG: Site ID: 902761

FF ROD Amendment Action: Operable Unit Number: WEST MARCH - SOILS/GW

SEQ ID:

Action Completion: 2016-12-12 00:00:00

NPL Status: Final

Non NPL Status: Not reported

PRP:

STATE OF CALIFORNIA/DEPT. OF HEALTH SERVICES PRP Name:

STATE OF CALIFORNIA/DEPT. OF WATER QUALITY

U.S. AIR FORCE U.S. AIR FORCE

Α1 **MOJICA SMOG & TIRES RCRA NonGen / NLR** 1026043809 CAC003050054

SSW 21866 ALESANDRO BLVD STE.B **MORENO VALLEY, CA 92553** < 1/8

0.112 mi.

1547 ft.

590 ft. Site 1 of 7 in cluster A

Relative: RCRA NonGen / NLR:

Lower Date Form Received by Agency: 2020-01-08 00:00:00.0

Handler Name: **MOJICA SMOG & TIRES** Actual:

Handler Address: 21866 ALESANDRO BLVD STE.B Handler City, State, Zip: MORENO VALLEY, CA 92553

EPA ID: CAC003050054 Contact Name: **IVAN MOJICA** 

21866 ALESANDRO BLVD STE.B Contact Address: Contact City, State, Zip: MORENO VALLEY, CA 92553

Contact Telephone: 951-379-0006 Contact Fax: Not reported

Contact Email: IVANAIRCO2323@GMAIL.COM

Contact Title: Not reported

EPA Region: 09 Land Type: Not reported

Federal Waste Generator Description: Not a generator, verified

Non-Notifier: Not reported Biennial Report Cycle: Not reported Accessibility: Not reported Active Site Indicator: Not reported State District Owner: Not reported State District: Not reported

Map ID MAP FINDINGS
Direction

Distance EDR ID Number Elevation Site EDR ID Number Database(s) EPA ID Number

MOJICA SMOG & TIRES (Continued)

1026043809

Mailing Address:21866 ALESANDRO BLVD STE.BMailing City, State, Zip:MORENO VALLEY, CA 92553

Owner Name: VIRGINIA MOJICA

Owner Type: Other
Operator Name: IVAN MOJICA

Operator Type: Other Short-Term Generator Activity: No Importer Activity: No Mixed Waste Generator: No Transporter Activity: No Transfer Facility Activity: No Recycler Activity with Storage: No Small Quantity On-Site Burner Exemption: No Smelting Melting and Refining Furnace Exemption: No **Underground Injection Control:** No Off-Site Waste Receipt: No Universal Waste Indicator: Nο Universal Waste Destination Facility: No Federal Universal Waste: No

Active Site Fed-Reg Treatment Storage and Disposal Facility:
Active Site Converter Treatment storage and Disposal Facility:
Active Site State-Reg Treatment Storage and Disposal Facility:
Not reported
Not reported

Active Site State-Reg Handler:

Federal Facility Indicator: Not reported

Hazardous Secondary Material Indicator: N

Sub-Part K Indicator: Not reported

Commercial TSD Indicator: No

Treatment Storage and Disposal Type: Not reported 2018 GPRA Permit Baseline: Not on the Baseline 2018 GPRA Renewals Baseline: Not on the Baseline Permit Renewals Workload Universe: Not reported Permit Workload Universe: Not reported Permit Progress Universe: Not reported Post-Closure Workload Universe: Not reported Closure Workload Universe: Not reported

202 GPRA Corrective Action Baseline:

No Corrective Action Workload Universe:

No Subject to Corrective Action Universe:

No Non-TSDFs Where RCRA CA has Been Imposed Universe:

No TSDFs Potentially Subject to CA Under 3004 (u)/(v) Universe:

No TSDFs Only Subject to CA under Discretionary Auth Universe:

No

TSDFs Only Subject to CA under Discretionary Auth Universe:

No
No NCAPS ranking:

Environmental Control Indicator:

Institutional Control Indicator:

Human Exposure Controls Indicator:

No
Groundwater Controls Indicator:

N/A

Operating TSDF Universe:

Full Enforcement Universe:

Not reported
Not reported

Significant Non-Complier Universe: No
Unaddressed Significant Non-Complier Universe: No
Addressed Significant Non-Complier Universe: No
Significant Non-Complier With a Compliance Schedule Universe: No

Financial Assurance Required: Not reported

Handler Date of Last Change: 2020-02-10 17:52:17.0

Recognized Trader-Importer:

Recognized Trader-Exporter:

No
Importer of Spent Lead Acid Batteries:

No

Distance Elevation Site EDR ID Number

Database(s) EPA ID Number

MOJICA SMOG & TIRES (Continued) 1026043809

Exporter of Spent Lead Acid Batteries: No Recycler Activity Without Storage: No Manifest Broker: No Sub-Part P Indicator: No

Handler - Owner Operator:

Owner/Operator Indicator: Owner

Owner/Operator Name: VIRGINIA MOJICA

Legal Status: Other

Date Became Current:

Date Ended Current:

Not reported

Not reported

Owner/Operator Address: 21866 ALESANDRO BLVD STE.B Owner/Operator City, State, Zip: MORENO VALLEY, CA 92553

Owner/Operator Telephone: 951-436-8789
Owner/Operator Telephone Ext: Not reported
Owner/Operator Fax: Not reported
Owner/Operator Email: Not reported

Owner/Operator Indicator:
Owner/Operator Name:
Legal Status:
Date Became Current:
Date Ended Current:
Operator
IVAN MOJICA
Other
Not reported
Not reported

Owner/Operator Address: 21866 ALESANDRO BLVD STE.B Owner/Operator City, State, Zip: MORENO VALLEY, CA 92553

Owner/Operator Telephone: 951-379-0006
Owner/Operator Telephone Ext: Not reported
Owner/Operator Fax: Not reported
Owner/Operator Email: Not reported

Historic Generators:

Receive Date: 2020-01-08 00:00:00.0

Handler Name: MOJICA SMOG & TIRES

Federal Waste Generator Description: Not a generator, verified

State District Owner: Not reported

Large Quantity Handler of Universal Waste:

Recognized Trader Importer:

No
Recognized Trader Exporter:

No
Spent Lead Acid Battery Importer:

No
Spent Lead Acid Battery Exporter:

No
Current Record:

No
Storage Recycler Activity:

Not re

Non Storage Recycler Activity: Not reported Electronic Manifest Broker: Not reported

List of NAICS Codes and Descriptions:

NAICS Code: 811111

NAICS Description: GENERAL AUTOMOTIVE REPAIR

Facility Has Received Notices of Violations:

Violations: No Violations Found

Evaluation Action Summary:

Evaluations: No Evaluations Found

Direction Distance

Distance Elevation Site EDR ID Number Database(s) EPA ID Number

A2 BARONS AUTO SERVICE CERS HAZ WASTE \$118936935

 SSW
 21866 ALESSANDRO BLVD STE C
 HAZNET
 N/A

 < 1/8</td>
 MORENO VALLEY, CA 92553
 CERS

 0.112 mi.
 HWTS

590 ft. Site 2 of 7 in cluster A

Relative: CERS HAZ WASTE:

LowerName:BARONS AUTO SERVICEActual:Address:21866 ALESSANDRO BLVD1547 ft.City,State,Zip:MORENO VALLEY, CA 92553

 Site ID:
 97392

 CERS ID:
 10316095

CERS Description: Hazardous Waste Generator

HAZNET:

Name: BARONS AUTO SERVICE
Address: 21866 ALESSANDRO BLVD STE C

Address 2: Not reported

City, State, Zip: MORENO VALLEY, CA 925538204

Contact: VICTOR BARON
Telephone: 9516533832
Mailing Name: Not reported

Mailing Address: 21866 ALESSANDRO BLVD # STE/C

Year: 2015

 Gepaid:
 CAL000322916

 TSD EPA ID:
 INR000110197

CA Waste Code:

Disposal Method: H141 - Storage, Bulking, And/Or Transfer Off Site--No

Treatment/Reovery (H010-H129) Or (H131-H135)

Tons: 0.001

Additional Info:

Year: 2015

Gen EPA ID: CAL000322916

 Shipment Date:
 20150203

 Creation Date:
 8/31/2015 22:15:49

 Receipt Date:
 20150223

 Manifest ID:
 006361940FLE

 Trans EPA ID:
 MNS000110924

Trans Name: STERICYCLE SPECIALTY WASTE SOLUTIONS INC

Trans 2 EPA ID: NED986382133

Trans 2 Name: SMITH SYSTEMS TRANSPORTATION INC

TSDF EPA ID: INR000110197
Trans Name: STERICYCLE INC
TSDF Alt EPA ID: Not reported
TSDF Alt Name: Not reported
Waste Code Description: - Not reported
RCRA Code: Not reported

Meth Code: H141 - Storage, Bulking, And/Or Transfer Off Site--No

Treatment/Reovery (H010-H129) Or (H131-H135)

Quantity Tons: 0.001
Waste Quantity: 2
Quantity Unit: P

Additional Code 1: Not reported Additional Code 2: Not reported

Direction Distance

**EDR ID Number** Elevation Site Database(s) **EPA ID Number** 

# **BARONS AUTO SERVICE (Continued)**

S118936935

Additional Code 3: Not reported Additional Code 4: Not reported Additional Code 5: Not reported

CERS:

BARONS AUTO SERVICE Name: 21866 ALESSANDRO BLVD Address: MORENO VALLEY, CA 92553 City,State,Zip:

Site ID: 97392 CERS ID: 10316095

**CERS** Description: Chemical Storage Facilities

Violations:

Violation Notes:

Site ID: 97392

Site Name: Barons Auto Service

Violation Date: 8/4/2015

22 CCR 12 66262.34(f) - California Code of Regulations, Title 22, Citation:

Chapter 12, Section(s) 66262.34(f)

Violation Description: Failure to properly label hazardous waste accumulation containers with

the following requirements: "Hazardous Waste", name and address of the

generator, physical and chemical characteristics of the Hazardous

Waste, and starting accumulation date. Returned to compliance on 08/04/2015.

Violation Division: Riverside County Department of Env Health Violation Program: HW Violation Source: **CERS** 

Site ID: 97392

Site Name: **Barons Auto Service** 

Violation Date: 8/4/2015

22 CCR 12 66262.12 - California Code of Regulations, Title 22, Chapter Citation:

12, Section(s) 66262.12

Violation Description: Failure to obtain and/or maintain an Active EPA ID.

Violation Notes: Returned to compliance on 08/04/2015. Riverside County Department of Env Health Violation Division:

HW Violation Program: Violation Source: **CERS** 

Evaluation:

Eval General Type: Compliance Evaluation Inspection

08-04-2015 Eval Date: Violations Found: Yes

Eval Type: Routine done by local agency

**Eval Notes:** Generator inspection and program status investigation

**Eval Division:** Riverside County Department of Env Health

Eval Program: HW Eval Source: **CERS** 

**Enforcement Action:** 

Site ID: 97392

Site Name: Barons Auto Service Site Address: 21866 ALESSANDRO BLVD

Site City: MORENO VALLEY

Site Zip: 92553 Enf Action Date: 08-04-2015

Enf Action Type: Notice of Violation (Unified Program)

Direction Distance

Elevation Site Database(s) EPA ID Number

# **BARONS AUTO SERVICE (Continued)**

S118936935

**EDR ID Number** 

Enf Action Description: Notice of Violation Issued by the Inspector at the Time of Inspection

Enf Action Notes: Not reported

Enf Action Division: Riverside County Department of Env Health

Enf Action Program: HW
Enf Action Source: CERS

Coordinates:

Site ID: 97392

Facility Name: Barons Auto Service

Env Int Type Code: HWG
Program ID: 10316095
Coord Name: Not reported

Ref Point Type Desc: Center of a facility or station.

Latitude: 33.917390 Longitude: -117.281080

Affiliation:

Affiliation Type Desc: Environmental Contact Entity Name: Yolanda Baron Entity Title: Not reported

Affiliation Address: 21866 Alessandro Blvd

Affiliation City: Moreno Valley

Affiliation State: CA

Affiliation Country: Not reported
Affiliation Zip: 92553
Affiliation Phone: Not reported

Affiliation Type Desc: Facility Mailing Address
Entity Name: Mailing Address
Entity Title: Not reported

Affiliation Address: 21866 Alessandro Blvd

Affiliation City: Moreno Valley

Affiliation State: CA

Affiliation Country: Not reported
Affiliation Zip: 92553
Affiliation Phone: Not reported

Affiliation Type Desc: Parent Corporation
Entity Name: Barons Auto Service

Entity Title: Not reported
Affiliation Address: Not reported
Affiliation City: Not reported
Affiliation State: Not reported
Affiliation Country: Not reported
Affiliation Zip: Not reported
Affiliation Phone: Not reported

Affiliation Type Desc: CUPA District

Entity Name: Riverside Cnty Env Health

Entity Title: Not reported

Affiliation Address: 4065 County Circle Drive, Room 104

Affiliation City: Riverside
Affiliation State: CA

Affiliation Country: Not reported Affiliation Zip: 92503

Affiliation Phone: (951) 358-5055

Direction Distance

**EDR ID Number** Elevation Site **EPA ID Number** Database(s)

## **BARONS AUTO SERVICE (Continued)**

S118936935

HWTS:

**BARONS AUTO SERVICE** Name:

Address: 21866 ALESSANDRO BLVD STE C

Address 2: Not reported

City, State, Zip: MORENO VALLEY, CA 925538204

EPA ID: CAL000322916 Inactive Date: 06/30/2016 Create Date: 07/31/2007 Last Act Date: 01/12/2017 Mailing Name: Not reported

Mailing Address: 21866 ALESSANDRO BLVD # STE/C

Mailing Address 2: Not reported

Mailing City, State, Zip: MORENO VALLEY, CA 925538204

Owner Name: RAMON BARON

Owner Address: 21866 ALESSANDRO BLVD # STE/C

Owner Address 2: Not reported

Owner City, State, Zip: MORENO VALLEY, CA 925538204

Contact Name: **VICTOR BARON** 

Contact Address: 21866 ALESSANDRO BLVD # STE/C

Contact Address 2: Not reported

MORENO VALLEY, CA 925538204 City, State, Zip:

NAICS:

EPA ID: CAL000322916

Create Date: 2007-07-31 15:22:48.730

NAICS Code: 811111

NAICS Description: General Automotive Repair Issued EPA ID Date: 2007-07-31 15:22:48.70000 Inactive Date: 2016-06-30 00:00:00 Facility Name: **BARONS AUTO SERVICE** 

21866 ALESSANDRO BLVD STE C Facility Address:

Facility Address 2: Not reported Facility City: MORENO VALLEY Facility County: Not reported

Facility State: CA

Facility Zip: 925538204

А3 **CHARLEBOIS LIQUORS** SSW 21840 ALESSANDRO BLVD < 1/8 **MORENO VALLEY, CA 92388** 

0.117 mi.

619 ft.

1546 ft.

Cortese **HIST CORTESE** Site 3 of 7 in cluster A **CERS** 

LUST REG 8: Relative: Lower Name: **CHARLEBOIS LIQUORS** 21840 ALESSANDRO BLVD Address: Actual: MORENO VALLEY

City: Region: 8

Riverside County: Regional Board: Santa Ana Region Facility Status: Pollution Characterization

Case Number: 083300088T Local Case Num: 89200 Case Type: Aquifer affected Substance: Unleaded Gasoline

Qty Leaked: Not reported

Abate Method: Excavate and Dispose - remove contaminated soil and dispose in

U001576559

N/A

LUST

**HIST UST** 

Direction Distance

Elevation Site Database(s) EPA ID Number

# **CHARLEBOIS LIQUORS (Continued)**

U001576559

**EDR ID Number** 

approved site
Cross Street: HWY 215
Enf Type: None Taken
Funding: State Funds
How Discovered: Nuisance Conditions

How Stopped: Not reported Leak Cause: UNK Leak Source: Piping Global ID: T0606500010 How Stopped Date: 9/26/1986 12/31/1986 Enter Date: Not reported Date Confirmation of Leak Began: Date Preliminary Assessment Began: Not reported Discover Date: 9/26/1986 **Enforcement Date:** 1/1/1965 Close Date: Not reported Date Prelim Assessment Workplan Submitted: 9/12/1989 Date Pollution Characterization Began: 8/12/1996 Date Remediation Plan Submitted: Not reported Date Remedial Action Underway: Not reported

Enter Date: 12/31/1986 GW Qualifies: =

Date Post Remedial Action Monitoring:

Soil Qualifies: Not reported Operator: Not reported Not reported Facility Contact: Interim: Yes Oversite Program: LUST 33.9168671 Latitude: Longitude: -117.2818281 MTBE Date: 12/17/1998

Max MTBE GW: 27
MTBE Concentration: 1

Max MTBE Soil: Not reported

MTBE Fuel:

MTBE Tested: MTBE Detected. Site tested for MTBE & MTBE detected

Not reported

MTBE Class: C
Staff: RS
Staff Initials: UNK

Lead Agency: Regional Board

Local Agency: 33000L

Hydr Basin #: SAN JACINTO (8-5)
Beneficial: Not reported
Priority: Not reported
Cleanup Fund Id: Not reported
Work Suspended: Not reported

Summary: OWNER DISCOVERED GASOLINE ON GROUND. IMMEDIATELY SHUT OFF EVERY-THING. DTW

70FT. MEETING WITH OWNERS ON 8/6/96 TO DISCUSS FURTHER INVESTIGATION.

RIVERSIDE CO. LUST:

Name: CHARLEBOIS LIQUORS
Address: 21840 ALESSANDRO BLVD
City,State,Zip: MORENO VALLEY, CA

Region: RIVERSIDE Facility ID: 89200 Employee: Bunchek

Site Closed: Referred to Water Board

Direction Distance

Elevation Site Database(s) EPA ID Number

## **CHARLEBOIS LIQUORS (Continued)**

U001576559

**EDR ID Number** 

Case Type: Ground water

Facility Status: 0

Casetype Decode: Groundwater is impacted

Fstatus Decode: Not reported

LUST:

Name: CHARLEBOIS LIQUORS
Address: 21840 ALESSANDRO BLVD
City,State,Zip: MORENO VALLEY, CA 92388
Lead Agency: SANTA ANA RWQCB (REGION 8)

Case Type: LUST Cleanup Site

Geo Track: http://geotracker.waterboards.ca.gov/profile\_report.asp?global\_id=T0606500010

Global Id: T0606500010
Latitude: 33.9168671
Longitude: -117.2818281

Status: Completed - Case Closed

Status Date: 02/28/2013 Case Worker: RS

RB Case Number: 083300088T Local Agency: Not reported File Location: Not reported Local Case Number: 89200

Potential Media Affect: Aquifer used for drinking water supply

Potential Contaminants of Concern: Gasoline

Site History:

The site is located on Alessandro Boulevard in Moreno Valley near Interstate 215. The water divide between the San Jacinto and Upper Santa Ana watersheds is located immediately to the southwest of the site. The nearest drinking water well is about 4500 feet to the north and upgradient of the site. On September 21, 1986, gasoline was observed seeping out of pavement cracks at the surface near the fuel dispensers. On October 1, 1986, an unauthorized release report was filed for a regular unleaded gasoline line leak and the system was shut down for repairs. A January 15, 1987 report prepared by Pioneer Consultants documented the drilling of one slant boring beneath the leaking dispenser. The soil sample at approximately 20 feet below ground surface had the highest concentration of total petroleum hydrocarbons as gasoline (6,600 milligrams per kilogram [mg/kg]) but it was not analyzed for aromatic hydrocarbons. The soil sample at approximately 40 feet contained 3.0 mg/kg of benzene, 24 mg/kg toluene, 11 mg/kg ethyl benzene and 72 mg/kg of xylenes. The boring was backfilled with soil cuttings. On March 21, 1990, Riverside County transferred the case to the Regional Board due to failure to submit reports. On March 30, 1990, ICG Hydrotech, Inc. submitted a report documenting a soil and groundwater contamination investigation that was completed in September 1989. The investigation consisted of drilling five borings (B1 through BS) and converting three of the borings into groundwater monitoring wells (MW1 through MW3). The report stated that water was first encountered at 70 feet and rose approximately 20 feet indicating confined or semi-confined conditions. Borings B2 and B3 were backfilled with bentonite. Depth to water measurements on October 23, 1989 ranged from 58.84 to 59.44 feet below the tops of the casings. According to the boring logs in the March 30, 1990 ICG report, for MW1 the well screen was placed from 69.5 to 99.5 feet below surface, and for MW2 and MW3, the well screens were set from 60 to 90 feet below surface. Therefore, static water levels have always been above the well screens at this site. On March 29, 1990, two 10,000-gallon tanks were removed and appeared in Map ID Direction Distance Elevation MAP FINDINGS

Site

Database(s)

EDR ID Number EPA ID Number

## **CHARLEBOIS LIQUORS (Continued)**

U001576559

good condition with no petroleum contaminants detected in soil samples from beneath tanks. On April 2, 1990 the fuel lines were removed and a 2 foot by 10 foot area of contaminated soil, based on elevated photo-ionization detector (PID) readings was observed. However, no samples were collected from the fuel line area and no soil was removed. The tank removal is documented in the ICG Hydrotech, Inc. report, Summary Report of Findings, Underground Fuel Tanks Removal Soils Observation and Analyses, dated April 20, 1990. A July 11, 1990 report documented the detection of low concentrations of petroleum hydrocarbons in two offsite wells located on a property downgradient and south of the site across Alessandro Boulevard during a third party investigation. The October 5, 1990 Revised Preliminary Draft RAP, prepared by ICG Hydrotech, referenced the installation of an additional well MW4 in September 1990, but did not provide a well log or well completion diagram. The report stated that the well was completed below the confining layer at 70 feet. The static water level in MW4 was measured to be 58 feet below ground surface. An aquifer test report and an informational review of surrounding properties were submitted on February 1, 1991. UV/Peroxide treatment of the 3,100 gallons of groundwater used in the aquifer tests were discharged to the gutter on Alessandro Boulevard. Five rounds of groundwater monitoring were conducted without presenting water level measurement data or maps. The wells were sampled April 5. June 20. and December 6 of 1991, and April 10 and August 18 of 1992. The initial groundwater sample results from October 1989, identified in the table in Section III above, remained the highest concentrations detected in samples from wells at the site. After 1992, the wells were not sampled again until December 17, 1998. The results from a groundwater sample collected from well MW2 in 1998 indicated that concentrations of petroleum hydrocarbons had decreased significantly at the site. Benzene had decreased from 7,200 micrograms per liter in October 1989 to 1.9 micrograms per liter in December 1998. However, the sample results were submitted without a professional report. In February 2011, the groundwater levels measured at the site ranged from 28.84 to 29.76 feet below casing reference points. The well screens for all four wells (70 to 100 feet for MW1 and MW4, and 60 to 90 feet for MW2 and MW3) are far below the current groundwater potentiometric surface. In February 2011, the highest concentrations were generally detected in well MW4, considered the most downgradient well. Due to the significant rise in groundwater elevations over time in this area, the concentrations identified on the table above may not be representative of the worst-case conditions at the site. Therefore, additional assessment was conducted on September 20, 2011, to obtain groundwater data representative of the worstcase conditions and to define the current limits of contamination. The water table was found at 35 to 40 feet below surface during the assessment and groundwater grab samples were collected from the water table using the hydropunch sampling method. The highest concentrations detected are shown on the table of Maximum Documented Concentrations in the After column of the table in Section II above. HP5 was drilled between wells MW1 and MW4 in the vicinity of the former pump island and excavation. Tertiary butyl alcohol (TBA) was detected at the highest concentration in boring HP2, approximately 40 feet west of the dispenser. MtBE was detected at a concentration of 75.2 IJg/1 in HP2. In the three borings 80 feet or more from the center of the plume, benzene did not exceed 15 IJg/1 and MtBE was not detected above laboratory reporting limits.

Direction Distance

Elevation Site Database(s) EPA ID Number

## **CHARLEBOIS LIQUORS (Continued)**

U001576559

**EDR ID Number** 

LUST:

Global Id: T0606500010

Contact Type: Regional Board Caseworker

Contact Name: ROSE SCOTT

Organization Name: SANTA ANA RWQCB (REGION 8)
Address: 3737 MAIN STREET, SUITE 500

City: RIVERSIDE

Email: rose.scott@waterboards.ca.gov

Phone Number: 9513206375

LUST:

 Global Id:
 T0606500010

 Action Type:
 ENFORCEMENT

 Date:
 11/10/2008

 Action:
 File review

 Global Id:
 T0606500010

 Action Type:
 ENFORCEMENT

 Date:
 12/17/2012

 Action:
 Staff Letter

 Global Id:
 T0606500010

 Action Type:
 ENFORCEMENT

 Date:
 11/14/2012

Action: Technical Correspondence / Assistance / Other

 Global Id:
 T0606500010

 Action Type:
 ENFORCEMENT

 Date:
 04/27/2012

Action: File Review - Closure

 Global Id:
 T0606500010

 Action Type:
 ENFORCEMENT

 Date:
 12/17/2012

Action: Notification - Preclosure

 Global Id:
 T0606500010

 Action Type:
 ENFORCEMENT

 Date:
 06/27/1996

 Action:
 File review

 Global Id:
 T0606500010

 Action Type:
 Other

 Date:
 10/01/1986

 Action:
 Leak Reported

 Global Id:
 T0606500010

 Action Type:
 ENFORCEMENT

 Date:
 05/19/2009

Action: Technical Correspondence / Assistance / Other

Global Id: T0606500010
Action Type: ENFORCEMENT
Date: 03/03/2010

Action: Technical Correspondence / Assistance / Other

Direction Distance

Elevation Site Database(s) EPA ID Number

# **CHARLEBOIS LIQUORS (Continued)**

U001576559

**EDR ID Number** 

 Global Id:
 T0606500010

 Action Type:
 ENFORCEMENT

 Date:
 09/09/2010

Action: Technical Correspondence / Assistance / Other

 Global Id:
 T0606500010

 Action Type:
 ENFORCEMENT

 Date:
 01/13/2011

Action: Technical Correspondence / Assistance / Other

 Global Id:
 T0606500010

 Action Type:
 ENFORCEMENT

 Date:
 07/12/2011

Action: Technical Correspondence / Assistance / Other

Global Id: T0606500010
Action Type: ENFORCEMENT
Date: 03/29/2011

Action: Technical Correspondence / Assistance / Other

 Global Id:
 T0606500010

 Action Type:
 ENFORCEMENT

 Date:
 01/04/2011

 Action:
 Staff Letter

 Global Id:
 T0606500010

 Action Type:
 ENFORCEMENT

 Date:
 05/11/2011

 Action:
 Staff Letter

 Global Id:
 T0606500010

 Action Type:
 ENFORCEMENT

 Date:
 09/13/2011

 Action:
 Staff Letter

 Global Id:
 T0606500010

 Action Type:
 Other

 Date:
 09/26/1986

 Action:
 Leak Discovery

 Global Id:
 T0606500010

 Action Type:
 RESPONSE

 Date:
 12/31/1998

 Action:
 Correspondence

 Global Id:
 T0606500010

 Action Type:
 ENFORCEMENT

 Date:
 02/28/2013

Action: Closure/No Further Action Letter

 Global Id:
 T0606500010

 Action Type:
 ENFORCEMENT

 Date:
 02/28/2013

 Action:
 Staff Letter

Global Id: T0606500010
Action Type: Other

Direction Distance

Elevation Site Database(s) EPA ID Number

**CHARLEBOIS LIQUORS (Continued)** 

U001576559

**EDR ID Number** 

Date: 09/26/1986 Action: Leak Stopped

 Global Id:
 T0606500010

 Action Type:
 RESPONSE

 Date:
 10/30/2011

Action: Site Assessment Report

LUST:

Global Id: T0606500010

Status: Open - Case Begin Date

Status Date: 09/26/1986

Global Id: T0606500010

Status: Open - Site Assessment

Status Date: 09/12/1989

Global Id: T0606500010

Status: Open - Site Assessment

Status Date: 08/12/1996

Global Id: T0606500010

Status: Open - Eligible for Closure

Status Date: 09/25/2012

Global Id: T0606500010

Status: Completed - Case Closed

Status Date: 02/28/2013

HIST UST:

Name:CHARLEBOIS LIOUORSAddress:21840 ALESSANDRO BLVDCity,State,Zip:MORENO VALLEY, CA 92508

File Number: 0001F9DE

URL: http://geotracker.waterboards.ca.gov/ustpdfs/pdf/0001F9DE.pdf

Region: STATE
Facility ID: 00000064724
Facility Type: Gas Station
Other Type: Not reported

Contact Name: TAE HYUN & YOUNG SOOK LEE

Telephone: 7146536819

Owner Name: TAE HYUN & YOUNG SOOK LEE
Owner Address: 5030 PEAR BLOSSOM DR.
Owner City,St,Zip: RIVERSIDE, CA 92507

Total Tanks: 0002

Tank Num: 001
Container Num: 2
Year Installed: 1972
Tank Capacity: 00010000
Tank Used for: PRODUCT
Type of Fuel: REGULAR
Container Construction Thickness: 1/4

Leak Detection: Stock Inventor

Direction Distance

**EDR ID Number** Elevation Site Database(s) **EPA ID Number** 

# **CHARLEBOIS LIQUORS (Continued)**

U001576559

Tank Num: 002 Container Num: 1 Year Installed: 1972 Tank Capacity: 00010000 Tank Used for: **PRODUCT** Type of Fuel: **UNLEADED** Container Construction Thickness: Not reported Leak Detection: Stock Inventor

#### Click here for Geo Tracker PDF:

## CORTESE:

**CHARLEBOIS LIQUORS** Name: Address: 21840 ALESSANDRO BLVD MORENO VALLEY, CA 92388 City,State,Zip:

Region: **CORTESE** Envirostor Id: Not reported Global ID: T0606500010

Site/Facility Type: LUST CLEANUP SITE

**COMPLETED - CASE CLOSED** Cleanup Status:

Status Date: Not reported Not reported Site Code: Latitude: Not reported Not reported Longitude: Not reported Owner: Enf Type: Not reported Swat R: Not reported Flag: active Order No: Not reported Waste Discharge System No: Not reported Effective Date: Not reported Not reported Region 2: WID Id: Not reported Not reported Solid Waste Id No: Waste Management Uit Name: Not reported Active Open File Name:

#### HIST CORTESE:

CHARLEBOIS LIQUORS edr\_fname:

edr\_fadd1: 21840

City,State,Zip: MORENO VALLEY, CA 92388

Region: CORTESE Facility County Code: 33 Reg By: **LTNKA** 083300088T Reg Id:

## CERS:

**CHARLEBOIS LIQUORS** Name: 21840 ALESSANDRO BLVD Address: City,State,Zip: MORENO VALLEY, CA 92388

Site ID: 193929 CERS ID: T0606500010

CERS Description: Leaking Underground Storage Tank Cleanup Site

Affiliation:

Affiliation Type Desc: Regional Board Caseworker

Direction Distance

**EDR ID Number** Elevation Site Database(s) **EPA ID Number** 

**CHARLEBOIS LIQUORS (Continued)** 

U001576559

N/A

CAL000412568

**Entity Name:** ROSE SCOTT - SANTA ANA RWQCB (REGION 8)

Entity Title: Not reported

Affiliation Address: 3737 MAIN STREET, SUITE 500

Affiliation City: **RIVERSIDE** 

Affiliation State: CA

Affiliation Country: Not reported Not reported Affiliation Zip: Affiliation Phone: 9513206375

**LESSAS AUTO PARTS** 1021183737 Α4 **EDR Hist Auto** 

SSW 21820 ALESSANDRO BLVD < 1/8 **MORENO VALLEY, CA 92553** 

0.118 mi.

621 ft. Site 4 of 7 in cluster A

Lower

Relative: **EDR Hist Auto** 

Year: Name: Type: Actual:

LESSAS AUTO PARTS INC 1991 Automotive Supplies And Parts 1545 ft.

> 1991 LESSAS AUTO PARTS Auto And Truck Equipment And Parts

Α5 MY TRAN E SHOP LLC **RCRA NonGen / NLR** 1025869573

SSW 21891 ALESSANDRO BLVD

1/8-1/4 **MORENO VALLEY, CA 92553** 

0.147 mi.

775 ft. Site 5 of 7 in cluster A

Relative: RCRA NonGen / NLR:

Lower Date Form Received by Agency: 2015-11-20 00:00:00.0

Handler Name: MY TRAN E SHOP LLC Actual:

21891 ALESSANDRO BLVD Handler Address: 1546 ft. Handler City, State, Zip: MORENO VALLEY, CA 92553

CAL000412568 EPA ID: Contact Name: MICHELLE REY

21891 ALESSANDRO BLVD Contact Address: Contact City, State, Zip: MORENO VALLEY, CA 92553

Contact Telephone: 951-243-7675 Contact Fax: 951-653-0689

Contact Email: MYTRANESHOP@YAHOO.COM

Contact Title: Not reported EPA Region: 09

Land Type: Not reported

Not a generator, verified Federal Waste Generator Description:

Non-Notifier: Not reported Biennial Report Cycle: Not reported Accessibility: Not reported Active Site Indicator: Not reported State District Owner: Not reported State District: Not reported

Mailing Address: 21891 ALESSANDRO BLVD Mailing City, State, Zip: MORENO VALLEY, CA 92553

Owner Name: MICHELLE REY

Owner Type: Other

Operator Name: MICHELLE REY

Operator Type: Other Map ID MAP FINDINGS
Direction

Distance Elevation Site EDR ID Number

Database(s) EPA ID Number

MY TRAN E SHOP LLC (Continued)

1025869573

Short-Term Generator Activity: No Importer Activity: No Mixed Waste Generator: Nο Transporter Activity: No Transfer Facility Activity: Nο Recycler Activity with Storage: No Small Quantity On-Site Burner Exemption: No Smelting Melting and Refining Furnace Exemption: Nο **Underground Injection Control:** No Off-Site Waste Receipt: No Universal Waste Indicator: No Universal Waste Destination Facility: No Federal Universal Waste: No

Active Site Fed-Reg Treatment Storage and Disposal Facility:
Active Site Converter Treatment storage and Disposal Facility:
Active Site State-Reg Treatment Storage and Disposal Facility:
Not reported
Not reported

Active Site State-Reg Handler:

Federal Facility Indicator: Not reported

Hazardous Secondary Material Indicator: N

Sub-Part K Indicator: Not reported

Commercial TSD Indicator: No
Treatment Storage and Disposal Type: Not reported

2018 GPRA Permit Baseline:

2018 GPRA Renewals Baseline:

Permit Renewals Workload Universe:

Permit Workload Universe:

Permit Progress Universe:

Post-Closure Workload Universe:

Closure Workload Universe:

Not reported

Not reported

Not reported

Not reported

Not reported

202 GPRA Corrective Action Baseline:

Corrective Action Workload Universe:

No Subject to Corrective Action Universe:

No Non-TSDFs Where RCRA CA has Been Imposed Universe:

No TSDFs Potentially Subject to CA Under 3004 (u)/(v) Universe:

TSDFs Only Subject to CA under Discretionary Auth Universe:

No

Corrective Action Priority Ranking: No NCAPS ranking

Environmental Control Indicator:

Institutional Control Indicator:

Human Exposure Controls Indicator:

N/A

Groundwater Controls Indicator:

N/A

Operating TSDF Universe:

Full Enforcement Universe:

Not reported
Not reported

Significant Non-Complier Universe:

Unaddressed Significant Non-Complier Universe:

No Addressed Significant Non-Complier Universe:

No Significant Non-Complier With a Compliance Schedule Universe:

No

Financial Assurance Required: Not reported

Handler Date of Last Change: 2019-09-13 17:13:53.0

Recognized Trader-Importer:

Recognized Trader-Exporter:

No
Importer of Spent Lead Acid Batteries:

No
Exporter of Spent Lead Acid Batteries:

No
Recycler Activity Without Storage:

No
Manifest Broker:

No
Sub-Part P Indicator:

No

Distance Elevation

n Site Database(s) EPA ID Number

# MY TRAN E SHOP LLC (Continued)

1025869573

**EDR ID Number** 

Handler - Owner Operator:

Owner/Operator Indicator: Owner

Owner/Operator Name: MICHELLE REY

Legal Status: Other
Date Became Current: Not reported
Date Ended Current: Not reported

Owner/Operator Address: 14205 CRYSTAL VIEW TERR Owner/Operator City, State, Zip: RIVERSIDE, CA 92508

Owner/Operator Telephone: 951-243-7675
Owner/Operator Telephone Ext: Not reported
Owner/Operator Fax: Not reported
Owner/Operator Email: Not reported

Owner/Operator Indicator: Operator
Owner/Operator Name: MICHELLE REY

Legal Status:OtherDate Became Current:Not reportedDate Ended Current:Not reported

Owner/Operator Address: 21891 ALESSANDRO BLVD
Owner/Operator City, State, Zip: MORENO VALLEY, CA 92553

Owner/Operator Telephone: 951-243-7675
Owner/Operator Telephone Ext: Not reported
Owner/Operator Fax: Not reported
Owner/Operator Email: Not reported

Historic Generators:

Receive Date: 2015-11-20 00:00:00.0

Handler Name: MY TRAN E SHOP LLC

Federal Waste Generator Description: Not a generator, verified

State District Owner: Not reported

Large Quantity Handler of Universal Waste: No

Recognized Trader Importer:

Recognized Trader Exporter:

Spent Lead Acid Battery Importer:

Not reported

Not reported

Not reported

Not reported

Not reported

Very Exporter:

Not reported

Non Storage Recycler Activity: Not reported Electronic Manifest Broker: Not reported

List of NAICS Codes and Descriptions:

NAICS Code: 811113

NAICS Description: AUTOMOTIVE TRANSMISSION REPAIR

Facility Has Received Notices of Violations:

Violations: No Violations Found

**Evaluation Action Summary:** 

Evaluations: No Evaluations Found

Direction Distance

**EDR ID Number** Elevation Site Database(s) **EPA ID Number** 

**CA FID UST** 

**HAZNET** 

**CERS** 

**HWTS** 

Α6 MY TRAN E SHOP LLC **CERS HAZ WASTE** S101590228 **SWEEPS UST** N/A

SSW 21891 ALESSANDRO BLVD 1/8-1/4 **MORENO VALLEY, CA 92553** 

0.147 mi.

775 ft. Site 6 of 7 in cluster A

Relative:

Lower **CERS HAZ WASTE:** 

MY TRAN-E SHOP LLC Name: Actual: 21891 ALESSANDRO BLVD Address: 1546 ft. City,State,Zip: MORENO VALLEY, CA 92553

> Site ID: 10805 CERS ID: 10315966

Hazardous Waste Generator **CERS** Description:

SWEEPS UST:

**BALDWIN AUTO INC** Name: Address: 21891 ALESSANDRO BLVD

MORENO VALLEY City:

Status: Active Comp Number: 1837 Number:

Board Of Equalization: Not reported 10-21-92 Referral Date: Action Date: 10-21-92 08-26-91 Created Date: Owner Tank Id: Not reported

SWRCB Tank Id: 33-000-001837-000001

Tank Status: Α Capacity: 10 10-21-92 Active Date: UNKNOWN Tank Use:

STG:

Content: **UNKNOWN CONT** 

Number Of Tanks:

CA FID UST:

Facility ID: 33006829 Regulated By: **UTNKA** Regulated ID: Not reported Cortese Code: Not reported Not reported SIC Code: Facility Phone: Not reported Mail To: Not reported

21891 ALESSANDRO BLVD Mailing Address:

Mailing Address 2: Not reported

Mailing City, St, Zip: **MORENO VALLEY 92388** 

Contact: Not reported Contact Phone: Not reported DUNs Number: Not reported Not reported NPDES Number: Not reported EPA ID: Comments: Not reported Status: Active

HAZNET:

Name: MY TRAN E SHOP LLC 21891 ALESSANDRO BLVD Address:

Map ID MAP FINDINGS
Direction

Distance EDR ID Number
Elevation Site EPA ID Number

MY TRAN E SHOP LLC (Continued)

S101590228

Address 2: Not reported

City, State, Zip: MORENO VALLEY, CA 92553

Contact: MICHELLE REY
Telephone: 9512437675
Mailing Name: Not reported

Mailing Address: 21891 ALESSANDRO BLVD

Year: 2016

 Gepaid:
 CAL000412568

 TSD EPA ID:
 AZR000515924

CA Waste Code: 223 - Unspecified oil-containing waste

Disposal Method: H141 - Storage, Bulking, And/Or Transfer Off Site--No

Treatment/Reovery (H010-H129) Or (H131-H135)

Tons: 0.22935

CERS:

Name: MY TRAN-E SHOP LLC
Address: 21891 ALESSANDRO BLVD
City,State,Zip: MORENO VALLEY, CA 92553

Site ID: 10805 CERS ID: 10315966

CERS Description: Chemical Storage Facilities

Violations:

Site ID: 10805

Site Name: My Tran-E Shop LLC

Violation Date: 9/12/2019

Citation: HSC 6.95 25508(a)(1) - California Health and Safety Code, Chapter

6.95, Section(s) 25508(a)(1)

Violation Description: Failure to complete and electronically submit hazardous material

inventory information for all reportable hazardous materials on site

at or above reportable quantities.

Violation Notes: Returned to compliance on 09/20/2019. OBSERVATION: The most recent

business plan submission in the statewide information management system (CERS) failed to contain a chemical inventory description page for motor oil. Observed 5 containers containing an approximate total of 150 gallons of motor oil on site. CORRECTIVE ACTION: Owner/operator shall complete a chemical inventory page for all reportable hazardous materials on site and submit to the statewide information management system at http://cers.calepa.ca.gov. Add a chemical inventory page for

motor oil along with the total motor oil stored on site.

Violation Division: Riverside County Department of Env Health

Violation Program: HMRRP Violation Source: CERS

Site ID: 10805

Site Name: My Tran-E Shop LLC

Violation Date: 9/12/2019

Citation: 22 CCR 11 66261.7 - California Code of Regulations, Title 22, Chapter

11, Section(s) 66261.7

Violation Description: Failure to manage empty containers greater than 5 gallons in capacity

that previously held a hazardous material/waste in accordance with 22 CCR 11 66261.7 including but not limited to the following: (e)(2)By reclaiming its scrap value onsite or shipping the container or inner

liner to a person who reclaims its scrap value; or (3) By

reconditioning or re manufacturing the container or inner liner onsite

Map ID MAP FINDINGS
Direction

Distance EDR ID Number Elevation Site EDR ID Number Database(s) EPA ID Number

## MY TRAN E SHOP LLC (Continued)

S101590228

for subsequent reuse, or shipping the container or inner liner to a person who reconditions or re-manufactures the container or inner liner; or (4) By shipping the container or inner liner to a supplier or to another intermediate collection location for accumulation prior to managing the container or inner liner pursuant to subsections (e)(2) or (e)(3) of 22 CCR 11 66261.7; or (i) By shipping the container or inner liner back to the supplier for the purpose of being refilled. (f) A container or an inner liner removed from a container larger than five gallons in capacity which is managed pursuant to subsection (e) of 22 CCR 11 66261.7 shall be marked with the date it has been emptied and shall be managed within one year of being

Violation Notes: Returned to compliance on 09/20/2019. OBSERVATION: Observed a total of

8 metal and plastic drums which were empty and not labeled properly. CORRECTIVE ACTION: Owner/operator shall properly label all empty containers larger than 5 gallons with the dates they were emptied.

Violation Division: Riverside County Department of Env Health

emptied.

Violation Program: HW
Violation Source: CERS

Site ID: 10805

Site Name: My Tran-E Shop LLC

Violation Date: 7/9/2015

Citation: 22 CCR 12 66262.34(f) - California Code of Regulations, Title 22,

Chapter 12, Section(s) 66262.34(f)

Violation Description: Failure to properly label hazardous waste accumulation containers with

the following requirements: "Hazardous Waste", name and address of the

generator, physical and chemical characteristics of the Hazardous

Waste, and starting accumulation date.
Returned to compliance on 07/09/2015.
Riverside County Department of Env Health

Violation Program: HW
Violation Source: CERS

Violation Notes:

Violation Division:

Site ID: 10805

Site Name: My Tran-E Shop LLC

Violation Date: 7/9/2015

Citation: HSC 6.95 Multiple - California Health and Safety Code, Chapter 6.95,

Section(s) Multiple

Violation Description: Business Plan Program - Administration/Documentation - General

Violation Notes: Returned to compliance on 07/09/2015. [LOCAL ORDINANCE VIOLATION 104A]

NFPA 704 sign(s) have been posted appropriately.

Violation Division: Riverside County Department of Env Health

Violation Program: HMRRP Violation Source: CERS

Site ID: 10805

Site Name: My Tran-E Shop LLC

Violation Date: 3/2/2016

Citation: HSC 6.95 25508(a)(1) - California Health and Safety Code, Chapter

6.95, Section(s) 25508(a)(1)

Violation Description: Failure to establish and electronically submit an adequate emergency

response plan and procedures for a release or threatened release of a

hazardous material.

Violation Notes: Returned to compliance on 03/02/2016.
Violation Division: Riverside County Department of Env Health

Violation Program: HMRRP

Map ID MAP FINDINGS Direction

Distance

**EDR ID Number** Elevation Site **EPA ID Number** Database(s)

# MY TRAN E SHOP LLC (Continued)

S101590228

Violation Source: **CERS** 

Site ID: 10805

My Tran-E Shop LLC Site Name:

Violation Date: 3/2/2016

HSC 6.95 25508.2 - California Health and Safety Code, Chapter 6.95, Citation:

Section(s) 25508.2

Violation Description: Failure to annually review and electronically certify that the

business plan is complete, accurate, and up-to-date.

Violation Notes: Returned to compliance on 03/02/2016. Violation Division: Riverside County Department of Env Health

**HMRRP** Violation Program: Violation Source: **CERS** 

Site ID: 10805

Site Name: My Tran-E Shop LLC

3/2/2016 Violation Date:

Citation: HSC 6.95 25508(a)(1) - California Health and Safety Code, Chapter

6.95, Section(s) 25508(a)(1)

Violation Description: Failure to complete and electronically submit hazardous material

inventory information for all reportable hazardous materials on site

at or above reportable quantities.

Returned to compliance on 03/02/2016. Violation Notes: Violation Division: Riverside County Department of Env Health

Violation Program: **HMRRP CERS** Violation Source:

Site ID: 10805

Site Name: My Tran-E Shop LLC

7/9/2015 Violation Date:

HSC 6.95 25508(a)(1) - California Health and Safety Code, Chapter Citation:

6.95. Section(s) 25508(a)(1)

Failure to complete and electronically submit hazardous material Violation Description:

inventory information for all reportable hazardous materials on site

at or above reportable quantities.

Returned to compliance on 07/09/2015. Violation Notes: Riverside County Department of Env Health Violation Division:

Violation Program: **HMRRP** Violation Source: **CERS** 

Site ID: 10805

Site Name: My Tran-E Shop LLC

Violation Date: 3/2/2016

HSC 6.95 25505(a)(4) - California Health and Safety Code, Chapter Citation:

6.95, Section(s) 25505(a)(4)

Violation Description: Failure to provide initial and annual training to all employees in

> safety procedures in the event of a release or threatened release of a hazardous material or failure to document and maintain training

records for a minimum of three years.

Violation Notes: Returned to compliance on 03/02/2016. Violation Division: Riverside County Department of Env Health

Violation Program: **HMRRP** Violation Source: **CERS** 

Site ID: 10805

My Tran-E Shop LLC Site Name:

Violation Date: 3/2/2016 Map ID MAP FINDINGS
Direction

Distance EDR ID Number
Elevation Site EPA ID Number

MY TRAN E SHOP LLC (Continued)

S101590228

Citation: HSC 6.95 25507 - California Health and Safety Code, Chapter 6.95,

Section(s) 25507

Violation Description: Failure to adequately establish and implement a business plan when

storing/handling a hazardous material at or above reportable

quantities.

Violation Notes: Returned to compliance on 03/02/2016.
Violation Division: Riverside County Department of Env Health

Violation Program: HMRRP
Violation Source: CERS

Site ID: 10805

Site Name: My Tran-E Shop LLC

Violation Date: 7/9/2015

Citation: HSC 6.95 Multiple - California Health and Safety Code, Chapter 6.95,

Section(s) Multiple

Violation Description: Business Plan Program - Operations/Maintenance - General

Violation Notes: Returned to compliance on 07/09/2015. [LOCAL ORDINANCE VIOLATION 105D]

Hazardous materials containers have been labeled properly.

Violation Division: Riverside County Department of Env Health

Violation Program: HMRRP Violation Source: CERS

Site ID: 10805

Site Name: My Tran-E Shop LLC

Violation Date: 3/2/2016

Citation: HSC 6.95 25508(a)(1) - California Health and Safety Code, Chapter

6.95, Section(s) 25508(a)(1)

Violation Description: Failure to complete and electronically submit a site map with all

required content.

Violation Notes: Returned to compliance on 03/02/2016.
Violation Division: Riverside County Department of Env Health

Violation Program: HMRRP
Violation Source: CERS

Site ID: 10805

Site Name: My Tran-E Shop LLC

Violation Date: 3/2/2016

Citation: HSC 6.95 Multiple - California Health and Safety Code, Chapter 6.95,

Section(s) Multiple

Violation Description: Business Plan Program - Administration/Documentation - General

Violation Notes: Returned to compliance on 03/02/2016. [LOCAL ORDINANCE VIOLATION 101C]

Approved HMBP accessible on site and available for review.

Violation Division: Riverside County Department of Env Health

Violation Program: HMRRP
Violation Source: CERS

Site ID: 10805

Site Name: My Tran-E Shop LLC

Violation Date: 3/2/2016

Citation: 19 CCR 6.95 25508(a)(1) - California Code of Regulations, Title 19,

Chapter 6.95, Section(s) 25508(a)(1)

Violation Description: Failure to complete and electronically submit the Business Activities

Page and/or Business Owner Operator Identification Page.

Violation Notes: Returned to compliance on 03/02/2016.
Violation Division: Riverside County Department of Env Health

Violation Program: HMRRP
Violation Source: CERS

Direction Distance

**EDR ID Number** Elevation Site Database(s) **EPA ID Number** 

## MY TRAN E SHOP LLC (Continued)

S101590228

Site ID: 10805

My Tran-E Shop LLC Site Name:

3/2/2016 Violation Date:

HSC 6.95 25508(d) - California Health and Safety Code, Chapter 6.95, Citation:

Section(s) 25508(d)

Violation Description: Failure to complete and/or electronically submit a business plan when

storing/handling a hazardous material at or above reportable

quantities.

Violation Notes: Returned to compliance on 03/02/2016. Violation Division: Riverside County Department of Env Health

Violation Program: **HMRRP** Violation Source: **CERS** 

Site ID: 10805

My Tran-E Shop LLC Site Name:

Violation Date: 3/2/2016

HSC 6.95 25508(a)(1) - California Health and Safety Code, Chapter Citation:

6.95, Section(s) 25508(a)(1)

Violation Description: Failure to establish and electronically submit an adequate training

program in safety procedures in the event of a release or threatened

release of a hazardous material.

Violation Notes: Returned to compliance on 03/02/2016. Violation Division: Riverside County Department of Env Health

Violation Program: **HMRRP** Violation Source: **CERS** 

Evaluation:

Eval General Type: Compliance Evaluation Inspection

Eval Date: 03-02-2016

Violations Found: No

Eval Type: Routine done by local agency

**Eval Notes:** Not reported

**Eval Division:** Riverside County Department of Env Health

Eval Program: HW Eval Source: **CERS** 

Eval General Type: Compliance Evaluation Inspection

**Eval Date:** 07-09-2015 Violations Found: Yes

Eval Type: Routine done by local agency

**Eval Notes:** Not reported

**Eval Division:** Riverside County Department of Env Health

Eval Program: HW Eval Source: **CERS** 

Eval General Type: Compliance Evaluation Inspection

Eval Date: 07-09-2015 Violations Found: Yes

Eval Type: Routine done by local agency

**Eval Notes:** Not reported

**Eval Division:** Riverside County Department of Env Health

Eval Program: **HMRRP** Eval Source: CERS

Eval General Type: Compliance Evaluation Inspection

Eval Date: 09-12-2019 Violations Found: Yes

Direction Distance

Elevation Site Database(s) EPA ID Number

# MY TRAN E SHOP LLC (Continued)

S101590228

**EDR ID Number** 

Eval Type: Routine done by local agency

Eval Notes: Facility is an automotive transmission shop that generates waste oils.

Eval Division: Riverside County Department of Env Health

Eval Program: HW
Eval Source: CERS

Eval General Type: Compliance Evaluation Inspection

Eval Date: 03-02-2016 Violations Found: Yes

Eval Type: Routine done by local agency

Eval Notes: Not reported

Eval Division: Riverside County Department of Env Health

Eval Program: HMRRP Eval Source: CERS

Eval General Type: Compliance Evaluation Inspection

Eval Date: 09-12-2019 Violations Found: Yes

Eval Type: Routine done by local agency

Eval Notes: Facility is an automotive transmission shop with automatic

transmission fluid and motor oil on site.

Eval Division: Riverside County Department of Env Health

Eval Program: HMRRP Eval Source: CERS

Enforcement Action:

Site ID: 10805

Site Name: My Tran-E Shop LLC
Site Address: 21891 ALESSANDRO BLVD

Site City: MORENO VALLEY

Site Zip: 92553 Enf Action Date: 03-02-2016

Enf Action Type: Notice of Violation (Unified Program)

Enf Action Description: Notice of Violation Issued by the Inspector at the Time of Inspection

Enf Action Notes: Not reported

Enf Action Division: Riverside County Department of Env Health

Enf Action Program: HMRRP
Enf Action Source: CERS

Site ID: 10805

Site Name: My Tran-E Shop LLC
Site Address: 21891 ALESSANDRO BLVD

Site City: MORENO VALLEY

 Site Zip:
 92553

 Enf Action Date:
 07-09-2015

Enf Action Type: Notice of Violation (Unified Program)

Enf Action Description: Notice of Violation Issued by the Inspector at the Time of Inspection

Enf Action Notes: Not reported

Enf Action Division: Riverside County Department of Env Health

Enf Action Program: HMRRP Enf Action Source: CERS

Site ID: 10805

Site Name: My Tran-E Shop LLC
Site Address: 21891 ALESSANDRO BLVD

Site City: MORENO VALLEY

Site Zip: 92553

Direction Distance

Elevation Site Database(s) EPA ID Number

# MY TRAN E SHOP LLC (Continued)

S101590228

**EDR ID Number** 

Enf Action Date: 07-09-2015

Enf Action Type: Notice of Violation (Unified Program)

Enf Action Description: Notice of Violation Issued by the Inspector at the Time of Inspection

Enf Action Notes: Not reported

Enf Action Division: Riverside County Department of Env Health

Enf Action Program: HW
Enf Action Source: CERS

Coordinates:

Site ID: 10805

Facility Name: My Tran-E Shop LLC

Env Int Type Code: HWG
Program ID: 10315966
Coord Name: Not reported
Ref Point Type Desc: Unknown
Latitude: 33.916500
Longitude: -117.281013

Affiliation:

Affiliation Type Desc: Identification Signer Entity Name: Michelle R Rey **Entity Title:** member Affiliation Address: Not reported Not reported Affiliation City: Affiliation State: Not reported Affiliation Country: Not reported Affiliation Zip: Not reported Affiliation Phone: Not reported

Affiliation Type Desc:

Entity Name:

Entity Title:

Legal Owner

Michelle R Rey

Not reported

Affiliation Address: 21891 Alessandro Blvd

Affiliation City: Moreno Valley

Affiliation State: CA

Affiliation Country: United States
Affiliation Zip: 92553

Affiliation Phone: (951) 243-7675

Affiliation Type Desc: Operator Entity Name: Michelle R Rey Entity Title: Not reported Affiliation Address: Not reported Affiliation City: Not reported Affiliation State: Not reported Affiliation Country: Not reported Affiliation Zip: Not reported Affiliation Phone: (951) 243-7675

Affiliation Type Desc:

Entity Name:

Entity Title:

Affiliation Address:

Affiliation City:

Affiliation State:

Affiliation Country:

Not reported

Not reported

Not reported

Not reported

Not reported

Direction Distance

Elevation Site Database(s) EPA ID Number

# MY TRAN E SHOP LLC (Continued)

S101590228

**EDR ID Number** 

Affiliation Zip: Not reported Affiliation Phone: Not reported

Affiliation Type Desc: Property Owner
Entity Name: Michelle R Rey
Entity Title: Not reported

Affiliation Address: 21891 Alessandro Blvd

Affiliation City: Moreno Valley

Affiliation State: CA

Affiliation Country: United States
Affiliation Zip: 92553

Affiliation Phone: (951) 243-7675

Affiliation Type Desc: **Document Preparer** Michelle R Rey Entity Name: Entity Title: Not reported Affiliation Address: Not reported Affiliation City: Not reported Affiliation State: Not reported Affiliation Country: Not reported Affiliation Zip: Not reported Affiliation Phone: Not reported

Affiliation Type Desc: CUPA District

Entity Name: Riverside Cnty Env Health

Entity Title: Not reported

Affiliation Address: 4065 County Circle Drive, Room 104

Affiliation City: Riverside
Affiliation State: CA

Affiliation Country: Not reported Affiliation Zip: 92503

Affiliation Phone: (951) 358-5055

Affiliation Type Desc: Environmental Contact
Entity Name: Michelle R Rey
Entity Title: Not reported

Affiliation Address: 21891 Alessandro Blvd

Affiliation City: Moreno Valley

Affiliation State: CA

Affiliation Country: Not reported
Affiliation Zip: 92553
Affiliation Phone: Not reported

Affiliation Type Desc: Facility Mailing Address
Entity Name: Mailing Address
Entity Title: Not reported

Affiliation Address: 21891 Alessandro Blvd

Affiliation City: Moreno Valley

Affiliation State: CA

Affiliation Country: Not reported
Affiliation Zip: 92553
Affiliation Phone: Not reported

HWTS:

Name: MY TRAN E SHOP LLC
Address: 21891 ALESSANDRO BLVD

Direction Distance

Elevation Site Database(s) EPA ID Number

MY TRAN E SHOP LLC (Continued)

S101590228

**EDR ID Number** 

Address 2: Not reported

City, State, Zip: MORENO VALLEY, CA 92553

EPA ID: CAL000412568
Inactive Date: Not reported
Create Date: 11/20/2015
Last Act Date: 08/10/2020
Mailing Name: Not reported

Mailing Address: 21891 ALESSANDRO BLVD

Mailing Address 2: Not reported

Mailing City, State, Zip: MORENO VALLEY, CA 92553

Owner Name: MICHELLE REY

Owner Address: 14205 CRYSTAL VIEW TERR

Owner Address 2: Not reported

Owner City,State,Zip: RIVERSIDE, CA 92508
Contact Name: MICHELLE REY

Contact Address: 21891 ALESSANDRO BLVD

Contact Address 2: Not reported

City, State, Zip: MORENO VALLEY, CA 92553

NAICS:

EPA ID: CAL000412568

Create Date: 2015-11-20 13:49:44.860

NAICS Code: 811113

NAICS Description: Automotive Transmission Repair Issued EPA ID Date: 2015-11-20 13:49:44.84700

Inactive Date: Not reported

Facility Name: MY TRAN E SHOP LLC
Facility Address: 21891 ALESSANDRO BLVD

Facility Address 2: Not reported
Facility City: MORENO VALLEY
Facility County: Not reported

Facility State: CA Facility Zip: 92553

A7 MY TRAN E SHOP LLC RCRA-SQG 1004675927
SSW 21891 ALESSANDRO BLVD FINDS CAR000078865
1/8-1/4 MORENO VALLEY, CA 92553 ECHO

0.147 mi.

775 ft. Site 7 of 7 in cluster A

Relative: RCRA-SQG:

Lower Date Form Received by Agency: 2000-07-27 00:00:00.0

Actual: Handler Name: BALDWINS AUTOMOTIVE

1546 ft. Handler Address: 21891 ALESSANDRO BLVD Handler City, State, Zip: MORENO VALLEY, CA 92553

EPA ID: CAR000078865
Contact Name: STEVE BARRON

Contact Address: 21891 ALESSANDRO BLVD
Contact City, State, Zip: MORENO VALLEY, CA 92388

Contact Telephone: 909-653-7355
Contact Fax: Not reported
Contact Email: Not reported
Contact Title: Not reported
EPA Region: 09
Land Type: Private

Federal Waste Generator Description: Small Quantity Generator

Non-Notifier: Not reported

MY TRAN E SHOP LLC (Continued)

Operator Name:

Federal Universal Waste:

Distance
Elevation Site

1004675927

Database(s)

**EDR ID Number** 

**EPA ID Number** 

Biennial Report Cycle:

Accessibility:

Active Site Indicator:

State District Owner:

Not reported

Handler Activities

Not reported

Not reported

Not reported

Mailing Address:21891 ALESSANDRO BLVDMailing City,State,Zip:MORENO VALLEY, CA 92388Owner Name:BALDWINS AUTOMOTIVEOwner Type:Private

Not reported

No

Operator Type: Not reported Short-Term Generator Activity: No Importer Activity: No Mixed Waste Generator: No Transporter Activity: No Transfer Facility Activity: No Recycler Activity with Storage: Nο Small Quantity On-Site Burner Exemption: No Smelting Melting and Refining Furnace Exemption: No **Underground Injection Control:** No Off-Site Waste Receipt: No Universal Waste Indicator: No Universal Waste Destination Facility: No

Active Site Fed-Reg Treatment Storage and Disposal Facility:

Active Site Converter Treatment storage and Disposal Facility:

Active Site State-Reg Treatment Storage and Disposal Facility:

Not reported

Not reported

Active Site State-Reg Handler:

Federal Facility Indicator:

Not reported

Hazardous Secondary Material Indicator: NN

Sub-Part K Indicator: Not reported

Commercial TSD Indicator: No

Treatment Storage and Disposal Type: Not reported 2018 GPRA Permit Baseline: Not on the Baseline 2018 GPRA Renewals Baseline: Not on the Baseline Permit Renewals Workload Universe: Not reported Permit Workload Universe: Not reported Permit Progress Universe: Not reported Post-Closure Workload Universe: Not reported Closure Workload Universe: Not reported

202 GPRA Corrective Action Baseline:

Corrective Action Workload Universe:

Subject to Corrective Action Universe:

No
Non-TSDFs Where RCRA CA has Been Imposed Universe:

TSDFs Potentially Subject to CA Under 3004 (u)/(v) Universe:

No
TSDFs Only Subject to CA under Discretionary Auth Universe:

No

Corrective Action Priority Ranking: No NCAPS ranking

Environmental Control Indicator:

Institutional Control Indicator:

No
Human Exposure Controls Indicator:

N/A
Groundwater Controls Indicator:

N/A

Operating TSDF Universe: Not reported Full Enforcement Universe: Not reported

Significant Non-Complier Universe:

Unaddressed Significant Non-Complier Universe:

No Addressed Significant Non-Complier Universe:

No Significant Non-Complier With a Compliance Schedule Universe:

No

MAP FINDINGS Map ID Direction

Distance

**EDR ID Number** Elevation Site Database(s) **EPA ID Number** 

MY TRAN E SHOP LLC (Continued)

1004675927

Financial Assurance Required: Not reported

2002-10-07 16:36:44.0 Handler Date of Last Change:

Recognized Trader-Importer: No Recognized Trader-Exporter: No Importer of Spent Lead Acid Batteries: No Exporter of Spent Lead Acid Batteries: No

Recycler Activity Without Storage: Not reported Manifest Broker: Not reported Sub-Part P Indicator: Not reported

Hazardous Waste Summary:

D000 Waste Code: Waste Description: Not Defined

Waste Code: D001

**IGNITABLE WASTE** Waste Description:

Waste Code: D039

**TETRACHLOROETHYLENE** Waste Description:

Handler - Owner Operator:

Owner/Operator Indicator:

Owner/Operator Name: **BALDWINS AUTOMOTIVE** 

Legal Status: Private Date Became Current: Not reported Date Ended Current: Not reported

21891 ALESSANDRO BLVD Owner/Operator Address: Owner/Operator City, State, Zip: MORENO VALLEY, CA 92388

Owner/Operator Telephone: 909-653-7355 Owner/Operator Telephone Ext: Not reported Owner/Operator Fax: Not reported Owner/Operator Email: Not reported

Historic Generators:

Receive Date: 2000-07-27 00:00:00.0

Handler Name: **BALDWINS AUTOMOTIVE** 

Federal Waste Generator Description: **Small Quantity Generator** 

State District Owner: Not reported

Large Quantity Handler of Universal Waste: No Recognized Trader Importer: No Recognized Trader Exporter: No Spent Lead Acid Battery Importer: No Spent Lead Acid Battery Exporter: Nο Current Record: Yes

Non Storage Recycler Activity: Not reported Electronic Manifest Broker: Not reported

List of NAICS Codes and Descriptions:

NAICS Codes: No NAICS Codes Found

Facility Has Received Notices of Violations:

Violations: No Violations Found

Direction Distance

**EDR ID Number** Elevation Site Database(s) **EPA ID Number** 

## MY TRAN E SHOP LLC (Continued)

1004675927

**Evaluation Action Summary:** 

**Evaluations:** No Evaluations Found

FINDS:

Registry ID: 110006486908

Click Here:

Environmental Interest/Information System:

RCRAInfo is a national information system that supports the Resource Conservation and Recovery Act (RCRA) program through the tracking of events and activities related to facilities that generate, transport, and treat, store, or dispose of hazardous waste. RCRAInfo allows RCRA program staff to track the notification, permit, compliance, and

corrective action activities required under RCRA.

STATE MASTER

Registry ID: 110070663690

Click Here:

Environmental Interest/Information System:

RCRAInfo is a national information system that supports the Resource Conservation and Recovery Act (RCRA) program through the tracking of events and activities related to facilities that generate, transport, and treat, store, or dispose of hazardous waste. RCRAInfo allows RCRA program staff to track the notification, permit, compliance, and corrective action activities required under RCRA.

Click this hyperlink while viewing on your computer to access additional FINDS: detail in the EDR Site Report.

ECHO:

Envid: 1004675927 Registry ID: 110006486908

DFR URL: http://echo.epa.gov/detailed-facility-report?fid=110006486908

**BALDWINS AUTOMOTIVE** Name: Address: 21891 ALESSANDRO BLVD City, State, Zip: MORENO VALLEY, CA 92553

**B8 URENAS AUTOPART & SVC** RCRA-SQG 1004677425 West 13718 HWY 215 **FINDS** CAR000097071

1/8-1/4 **MORENO VALLEY, CA 92553** 

0.174 mi.

Site 1 of 3 in cluster B 920 ft.

Relative: RCRA-SQG:

Lower Date Form Received by Agency: 2001-05-22 00:00:00.0

**URENAS AUTOPART & SVC** Handler Name: Actual:

Handler Address: 13718 HWY 215 1539 ft. Handler City, State, Zip: MORENO VALLEY, CA 92553

> EPA ID: CAR000097071 Contact Name: CONSUELO URENA Contact Address: 13718 HWY 215

Contact City.State.Zip: MORENO VALLEY, CA 92553

Contact Telephone: 909-653-4296 Contact Fax: Not reported Contact Email: Not reported

**ECHO** 

Distance Elevation Site EDR ID Number

Database(s) EPA ID Number

**URENAS AUTOPART & SVC (Continued)** 

1004677425

Contact Title: Not reported EPA Region: 09
Land Type: Private

Federal Waste Generator Description: Small Quantity Generator

Non-Notifier:

Not reported
Biennial Report Cycle:

Accessibility:

Active Site Indicator:

State District Owner:

State District:

Mot reported

Not reported

Mailing City, State, Zip: MORENO VALLEY, CA 92553

Owner Name: CONSUELO URENA

Owner Type: Private
Operator Name: Not reported
Operator Type: Not reported

Short-Term Generator Activity: No Importer Activity: No Mixed Waste Generator: No Transporter Activity: No Transfer Facility Activity: No Recycler Activity with Storage: No Small Quantity On-Site Burner Exemption: No Smelting Melting and Refining Furnace Exemption: No **Underground Injection Control:** No Off-Site Waste Receipt: Nο Universal Waste Indicator: Nο Universal Waste Destination Facility: No Federal Universal Waste: No

Active Site Fed-Reg Treatment Storage and Disposal Facility:
Active Site Converter Treatment storage and Disposal Facility:
Active Site State-Reg Treatment Storage and Disposal Facility:
Not reported
Not reported

Active Site State-Reg Handler: --

Federal Facility Indicator: Not reported

Hazardous Secondary Material Indicator: NN

Sub-Part K Indicator: Not reported

Commercial TSD Indicator: No
Treatment Storage and Disposal Type: Not reported

2018 GPRA Permit Baseline:

2018 GPRA Renewals Baseline:

Not on the Baseline

Permit Renewals Workload Universe:

Permit Workload Universe:

Permit Progress Universe:

Post-Closure Workload Universe:

Not reported

Not reported

Not reported

Not reported

202 GPRA Corrective Action Baseline:

Corrective Action Workload Universe:

Subject to Corrective Action Universe:

No
Non-TSDFs Where RCRA CA has Been Imposed Universe:

No
TSDFs Potentially Subject to CA Under 3004 (u)/(v) Universe:

No
TSDFs Only Subject to CA under Discretionary Auth Universe:

No

Closure Workload Universe:

Corrective Action Priority Ranking: No NCAPS ranking

Environmental Control Indicator:

Institutional Control Indicator:

Human Exposure Controls Indicator:

Groundwater Controls Indicator:

N/A

Operating TSDF Universe: Not reported

Distance Elevation Site EDR ID Number

Database(s) EPA ID Number

URENAS AUTOPART & SVC (Continued)

1004677425

Full Enforcement Universe: Not reported

Significant Non-Complier Universe: No
Unaddressed Significant Non-Complier Universe: No
Addressed Significant Non-Complier Universe: No
Significant Non-Complier With a Compliance Schedule Universe: No

Financial Assurance Required: Not reported

Handler Date of Last Change: 2002-10-07 16:36:24.0

Recognized Trader-Importer:

Recognized Trader-Exporter:

Importer of Spent Lead Acid Batteries:

No
Exporter of Spent Lead Acid Batteries:

No

Recycler Activity Without Storage:

Manifest Broker:

Sub-Part P Indicator:

Not reported

Not reported

Not reported

Hazardous Waste Summary:

Waste Code: D039

Waste Description: TETRACHLOROETHYLENE

Handler - Owner Operator:

Owner/Operator Indicator: Owner

Owner/Operator Name: CONSUELO URENA

Legal Status: Private

Date Became Current: Not reported

Date Ended Current: Not reported

Owner/Operator Address: 13718 HWY 215

Owner/Operator City, State, Zip: MORENO VALLEY, CA 92553

Owner/Operator Telephone: 909-653-4296
Owner/Operator Telephone Ext: Not reported
Owner/Operator Fax: Not reported
Owner/Operator Email: Not reported

Historic Generators:

Receive Date: 2001-05-22 00:00:00.0

Handler Name: URENAS AUTOPART & SVC

Federal Waste Generator Description: Small Quantity Generator

State District Owner: Not reported

Large Quantity Handler of Universal Waste: No Recognized Trader Importer: No Recognized Trader Exporter: No Spent Lead Acid Battery Importer: No Spent Lead Acid Battery Exporter: No Current Record: Yes

Non Storage Recycler Activity: Not reported Electronic Manifest Broker: Not reported

List of NAICS Codes and Descriptions:

NAICS Codes: No NAICS Codes Found

Facility Has Received Notices of Violations:

Violations: No Violations Found

**Evaluation Action Summary:** 

Direction Distance

Distance Elevation Site EDR ID Number

Database(s) EPA ID Number

**URENAS AUTOPART & SVC (Continued)** 

1004677425

Evaluations:

No Evaluations Found

FINDS:

Registry ID: 110012203418

Click Here:

Environmental Interest/Information System:

RCRAInfo is a national information system that supports the Resource Conservation and Recovery Act (RCRA) program through the tracking of events and activities related to facilities that generate, transport, and treat, store, or dispose of hazardous waste. RCRAInfo allows RCRA program staff to track the notification, permit, compliance, and

corrective action activities required under RCRA.

Click this hyperlink while viewing on your computer to access additional FINDS: detail in the EDR Site Report.

ECHO:

Envid: 1004677425 Registry ID: 110012203418

DFR URL: http://echo.epa.gov/detailed-facility-report?fid=110012203418

Name: URENAS AUTOPART & SVC

Address: 13718 HWY 215

City, State, Zip: MORENO VALLEY, CA 92553

\_\_\_\_

C9 GAS 4 LESS LUST S104165895
SE 22144 ALESSANDRO BLVD N/A

**GAS 4 LESS** 

SE 22144 ALESSANDRO BLVD 1/8-1/4 MORENO VALLEY, CA 92553

Name:

0.176 mi.

Higher

927 ft. Site 1 of 4 in cluster C

Relative: LUST REG 8:

Actual: Address: 22144 ALESSANDRO BLVD

1559 ft. City: MORENO VALLEY

Region: 8

County: Riverside

Regional Board: Santa Ana Region

Facility Status: Leak being confirmed
Case Number: 083303703T

9915615 Local Case Num: Case Type: Soil only Substance: Gasoline Qty Leaked: Not reported Abate Method: Not reported Cross Street: FREDERICK ST Enf Type: Not reported Funding: Not reported How Discovered: Tank Closure How Stopped: Not reported Leak Cause: UNK Leak Source: UNK

 Global ID:
 T0606599142

 How Stopped Date:
 8/19/1999

 Enter Date:
 5/31/2000

 Date Confirmation of Leak Began:
 9/14/1999

Direction Distance

**EDR ID Number** Elevation Site Database(s) **EPA ID Number** 

GAS 4 LESS (Continued) S104165895

Date Preliminary Assessment Began: Not reported 9/13/1999 Discover Date: **Enforcement Date:** Not reported Close Date: Not reported Date Prelim Assessment Workplan Submitted: Not reported Date Pollution Characterization Began: Not reported Not reported Date Remediation Plan Submitted: Date Remedial Action Underway: Not reported Date Post Remedial Action Monitoring: Not reported Enter Date: 5/31/2000 **GW Qualifies:** Not reported Soil Qualifies: Not reported Operator: Not reported Facility Contact: Not reported Interim: Not reported Oversite Program: LUST 33.917037 Latitude: Longitude: -117.276455 MTBE Date: Not reported Max MTBE GW: Not reported

MTBE Concentration: 0

Max MTBE Soil: Not reported

MTBE Fuel:

MTBE Tested: Site NOT Tested for MTBE.Includes Unknown and Not Analyzed.

MTBE Class:

Staff: RS Staff Initials: SCB

Lead Agency: Local Agency 33000L Local Agency:

Hydr Basin #: SAN JACINTO (8-5) Beneficial: Not reported Priority: Not reported Cleanup Fund Id: Not reported

Work Suspended: No

Summary: Not reported

**GAS 4 LESS** LUST S103965661

22144 ALESSANDRO BLVD SF Cortese N/A **HIST CORTESE** 1/8-1/4 **MORENO VALLEY, CA 92553** 

0.176 mi.

C10

927 ft. Site 2 of 4 in cluster C

LUST REG 8: Relative: Higher FLITE CHIEF, INC. (MOBIL) Name: 22144 ALESSANDRO BLVD Address:

Actual: City: MORENO VALLEY 1559 ft.

Region: 8 Riverside County:

Santa Ana Region Regional Board: Facility Status: Case Closed Case Number: 083301749T Local Case Num: 91630 Soil only Case Type: Substance: Gasoline Qty Leaked: Not reported

Abate Method: Excavate and Dispose - remove contaminated soil and dispose in

approved site

Cross Street: **PEPPER**  **CERS** 

MAP FINDINGS Map ID

Direction Distance

Elevation Site Database(s) **EPA ID Number** 

GAS 4 LESS (Continued) S103965661

CLOS Enf Type: Funding: Not reported How Discovered: **Inventory Control** How Stopped: Not reported Leak Cause: UNK Leak Source: Piping T0606500222 Global ID: How Stopped Date: Not reported Enter Date: 7/17/1991 Date Confirmation of Leak Began: 5/28/1991 Date Preliminary Assessment Began: Not reported 5/28/1991 Discover Date: **Enforcement Date:** Not reported Close Date: 2/16/1993 Date Prelim Assessment Workplan Submitted: 7/16/1991 Date Pollution Characterization Began: 3/10/1992 Date Remediation Plan Submitted: Not reported Date Remedial Action Underway: Not reported Date Post Remedial Action Monitoring: Not reported Enter Date: 7/17/1991 **GW Qualifies:** Not reported Soil Qualifies: Not reported

Operator: Not reported Facility Contact: Not reported Interim: Not reported Oversite Program: LUST Latitude: 33.9169731 Longitude: -117.2763959 MTBE Date: Not reported Max MTBE GW: Not reported

MTBE Concentration: 0

Max MTBE Soil: Not reported

MTBE Fuel:

MTBE Tested: Site NOT Tested for MTBE.Includes Unknown and Not Analyzed.

MTBE Class: RS Staff: Staff Initials: SCB Lead Agency: Local Agency

33000L Local Agency:

SAN JACINTO (8-5) Hydr Basin #: Beneficial: Not reported Priority: Not reported Cleanup Fund Id: Not reported Work Suspended: Not reported

Summary: Not reported

RIVERSIDE CO. LUST:

FLITE CHIEF (MOBIL) Name: 22144 ALESSANDRO BLVD Address: City,State,Zip: MORENO VALLEY, CA

**RIVERSIDE** Region: Facility ID: 91630

Employee: Boltinghous-LOP

Site Closed: Yes Case Type: Soil only

Facility Status: closed/action completed Casetype Decode: Soil only is impacted

Direction Distance

Elevation Site Database(s) EPA ID Number

GAS 4 LESS (Continued) S103965661

Fstatus Decode: Closed/Action completed

Name: GAS 4 LESS

Address: 22144 ALESSANDRO BLVD City, State, Zip: MORENO VALLEY, CA

Region: RIVERSIDE
Facility ID: 9915615
Employee: Boltinghous-LOP
Site Closed: Referred to Water Board

Case Type: Soil only Facility Status: 0

Casetype Decode: Soil only is impacted

Fstatus Decode: Not reported

LUST:

Name: GAS 4 LESS

Address: 22144 ALESSANDRO BLVD
City,State,Zip: MORENO VALLEY, CA 92553
Lead Agency: SANTA ANA RWQCB (REGION 8)

Case Type: LUST Cleanup Site

Geo Track: http://geotracker.waterboards.ca.gov/profile\_report.asp?global\_id=T0606599142

 Global Id:
 T0606599142

 Latitude:
 33.9171816782747

 Longitude:
 -117.276383921461

 Status:
 Completed - Case Closed

Status Date: 02/27/2019

Case Worker: RS

RB Case Number: 083303703T

Local Agency: RIVERSIDE COUNTY LOP

File Location: Regional Board Local Case Number: 9915615

Potential Media Affect: Aquifer used for drinking water supply

Potential Contaminants of Concern: Gasoline

Site History: A gasoline station formerly operated at 22144 Alessandro Boulevard in

Moreno Valley, California (Site). The Site is an approximately ]%-acre commercial property on the northwest corner of the intersection of Alessandro Boulevard and Pepper Street. A coin laundromat uses the building on the western side of the property, and an auto detailing business uses the former canopy, islands, and northern building on the remainder of the property. There are no plans to redevelop the Site or change the current land use. From the 1960s until 1999, a gasoline fueling station operated at the Site. The property owner, Dick Miller (Flite Chief), operated the station initially, but later leased the Site. The station operated under various brands over the years, including Flite Chief from the late 1960s to late 1970s, Texaco from late 1980s, Mobil from 1990 to approximately 1992, and Gas 4 Less from approximately 1992 until 1999. When the Gas 4 Less station closed in August 1999, the underground storage tanks (USTs), dispensers, and product lines were removed from the Site. Petroleum hydrocarbons were detected in soil samples collected during the tank removal. According to County

tanks were removed from the site on August 20, 1999. Two of the tanks were destroyed at Pacific Coast recycling in Long Beach, California, and one of the tanks was destroyed at Adams Steel in Anaheim,

records, contaminated soil was placed back into the tank excavation. Two 10,000-gallon and one 7,500-gallon gasoline underground storage

Map ID Direction Distance Elevation

Site

#### MAP FINDINGS

Database(s)

GAS 4 LESS (Continued) S103965661

release of gasoline from the UST systems was issued on September 14, 1999. The highest concentrations of petroleum hydrocarbons detected in samples collected at that time are shown on the table below: Contaminant Soil Sample Number Soil Sample Concentration (mg/kg) Total Petroleum Hydrocarbons as gasoline TKN-1S 5,200 Benzene TKN-1S <16.7 Toluene TKN-3N 31 Ethylbenzene TKN-1S 17 Total Xylenes TKN-1S 550 Methyl tert-butyl ether TKN-3N 37 In September 2001, seven borings were drilled to a maximum depth of 75 feet and a grab groundwater sample was collected from one boring. The highest concentrations of petroleum hydrocarbons detected in samples collected at that time are shown on the table below: Contaminant Soil Sample Number Soil Sample Concentration (mg/kg) Grab Groundwater Sample Concentration (ug/l) Total Petroleum Hydrocarbons as gasoline B2-75 16,000 360,000 Benzene B2-75 330 14,000 Toluene B2-75 1,100 52,000 Ethylbenzene B2-75 340 9,200 Total Xylenes B2-75 1,940 48,000 Methyl tert-butyl ether B5-30 220 46,000 Tert butyl alcohol B1-30 11 <25 Tert-amyl methyl ether B1-45 0.027 <1 n-propylbenzene B2-75 120 2,400 1,3,5-trimethylbenzene B2-75 220 5,400 1,2,4-trimethylbenzene B2-75 700 20,000 Naphthalene B2-35 120 11,000 Isopropylbenzene B2-75 31 <1 n-butylbenzene B1-10 0.021 <1 1,1-dichloroethene (DCE) B1-15' 8.6 p-isopropyltoluene B2-10' 3 Five 4-inch diameter groundwater monitoring wells were installed in September and October 2005 with slotted casings extending from approximately 35 to 85 feet below ground surface. Groundwater sampling occurred on November 16, 2005 and April 3, 2006. Groundwater depths ranged from 55 to 58 feet below ground surface with the flow direction to the southwest and northwest. Groundwater monitoring confirmed the presence of significant contamination in deep soil and groundwater. The following table shows contaminants that were detected in soil and groundwater at higher concentrations than previously reported. Contaminant Soil Sample Number Soil Sample Concentration (mg/kg) Well Number (Date) Groundwater Concentration (ug/l) Total Petroleum Hydrocarbons as gasoline MW1 (11/05) 730,000 Benzene MW2-65 400 MW2 (04/06) 33,000 Toluene MW2-65 2,000 Ethylbenzene MW2-65 700 Total Xylenes MW2-65 3,500 Methyl tert-butyl ether MW1 (11/05) 430,000 n-propylbenzene MW2-65 200 1,3,5-trimethylbenzene MW2-65 310 1,2,4-trimethylbenzene MW2-65 1,000 Naphthalene MW2-65 90 Isopropylbenzene MW2-65 60 MW1 (04/06) 250 p-Isopropyltoluene MW2-65' 25 MW1 (11/05) 37 1,2-dichloroethane MW5 (11/05) 690 In the well bores of wells MW1 and MW2, 2-inch diameter vapor wells were installed with slotted casings from 10 to 30 feet for MW1 and 5 to 30 feet for MW2. Since October 2005, consultants have installed thirteen groundwater monitoring wells (MW1 through MW13), six vapor extraction wells (MW1S, MW2S, VE1S, VE1D, VE2S, and VE2D), and four air sparge wells (AS1 through AS4) at the Site. Riverside County permitted the destruction of Well MW12 (November 26, 2013). Except for 282 mg/kg of MTBE in a soil samples collected at a depth of 50 feet during the installation of air sparge well AS1 on March 7, 2008, the highest concentrations of petroleum hydrocarbons at the Site were detected in soil samples collected during the 2001 and 2005 investigations. After approximately 10 months of remediation, significantly reduced concentrations of petroleum hydrocarbons were detected in soil samples collected from additional air sparge wells placed 15 to 35 feet from Wells MW1, MW2, and AS1, considered confirmation borings. Groundwater beneath the Site flows to the west-northwest at a relatively flat hydraulic gradient of approximately 0.002. The depth to groundwater in borings during drilling was originally measured at

**EDR ID Number** 

**EPA ID Number** 

Map ID Direction Distance Elevation

Site

#### MAP FINDINGS

Database(s)

GAS 4 LESS (Continued) S103965661

75 feet bgs in 2001 and 65 feet bgs in 2005. In 2005, the depth to groundwater was initially measured in the first wells sampled at 57 feet bgs. During the most recent sampling event on December 7, 2016, groundwater depths ranged from approximately 26 to 30 feet bgs. Between 2005 and 2016, the groundwater elevation measured in wells rose an average of approximately 28 feet (from approximately 1499 to 1527 feet above mean sea level [amsl]). Historically, the maximum concentrations of TPH-g (2,900,000 micrograms per liter [a%g/L]), benzene (150,000 a%g/L), toluene (800,000 a%g/L), ethylbenzene (110,000 a%g/L), xylenes (930,000 a%g/L), MtBE (920,000 a%g/L), TBA (63,300 a%g/L), and TAME (1,110 a%g/L) were detected in groundwater samples collected from well MW1 between September 26, 2006 and December 31, 2015. The most recent groundwater sample results indicated significant reductions. On December 7, 2016, the maximum concentrations of MtBE (900 μg/L) and benzene (1,700 μg/L) were below the State Water Resources Control Board (SWRCB) Low Threat Closure Policy (State Board Resolution No. 2012-0016) levels of 1,000 and 3,000 μq/L, respectively. The high residual concentrations of TBA (24,000, 8,800 and 1,100 μg/L) and TPH-g (11,000, 17,000 and 1,000 μg/L) were limited to detections in samples from three wells (MW1, MW2 and MW5, respectively) near the dispenser islands. From February 11 through March 12, 2008, an interim vapor extraction system removed approximately 2.185 gallons of gasoline vapor from soil. The estimated radius of influence for the vapor extraction was 60 feet with an air flowrate of approximately 110 cubic feet per minute (cfm). The influent vapor concentrations to the system reduced from 29,000 parts per million by volume (ppmv) of TPH-q, 468 ppmv of benzene, and 2,140 ppmv of MtBE to 10,700 ppmv TPH-g, 225 ppmv of benzene, and 668 ppmv of MtBE after 29 days. Reductions in individual well sample concentrations were significant, as represented by concentrations in samples from MW1S reducing from 101,000 to 46,200 ppmy of TPH-q. 1.930 to 1.130 ppmy of benzene, and 8.690 to 4.910 ppmv of MtBE after 21 days. Soil gas oxygen concentrations increased from 32,200 ppmv initially to 99,400 ppmv after two weeks of operation, and carbon dioxide concentrations decreased from 149,000 to 99,400 ppmv over the same period. The air sparging test conducted on March 11, 2008 demonstrated a significant increase in dissolved oxygen in groundwater was achievable within a 30-foot radius of influence of the sparge well. Based on the results of the air sparge test and interim vapor extraction, additional remediation was required. Subsequent remedial activities at the Site consisted of air sparging and vapor extraction (AS/VE) from July 8, 2008 through August 31, 2015. The AS/VE remediation system operated for one additional month in February 2016 followed by soil vapor rebound sampling in late March 2016. Consultants calculated that during AS/VE system operation from July 8, 2008 to February 29, 2016, the AS/VE remediation system removed approximately 2,792 gallons of gasoline, 276 gallons of MTBE, and 22 gallons of benzene in soil vapor extracted from the vadose zone and stripped from the groundwater through air sparging. The influent concentrations of TPH-g to the AS/VE system reduced from 6,113 parts per million by volume (parts per million by volume) in July 2008 to 13 ppmv in February of 2016. Reductions in maximum concentrations in samples collected from individual wells were as follows: Contaminant Concentration (ppmv) February 2008 Concentration (ppmv) July 2008 Concentration (ppmv) February 2016 Concentration (ppmv) March 2016 TPH-q 101.000 (MW1S) 39,700 (MW2D) 28.7 (VE1S) 687 (MW1D) MtBE 8,690 (MW1S) 2,120 (MW1D)

**EDR ID Number** 

**EPA ID Number** 

MAP FINDINGS Map ID

Direction Distance

**EDR ID Number** Elevation Site Database(s) **EPA ID Number** 

GAS 4 LESS (Continued)

S103965661

<0.028 (All Wells) <0.028 (All Wells) Benzene 1,930 (MW1S) 617 (MW2D) 0.31 (MW1D) 27.1 (MW1D) Toluene 4,870 (MW1S) 1,440 (MW2D) 0.026 (MW2D) 0.016J (VE2D) Ethylbenzene 267 (MW1S) 95.9 (MW1D) 0.056 (MW2D) 1.2 (MW1D) Total Xylenes 1,300 (MW1S) 629 (MW2D-10/08) 0.365 (MW2D) 0.35 (MW1D) Low concentrations of trimethylbenzenes were the only additional analytes detected in the final vapor samples. Naphthalene, 1,1-DCE, and 1,2-DCA were not detected.

LUST:

Global Id: T0606599142

Contact Type: Regional Board Caseworker

Contact Name: **ROSE SCOTT** 

Organization Name: SANTA ANA RWQCB (REGION 8) Address: 3737 MAIN STREET, SUITE 500

City: **RIVERSIDE** 

Email: rose.scott@waterboards.ca.gov

Phone Number: 9513206375

Global Id: T0606599142

Contact Type: Local Agency Caseworker SHARON BOLTINGHOUSE Contact Name: Organization Name: RIVERSIDE COUNTY LOP Address: 3880 LEMON ST SUITE 200

City: **RIVERSIDE** Email: sbolting@rivco.org Phone Number: 9519558980

LUST:

Global Id: T0606599142 Action Type: **ENFORCEMENT** 05/07/2008 Date: Action: Staff Letter

Global Id: T0606599142 Action Type: **ENFORCEMENT** Date: 09/28/2018 Staff Letter Action:

T0606599142 Global Id: **RESPONSE** Action Type: Date: 01/30/2007

Monitoring Report - Quarterly Action:

Global Id: T0606599142 Action Type: **ENFORCEMENT** Date: 03/26/2009 Action: Staff Letter

Global Id: T0606599142 Action Type: **ENFORCEMENT** Date: 02/27/2009 Action: Staff Letter

Global Id: T0606599142 Action Type: **ENFORCEMENT** Date: 08/11/2016

Action: Clean Up Fund - Case Closure Review Summary Report (RSR)

Distance

Elevation Site Database(s) EPA ID Number

GAS 4 LESS (Continued) S103965661

 Global Id:
 T0606599142

 Action Type:
 Other

 Date:
 09/14/1999

 Action:
 Leak Reported

 Global Id:
 T0606599142

 Action Type:
 RESPONSE

 Date:
 09/29/2006

Action: Soil and Water Investigation Workplan

Global Id: T0606599142
Action Type: RESPONSE
Date: 02/28/2007

Action: Interim Remedial Action Plan

Global Id: T0606599142
Action Type: ENFORCEMENT
Date: 12/09/2014

Action: File review - #RCDEH uploaded site file 12/9/2014

Global Id: T0606599142
Action Type: ENFORCEMENT
Date: 02/16/2018

Action: Email Correspondence

Global Id: T0606599142
Action Type: RESPONSE
Date: 01/30/2013

Action: Monitoring Report - Quarterly

 Global Id:
 T0606599142

 Action Type:
 ENFORCEMENT

 Date:
 12/02/2008

 Action:
 Staff Letter

 Global Id:
 T0606599142

 Action Type:
 ENFORCEMENT

 Date:
 07/28/2009

 Action:
 Staff Letter

 Global Id:
 T0606599142

 Action Type:
 ENFORCEMENT

 Date:
 11/19/2009

 Action:
 Staff Letter

 Global Id:
 T0606599142

 Action Type:
 ENFORCEMENT

 Date:
 02/27/2019

Action: Closure/No Further Action Letter

 Global Id:
 T0606599142

 Action Type:
 RESPONSE

 Date:
 02/18/2008

Action: Interim Remedial Action Report

Global Id: T0606599142 Action Type: RESPONSE

Distance

Elevation Site Database(s) EPA ID Number

GAS 4 LESS (Continued) S103965661

Date: 05/12/2008

Action: Interim Remedial Action Report

 Global Id:
 T0606599142

 Action Type:
 RESPONSE

 Date:
 07/08/2008

Action: Other Report / Document

 Global Id:
 T0606599142

 Action Type:
 RESPONSE

 Date:
 07/30/2008

Action: Remedial Progress Report

 Global Id:
 T0606599142

 Action Type:
 RESPONSE

 Date:
 07/30/2008

Action: Monitoring Report - Quarterly

 Global Id:
 T0606599142

 Action Type:
 RESPONSE

 Date:
 05/30/2008

Action: Well Installation Report

 Global Id:
 T0606599142

 Action Type:
 RESPONSE

 Date:
 04/30/2008

Action: Monitoring Report - Quarterly

 Global Id:
 T0606599142

 Action Type:
 RESPONSE

 Date:
 07/30/2014

Action: Monitoring Report - Quarterly

 Global Id:
 T0606599142

 Action Type:
 ENFORCEMENT

 Date:
 04/30/2010

 Action:
 Verbal Enforcement

 Global Id:
 T0606599142

 Action Type:
 ENFORCEMENT

 Date:
 08/14/2015

Action: Clean Up Fund - Case Closure Review Summary Report (RSR)

 Global Id:
 T0606599142

 Action Type:
 RESPONSE

 Date:
 06/30/2008

 Action:
 Other Workplan

 Global Id:
 T0606599142

 Action Type:
 RESPONSE

 Date:
 04/30/2014

Action: Monitoring Report - Quarterly

 Global Id:
 T0606599142

 Action Type:
 RESPONSE

 Date:
 04/30/2015

Action: Interim Remedial Action Report

MAP FINDINGS Map ID

Direction Distance

**EDR ID Number** Elevation Site Database(s) **EPA ID Number** 

GAS 4 LESS (Continued) S103965661

Global Id: T0606599142 **ENFORCEMENT** Action Type: 12/30/2010 Date: Action: Staff Letter

Global Id: T0606599142 Action Type: **ENFORCEMENT** Date: 01/11/2011

Action: Technical Correspondence / Assistance / Other

Global Id: T0606599142 **ENFORCEMENT** Action Type: Date: 02/17/2016

Action: **Email Correspondence** 

Global Id: T0606599142 **RESPONSE** Action Type: 04/30/2010 Date:

Action: Monitoring Report - Quarterly

Global Id: T0606599142 **ENFORCEMENT** Action Type: Date: 08/16/2006 Action: Staff Letter

Global Id: T0606599142 Action Type: **ENFORCEMENT** Date: 04/19/2011 Action: Staff Letter

Global Id: T0606599142 Action Type: **ENFORCEMENT** Date: 03/13/2012

Action: Clean Up Fund - Case Closure Review Summary Report (RSR)

Global Id: T0606599142 Action Type: **ENFORCEMENT** Date: 01/13/2011 Action: Staff Letter

Global Id: T0606599142 Action Type: **ENFORCEMENT** Date: 02/12/2016 Action: File review

Global Id: T0606599142 Action Type: Other 09/13/1999 Date: Action: Leak Discovery

T0606599142 Global Id: Action Type: **RESPONSE** 10/30/2010 Date:

Action: Monitoring Report - Quarterly

Global Id: T0606599142 Action Type: **RESPONSE** 

MAP FINDINGS Map ID

Direction Distance

**EDR ID Number** Elevation Site Database(s) **EPA ID Number** 

GAS 4 LESS (Continued) S103965661

Date: 10/30/2010

Remedial Progress Report Action:

Global Id: T0606599142 Action Type: **RESPONSE** 07/30/2010 Date:

Action: Remedial Progress Report

Global Id: T0606599142 Action Type: **RESPONSE** Date: 01/30/2010

Well Installation Workplan Action:

Global Id: T0606599142 Action Type: **RESPONSE** Date: 07/30/2010

Action: Monitoring Report - Quarterly

Global Id: T0606599142 **RESPONSE** Action Type: Date: 03/28/2011

Other Report / Document Action:

Global Id: T0606599142 **RESPONSE** Action Type: Date: 04/28/2011

Action: Soil and Water Investigation Report - Regulator Responded

T0606599142 Global Id: Action Type: **RESPONSE** 04/30/2011 Date:

Monitoring Report - Quarterly - Regulator Responded Action:

Global Id: T0606599142 **RESPONSE** Action Type: 04/30/2015 Date:

Action: Monitoring Report - Quarterly - Regulator Responded

T0606599142 Global Id: **RESPONSE** Action Type: Date: 07/30/2015

Action: Remedial Progress Report - Regulator Responded

Global Id: T0606599142 **ENFORCEMENT** Action Type: Date: 01/23/2008 Action: Meeting

Global Id: T0606599142 Action Type: **ENFORCEMENT** Date: 10/02/2007 Action: Staff Letter

Global Id: T0606599142 Action Type: **ENFORCEMENT** Date: 01/25/2008 Action: Staff Letter

Direction
Distance

Elevation Site Database(s) EPA ID Number

GAS 4 LESS (Continued) S103965661

 Global Id:
 T0606599142

 Action Type:
 ENFORCEMENT

 Date:
 02/29/2016

Action: Email Correspondence

 Global Id:
 T0606599142

 Action Type:
 RESPONSE

 Date:
 07/31/2015

Action: Monitoring Report - Quarterly - Regulator Responded

 Global Id:
 T0606599142

 Action Type:
 REMEDIATION

 Date:
 07/08/2008

Action: Soil Vapor Extraction (SVE)

 Global Id:
 T0606599142

 Action Type:
 REMEDIATION

 Date:
 07/08/2008

Action: In Situ Physical/Chemical Treatment (other than SVE)

 Global Id:
 T0606599142

 Action Type:
 REMEDIATION

 Date:
 01/01/2010

Action: Soil Vapor Extraction (SVE)

 Global Id:
 T0606599142

 Action Type:
 REMEDIATION

 Date:
 07/01/2010

Action: Soil Vapor Extraction (SVE)

 Global Id:
 T0606599142

 Action Type:
 REMEDIATION

 Date:
 01/01/2011

Action: Soil Vapor Extraction (SVE)

 Global Id:
 T0606599142

 Action Type:
 REMEDIATION

 Date:
 09/01/2008

Action: Soil Vapor Extraction (SVE)

 Global Id:
 T0606599142

 Action Type:
 REMEDIATION

 Date:
 04/01/2009

Action: Soil Vapor Extraction (SVE)

 Global Id:
 T0606599142

 Action Type:
 REMEDIATION

 Date:
 04/01/2010

Action: Soil Vapor Extraction (SVE)

 Global Id:
 T0606599142

 Action Type:
 REMEDIATION

 Date:
 10/01/2008

Action: Soil Vapor Extraction (SVE)

Global Id: T0606599142
Action Type: REMEDIATION

MAP FINDINGS Map ID Direction

Distance

**EDR ID Number** Elevation Site Database(s) **EPA ID Number** 

GAS 4 LESS (Continued) S103965661

Date: 10/01/2010

Soil Vapor Extraction (SVE) Action:

Global Id: T0606599142 Action Type: REMEDIATION 08/01/2008 Date:

Soil Vapor Extraction (SVE) Action:

Global Id: T0606599142 Action Type: REMEDIATION Date: 07/01/2009

Action: Soil Vapor Extraction (SVE)

Global Id: T0606599142 Action Type: REMEDIATION 01/01/2009 Date:

Action: Soil Vapor Extraction (SVE)

Global Id: T0606599142 REMEDIATION Action Type: Date: 10/01/2009

Action: Soil Vapor Extraction (SVE)

Global Id: T0606599142 **ENFORCEMENT** Action Type: Date: 05/23/2018

Action: Notification - Preclosure

T0606599142 Global Id: Action Type: **ENFORCEMENT** Date: 11/08/2017 Action: Meeting

Global Id: T0606599142 Action Type: Other 08/19/1999 Date: Action: Leak Stopped

Global Id: T0606599142 **RESPONSE** Action Type: Date: 01/30/2012

Action: Remedial Progress Report

Global Id: T0606599142 Action Type: **RESPONSE** Date: 01/30/2012

Action: Monitoring Report - Quarterly

LUST:

T0606599142 Global Id:

Status: Open - Case Begin Date

08/19/1999 Status Date:

Global Id: T0606599142

Open - Site Assessment Status:

Status Date: 09/14/1999

Direction Distance

Elevation Site Database(s) EPA ID Number

GAS 4 LESS (Continued) S103965661

Global Id: T0606599142
Status: Open - Remediation

Status Date: 02/11/2008

Global Id: T0606599142

Status: Open - Eligible for Closure

Status Date: 04/27/2018

Global Id: T0606599142

Status: Completed - Case Closed

Status Date: 02/27/2019

Name:FLITE CHIEF, INC. (MOBIL)Address:22144 ALESSANDRO BLVDCity,State,Zip:MORENO VALLEY, CA 92553Lead Agency:RIVERSIDE COUNTY LOP

Case Type: LUST Cleanup Site

Geo Track: http://geotracker.waterboards.ca.gov/profile\_report.asp?global\_id=T0606500222

Global Id: T0606500222
Latitude: 33.91721
Longitude: -117.276425

Status: Completed - Case Closed

 Status Date:
 02/16/1993

 Case Worker:
 SCB

 RB Case Number:
 083301749T

Local Agency: RIVERSIDE COUNTY LOP File Location: Local Agency Warehouse

Local Case Number: 91630
Potential Media Affect: Soil
Potential Contaminants of Concern: Gasoline
Site History: Not reported

LUST:

Global Id: T0606500222

Contact Type: Regional Board Caseworker

Contact Name: ROSE SCOTT

Organization Name: SANTA ANA RWQCB (REGION 8)
Address: 3737 MAIN STREET, SUITE 500

City: RIVERSIDE

Email: rose.scott@waterboards.ca.gov

Phone Number: 9513206375

Global Id: T0606500222

Contact Type: Local Agency Caseworker
Contact Name: SHARON BOLTINGHOUSE
Organization Name: RIVERSIDE COUNTY LOP
Address: 3880 LEMON ST SUITE 200

City: RIVERSIDE
Email: sbolting@rivco.org
Phone Number: 9519558980

LUST:

 Global Id:
 T0606500222

 Action Type:
 ENFORCEMENT

 Date:
 02/10/1993

Action: Closure/No Further Action Letter - #Riv Co Closure

Direction
Distance

Elevation Site Database(s) EPA ID Number

GAS 4 LESS (Continued) S103965661

 Global Id:
 T0606500222

 Action Type:
 Other

 Date:
 07/16/1991

 Action:
 Leak Reported

 Global Id:
 T0606500222

 Action Type:
 ENFORCEMENT

 Date:
 02/09/1993

Action: File review - #RCDEH Site File

 Global Id:
 T0606500222

 Action Type:
 ENFORCEMENT

 Date:
 02/16/1993

Action: Closure/No Further Action Letter

 Global Id:
 T0606500222

 Action Type:
 Other

 Date:
 05/28/1991

 Action:
 Leak Discovery

 Global Id:
 T0606500222

 Action Type:
 Other

 Date:
 07/16/1991

 Action:
 Leak Stopped

LUST:

Global Id: T0606500222

Status: Open - Case Begin Date

Status Date: 05/28/1991

Global Id: T0606500222

Status: Open - Site Assessment

Status Date: 05/28/1991

Global Id: T0606500222

Status: Open - Site Assessment

Status Date: 07/16/1991

Global Id: T0606500222

Status: Open - Site Assessment

Status Date: 03/10/1992

Global Id: T0606500222

Status: Completed - Case Closed

Status Date: 02/16/1993

CORTESE:

Name: FLITE CHIEF, INC. (MOBIL)
Address: 22144 ALESSANDRO BLVD
City,State,Zip: MORENO VALLEY, CA 92553

Region: CORTESE
Envirostor Id: Not reported
Global ID: T0606500222

Site/Facility Type: LUST CLEANUP SITE

Cleanup Status: COMPLETED - CASE CLOSED

Direction Distance

Elevation Site Database(s) EPA ID Number

GAS 4 LESS (Continued) S103965661

Status Date: Not reported Not reported Site Code: Latitude: Not reported Longitude: Not reported Owner: Not reported Enf Type: Not reported Swat R: Not reported Flag: active Order No: Not reported Waste Discharge System No: Not reported Effective Date: Not reported Region 2: Not reported WID Id: Not reported Solid Waste Id No: Not reported Waste Management Uit Name: Not reported File Name: Active Open

Name: GAS 4 LESS

Address: 22144 ALESSANDRO BLVD City, State, Zip: MORENO VALLEY, CA 92553

Region: CORTESE
Envirostor Id: Not reported
Global ID: T0606599142

Site/Facility Type: LUST CLEANUP SITE

Cleanup Status: COMPLETED - CASE CLOSED

Status Date: Not reported Site Code: Not reported Latitude: Not reported Longitude: Not reported Owner: Not reported Not reported Enf Type: Swat R: Not reported Flag: active Order No: Not reported Waste Discharge System No: Not reported Effective Date: Not reported Region 2: Not reported WID Id: Not reported Solid Waste Id No: Not reported Waste Management Uit Name: Not reported File Name: Active Open

#### HIST CORTESE:

edr\_fname: FLITE CHIEF, INC. (MOBIL)
edr\_fadd1: 22144 ALESSANDRO
City,State,Zip: MORENO VALLEY, CA 92388

Region: CORTESE
Facility County Code: 33
Reg By: LTNKA
Reg Id: 083301749T

# CERS:

Name: GAS 4 LESS

Address: 22144 ALESSANDRO BLVD
City, State, Zip: MORENO VALLEY, CA 92553

Site ID: 180785

MAP FINDINGS Map ID

Direction Distance

**EDR ID Number** Elevation Site Database(s) **EPA ID Number** 

GAS 4 LESS (Continued) S103965661

CERS ID: T0606599142

Leaking Underground Storage Tank Cleanup Site **CERS** Description:

Affiliation:

Affiliation Type Desc: Local Agency Caseworker

SHARON BOLTINGHOUSE - RIVERSIDE COUNTY LOP Entity Name:

Entity Title: Not reported

Affiliation Address: 3880 LEMON ST SUITE 200

Affiliation City: **RIVERSIDE** Affiliation State: CA Affiliation Country: Not reported

Not reported Affiliation Zip: 9519558980 Affiliation Phone:

Regional Board Caseworker Affiliation Type Desc:

Entity Name: ROSE SCOTT - SANTA ANA RWQCB (REGION 8)

Entity Title: Not reported

Affiliation Address: 3737 MAIN STREET, SUITE 500

Affiliation City: **RIVERSIDE** 

Affiliation State: CA

Affiliation Country: Not reported Affiliation Zip: Not reported Affiliation Phone: 9513206375

FLITE CHIEF, INC. (MOBIL) Name: 22144 ALESSANDRO BLVD Address: City, State, Zip: MORENO VALLEY, CA 92553

Site ID: 234946 CERS ID: T0606500222

CERS Description: Leaking Underground Storage Tank Cleanup Site

Affiliation:

Affiliation Type Desc: Regional Board Caseworker

Entity Name: ROSE SCOTT - SANTA ANA RWQCB (REGION 8)

Entity Title: Not reported

Affiliation Address: 3737 MAIN STREET, SUITE 500

Affiliation City: **RIVERSIDE** 

Affiliation State: CA

Not reported Affiliation Country: Not reported Affiliation Zip: 9513206375 Affiliation Phone:

Affiliation Type Desc: Local Agency Caseworker

SHARON BOLTINGHOUSE - RIVERSIDE COUNTY LOP **Entity Name:** 

Entity Title: Not reported

Affiliation Address: 3880 LEMON ST SUITE 200

Affiliation City: **RIVERSIDE** Affiliation State: CA

Affiliation Country: Not reported Affiliation Zip: Not reported Affiliation Phone: 9519558980

Direction Distance

Distance Elevation Site EDR ID Number

EDR ID Number

EPA ID Number

 C11
 FLITE CHIEF
 SWEEPS UST
 \$101619613

 SE
 22144 ALESSANDRO BLVD
 CA FID UST
 N/A

SE 22144 ALESSANDRO BLVD 1/8-1/4 MORENO VALLEY, CA 92508

0.176 mi.

927 ft. Site 3 of 4 in cluster C

Relative: SWEEPS UST: Higher Name:

HigherName:FLITE CHIEFActual:Address:22144 ALESSANDRO BLVD

Actual: 22144 ALLOSANDRO 1559 ft. City: MORENO VALLEY

Status: Active
Comp Number: 56844
Number: 1

 Board Of Equalization:
 44-018385

 Referral Date:
 10-29-92

 Action Date:
 10-29-92

 Created Date:
 02-29-88

 Owner Tank Id:
 000503

SWRCB Tank Id: 33-000-056844-000001

 Tank Status:
 A

 Capacity:
 9940

 Active Date:
 10-29-92

 Tank Use:
 M.V. FUEL

 STG:
 P

 Content:
 LEADED

Content: LEADED

Number Of Tanks: 3

Name: FLITE CHIEF

Address: 22144 ALESSANDRO BLVD

City: MORENO VALLEY

Status: Active
Comp Number: 56844
Number: 1

 Board Of Equalization:
 44-018385

 Referral Date:
 10-29-92

 Action Date:
 10-29-92

 Created Date:
 02-29-88

 Owner Tank Id:
 000503

SWRCB Tank Id: 33-000-056844-000002

 Tank Status:
 A

 Capacity:
 9940

 Active Date:
 10-29-92

 Tank Use:
 M.V. FUEL

STG: P

Content: REG UNLEADED Number Of Tanks: Not reported

Name: FLITE CHIEF

Address: 22144 ALESSANDRO BLVD

City: MORENO VALLEY

 Status:
 Active

 Comp Number:
 56844

 Number:
 1

 Board Of Equalization:
 44-018385

 Referral Date:
 10-29-92

 Action Date:
 10-29-92

 Created Date:
 02-29-88

 Owner Tank Id:
 000503

SWRCB Tank ld: 33-000-056844-000003

MAP FINDINGS Map ID

Direction Distance

**EDR ID Number** Elevation Site Database(s) **EPA ID Number** 

FLITE CHIEF (Continued) S101619613

Tank Status: Α 7500 Capacity: Active Date: 10-29-92 Tank Use: M.V. FUEL

STG:

**REG UNLEADED** Content: Number Of Tanks: Not reported

CA FID UST:

Facility ID: 33000300 Regulated By: UTNKA Regulated ID: 00056844 Cortese Code: Not reported SIC Code: Not reported Facility Phone: 7147803544 Not reported Mail To:

Mailing Address: 15507 SUNVIEW CIR

Mailing Address 2: Not reported

Mailing City, St, Zip: **MORENO VALLEY 92508** 

Contact: Not reported Contact Phone: Not reported Not reported **DUNs Number:** NPDES Number: Not reported EPA ID: Not reported Comments: Not reported Status: Active

GAS 4 LESS/FLITE CHIEF FACILITY

8/28/2000

C12 **GAS 4 LESS/FLITE CHIEF FACILITY** 

SE 22144 ALESSANDRO BLVD 1/8-1/4 RIVERSIDE, CA 92504

Enter Date:

0.195 mi.

1030 ft. Site 4 of 4 in cluster C

LUST REG 8: Relative: Higher Name:

Address: 22144 ALESSANDRO BLVD Actual: **RIVERSIDE** 1559 ft. City:

Region: 8 County: Riverside

Regional Board: Santa Ana Region Facility Status: Leak being confirmed

083303686T Case Number: Local Case Num: 9915558 Soil only Case Type: Substance: Gasoline Qty Leaked: Not reported Abate Method: Not reported Cross Street: Not reported Not reported Enf Type: Funding: Not reported Not reported How Discovered: How Stopped: Not reported Leak Cause: Not reported Leak Source: Not reported Global ID: T0606599139 How Stopped Date: Not reported

LUST S106387407

N/A

Direction Distance

**EDR ID Number** Elevation Site Database(s) **EPA ID Number** 

## GAS 4 LESS/FLITE CHIEF FACILITY (Continued)

S106387407

Date Confirmation of Leak Began: 3/14/2000 Date Preliminary Assessment Began: Not reported Discover Date: 12/9/1999 **Enforcement Date:** Not reported Close Date: Not reported Date Prelim Assessment Workplan Submitted: Not reported Date Pollution Characterization Began: Not reported Date Remediation Plan Submitted: Not reported Date Remedial Action Underway: Not reported Date Post Remedial Action Monitoring: Not reported 8/28/2000 Enter Date: **GW Qualifies:** Not reported Soil Qualifies: Not reported Operator: Not reported Facility Contact: Not reported Interim: Not reported LUST Oversite Program: Latitude: 33.9161 Longitude: -117.3242 MTBE Date: Not reported Max MTBE GW: Not reported MTBE Concentration: 0

Max MTBE Soil: Not reported

MTBE Fuel:

MTBE Tested: Site NOT Tested for MTBE.Includes Unknown and Not Analyzed.

MTBE Class:

Staff: RS Staff Initials: SCB

Lead Agency: Local Agency Local Agency: 33000L

Hydr Basin #: **UNNAMED BASIN** Beneficial: Not reported Priority: Not reported Cleanup Fund Id: Not reported

Work Suspended: No

Summary: Not reported

B13 **ACCUTURN CORPORATION** 1025874610 RCRA NonGen / NLR CAL000447741 West 7189 OLD 215 FRONTAGE RD 101

1/8-1/4 RIVERSIDE, CA 92553

0.198 mi.

1047 ft. Site 2 of 3 in cluster B Relative: RCRA NonGen / NLR:

Lower Date Form Received by Agency: 2019-07-25 00:00:00.0

Handler Name: **ACCUTURN CORPORATION** Actual:

7189 OLD 215 FRONTAGE RD 101 Handler Address: 1537 ft.

RIVERSIDE, CA 92553 Handler City, State, Zip: EPA ID: CAL000447741 Contact Name: HENRI RAHMON

Contact Address: 12321 MAGNOLIA AVE STE D Contact City, State, Zip: RIVERSIDE, CA 92503

Contact Telephone: 951-727-8251 Contact Fax: 951-727-8256

Contact Email: HRAHMON@AOL.COM

Contact Title: Not reported

EPA Region: 09

Land Type: Not reported

MAP FINDINGS Map ID Direction

Distance

**EDR ID Number** Elevation Site **EPA ID Number** Database(s)

#### **ACCUTURN CORPORATION (Continued)**

1025874610

Federal Waste Generator Description: Not a generator, verified

Non-Notifier: Not reported Biennial Report Cycle: Not reported Not reported Accessibility: Active Site Indicator: Handler Activities State District Owner: Not reported State District: Not reported

Mailing Address: 14150 GRANT ST STE 101 Mailing City, State, Zip: MORENO VALLEY, CA 92553 Owner Name: **ACCUTURN CORPORATION** 

Owner Type: Other

Operator Name: HENRI RAHMON

Operator Type: Other Short-Term Generator Activity: No Importer Activity: No Mixed Waste Generator: No Transporter Activity: Nο Transfer Facility Activity: No Recycler Activity with Storage: No Small Quantity On-Site Burner Exemption: No Smelting Melting and Refining Furnace Exemption: No **Underground Injection Control:** No Off-Site Waste Receipt: No Universal Waste Indicator: Yes Universal Waste Destination Facility: Yes Federal Universal Waste: Nο

Active Site Fed-Reg Treatment Storage and Disposal Facility: Not reported Active Site Converter Treatment storage and Disposal Facility: Not reported Active Site State-Reg Treatment Storage and Disposal Facility: Not reported

Active Site State-Reg Handler:

Federal Facility Indicator: Not reported

Hazardous Secondary Material Indicator: Ν

Sub-Part K Indicator: Not reported

Commercial TSD Indicator: No

Treatment Storage and Disposal Type: Not reported 2018 GPRA Permit Baseline: Not on the Baseline 2018 GPRA Renewals Baseline: Not on the Baseline Permit Renewals Workload Universe: Not reported Permit Workload Universe: Not reported Permit Progress Universe: Not reported Not reported Post-Closure Workload Universe: Closure Workload Universe: Not reported

202 GPRA Corrective Action Baseline: No Corrective Action Workload Universe: No Subject to Corrective Action Universe: No Non-TSDFs Where RCRA CA has Been Imposed Universe: No TSDFs Potentially Subject to CA Under 3004 (u)/(v) Universe: No TSDFs Only Subject to CA under Discretionary Auth Universe:

Corrective Action Priority Ranking: No NCAPS ranking

**Environmental Control Indicator:** Nο Institutional Control Indicator: No Human Exposure Controls Indicator: N/A Groundwater Controls Indicator: N/A

Operating TSDF Universe: Not reported Full Enforcement Universe: Not reported

Significant Non-Complier Universe: No Unaddressed Significant Non-Complier Universe: No

Distance EDR ID Number
Elevation Site EDR ID Number
Database(s) EPA ID Number

**ACCUTURN CORPORATION (Continued)** 

1025874610

Addressed Significant Non-Complier Universe: No Significant Non-Complier With a Compliance Schedule Universe: No

Financial Assurance Required:

Not reported

Handler Date of Last Change: 2019-07-29 17:14:17.0

Recognized Trader-Importer:

Recognized Trader-Exporter:

No
Importer of Spent Lead Acid Batteries:

No
Exporter of Spent Lead Acid Batteries:

No
Recycler Activity Without Storage:

No
Manifest Broker:

No
Sub-Part P Indicator:

No

Handler - Owner Operator:

Owner/Operator Indicator: Operator

Owner/Operator Name: HENRI RAHMON

Legal Status: Other
Date Became Current: Not reported
Date Ended Current: Not reported

Owner/Operator Address: 12321 MAGNOLIA AVE STE D

Owner/Operator City, State, Zip: RIVERSIDE, CA 92503

Owner/Operator Telephone: 951-727-8251
Owner/Operator Telephone Ext: Not reported
Owner/Operator Fax: Not reported
Owner/Operator Email: Not reported

Owner/Operator Indicator: Owner

Owner/Operator Name: ACCUTURN CORPORATION

Legal Status: Other
Date Became Current: Not reported
Date Ended Current: Not reported

Owner/Operator Address: 7189 OLD 215 FRONTAGE RD 101

Owner/Operator City, State, Zip: RIVERSIDE, CA 92553

Owner/Operator Telephone: 951-656-6621
Owner/Operator Telephone Ext: Not reported
Owner/Operator Fax: Not reported
Owner/Operator Email: Not reported

Historic Generators:

Receive Date: 2019-07-25 00:00:00.0

Handler Name: ACCUTURN CORPORATION

Federal Waste Generator Description: Not a generator, verified

State District Owner: Not reported

Large Quantity Handler of Universal Waste:

Recognized Trader Importer:

No
Recognized Trader Exporter:

No
Spent Lead Acid Battery Importer:

No
Spent Lead Acid Battery Exporter:

No
Current Record:

Yes

Non Storage Recycler Activity: Not reported Electronic Manifest Broker: Not reported

List of NAICS Codes and Descriptions:

NAICS Code: 337215

NAICS Description: SHOWCASE, PARTITION, SHELVING, AND LOCKER MANUFACTURING

Direction Distance

**EDR ID Number** Elevation **EPA ID Number** Site Database(s)

**ACCUTURN CORPORATION (Continued)** 

1025874610

Facility Has Received Notices of Violations:

Violations: No Violations Found

**Evaluation Action Summary:** 

**Evaluations:** No Evaluations Found

CERS HAZ WASTE \$123517174 **B14 ACCUTURN CORPORATION** 7189 OLD 215 FRONTAGE RD West **CERS** N/A

**MORENO VALLEY, CA 92553** 1/8-1/4

0.198 mi.

1047 ft. Site 3 of 3 in cluster B Relative: CERS HAZ WASTE:

**ACCUTURN CORPORATION** Lower Name: Address: 7189 OLD 215 FRONTAGE RD Actual: City,State,Zip: MORENO VALLEY, CA 92553 1537 ft.

> Site ID: 410595 CERS ID: 10711372

**CERS** Description: Hazardous Waste Generator

**ACCUTURN CORPORATION** Name: 7189 OLD 215 FRONTAGE RD Address: City,State,Zip: MORENO VALLEY, CA 92553

Site ID: 410595 CERS ID: 10711372

CERS Description: Household Hazardous Waste Collection

CERS:

**ACCUTURN CORPORATION** Name: Address: 7189 OLD 215 FRONTAGE RD City,State,Zip: MORENO VALLEY, CA 92553

Site ID: 410595 CERS ID: 10711372

**CERS** Description: Chemical Storage Facilities

Violations:

Site ID: 410595

Site Name: **Accuturn Corporation** 

Violation Date: 6/25/2020

Citation: HSC 6.95 25508.2 - California Health and Safety Code, Chapter 6.95,

Section(s) 25508.2

Failure to annually review and electronically certify that the Violation Description:

business plan is complete and accurate on or before the annual due

Returned to compliance on 07/07/2020. Violation Notes:

Riverside City Fire Department Violation Division:

Violation Program: **HMRRP** Violation Source: **CERS** 

Site ID: 410595

Site Name: **Accuturn Corporation** 

3/8/2018 Violation Date:

Citation: HSC 6.95 25508(a)(1) - California Health and Safety Code, Chapter

6.95, Section(s) 25508(a)(1)

Violation Description: Failure to complete and electronically submit hazardous material

inventory information for all reportable hazardous materials on site

Map ID MAP FINDINGS
Direction

Distance

Elevation Site Database(s) EPA ID Number

## **ACCUTURN CORPORATION (Continued)**

S123517174

**EDR ID Number** 

at or above reportable quantities.

Violation Notes: Returned to compliance on 07/31/2018. Product and amounts on site do

not match reported to CERS.

Violation Division: Riverside City Fire Department

Violation Program: HMRRP Violation Source: CERS

Site ID: 410595

Site Name: Accuturn Corporation

Violation Date: 5/29/2019
Citation: Un-Specified

Violation Description: Business Plan Program - Administration/Documentation - General Local

Ordinance

Violation Notes: Current permit issued/posted. [RMC 9.48.140] - No current permit was

posted. Obtain the current permit and post in a conspicuous location.

Violation Division: Riverside City Fire Department

Violation Program: HMRRP Violation Source: CERS

Site ID: 410595

Site Name: Accuturn Corporation

Violation Date: 3/8/2018

Citation: HSC 6.95 Multiple - California Health and Safety Code, Chapter 6.95,

Section(s) Multiple

Violation Description: Business Plan Program - Operations/Maintenance - General

Violation Notes: Returned to compliance on 06/14/2018. Provide and install NFPA 704

placard on hazardous waste area and on back exterior side of building.

Violation Division: Riverside City Fire Department

Violation Program: HMRRP
Violation Source: CERS

Site ID: 410595

Site Name: Accuturn Corporation

Violation Date: 3/8/2018

Citation: HSC 6.95 25508.1(a)-(f) - California Health and Safety Code, Chapter

6.95, Section(s) 25508.1(a)-(f)

Violation Description: Failure to electronically update business plan within 30 days of any

one of the following events: A 100 percent or more increase in the quantity of a previously disclosed material. Any handling of a previously undisclosed hazardous materials at or above reportable quantities. A change of business address, business ownership, or business name. A substantial change in the handler's operations that

requires modification to any portion of the business plan.

Violation Notes: Returned to compliance on 07/31/2018. Update CERS with new chemical

inventory.

Violation Division: Riverside City Fire Department

Violation Program: HMRRP Violation Source: CERS

Evaluation:

Eval General Type: Other/Unknown
Eval Date: 05-29-2019

Violations Found: Yes

Eval Type: Other, not routine, done by local agency

Eval Notes: Not reported

Eval Division: Riverside City Fire Department

Eval Program: HMRRP

Direction Distance

Elevation Site Database(s) EPA ID Number

## **ACCUTURN CORPORATION (Continued)**

S123517174

**EDR ID Number** 

Eval Source: CERS

Eval General Type: Other/Unknown Eval Date: 12-13-2016

Violations Found: No

Eval Type: Other, not routine, done by local agency

Eval Notes: New HMBEP

Eval Division: Riverside City Fire Department

Eval Program: HMRRP Eval Source: CERS

Eval General Type: Compliance Evaluation Inspection

Eval Date: 03-19-2019

Violations Found: No

Eval Type: Routine done by local agency

Eval Notes: Not reported

Eval Division: Riverside City Fire Department

Eval Program: HMRRP Eval Source: CERS

Eval General Type: Other/Unknown Eval Date: 03-08-2018

Violations Found: Yes

Eval Type: Other, not routine, done by local agency

Eval Notes: Verify chemicals on site match what has been reported to CERS.

Eval Division: Riverside City Fire Department

Eval Program: HMRRP Eval Source: CERS

Eval General Type: Other/Unknown Eval Date: 06-25-2020

Violations Found: Yes

Eval Type: Other, not routine, done by local agency

Eval Notes: Not reported

Eval Division: Riverside City Fire Department

Eval Program: HMRRP Eval Source: CERS

Enforcement Action:

Site ID: 410595

Site Name: Accuturn Corporation

Site Address: 7189 OLD 215 FRONTAGE RD

Site City: MORENO VALLEY

 Site Zip:
 92553

 Enf Action Date:
 05-29-2019

Enf Action Type: Notice of Violation (Unified Program)

Enf Action Description: Notice of Violation Issued by the Inspector at the Time of Inspection

Enf Action Notes: WARNING - POSTED PERMIT REQUIRED, OPERATING W/O A PERMIT AND PAST DUE

FEES.

Enf Action Division: Riverside City Fire Department

Enf Action Program: HMRRP Enf Action Source: CERS

Site ID: 410595

Site Name: Accuturn Corporation

Site Address: 7189 OLD 215 FRONTAGE RD

Site City: MORENO VALLEY

Direction Distance

Elevation Site Database(s) EPA ID Number

## **ACCUTURN CORPORATION (Continued)**

S123517174

**EDR ID Number** 

 Site Zip:
 92553

 Enf Action Date:
 06-25-2020

Enf Action Type: Notice of Violation (Unified Program)

Enf Action Description: Notice of Violation Issued by the Inspector at the Time of Inspection

Enf Action Notes: Administrative Citation Warning.
Enf Action Division: Riverside City Fire Department

Enf Action Program: HMRRP Enf Action Source: CERS

Coordinates:

Site ID: 410595

Facility Name: Accuturn Corporation

Env Int Type Code: HHWC
Program ID: 10711372
Coord Name: Not reported

Ref Point Type Desc: Center of a facility or station.

Latitude: 33.919900 Longitude: -117.285830

Affiliation:

Affiliation Type Desc: Environmental Contact

Entity Name: Iggy Araujo
Entity Title: Not reported

Affiliation Address: 7189 Old 215 Frontage Rd

Affiliation City: Moreno Valley

Affiliation State: CA

Affiliation Country: Not reported
Affiliation Zip: 92553
Affiliation Phone: Not reported

Affiliation Type Desc: Facility Mailing Address
Entity Name: Mailing Address
Entity Title: Not reported

Affiliation Address: 14150 Grant Street # 101

Affiliation City: Moreno Valley

Affiliation State: CA

Affiliation Country: Not reported
Affiliation Zip: 92553
Affiliation Phone: Not reported

Affiliation Type Desc: Identification Signer Entity Name: Henri Rahmon

Entity Title: Owner

Affiliation Address: Not reported

Affiliation City: Not reported

Affiliation State: Not reported

Affiliation Country: Not reported

Affiliation Zip: Not reported

Affiliation Phone: Not reported

Affiliation Type Desc:

Entity Name:

Iggy Araujo

Entity Title:

Not reported

Affiliation Address:

Not reported

Affiliation City:

Not reported

Not reported

Not reported

Not reported

Direction Distance

Elevation Site Database(s) EPA ID Number

## **ACCUTURN CORPORATION (Continued)**

S123517174

**EDR ID Number** 

Affiliation Country: Not reported
Affiliation Zip: Not reported
Affiliation Phone: (951) 830-3362

Parent Corporation Affiliation Type Desc: Entity Name: Accuturn Corp Entity Title: Not reported Not reported Affiliation Address: Affiliation City: Not reported Affiliation State: Not reported Affiliation Country: Not reported Not reported Affiliation Zip: Affiliation Phone: Not reported

Affiliation Type Desc: **Document Preparer Entity Name:** Henri Rahmon Entity Title: Not reported Affiliation Address: Not reported Affiliation City: Not reported Not reported Affiliation State: Affiliation Country: Not reported Affiliation Zip: Not reported Affiliation Phone: Not reported

Affiliation Type Desc: Property Owner
Entity Name: Iggy Araujo
Entity Title: Not reported

Affiliation Address: 7189 Old 215 Frontage Rd

Affiliation City: Moreno Valley

Affiliation State: CA

Affiliation Country: United States
Affiliation Zip: 92553

Affiliation Phone: (951) 656-6621

Affiliation Type Desc: CUPA District

Entity Name: Riverside Cnty Env Health

Entity Title: Not reported

Affiliation Address: 4065 County Circle Drive, Room 104

Affiliation City: Riverside
Affiliation State: CA
Affiliation Country: Not reporte

Affiliation Country: Not reported Affiliation Zip: 92503

Affiliation Phone: (951) 358-5055

Affiliation Type Desc: Legal Owner Entity Name: Iggy Araujo Entity Title: Not reported

Affiliation Address: 7189 Old 216 Frontage Road

Affiliation City: Moreno Valley

Affiliation State: CA

Affiliation Country: United States
Affiliation Zip: 92553
Affiliation Phone: (951) 830-3362

Direction Distance

Distance EDR ID Number Elevation Site EDR ID Number Database(s) EPA ID Number

D15 RIVERSIDE SHELL CERS HAZ WASTE S113104681
WSW 2646 E ALESSANDRO BLVD CERS TANKS N/A

WSW 2646 E ALESSANDRO BLVD CERS TANKS N/A 1/8-1/4 RIVERSIDE, CA 92508 CERS

0.232 mi.

1227 ft. Site 1 of 4 in cluster D

Relative: CERS HAZ WASTE:

Lower Name: RIVERSIDE SHELL

 Actual:
 Address:
 2646 E ALESSANDRO BLVD

 1534 ft.
 City,State,Zip:
 RIVERSIDE, CA 92508

 Site ID:
 383949

 CERS ID:
 10329445

CERS Description: Hazardous Waste Generator

**CERS TANKS:** 

Name: RIVERSIDE SHELL

Address: 2646 E ALESSANDRO BLVD City, State, Zip: RIVERSIDE, CA 92508

Site ID: 383949 CERS ID: 10329445

CERS Description: Underground Storage Tank

CERS:

Name: RIVERSIDE SHELL

Address: 2646 E ALESSANDRO BLVD City, State, Zip: RIVERSIDE, CA 92508

Site ID: 383949 CERS ID: 10329445

CERS Description: Chemical Storage Facilities

Violations:

Site ID: 383949
Site Name: Riverside Shell
Violation Date: 9/20/2017

Citation: 23 CCR 16 2712 - California Code of Regulations, Title 23, Chapter 16,

Section(s) 2712

Violation Description: Failure to comply with any of the applicable requirements of the

permit issued for the operation of the UST system.

Violation Notes: Returned to compliance on 11/01/2017.
Violation Division: Riverside County Department of Env Health

Violation Program: UST
Violation Source: CERS

Site ID: 383949
Site Name: Riverside Shell
Violation Date: 9/20/2017

Citation: HSC 6.7 25284 - California Health and Safety Code, Chapter 6.7,

Section(s) 25284

Violation Description: Failure to obtain a valid permit to operate from the CUPA.

Violation Notes: Returned to compliance on 11/01/2017.
Violation Division: Riverside County Department of Env Health

Violation Program: UST Violation Source: CERS

Site ID: 383949
Site Name: Riverside Shell
Violation Date: 10/23/2014

Citation: 22 CCR 12 66262.12 - California Code of Regulations, Title 22, Chapter

12, Section(s) 66262.12

Map ID MAP FINDINGS
Direction

Distance

Elevation Site Database(s) EPA ID Number

**RIVERSIDE SHELL (Continued)** 

S113104681

**EDR ID Number** 

Violation Description: Failure to obtain and/or maintain an Active EPA ID.

Violation Notes: Returned to compliance on 09/26/2016.
Violation Division: Riverside County Department of Env Health

Violation Program: HW
Violation Source: CERS

 Site ID:
 383949

 Site Name:
 Riverside Shell

 Violation Date:
 3/14/2013

Citation: HSC 6.95 25504(a) - California Health and Safety Code, Chapter 6.95,

Section(s) 25504(a)

Violation Description: Failure to complete and/or submit hazardous material inventory forms

for all reportable hazardous materials on site.

Violation Notes: Returned to compliance on 04/15/2013.

Violation Division: Riverside City Fire Department

Violation Program: HMRRP Violation Source: CERS

Site ID: 383949

Site Name: Riverside Shell Violation Date: 8/11/2016

Citation: HSC 6.95 25508.1(a)-(f) - California Health and Safety Code, Chapter

6.95, Section(s) 25508.1(a)-(f)

Violation Description: Failure to electronically update business plan within 30 days of any

one of the following events: A 100 percent or more increase in the quantity of a previously disclosed material. Any handling of a previously undisclosed hazardous materials at or above reportable quantities. A change of business address, business ownership, or business name. A substantial change in the handler's operations that

requires modification to any portion of the business plan.

Violation Notes: Returned to compliance on 09/07/2016.

Violation Division: Riverside City Fire Department

Violation Program: HMRRP
Violation Source: CERS

Site ID: 383949
Site Name: Riverside Shell
Violation Date: 8/11/2016

Citation: 19 CCR 6.95 25508(a)(1) - California Code of Regulations, Title 19,

Chapter 6.95, Section(s) 25508(a)(1)

Violation Description: Failure to complete and electronically submit the Business Activities

Page and/or Business Owner Operator Identification Page.

Violation Notes: Returned to compliance on 09/07/2016.

Violation Division: Riverside City Fire Department

Violation Program: HMRRP Violation Source: CERS

 Site ID:
 383949

 Site Name:
 Riverside Shell

 Violation Date:
 9/26/2016

Citation: 40 CFR 1 265.31 - U.S. Code of Federal Regulations, Title 40, Chapter

1, Section(s) 265.31

Violation Description: Failure to maintain and operate the facility to minimize the

possibility of a fire, explosion, or any unplanned sudden or

non-sudden release of hazardous waste or hazardous waste constituents to air, soil, or surface water which could threaten human health or

the environment.

Map ID MAP FINDINGS
Direction

Distance EDR ID Number Elevation Site EDR ID Number Database(s) EPA ID Number

**RIVERSIDE SHELL (Continued)** 

S113104681

Violation Notes: Returned to compliance on 11/01/2016.

Violation Division: Riverside County Department of Env Health

Violation Program: HW
Violation Source: CERS

 Site ID:
 383949

 Site Name:
 Riverside Shell

 Violation Date:
 11/20/2019

Citation: 23 CCR 16 2712(b)(1)(G) - California Code of Regulations, Title 23,

Chapter 16, Section(s) 2712(b)(1)(G)

Violation Description: Failure to comply with one or more of the following overfill

prevention equipment requirements: Alert the transfer operator when the tank is 90 percent full by restricting the flow into the tank or triggering an audible and visual alarm; or Restrict delivery of flow to the tank at least 30 minutes before the tank overfills, provided the restriction occurs when the tank is filled to no more than 95 percent of capacity; and activate an audible alarm at least five minutes before the tank overfills; or Provide positive shut-off of flow to the tank when the tank is filled to no more than 95 percent of capacity; or Provide positive shut-off of flow to the tank so that none of the fittings located on the top of the tank are exposed to product due to overfilling. Install/retrofit overfill prevention

product due to overfilling. Install/retrofit overfill prevention equipment that does not use flow restrictors on vent piping to meet overfill prevention equipment requirements when the overfill prevention equipment is installed, repaired, or replaced on and after October 1,- 2018. For USTs installed before October 1, 2018, perform an inspection by October 13, 2018 and every 36 months thereafter. For USTs installed on and after October-1,- 2018, perform an inspection at installation and every 36 months thereafter. Inspected within 30 days after a repair to the overfill prevention equipment. Inspected using an applicable manufacturer guidelines, industry codes, engineering standards, or a method approved by a professional engineer. Inspected by a certified UST service technician. Maintain records of overfill prevention equipment inspection for 36 months.

Violation Notes: Please see violation comments on the separate notice of violation left

on site dated 11/20/2019.

Violation Division: Riverside County Department of Env Health

Violation Program: UST Violation Source: CERS

 Site ID:
 383949

 Site Name:
 Riverside Shell

 Violation Date:
 9/20/2017

 Citation:
 Un-Specified

Violation Description: Hazardous Waste Generator Program - Administration/Documentation -

General Local Ordinance

Violation Notes: Returned to compliance on 11/01/2017.
Violation Division: Riverside County Department of Env Health

Violation Program: HW
Violation Source: CERS

 Site ID:
 383949

 Site Name:
 Riverside Shell

 Violation Date:
 1/31/2019

Citation: HSC 6.95 25508(a)(1) - California Health and Safety Code, Chapter

6.95, Section(s) 25508(a)(1)

Violation Description: Failure to establish and electronically submit an adequate emergency

Direction Distance

**EDR ID Number** Elevation Site **EPA ID Number** Database(s)

**RIVERSIDE SHELL (Continued)** 

S113104681

response plan and procedures for a release or threatened release of a

hazardous material.

Violation Notes: Returned to compliance on 03/15/2019. No Emergency Response Plan and

Procedures have been completed/submitted. Use the emergency response plan template provided. Complete the requirement and submit the new

template in CERS.

Violation Division: Riverside City Fire Department

Violation Program: **HMRRP** Violation Source: **CERS** 

Site ID: 383949 Riverside Shell Site Name: Violation Date: 3/14/2013

19 CCR 4 2729.5 - California Code of Regulations, Title 19, Chapter 4, Citation:

Section(s) 2729.5

Violation Description: Failure to submit inventory reports (Activities, Owner/Operator,

Hazardous Materials Descriptions and Map pages, if required.

Documentation must be resubmitted (for facilities which exceed EPCRA thresholds) or re-certified (for facilities which do not exceed EPCRA

thresholds) by March 1.

Violation Notes: Returned to compliance on 04/15/2013.

Violation Division: Riverside City Fire Department

**HMRRP** Violation Program: Violation Source: **CERS** 

Site ID: 383949 Site Name: Riverside Shell Violation Date: 3/14/2013

Citation: HSC 6.95 25504(b) - California Health and Safety Code, Chapter 6.95,

Section(s) 25504(b)

Failure to include adequate emergency response procedures in the Violation Description:

business plan for a release or threatened release.

Violation Notes: Returned to compliance on 04/15/2013.

Violation Division: Riverside City Fire Department

**HMRRP** Violation Program: Violation Source: **CERS** 

Site ID: 383949 Site Name: Riverside Shell Violation Date: 9/26/2016

Citation: 23 CCR 6.7 25284, 25286 - California Code of Regulations, Title 23,

Chapter 6.7, Section(s) 25284, 25286

Violation Description: Failure to submit a complete and accurate application for a permit to

> operate a UST, or for renewal of the permit. Returned to compliance on 11/01/2016.

Violation Notes: Violation Division: Riverside County Department of Env Health Violation Program: UST

**CERS** 

Site ID: 383949 Site Name: Riverside Shell Violation Date: 9/25/2015

Violation Source:

23 CCR 16 2711(a)(8) - California Code of Regulations, Title 23, Citation:

Chapter 16, Section(s) 2711(a)(8)

Violation Description: Failure to submit, obtain approval, or maintain a complete/accurate

plot plan.

Violation Notes: Returned to compliance on 11/01/2016. Map ID MAP FINDINGS
Direction

Distance

Elevation Site Database(s) EPA ID Number

**RIVERSIDE SHELL (Continued)** 

S113104681

**EDR ID Number** 

Violation Division: Riverside County Department of Env Health

Violation Program: UST Violation Source: CERS

Site ID: 383949
Site Name: Riverside Shell
Violation Date: 9/26/2016

Citation: HSC 6.7 25290.1(c)(3), 25290.2(c)(3) - California Health and Safety

Code, Chapter 6.7, Section(s) 25290.1(c)(3), 25290.2(c)(3)

Violation Description: Failure to keep water out of the secondary containment of UST systems

installed on or after July 1, 2003 and before July 1, 2004, or on or

after July 1, 2004.

Violation Notes: Returned to compliance on 11/01/2016.
Violation Division: Riverside County Department of Env Health

Violation Program: UST Violation Source: CERS

Site ID: 383949

Site Name: Riverside Shell Violation Date: 8/11/2016 Citation: Un-Specified

Violation Description: Business Plan Program - Release/Leaks/Spills - General Local Ordinance

Violation Notes: Returned to compliance on 09/07/2016. Provide PPE's for Spill kit.

Violation Division: Riverside City Fire Department

Violation Program: HMRRP
Violation Source: CERS

 Site ID:
 383949

 Site Name:
 Riverside Shell

 Violation Date:
 9/25/2015

Citation: HSC 6.7 25291 - California Health and Safety Code, Chapter 6.7,

Section(s) 25291

Violation Description: Failure to maintain under-dispenser containment, sumps, and/or other

secondary containment in good condition and/or free of debris/liquid.

Violation Notes: Returned to compliance on 11/01/2016.
Violation Division: Riverside County Department of Env Health

Violation Program: UST Violation Source: CERS

Site ID:383949Site Name:Riverside ShellViolation Date:9/26/2016

Citation: 40 CFR 1 265.35 - U.S. Code of Federal Regulations, Title 40, Chapter

1, Section(s) 265.35

Violation Description: Failure to maintain aisle space to allow the unobstructed movement of

personnel, fire protection equipment, spill control equipment, and decontamination equipment to any area of facility operation in an emergency, unless aisle space is not needed for any of these purposes.

Violation Notes: Returned to compliance on 11/01/2016.
Violation Division: Riverside County Department of Env Health

Violation Program: HW
Violation Source: CERS

 Site ID:
 383949

 Site Name:
 Riverside Shell

 Violation Date:
 9/25/2015

Citation: 23 CCR 16 2712(i) - California Code of Regulations, Title 23, Chapter

MAP FINDINGS Map ID Direction

Distance

**EDR ID Number** Elevation Site **EPA ID Number** Database(s)

**RIVERSIDE SHELL (Continued)** 

S113104681

16, Section(s) 2712(i)

Failure to maintain on site an approved monitoring plan. Violation Description:

Returned to compliance on 11/01/2016. Violation Notes: Riverside County Department of Env Health Violation Division:

Violation Program: UST **CERS** Violation Source:

Site ID: 383949 Site Name: Riverside Shell Violation Date: 9/20/2017

23 CCR 16 2712(i) - California Code of Regulations, Title 23, Chapter Citation:

16, Section(s) 2712(i)

Violation Description: Failure to retain a copy of the permit to operate at the facility.

Violation Notes: Returned to compliance on 11/01/2017. Violation Division: Riverside County Department of Env Health

Violation Program: UST Violation Source: **CERS** 

Site ID: 383949 Site Name: Riverside Shell Violation Date: 6/7/2016

Citation: HSC 6.95 25508.2 - California Health and Safety Code, Chapter 6.95,

Section(s) 25508.2

Violation Description: Failure to annually review and electronically certify that the

business plan is complete and accurate on or before the annual due

date.

Violation Notes: Returned to compliance on 08/05/2016. Violation Division: Riverside City Fire Department

Violation Program: **HMRRP** Violation Source: **CERS** 

Site ID: 383949 Site Name: Riverside Shell Violation Date: 3/14/2013

HSC 6.95 25505(a) - California Health and Safety Code, Chapter 6.95, Citation:

Section(s) 25505(a)

Owner/Operator failed to complete and/or submit a Hazardous Materials Violation Description:

Business Plan when storing hazardous materials at or above the

thresholds quantities of 55 gallons/500 lbs/200 cubic feet.

Violation Notes: Returned to compliance on 04/15/2013.

Riverside City Fire Department Violation Division:

**HMRRP** Violation Program: Violation Source: **CERS** 

383949 Site ID: Site Name: Riverside Shell Violation Date: 3/23/2016

Citation: HSC 6.95 25508.2 - California Health and Safety Code, Chapter 6.95,

Section(s) 25508.2

Failure to annually review and electronically certify that the Violation Description:

business plan is complete, accurate, and up-to-date.

Violation Notes: Returned to compliance on 08/05/2016. Violation Division: Riverside City Fire Department

Violation Program: **HMRRP** Violation Source: **CERS** 

Site ID: 383949 Map ID MAP FINDINGS
Direction

Distance Elevation Site EDR ID Number

Database(s) EPA ID Number

RIVERSIDE SHELL (Continued) S113104681

Site Name: Riverside Shell Violation Date: 8/11/2016

Citation: HSC 6.95 25508(a)(1) - California Health and Safety Code, Chapter

6.95, Section(s) 25508(a)(1)

Violation Description: Failure to complete and electronically submit a site map with all

required content.

Violation Notes: Returned to compliance on 09/07/2016.
Violation Division: Riverside City Fire Department

Violation Program: HMRRP
Violation Source: CERS

 Site ID:
 383949

 Site Name:
 Riverside Shell

 Violation Date:
 3/14/2013

Citation: 19 CCR 4 2729.2(a)(1) - California Code of Regulations, Title 19,

Chapter 4, Section(s) 2729.2(a)(1)

Violation Description: Owner/Operator failed to complete and/or submit the Business

Activities Page and/or Business Owner Operator Identification Page.

Violation Notes: Returned to compliance on 04/15/2013.

Violation Division: Riverside City Fire Department

Violation Program: HMRRP Violation Source: CERS

 Site ID:
 383949

 Site Name:
 Riverside Shell

 Violation Date:
 8/11/2016

Citation: HSC 6.95 25508(a)(1) - California Health and Safety Code, Chapter

6.95, Section(s) 25508(a)(1)

Violation Description: Failure to establish and electronically submit an adequate emergency

response plan and procedures for a release or threatened release of a

hazardous material.

Violation Notes: Returned to compliance on 09/07/2016.

Violation Division: Riverside City Fire Department

Violation Program: HMRRP Violation Source: CERS

 Site ID:
 383949

 Site Name:
 Riverside Shell

 Violation Date:
 9/20/2017

Citation: 40 CFR 1 265.33 - U.S. Code of Federal Regulations, Title 40, Chapter

1, Section(s) 265.33

Violation Description: Failure to test and maintain as necessary all facility communications

or alarm systems, fire protection equipment, spill control equipment, and decontamination equipment to assure its proper operation in time

of emergency.

Violation Notes: Returned to compliance on 02/21/2018.

Violation Division: Riverside County Department of Env Health

Violation Program: HW
Violation Source: CERS

Site ID: 383949
Site Name: Riverside Shell
Violation Date: 3/14/2013

Citation: HSC 6.95 25503.5(a) - California Health and Safety Code, Chapter 6.95,

Section(s) 25503.5(a)

Violation Description: Owner/Operator failed to establish and implement a Hazardous Materials

Business Plan when storing hazardous materials at or above the

Direction Distance

Elevation Site Database(s) EPA ID Number

## **RIVERSIDE SHELL (Continued)**

S113104681

**EDR ID Number** 

thresholds quantities of 55 gallons/500 lbs/200 cubic feet.

Violation Notes: Returned to compliance on 04/15/2013.

Violation Division: Riverside City Fire Department

Violation Program: HMRRP
Violation Source: CERS

 Site ID:
 383949

 Site Name:
 Riverside Shell

 Violation Date:
 9/20/2017

Citation: 22 CCR 12 66262.12 - California Code of Regulations, Title 22, Chapter

12, Section(s) 66262.12

Violation Description: Failure to obtain an Identification Number prior to treating, storing,

disposing of, transporting or offering for transportation any

hazardous waste.

Violation Notes: Returned to compliance on 02/22/2018.
Violation Division: Riverside County Department of Env Health

Violation Program: HW
Violation Source: CERS

Site ID: 383949
Site Name: Riverside Shell
Violation Date: 9/26/2016

Citation: 40 CFR 1 265.173 - U.S. Code of Federal Regulations, Title 40, Chapter

1, Section(s) 265.173

Violation Description: Failure to meet the following container management requirements: (a) A

container holding hazardous waste must always be closed during storage, except when it is necessary to add or remove waste. (b) A container holding hazardous waste must not be opened, handled, or stored in a manner which may rupture the container or cause it to

leak.

Violation Notes: Returned to compliance on 11/01/2016.

Violation Division: Riverside County Department of Env Health

Violation Program: HW
Violation Source: CERS

Site ID: 383949
Site Name: Riverside Shell
Violation Date: 9/20/2017

Citation: HSC 6.7 25284.2 - California Health and Safety Code, Chapter 6.7,

Section(s) 25284.2

Violation Description: Failure to test the spill bucket annually.
Violation Notes: Returned to compliance on 11/01/2017.
Violation Division: Riverside County Department of Env Health

Violation Program: UST Violation Source: CERS

Site ID: 383949
Site Name: Riverside Shell
Violation Date: 9/26/2016

Citation: 23 CCR 16 2636(f)(1) - California Code of Regulations, Title 23,

Chapter 16, Section(s) 2636(f)(1)

Violation Description: Failure of the double-walled pressurized piping to be continuously

monitored with a system that activates an audible and visual alarm or

stops flow at the dispenser when a leak is detected.

Violation Notes: Returned to compliance on 11/01/2016.
Violation Division: Riverside County Department of Env Health

Violation Program: UST

Direction Distance

Elevation Site Database(s) EPA ID Number

RIVERSIDE SHELL (Continued)

S113104681

**EDR ID Number** 

Violation Source: CERS

Site ID: 383949
Site Name: Riverside Shell
Violation Date: 10/23/2014

Citation: HSC 6.11 25404.1 - California Health and Safety Code, Chapter 6.11,

Section(s) 25404.1

Violation Description: Failure to obtain and/or maintain an active hazardous waste generator

permit.

Violation Notes: Returned to compliance on 09/26/2016.
Violation Division: Riverside County Department of Env Health

Violation Program: HW
Violation Source: CERS

 Site ID:
 383949

 Site Name:
 Riverside Shell

 Violation Date:
 10/23/2014

Citation: 40 CFR 1 262.34(d)(5)(iii) - U.S. Code of Federal Regulations, Title

40, Chapter 1, Section(s) 262.34(d)(5)(iii)

Violation Description: Failure to ensure employees are familiar with the handling and

compliance of hazardous waste regulations and emergency response.

Violation Notes: Returned to compliance on 09/26/2016.
Violation Division: Riverside County Department of Env Health
Violation Program: HW

Violation Source: CERS

Site ID: 383949
Site Name: Riverside Shell
Violation Date: 9/26/2016

Citation: 40 CFR 1 265.171 - U.S. Code of Federal Regulations, Title 40, Chapter

1, Section(s) 265.171

Violation Description: Failure to accumulate hazardous waste in a container that is in good

condition.

Violation Notes: Returned to compliance on 11/01/2016.

Violation Division: Riverside County Department of Env Health

Violation Program: HW
Violation Source: CERS

Site ID: 383949
Site Name: Riverside Shell
Violation Date: 3/14/2013

Citation: HSC 6.95 25504(c) - California Health and Safety Code, Chapter 6.95,

Section(s) 25504(c)

Violation Description: Failure to include provisions in the business plan to ensure that

appropriate personnel receive initial and annual training.

Violation Notes: Returned to compliance on 04/15/2013.

Violation Division: Riverside City Fire Department

Violation Program: HMRRP Violation Source: CERS

Site ID: 383949
Site Name: Riverside Shell
Violation Date: 9/26/2016

Citation: 23 CCR 16 2632(d)(1)(C), 2641(h), 2711(a)(8) - California Code of

Regulations, Title 23, Chapter 16, Section(s) 2632(d)(1)(C), 2641(h),

2711(a)(8)

Violation Description: Failure to submit or update a plot plan.

Map ID MAP FINDINGS
Direction

Distance
Elevation Site

EDR ID Number Database(s) EPA ID Number

**RIVERSIDE SHELL (Continued)** 

S113104681

Violation Notes: Returned to compliance on 11/01/2016.
Violation Division: Riverside County Department of Env Health

Violation Program: UST Violation Source: CERS

 Site ID:
 383949

 Site Name:
 Riverside Shell

 Violation Date:
 1/31/2019

Citation: HSC 6.95 25508.2 - California Health and Safety Code, Chapter 6.95,

Section(s) 25508.2

Violation Description: Failure to annually review and electronically certify that the

business plan is complete and accurate on or before the annual due

date.

Violation Notes: Returned to compliance on 03/15/2019. The required annual

review/re-certification has not been completed. Complete the required review annually at following link:https:// cers.calepa.ca.gov Hazard categories need to be selected. Use MSOS or Safety Data Sheets to

ensure proper selections.

Violation Division: Riverside City Fire Department

Violation Program: HMRRP
Violation Source: CERS

Site ID: 383949
Site Name: Riverside Shell
Violation Date: 9/26/2016

Citation: HSC 6.5 25123.3(h)(1)(c) - California Health and Safety Code, Chapter

6.5, Section(s) 25123.3(h)(1)(c)

Violation Description: Failure to send hazardous waste offsite for treatment, storage, or

disposal of acute/extremely hazardous waste after the first 1-kilogram

threshold amount was accumulated within a 90 day period.

Violation Notes: Returned to compliance on 11/01/2016.
Violation Division: Riverside County Department of Env Health

Violation Program: HW
Violation Source: CERS

 Site ID:
 383949

 Site Name:
 Riverside Shell

 Violation Date:
 3/14/2013

Citation: 19 CCR 4 2729.2(a)(3) - California Code of Regulations, Title 19,

Chapter 4, Section(s) 2729.2(a)(3)

Violation Description: Failure to complete and/or submit an annotated site map if required by

CUPA.

Violation Notes: Returned to compliance on 04/15/2013.

Violation Division: Riverside City Fire Department

Violation Program: HMRRP Violation Source: CERS

Site ID: 383949
Site Name: Riverside Shell
Violation Date: 1/31/2019
Citation: Un-Specified

Violation Description: Business Plan Program - Administration/Documentation - General Local

Ordinance

Violation Notes: Returned to compliance on 03/06/2019. No NFPA 704 is posted. Provide

the required NFPA 704 signage in the following locations: front of

business

Violation Division: Riverside City Fire Department

Direction Distance

Elevation Site Database(s) EPA ID Number

RIVERSIDE SHELL (Continued)

S113104681

**EDR ID Number** 

Violation Program: HMRRP Violation Source: CERS

Site ID: 383949
Site Name: Riverside Shell
Violation Date: 9/26/2016

Citation: 23 CCR 16 2632(c)(2)(B), 2634(d)(1)(a), 2636(f)(1) - California Code

of Regulations, Title 23, Chapter 16, Section(s) 2632(c)(2)(B),

2634(d)(1)(a), 2636(f)(1)

Violation Description: Failure of the leak detection equipment to have an audible and visual

alarm as required.

Violation Notes: Returned to compliance on 11/01/2016.
Violation Division: Riverside County Department of Env Health

Violation Program: UST Violation Source: CERS

 Site ID:
 383949

 Site Name:
 Riverside Shell

 Violation Date:
 9/26/2016

Citation: 23 CCR 16 2712(i) - California Code of Regulations, Title 23, Chapter

16, Section(s) 2712(i)

Violation Description: Failure to have a UST Monitoring Plan available on site.

Violation Notes: Returned to compliance on 11/01/2016.
Violation Division: Riverside County Department of Env Health

Violation Program: UST
Violation Source: CERS

 Site ID:
 383949

 Site Name:
 Riverside Shell

 Violation Date:
 3/14/2013

Citation: HSC 6.95 25504(c) - California Health and Safety Code, Chapter 6.95,

Section(s) 25504(c)

Violation Description: Failure to include an adequate training program in the business plan,

which is reasonable and appropriate for the size of the business and

the nature of the hazardous material handled.

Violation Notes: Returned to compliance on 04/15/2013.

Violation Division: Riverside City Fire Department

Violation Program: HMRRP Violation Source: CERS

Site ID: 383949
Site Name: Riverside Shell
Violation Date: 1/31/2019
Citation: Un-Specified

Violation Description: Business Plan Program - Administration/Documentation - General Local

Ordinance

Violation Notes: Returned to compliance on 03/15/2019. Current permit issued/posted.

[RMC 9.48.140] No current permit was posted. The permit posted was not the current permit and dated 11/30/18. Obtain the current permit and

post in a conspicuous location

Violation Division: Riverside City Fire Department

Violation Program: HMRRP
Violation Source: CERS

Site ID: 383949
Site Name: Riverside Shell
Violation Date: 1/31/2019

Direction Distance

Elevation Site **EPA ID Number** Database(s)

**RIVERSIDE SHELL (Continued)** 

S113104681

**EDR ID Number** 

Citation: HSC 6.95 25508(a)(1) - California Health and Safety Code, Chapter

6.95, Section(s) 25508(a)(1)

Violation Description: Failure to complete and electronically submit a site map with all

required content.

Violation Notes: Returned to compliance on 03/15/2019. No site map

> completed/submitted/or site map submitted has missing components. Update map and upload into CERS and add/change/correct the following items: Storm and sewer drains, loading area and evacuation area.

Violation Division: Riverside City Fire Department

Violation Program: **HMRRP CERS** Violation Source:

Site ID: 383949 Site Name: Riverside Shell Violation Date: 3/14/2013

Citation: HSC 6.95 25510 - California Health and Safety Code, Chapter 6.95,

Section(s) 25510

Violation Description: Failure to update hazardous material inventory within 30 days when one

> of the following occurs: A 100 percent or more increase in the quantity of a previously disclosed material. Any handling of a previously undisclosed hazardous materials A change of business

address, business ownership, or business name.

Returned to compliance on 04/15/2013. Violation Notes:

Violation Division: Riverside City Fire Department

Violation Program: **HMRRP** Violation Source: **CERS** 

Site ID: 383949 Site Name: Riverside Shell Violation Date: 9/26/2016

23 CCR 16 2712 - California Code of Regulations, Title 23, Chapter 16, Citation:

Section(s) 2712

Violation Description: Failure to comply with any of the applicable requirements of the

permit issued for the operation of the UST system.

Violation Notes: Returned to compliance on 11/01/2016. Riverside County Department of Env Health Violation Division: UST Violation Program:

Violation Source: **CERS** 

Site ID: 383949 Site Name: Riverside Shell Violation Date: 9/26/2016

Citation: 40 CFR 1 265.174 - U.S. Code of Federal Regulations, Title 40, Chapter

1, Section(s) 265.174

Failure to inspect hazardous waste storage areas at least weekly and Violation Description:

look for leaking and deteriorating containers. Returned to compliance on 11/01/2016.

Violation Notes: Violation Division: Riverside County Department of Env Health Violation Program: HW

**CERS** Violation Source: Site ID: 383949

Site Name: Riverside Shell Violation Date: 3/4/2020

Citation: 23 CCR 16 2712(b)(1)(G) - California Code of Regulations, Title 23,

Chapter 16. Section(s) 2712(b)(1)(G)

Violation Description: Failure to comply with one or more of the following overfill Map ID MAP FINDINGS
Direction

Distance Elevation

on Site Database(s) EPA ID Number

# RIVERSIDE SHELL (Continued)

S113104681

**EDR ID Number** 

prevention equipment requirements: Alert the transfer operator when the tank is 90 percent full by restricting the flow into the tank or triggering an audible and visual alarm; or Restrict delivery of flow to the tank at least 30 minutes before the tank overfills, provided the restriction occurs when the tank is filled to no more than 95 percent of capacity; and activate an audible alarm at least five minutes before the tank overfills; or Provide positive shut-off of flow to the tank when the tank is filled to no more than 95 percent of capacity; or Provide positive shut-off of flow to the tank so that none of the fittings located on the top of the tank are exposed to product due to overfilling. Install/retrofit overfill prevention equipment that does not use flow restrictors on vent piping to meet overfill prevention equipment requirements when the overfill prevention equipment is installed, repaired, or replaced on and after October 1,- 2018. For USTs installed before October 1, 2018, perform an inspection by October 13, 2018 and every 36 months thereafter. For USTs installed on and after October- 1,- 2018, perform an inspection at installation and every 36 months thereafter. Inspected within 30 days after a repair to the overfill prevention equipment. Inspected using an applicable manufacturer guidelines, industry codes, engineering standards, or a method approved by a professional engineer. Inspected by a certified UST service technician. Maintain records of overfill prevention equipment inspection for 36 months.

Violation Notes: Not reported

Violation Division: Riverside County Department of Env Health

Violation Program: UST Violation Source: CERS

Site ID: 383949
Site Name: Riverside Shell
Violation Date: 9/26/2016

Citation: 22 CCR 12 66262.34(f) - California Code of Regulations, Title 22,

Chapter 12, Section(s) 66262.34(f)

Violation Description: Failure to properly label hazardous waste accumulation containers and

portable tanks with the following requirements: "Hazardous Waste", name and address of the generator, physical and chemical

characteristics of the Hazardous Waste, and starting accumulation

date.

Violation Notes: Returned to compliance on 11/01/2016.
Violation Division: Riverside County Department of Env Health

Violation Program: HW
Violation Source: CERS

 Site ID:
 383949

 Site Name:
 Riverside Shell

 Violation Date:
 9/26/2016

Citation: 22 CCR 12 66262.34(d) - California Code of Regulations, Title 22,

Chapter 12, Section(s) 66262.34(d)

Violation Description: Failure to send hazardous waste offsite for treatment, storage, or

disposal within 180 days (or 270 days if waste is transported over 200 miles) for a generator who generates less than 1000 kilogram per month

if all of the following conditions are met: (1) The quantity of

hazardous waste accumulated onsite never exceeds 6,000 kilograms. (2) The generator complies with the requirements of 40 Code of Federal Regulations section 262.34(d), (e) and (f). (3) The generator does not hold acutely hazardous waste or extremely hazardous waste in an amount

greater than one kilogram for more than 90 days.

Direction Distance

Elevation Site Database(s) EPA ID Number

RIVERSIDE SHELL (Continued)

S113104681

**EDR ID Number** 

Violation Notes: Returned to compliance on 11/01/2016.
Violation Division: Riverside County Department of Env Health

Violation Program: HW
Violation Source: CERS

Evaluation:

Eval General Type: Compliance Evaluation Inspection

Eval Date: 09-20-2017

Violations Found: Yes

Eval Type: Routine done by local agency

Eval Notes: Not reported

Eval Division: Riverside County Department of Env Health

Eval Program: UST Eval Source: CERS

Eval General Type: Compliance Evaluation Inspection

Eval Date: 09-26-2016 Violations Found: Yes

Eval Type: Routine done by local agency

Eval Notes: Not reported

Eval Division: Riverside County Department of Env Health

Eval Program: UST Eval Source: CERS

Eval General Type: Compliance Evaluation Inspection

Eval Date: 10-07-2014

Violations Found: No

Eval Type: Routine done by local agency

Eval Notes: New Owner at 2646 E. Alessandro Blvd.
Eval Division: Riverside County Department of Env Health

Eval Program: UST Eval Source: CERS

Eval General Type: Other/Unknown
Eval Date: 11-20-2019

Violations Found: Yes

Eval Type: Other, not routine, done by local agency

Eval Notes: Paperwork verification only. Annual monitoring certification and UST

inspection took place on September 24, 2019.

Eval Division: Riverside County Department of Env Health

Eval Program: UST Eval Source: CERS

Eval General Type: Compliance Evaluation Inspection

Eval Date: 01-31-2019 Violations Found: Yes

Eval Type: Routine done by local agency

Eval Notes: Not reported

Eval Division: Riverside City Fire Department

Eval Program: HMRRP Eval Source: CERS

Eval General Type: Other/Unknown
Eval Date: 03-02-2020
Violations Found: Yes

Eval Type: Other, not routine, done by local agency

Eval Notes: Not reported

Direction Distance

Elevation Site Database(s) EPA ID Number

**RIVERSIDE SHELL (Continued)** 

S113104681

**EDR ID Number** 

Eval Division: Riverside County Department of Env Health

Eval Program: UST Eval Source: CERS

Eval General Type: Other/Unknown
Eval Date: 03-23-2016
Violations Found: Yes

Eval Type: Other, not routine, done by local agency

Eval Notes: Not reported

Eval Division: Riverside City Fire Department

Eval Program: HMRRP Eval Source: CERS

Eval General Type: Other/Unknown Eval Date: 06-07-2016

Violations Found: Yes

Eval Type: Other, not routine, done by local agency

Eval Notes: Not reported

Eval Division: Riverside City Fire Department

Eval Program: HMRRP Eval Source: CERS

Eval General Type: Other/Unknown Eval Date: 09-05-2017

Violations Found: No

Eval Type: Other, not routine, done by local agency
Eval Notes: Deliquent HWG permit fee NOV issued.
Eval Division: Riverside County Department of Env Health

Eval Program: HW
Eval Source: CERS

Eval General Type: Other/Unknown Eval Date: 09-05-2017

Violations Found: No

Eval Type: Other, not routine, done by local agency
Eval Notes: Deliquent UST permit fee NOV issued.
Eval Division: Riverside County Department of Env Health

Eval Program: UST Eval Source: CERS

Eval General Type: Compliance Evaluation Inspection

Eval Date: 09-20-2017 Violations Found: Yes

Eval Type: Routine done by local agency

Eval Notes: Not reported

Eval Division: Riverside County Department of Env Health

Eval Program: HW
Eval Source: CERS

Eval General Type: Compliance Evaluation Inspection

Eval Date: 09-25-2015 Violations Found: Yes

Eval Type: Routine done by local agency

Eval Notes: UST Insp.

Eval Division: Riverside County Department of Env Health

Eval Program: UST
Eval Source: CERS

Direction Distance

**EDR ID Number** Elevation Site Database(s) **EPA ID Number** 

#### **RIVERSIDE SHELL (Continued)**

S113104681

Eval General Type: Other/Unknown 12-18-2019 Eval Date:

Violations Found: No

Other, not routine, done by local agency Eval Type:

**Eval Notes:** Not reported

**Eval Division:** Riverside County Department of Env Health

Eval Program: UST Eval Source: **CERS** 

Eval General Type: Compliance Evaluation Inspection

Eval Date: 03-14-2013 Violations Found: Yes

Eval Type: Routine done by local agency

**Eval Notes:** Not reported

**Eval Division:** Riverside City Fire Department

Eval Program: **HMRRP** Eval Source: **CERS** 

Eval General Type: Compliance Evaluation Inspection

09-24-2019 Eval Date:

Violations Found: No

Eval Type: Routine done by local agency

**Eval Notes:** UST Change of Ownership. Monitoring Cert at Riverside Shell 2646 E

Alessandro Blvd 9508

Eval Division: Riverside County Department of Env Health

Eval Program: UST Eval Source: **CERS** 

Other/Unknown Eval General Type: Eval Date: 11-19-2015

Violations Found: No

Eval Type: Other, not routine, done by local agency

**Eval Notes:** Reviewed UST Insp. Report Onsite w/ Owner & Obtained Signature

**Eval Division:** Riverside County Department of Env Health

**Eval Program:** UST **CERS Eval Source:** 

Eval General Type: Other/Unknown Eval Date: 12-18-2019

Violations Found: No

Eval Type: Other, not routine, done by local agency Eval Notes: NOV dropped off wrong facility in the am **Eval Division:** Riverside County Department of Env Health

Eval Program: UST Eval Source: **CERS** 

Eval General Type: Compliance Evaluation Inspection

Eval Date: 01-29-2015

Violations Found: No

Eval Type: Routine done by local agency

**Eval Notes:** Not reported

**Eval Division:** Riverside City Fire Department

**HMRRP** Eval Program: **Eval Source: CERS** 

Eval General Type: Other/Unknown Eval Date: 02-21-2018

Direction Distance

Elevation Site Database(s) EPA ID Number

**RIVERSIDE SHELL (Continued)** 

S113104681

**EDR ID Number** 

Violations Found: No

Eval Type: Other, not routine, done by local agency

Eval Notes: HW generator follow up

Eval Division: Riverside County Department of Env Health

Eval Program: HW
Eval Source: CERS

Eval General Type: Compliance Evaluation Inspection

Eval Date: 05-06-2020

Violations Found: No

Eval Type: Routine done by local agency

Eval Notes: SQG

Eval Division: Riverside County Department of Env Health

Eval Program: HW
Eval Source: CERS

Eval General Type: Other/Unknown Eval Date: 07-22-2013

Violations Found: No

Eval Type: Other, not routine, done by local agency

Eval Notes: UST Reinsp.

Eval Division: Riverside County Department of Env Health

Eval Program: UST Eval Source: CERS

Eval General Type: Compliance Evaluation Inspection

Eval Date: 08-11-2016 Violations Found: Yes

Eval Type: Routine done by local agency

Eval Notes: Not reported

Eval Division: Riverside City Fire Department

Eval Program: HMRRP Eval Source: CERS

Eval General Type: Compliance Evaluation Inspection

Eval Date: 09-19-2018

Violations Found: No

Eval Type: Routine done by local agency

Eval Notes: Not reported

Eval Division: Riverside County Department of Env Health

Eval Program: UST Eval Source: CERS

Eval General Type: Compliance Evaluation Inspection

Eval Date: 09-26-2016

Violations Found: Yes

Eval Type: Routine done by local agency

Eval Notes: Not reported

Eval Division: Riverside County Department of Env Health

Eval Program: HW
Eval Source: CERS

Eval General Type: Other/Unknown Eval Date: 010-23-2014

Violations Found: No

Eval Type: Other, not routine, done by local agency

Eval Notes: Reviewed UST Insp. Report w/ Owner & got Signature.

Direction Distance

**EDR ID Number** Elevation Site Database(s) **EPA ID Number** 

**RIVERSIDE SHELL (Continued)** 

S113104681

**Eval Division:** Riverside County Department of Env Health

Eval Program: UST Eval Source: **CERS** 

Eval General Type: Compliance Evaluation Inspection

10-23-2014 **Eval Date:** Violations Found: Yes

Eval Type: Routine done by local agency Eval Notes: Haz. Waste Gen. Insp.

**Eval Division:** Riverside County Department of Env Health

Eval Program: HW **Eval Source: CERS** 

**Enforcement Action:** 

Site ID: 383949 Riverside Shell Site Name:

2646 E ALESSANDRO BLVD Site Address:

Site City: **RIVERSIDE** Site Zip: 92508 Enf Action Date: 01-31-2019

Notice of Violation (Unified Program) Enf Action Type:

Enf Action Description: Notice of Violation Issued by the Inspector at the Time of Inspection

Enf Action Notes: WARNING - POSTED PERMIT REQUIRED, OPERATING W/O A PERMIT AND PAST DUE

FEES.

Enf Action Division: Riverside City Fire Department

Enf Action Program: **UNSPEC** Enf Action Source: **CERS** 

Site ID: 383949 Site Name: Riverside Shell

Site Address: 2646 E ALESSANDRO BLVD

Site City: **RIVERSIDE** Site Zip: 92508 Enf Action Date: 03-06-2019

Enf Action Type: Notice of Violation (Unified Program)

Enf Action Description: Notice of Violation Issued by the Inspector at the Time of Inspection Enf Action Notes: Fines/Penalties Assessed: \$100.00. 1ST - NEW/ANNUAL UPDATE,

CONTENT/COMPLETE BEP, PERMIT REQUIRED, OPERATING W/O PERMIT.

Enf Action Division: Riverside City Fire Department

UNSPEC Enf Action Program: **CERS** Enf Action Source:

Site ID: 383949 Site Name: Riverside Shell

Site Address: 2646 E ALESSANDRO BLVD

**RIVERSIDE** Site City: Site Zip: 92508 Enf Action Date: 03-14-2013

Notice of Violation (Unified Program) Enf Action Type:

Enf Action Description: Notice of Violation Issued by the Inspector at the Time of Inspection

Enf Action Notes: Not reported

Enf Action Division: Riverside City Fire Department

**HMRRP** Enf Action Program: Enf Action Source: **CERS** 

Site ID: 383949 Site Name: Riverside Shell

Direction Distance

Elevation Site Database(s) EPA ID Number

RIVERSIDE SHELL (Continued)

S113104681

**EDR ID Number** 

Site Address: 2646 E ALESSANDRO BLVD

Site City: RIVERSIDE
Site Zip: 92508
Enf Action Date: 06-07-2016

Enf Action Type: Notice of Violation (Unified Program)

Enf Action Description: Notice of Violation Issued by the Inspector at the Time of Inspection Enf Action Notes: Fines/Penalties Assessed: \$100.00. Administrative Citation.

Enf Action Division: Riverside City Fire Department

Enf Action Program: HMRRP Enf Action Source: CERS

Site ID: 383949
Site Name: Riverside Shell

Site Address: 2646 E ALESSANDRO BLVD

 Site City:
 RIVERSIDE

 Site Zip:
 92508

 Enf Action Date:
 09-25-2015

Enf Action Type: Notice of Violation (Unified Program)

Enf Action Description: Notice of Violation Issued by the Inspector at the Time of Inspection

Enf Action Notes: Not reported

Enf Action Division: Riverside County Department of Env Health

Enf Action Program: UST Enf Action Source: CERS

Site ID: 383949
Site Name: Riverside Shell

Site Address: 2646 E ALESSANDRO BLVD

Site City: RIVERSIDE
Site Zip: 92508
Enf Action Date: 10-23-2014

Enf Action Type: Notice of Violation (Unified Program)

Enf Action Description: Notice of Violation Issued by the Inspector at the Time of Inspection

Enf Action Notes: Not reported

Enf Action Division: Riverside County Department of Env Health

Enf Action Program: HW
Enf Action Source: CERS

Coordinates:

Site ID: 383949
Facility Name: Riverside Shell
Env Int Type Code: HMBP
Program ID: 10329445
Coord Name: Not reported

Ref Point Type Desc: Center of a facility or station.

Latitude: 33.917380 Longitude: -117.284730

Affiliation:

Affiliation Type Desc: Operator

Entity Name: RIVERSIDE SHELL
Entity Title: Not reported
Affiliation Address: Not reported
Affiliation City: Not reported
Affiliation State: Not reported
Affiliation Country: Not reported
Affiliation Zip: Not reported

Direction Distance

Elevation Site Database(s) EPA ID Number

# **RIVERSIDE SHELL (Continued)**

S113104681

**EDR ID Number** 

Affiliation Phone: (951) 288-1235

**UST Permit Applicant** Affiliation Type Desc: Entity Name: Paul Vidakovich **Entity Title:** Consultant Affiliation Address: Not reported Affiliation City: Not reported Affiliation State: Not reported Affiliation Country: Not reported Affiliation Zip: Not reported (760) 421-0400 Affiliation Phone:

Affiliation Type Desc: Environmental Contact

Entity Name: PAUL VIDAKOVICH-PCET INC

Entity Title: Not reported

Affiliation Address: 3720 Oceanic Way #205

Affiliation City: Oceanside

Affiliation State: CA

Affiliation Country: Not reported
Affiliation Zip: 92056
Affiliation Phone: Not reported

Affiliation Type Desc: Legal Owner
Entity Name: RIVERSIDE SHELL

Entity Title: Not reported

Affiliation Address: 2646 E. Alessandro Blv

Affiliation City: Riverside
Affiliation State: CA

Affiliation Country: United States

Affiliation Zip: 92508 Affiliation Phone: (951) 653-5340

Affiliation Type Desc: Property Owner
Entity Name: Getty Realty
Entity Title: Not reported

Affiliation Address: 125 Jericho Turnpike #103

Affiliation City: Jericho
Affiliation State: NY

Affiliation Country: United States
Affiliation Zip: 11753

Affiliation Phone: (516) 478-5480

Affiliation Type Desc: UST Property Owner Name

Entity Name: Getty Realty Entity Title: Not reported

Affiliation Address: 125 Jericho Turnpike #103

Affiliation City:

Affiliation State:

Affiliation Country:

Affiliation Zip:

Affiliation Phone:

United States

11753

(516) 478-5480

Affiliation Type Desc: UST Tank Operator
Entity Name: Riverside Shell
Entity Title: Not reported

Affiliation Address: 2646 E Alessandro Blvd

Affiliation City: Riverside

Direction Distance

**EDR ID Number** Elevation Site Database(s) **EPA ID Number** 

#### **RIVERSIDE SHELL (Continued)**

S113104681

Affiliation State: CA

**United States** Affiliation Country: Affiliation Zip: 92508 Affiliation Phone: (951) 653-5340

Affiliation Type Desc: **UST Tank Owner** Entity Name: Riverside Shell Entity Title: Not reported

Affiliation Address: 2646 E. Alessandro Blvd

Affiliation City: Riverside Affiliation State: CA

Affiliation Country: **United States** Affiliation Zip: 92508

Affiliation Phone: (951) 653-5340

Affiliation Type Desc: Parent Corporation Entity Name: Prime Fuel & Mini Mart

Entity Title: Not reported Affiliation Address: Not reported Affiliation City: Not reported Affiliation State: Not reported Affiliation Country: Not reported Affiliation Zip: Not reported Affiliation Phone: Not reported

Affiliation Type Desc: **CUPA District** 

Entity Name: Riverside Cnty Env Health

**Entity Title:** Not reported

Affiliation Address: 4065 County Circle Drive, Room 104

Affiliation City: Riverside Affiliation State: CA Affiliation Country:

Not reported Affiliation Zip: 92503

Affiliation Phone: (951) 358-5055

Affiliation Type Desc: **Document Preparer** Entity Name: Paul Vidakovich Entity Title: Not reported Affiliation Address: Not reported Affiliation City: Not reported Affiliation State: Not reported Affiliation Country: Not reported Affiliation Zip: Not reported Affiliation Phone: Not reported

Affiliation Type Desc: Facility Mailing Address Entity Name: Mailing Address **Entity Title:** Not reported

Affiliation Address: 2646 E. Alesandro Blv

Affiliation City: Riverside

Affiliation State: CA Affiliation Country: Not reported Affiliation Zip: 92508 Affiliation Phone: Not reported

Affiliation Type Desc: Identification Signer Entity Name: Paul Vidakovich

Direction Distance

**EDR ID Number** Elevation Site Database(s) **EPA ID Number** 

**RIVERSIDE SHELL (Continued)** 

S113104681

U004189778

N/A

UST

**SWEEPS UST** 

**CA FID UST** 

Consultant **Entity Title:** Affiliation Address: Not reported Affiliation City: Not reported Affiliation State: Not reported Affiliation Country: Not reported Not reported Affiliation Zip: Affiliation Phone: Not reported

D16 **RIVERSIDE SHELL** 

wsw 2646 E ALESSANDRO BLVD 1/8-1/4 RIVERSIDE, CA 92508

0.232 mi.

1227 ft. Site 2 of 4 in cluster D

UST: Relative:

Lower Name: RIVERSIDE SHELL

Address: 2646 E ALESSANDRO BLVD Actual: 1534 ft. City,State,Zip: RIVERSIDE, CA 92508

Facility ID: FA43275

Permitting Agency: Riverside County Department of Environmental Health

Latitude: 33.91738 Longitude: -117.28473

Name: **RIVERSIDE TRAVEL CENTER SHELL FA43275** 

2646 E ALESSANDRO BLVD Address: City, State, Zip: RIVERSIDE, CA 92508

Facility ID: FA43275

Permitting Agency: Riverside County Department of Environme

Latitude: 33.91738 Longitude: -117.28473

RIVERSIDE CO. UST:

RIVERSIDE SHELL Name: Address: 2646 E ALESSANDRO BLVD RIVERSIDE, CA 92508

City,State,Zip:

**RIVERSIDE** Region: Total Tanks: 4

**COUNTY FIRE - EDGEMONT** 17 22055 COTTONWOOD AVE NNE 1/8-1/4 **MORENO VALLEY, CA 92508** 

0.244 mi. 1289 ft.

SWEEPS UST: Relative:

Lower COUNTY FIRE-EDGEMONT Name: Address: 22055 COTTONWOOD AVE Actual:

City: MORENO VALLEY 1549 ft.

> Status: Active Comp Number: 32208 Number:

Board Of Equalization: 44-018153 Referral Date: 10-29-92 10-29-92 Action Date: Created Date: 02-29-88

S101590040

N/A

Direction Distance

**EDR ID Number** Elevation Site Database(s) **EPA ID Number** 

**COUNTY FIRE - EDGEMONT (Continued)** 

S101590040

Owner Tank Id: 000885 33-000-032208-000001 SWRCB Tank Id:

Tank Status: Α 1000 Capacity: Active Date: 10-29-92 M.V. FUEL Tank Use: STG: Content: DIESEL Number Of Tanks: 1

CA FID UST:

Facility ID: 33002779 Regulated By: UTNKA Regulated ID: 00032208 Cortese Code: Not reported Not reported SIC Code: Facility Phone: 7146533030 Mail To: Not reported 210 W SAN JACINTO Mailing Address:

Mailing Address 2: Not reported

Mailing City, St, Zip: MORENO VALLEY 92508

Contact: Not reported Contact Phone: Not reported Not reported DUNs Number: Not reported NPDES Number: EPA ID: Not reported Not reported Comments: Status: Active

18 SUPREME TRUCK BODIES OF CALIFORNIA RCRA-LQG 1000351373 SE 22135 ALESSANDRO BLVD **CERS HAZ WASTE** CAD982030355 1/8-1/4 **MORENO VALLEY, CA 92553 EMI** 

**NPDES** 0.250 mi. 1320 ft. **WDS CERS** 

Relative:

Higher RCRA-LQG:

Date Form Received by Agency: 2018-10-26 00:00:00.0 Actual: SUPREME TRUCK BODIES OF CALIFORNIA Handler Name:

1561 ft.

Handler Address: 22135 ALESSANDRO BLVD Handler City, State, Zip: MORENO VALLEY, CA 92553-0000

EPA ID: CAD982030355 Contact Name: **CHARLIE TRUJILLO** Contact Address: ALESSANDRO BLVD Contact City, State, Zip: MORENO VALLEY, CA 92553-0000

Contact Telephone: 951-656-6101 212 Contact Fax: 951-653-2613

Contact Email: CHARLIE.TRUJILLO@SUPREMECORP.COM

Contact Title: EH&SMANAGER

EPA Region: 09 Private Land Type:

Federal Waste Generator Description: Large Quantity Generator

Non-Notifier: Not reported Biennial Report Cycle: 2017 Accessibility: Not reported Active Site Indicator: Handler Activities State District Owner: Not reported

Map ID MAP FINDINGS
Direction

Distance EDR ID Number
Elevation Site EDR ID Number
Database(s) EPA ID Number

## SUPREME TRUCK BODIES OF CALIFORNIA (Continued)

1000351373

State District: Not reported

Mailing Address: ALESSANDRO BLVD

Mailing City, State, Zip: MORENO VALLEY, CA 92553-0000

Owner Name: WABASH NATIONAL

Owner Type: Private Operator Name: **SUPREME** Operator Type: Private Short-Term Generator Activity: No Importer Activity: No Mixed Waste Generator: No Transporter Activity: No Transfer Facility Activity: No Recycler Activity with Storage: No

Recycler Activity with Storage:

Small Quantity On-Site Burner Exemption:

No
Smelting Melting and Refining Furnace Exemption:

Underground Injection Control:

No
Off-Site Waste Receipt:

No
Universal Waste Indicator:

No

Universal Waste Destination Facility: No Federal Universal Waste: No

Active Site Fed-Reg Treatment Storage and Disposal Facility:
Active Site Converter Treatment storage and Disposal Facility:
Active Site State-Reg Treatment Storage and Disposal Facility:
Active Site State-Reg Handler:

Not reported
Not reported
---

Federal Facility Indicator: Not reported

Hazardous Secondary Material Indicator: NN

Sub-Part K Indicator: Not reported

Commercial TSD Indicator: No

Treatment Storage and Disposal Type:

2018 GPRA Permit Baseline:

2018 GPRA Renewals Baseline:

Permit Renewals Workload Universe:

Not reported

Not reported

Not reported

Not reported

Not reported

Not reported

Permit Progress Universe:

Post-Closure Workload Universe:

Closure Workload Universe:

Not reported
Not reported
Not reported

202 GPRA Corrective Action Baseline: No Corrective Action Workload Universe: No Subject to Corrective Action Universe: No Non-TSDFs Where RCRA CA has Been Imposed Universe: No TSDFs Potentially Subject to CA Under 3004 (u)/(v) Universe: No

TSDFs Only Subject to CA under Discretionary Auth Universe: No

Corrective Action Priority Ranking: No NCAPS ranking

Environmental Control Indicator: No
Institutional Control Indicator: No
Human Exposure Controls Indicator: N/A
Groundwater Controls Indicator: N/A

Operating TSDF Universe:

Full Enforcement Universe:

Not reported

Not reported

Significant Non-Complier Universe: No Unaddressed Significant Non-Complier Universe: No Addressed Significant Non-Complier Universe: No Significant Non-Complier With a Compliance Schedule Universe: No

Financial Assurance Required: Not reported

Handler Date of Last Change: 2018-11-26 18:57:03.0

Recognized Trader-Importer:

No
Recognized Trader-Exporter:

No

Map ID MAP FINDINGS Direction

Distance

**EDR ID Number** Elevation Site **EPA ID Number** Database(s)

#### SUPREME TRUCK BODIES OF CALIFORNIA (Continued)

1000351373

Importer of Spent Lead Acid Batteries: No Exporter of Spent Lead Acid Batteries: No Recycler Activity Without Storage: No Manifest Broker: No

Sub-Part P Indicator: Not reported

Biennial: List of Years

Year: 2017

Click Here for Biennial Reporting System Data: Year: 2005

Click Here for Biennial Reporting System Data:

Hazardous Waste Summary:

Waste Code: D001

Waste Description: **IGNITABLE WASTE** 

Waste Code: D035

Waste Description: METHYL ETHYL KETONE

Waste Code:

Waste Description: THE FOLLOWING SPENT NONHALOGENATED SOLVENTS: XYLENE, ACETONE, ETHYL

ACETATE, ETHYL BENZENE, ETHYL ETHER, METHYL ISOBUTYL KETONE, N-BUTYL

ALCOHOL, CYCLOHEXANONE, AND METHANOL; ALL SPENT SOLVENT MIXTURES/BLENDS CONTAINING, BEFORE USE, ONLY THE ABOVE SPENT NONHALOGENATED SOLVENTS; AND ALL SPENT SOLVENT MIXTURES/BLENDS CONTAINING, BEFORE USE, ONE OR MORE OF THE ABOVE NONHALOGENATED SOLVENTS, AND A TOTAL OF TEN PERCENT OR MORE (BY VOLUME) OF ONE OR MORE OF THOSE SOLVENTS LISTED IN F001, F002, F004, AND F005; AND STILL BOTTOMS FROM THE RECOVERY OF THESE SPENT SOLVENTS AND SPENT SOLVENT

MIXTURES.

Waste Code: F005

THE FOLLOWING SPENT NONHALOGENATED SOLVENTS: TOLUENE, METHYL ETHYL Waste Description:

KETONE, CARBON DISULFIDE, ISOBUTANOL, PYRIDINE, BENZENE,

2-ETHOXYETHANOL, AND 2-NITROPROPANE; ALL SPENT SOLVENT MIXTURES/BLENDS CONTAINING, BEFORE USE, A TOTAL OF TEN PERCENT OR MORE (BY VOLUME) OF ONE OR MORE OF THE ABOVE NONHALOGENATED SOLVENTS OR THOSE SOLVENTS LISTED IN F001, F002, OR F004; AND STILL BOTTOMS FROM THE RECOVERY OF

THESE SPENT SOLVENTS AND SPENT SOLVENT MIXTURES.

Handler - Owner Operator: Owner/Operator Indicator: Owner

Owner/Operator Name: SUPREME CORPORATION

Legal Status: Other

Date Became Current: 1996-03-04 00:00:00.

Date Ended Current: Not reported **PO BOX 237** Owner/Operator Address: Owner/Operator City, State, Zip: GOSHEN, IN 46528

Owner/Operator Telephone: Not reported Owner/Operator Telephone Ext: Not reported Not reported Owner/Operator Fax: Owner/Operator Email: Not reported

Owner/Operator Indicator: Owner

Distance Elevation

nce EDR ID Number ttion Site Database(s) EPA ID Number

## SUPREME TRUCK BODIES OF CALIFORNIA (Continued)

1000351373

Owner/Operator Name: SUPREME TRUCK BODIES OF CALIFORNIA

Legal Status: Private

Date Became Current: Not reported

Date Ended Current: Not reported

Owner/Operator Address: 22135 ALESSANDRO BLVD
Owner/Operator City, State, Zip: MORENO VALLEY, CA 92553

Owner/Operator Telephone: 909-656-6101
Owner/Operator Telephone Ext: Not reported
Owner/Operator Fax: Not reported
Owner/Operator Email: Not reported

Owner/Operator Indicator: Operator
Owner/Operator Name: NOT REQUIRED

 Legal Status:
 Private

 Date Became Current:
 Not reported

 Date Ended Current:
 Not reported

 Owner/Operator Address:
 NOT REQUIRED

Owner/Operator City, State, Zip: NOT REQUIRED, ME 99999

Owner/Operator Telephone: 415-555-1212
Owner/Operator Telephone Ext: Not reported
Owner/Operator Fax: Not reported
Owner/Operator Email: Not reported

Owner/Operator Indicator: Operator

Owner/Operator Name: SUPREME CORPORATION

Legal Status: Other

Date Became Current: 1996-03-04 00:00:00.

Date Ended Current:

Owner/Operator Address:

Not reported
Owner/Operator City, State, Zip:

Owner/Operator Telephone:

Owner/Operator Telephone Ext:

Owner/Operator Fax:

Owner/Operator Fax:

Not reported
Owner/Operator Fax:

Not reported
Owner/Operator Email:

Not reported

Owner/Operator Indicator: Owner

Owner/Operator Name: WABASH NATIONAL

Legal Status: Private

Date Became Current: 2017-08-15 00:00:00.

Date Ended Current: Not reported

Owner/Operator Address: 22135 ALESSANDRO BLVD
Owner/Operator City, State, Zip: MORENO VALLEY, CA 92553-0000

Owner/Operator Telephone: 951-656-6101

Owner/Operator Telephone Ext: 212

Owner/Operator Fax: Not reported

Owner/Operator Email: CHARLIE.TRUJILLO@SUPREMECORP.COM

Owner/Operator Indicator: Operator

Owner/Operator Name: SUPREME CORPORATION

Legal Status: Other

Date Became Current: 1996-03-04 00:00:00.

Date Ended Current:

Owner/Operator Address:

Owner/Operator City, State, Zip:

Owner/Operator Telephone:

Owner/Operator Telephone Ext:

Owner/Operator Telephone Ext:

Not reported

Not reported

Not reported

Not reported

Owner/Operator Fax:

Not reported

Direction Distance

Elevation Site Database(s) EPA ID Number

#### SUPREME TRUCK BODIES OF CALIFORNIA (Continued)

1000351373

**EDR ID Number** 

Owner/Operator Email: Not reported

Owner/Operator Indicator:
Owner/Operator Name:
SUPREME
Legal Status:
Private

Date Became Current: 1996-06-15 00:00:00.

Date Ended Current: Not reported

Owner/Operator Address: 22135 ALESSANDRO BLVD
Owner/Operator City, State, Zip: MORENO VALLEY, CA 92553-0000

Owner/Operator Telephone: 951-656-6101

Owner/Operator Telephone Ext: 212

Owner/Operator Fax: Not reported

Owner/Operator Email: CHARLIE.TRUJILLO@SUPREMECORP.COM

Owner/Operator Indicator: Owner

Owner/Operator Name: SUPREME CORPORATION

Legal Status: Other

Date Became Current:

Date Ended Current:

Owner/Operator Address:

Owner/Operator City, State, Zip:

Owner/Operator Telephone:

Owner/Operator Telephone Ext:

1996-03-04 00:00:00.

Not reported

PO BOX 237

GOSHEN, IN 46528

Not reported

Not reported

Owner/Operator Telephone Ext:

Owner/Operator Fax:

Owner/Operator Email:

Not reported

Not reported

Not reported

Not reported

Historic Generators:

Receive Date: 2018-10-26 00:00:00.0

Handler Name: SUPREME TRUCK BODIES OF CALIFORNIA

Federal Waste Generator Description: Large Quantity Generator

State District Owner: Not reported

Large Quantity Handler of Universal Waste: No Recognized Trader Importer: No Recognized Trader Exporter: No Spent Lead Acid Battery Importer: No Spent Lead Acid Battery Exporter: No Current Record: Yes Non Storage Recycler Activity: No Electronic Manifest Broker: No

Receive Date: 2006-04-25 00:00:00.0

Handler Name: SUPREME TRUCK BODIES

Federal Waste Generator Description: Small Quantity Generator

State District Owner: Not reported

Large Quantity Handler of Universal Waste: No Recognized Trader Importer: No Recognized Trader Exporter: No Spent Lead Acid Battery Importer: No Spent Lead Acid Battery Exporter: No Current Record: No

Non Storage Recycler Activity: Not reported Electronic Manifest Broker: Not reported

Receive Date: 1996-09-06 00:00:00.0 Handler Name: SUPREME TRUCK BODIES OF CALIFORNIA

Federal Waste Generator Description: Small Quantity Generator

State District Owner: Not reported

Distance Elevation

on Site Database(s) EPA ID Number

# SUPREME TRUCK BODIES OF CALIFORNIA (Continued)

1000351373

**EDR ID Number** 

Large Quantity Handler of Universal Waste:

Recognized Trader Importer:

No
Recognized Trader Exporter:

No
Spent Lead Acid Battery Importer:

No
Spent Lead Acid Battery Exporter:

No
Current Record:

No

Non Storage Recycler Activity: Not reported Electronic Manifest Broker: Not reported

Receive Date: 1990-04-13 00:00:00.0

Handler Name: ROHR INDUSTRIES INC

Federal Waste Generator Description: Large Quantity Generator

State District Owner: Not reported

Large Quantity Handler of Universal Waste:

Recognized Trader Importer:

No
Recognized Trader Exporter:

No
Spent Lead Acid Battery Importer:

No
Spent Lead Acid Battery Exporter:

No
Current Record:

No

Non Storage Recycler Activity: Not reported Electronic Manifest Broker: Not reported

Receive Date: 1992-02-29 00:00:00.0

Handler Name: ROHR INCORPORATED

Federal Waste Generator Description: Large Quantity Generator

State District Owner: Not reported

Large Quantity Handler of Universal Waste:

Recognized Trader Importer:

No
Recognized Trader Exporter:

No
Spent Lead Acid Battery Importer:

No
Spent Lead Acid Battery Exporter:

No
Current Record:

No

Non Storage Recycler Activity: Not reported Electronic Manifest Broker: Not reported

Receive Date: 1994-03-29 00:00:00.0

Handler Name: ROHR INCORPORATED

Federal Waste Generator Description: Large Quantity Generator

State District Owner: Not reported

Large Quantity Handler of Universal Waste:

Recognized Trader Importer:

No
Recognized Trader Exporter:

No
Spent Lead Acid Battery Importer:

No
Spent Lead Acid Battery Exporter:

No
Current Record:

No

Non Storage Recycler Activity: Not reported Electronic Manifest Broker: Not reported

Receive Date: 2006-04-25 00:00:00.0

Handler Name: SUPREME TRUCK BODIES

Federal Waste Generator Description: Large Quantity Generator

State District Owner: Not reported

Large Quantity Handler of Universal Waste: No Recognized Trader Importer: No Recognized Trader Exporter: No Spent Lead Acid Battery Importer: No Spent Lead Acid Battery Exporter: No

Direction Distance

Elevation Site Database(s) EPA ID Number

# SUPREME TRUCK BODIES OF CALIFORNIA (Continued)

1000351373

**EDR ID Number** 

Current Record: No

Non Storage Recycler Activity: Not reported Electronic Manifest Broker: Not reported

List of NAICS Codes and Descriptions:

NAICS Code: 336211

NAICS Description: MOTOR VEHICLE BODY MANUFACTURING

NAICS Code: 336412

NAICS Description: AIRCRAFT ENGINE AND ENGINE PARTS MANUFACTURING

NAICS Code: 336413

NAICS Description: OTHER AIRCRAFT PARTS AND AUXILIARY EQUIPMENT MANUFACTURING

Facility Has Received Notices of Violation:

Found Violation: No

Agency Which Determined Violation: Not reported Violation Short Description: Not reported Date Violation was Determined: Not reported Actual Return to Compliance Date: Not reported Return to Compliance Qualifier: Not reported Violation Responsible Agency: Not reported Scheduled Compliance Date: Not reported Enforcement Identifier: Not reported Date of Enforcement Action: Not reported Enforcement Responsible Agency: Not reported **Enforcement Docket Number:** Not reported **Enforcement Attorney:** Not reported Corrective Action Component: Not reported Appeal Initiated Date: Not reported Appeal Resolution Date: Not reported Disposition Status Date: Not reported Not reported **Disposition Status:** Disposition Status Description: Not reported

Consent/Final Order Sequence Number:Not reported

Consent/Final Order Respondent Name: Not reported Consent/Final Order Lead Agency: Not reported

Enforcement Type: Not reported

Enforcement Responsible Person: Not reported Enforcement Responsible Sub-Organization: Not reported

SEP Sequence Number: Not reported

SEP Expenditure Amount: Not reported Not reported SEP Scheduled Completion Date: Not reported SEP Actual Date: SEP Defaulted Date: Not reported SEP Type: Not reported SEP Type Description: Not reported Proposed Amount: Not reported Final Monetary Amount: Not reported Paid Amount: Not reported Final Count: Not reported Not reported Final Amount:

Found Violation: No

Agency Which Determined Violation: Not reported Violation Short Description: Not reported

MAP FINDINGS Map ID Direction

Distance Elevation Site Database(s)

# SUPREME TRUCK BODIES OF CALIFORNIA (Continued)

1000351373

**EDR ID Number** 

**EPA ID Number** 

Date Violation was Determined: Not reported Not reported Actual Return to Compliance Date: Return to Compliance Qualifier: Not reported Violation Responsible Agency: Not reported Scheduled Compliance Date: Not reported Not reported Enforcement Identifier: Date of Enforcement Action: Not reported Enforcement Responsible Agency: Not reported **Enforcement Docket Number:** Not reported **Enforcement Attorney:** Not reported Corrective Action Component: Not reported Appeal Initiated Date: Not reported Appeal Resolution Date: Not reported Disposition Status Date: Not reported **Disposition Status:** Not reported Disposition Status Description: Not reported Consent/Final Order Sequence Number:Not reported

Consent/Final Order Respondent Name: Not reported Consent/Final Order Lead Agency: Not reported

**Enforcement Type:** Not reported

Enforcement Responsible Person: Not reported Enforcement Responsible Sub-Organization: Not reported

SEP Sequence Number: Not reported

SEP Expenditure Amount: Not reported SEP Scheduled Completion Date: Not reported SEP Actual Date: Not reported SEP Defaulted Date: Not reported SEP Type: Not reported SEP Type Description: Not reported Not reported Proposed Amount: Final Monetary Amount: Not reported Paid Amount: Not reported Final Count: Not reported Final Amount: Not reported

Found Violation: No

Agency Which Determined Violation: Not reported Violation Short Description: Not reported Date Violation was Determined: Not reported Actual Return to Compliance Date: Not reported Return to Compliance Qualifier: Not reported Violation Responsible Agency: Not reported Scheduled Compliance Date: Not reported Enforcement Identifier: Not reported Date of Enforcement Action: Not reported Enforcement Responsible Agency: Not reported **Enforcement Docket Number:** Not reported **Enforcement Attorney:** Not reported Corrective Action Component: Not reported Not reported Appeal Initiated Date: Appeal Resolution Date: Not reported Disposition Status Date: Not reported **Disposition Status:** Not reported Disposition Status Description: Not reported

Consent/Final Order Sequence Number:Not reported

Consent/Final Order Respondent Name: Not reported Consent/Final Order Lead Agency: Not reported

Distance Elevation

on Site Database(s) EPA ID Number

## SUPREME TRUCK BODIES OF CALIFORNIA (Continued)

1000351373

**EDR ID Number** 

Enforcement Type: Not reported

Enforcement Responsible Person: Not reported Enforcement Responsible Sub-Organization: Not reported

SEP Sequence Number: Not reported

SEP Expenditure Amount: Not reported SEP Scheduled Completion Date: Not reported SEP Actual Date: Not reported SEP Defaulted Date: Not reported SEP Type: Not reported SEP Type Description: Not reported Proposed Amount: Not reported Not reported Final Monetary Amount: Paid Amount: Not reported Final Count: Not reported Final Amount: Not reported

Evaluation Action Summary:

Evaluation Date: 1992-10-28 00:00:00.0 Evaluation Responsible Agency: State Contractor/Grantee

Found Violation: No

Evaluation Type Description: COMPLIANCE EVALUATION INSPECTION ON-SITE

Evaluation Responsible Person Identifier: R9

Evaluation Responsible Sub-Organization:

Actual Return to Compliance Date:

Scheduled Compliance Date:

Date of Request:

Date Response Received:

Request Agency:

Former Citation:

Not reported

Not reported

Not reported

Not reported

Not reported

Evaluation Date: 1991-07-10 00:00:00.0 Evaluation Responsible Agency: State Contractor/Grantee

Found Violation:

Evaluation Type Description: COMPLIANCE EVALUATION INSPECTION ON-SITE

Evaluation Responsible Person Identifier: R9

Evaluation Responsible Sub-Organization:

Actual Return to Compliance Date:

Scheduled Compliance Date:

Date of Request:

Date Response Received:

Request Agency:

Former Citation:

Not reported

Not reported

Not reported

Not reported

Not reported

Evaluation Date: 1992-12-21 00:00:00.0 Evaluation Responsible Agency: State Contractor/Grantee

Found Violation: No

Evaluation Type Description: COMPLIANCE EVALUATION INSPECTION ON-SITE

Evaluation Responsible Person Identifier: R9

Evaluation Responsible Sub-Organization:

Actual Return to Compliance Date:

Scheduled Compliance Date:

Date of Request:

Date Response Received:

Request Agency:

Former Citation:

Not reported

Direction Distance

**EDR ID Number** Elevation Site Database(s) **EPA ID Number** 

## SUPREME TRUCK BODIES OF CALIFORNIA (Continued)

1000351373

**CERS HAZ WASTE:** 

SUPREME TRUCK BODIES OF CALIFORNIA Name:

22135 ALESSANDRO BLVD Address: City,State,Zip: MORENO VALLEY, CA 92553

Site ID: 158382 CERS ID: 10320424

Hazardous Waste Generator **CERS** Description:

EMI:

**ROHR IND INC** Name:

22135 ALESSANDRO BL Address:

MORENO VALLEY, CA 925530000 City, State, Zip:

Year: County Code: 33 SC Air Basin: Facility ID: 23967 Air District Name: SC SIC Code: 3728

SOUTH COAST AQMD Air District Name:

Community Health Air Pollution Info System: Not reported Consolidated Emission Reporting Rule: Not reported

Total Organic Hydrocarbon Gases Tons/Yr: 5 Reactive Organic Gases Tons/Yr: 3 Carbon Monoxide Emissions Tons/Yr: 0 NOX - Oxides of Nitrogen Tons/Yr: 0 SOX - Oxides of Sulphur Tons/Yr: 0 Particulate Matter Tons/Yr: 0 Part. Matter 10 Micrometers and Smllr Tons/Yr:0

SUPREME TRUCK BODIES OF CALIFORNIA Name:

Address: 22135 ALESSANDRO BLVD City,State,Zip: MORENO VALLEY, CA 925530000 Year: 2002

County Code: 33 Air Basin: SC Facility ID: 110891 Air District Name: SC SIC Code: 3713

SOUTH COAST AQMD Air District Name:

Community Health Air Pollution Info System: Not reported Consolidated Emission Reporting Rule: Not reported

Total Organic Hydrocarbon Gases Tons/Yr: Reactive Organic Gases Tons/Yr: Carbon Monoxide Emissions Tons/Yr: 0 NOX - Oxides of Nitrogen Tons/Yr: 0 SOX - Oxides of Sulphur Tons/Yr: 0 Particulate Matter Tons/Yr: 0 Part. Matter 10 Micrometers and Smllr Tons/Yr:0

SUPREME TRUCK BODIES OF CALIFORNIA Name:

Address: 22135 ALESSANDRO BLVD MORENO VALLEY, CA 925530000 City, State, Zip:

Year: 2003 County Code: 33 Air Basin: SC Facility ID: 110891

Direction Distance

**EDR ID Number** Elevation Site Database(s) **EPA ID Number** 

## SUPREME TRUCK BODIES OF CALIFORNIA (Continued)

1000351373

Air District Name: SC SIC Code: 3713

Air District Name: SOUTH COAST AQMD

Community Health Air Pollution Info System: Not reported Consolidated Emission Reporting Rule: Not reported

Total Organic Hydrocarbon Gases Tons/Yr: Reactive Organic Gases Tons/Yr: Carbon Monoxide Emissions Tons/Yr: 0 NOX - Oxides of Nitrogen Tons/Yr: 0 SOX - Oxides of Sulphur Tons/Yr: 0 Particulate Matter Tons/Yr: 0 Part. Matter 10 Micrometers and Smllr Tons/Yr:0

SUPREME TRUCK BODIES OF CALIFORNIA Name:

Address: 22135 ALESSANDRO BLVD City, State, Zip: MORENO VALLEY, CA 925530000

2004 Year: County Code: 33 Air Basin: SC 110891 Facility ID: Air District Name: SC SIC Code: 3713

SOUTH COAST AQMD Air District Name:

Community Health Air Pollution Info System: Not reported Consolidated Emission Reporting Rule: Not reported 1.663853 Total Organic Hydrocarbon Gases Tons/Yr: Reactive Organic Gases Tons/Yr: 1.25 Carbon Monoxide Emissions Tons/Yr: 0 NOX - Oxides of Nitrogen Tons/Yr: 0 SOX - Oxides of Sulphur Tons/Yr: 0 Particulate Matter Tons/Yr: 0.0154 Part. Matter 10 Micrometers and Smllr Tons/Yr:0.01

Name: SUPREME TRUCK BODIES OF CALIFORNIA

22135 ALESSANDRO BLVD Address: MORENO VALLEY, CA 925530000 City,State,Zip:

Year: 2005 County Code: 33 Air Basin: SC Facility ID: 110891 Air District Name: SC SIC Code: 3713

Air District Name: SOUTH COAST AQMD

Community Health Air Pollution Info System: Not reported Consolidated Emission Reporting Rule: Not reported Total Organic Hydrocarbon Gases Tons/Yr: .130855 Reactive Organic Gases Tons/Yr: .128957691 Carbon Monoxide Emissions Tons/Yr: .00279 NOX - Oxides of Nitrogen Tons/Yr: .0104 SOX - Oxides of Sulphur Tons/Yr: .000065 Particulate Matter Tons/Yr: .100595 Part. Matter 10 Micrometers and Smllr Tons/Yr:.096595

SUPREME TRUCK BODIES OF CALIFORNIA Name:

Address: 22135 ALESSANDRO BLVD City, State, Zip: MORENO VALLEY, CA 92553

Year: 2009

Distance

Elevation Site Database(s) EPA ID Number

## SUPREME TRUCK BODIES OF CALIFORNIA (Continued)

1000351373

**EDR ID Number** 

 County Code:
 33

 Air Basin:
 SC

 Facility ID:
 110891

 Air District Name:
 SC

 SIC Code:
 3713

Air District Name: SOUTH COAST AQMD

Community Health Air Pollution Info System: Not reported Consolidated Emission Reporting Rule: Not reported

Total Organic Hydrocarbon Gases Tons/Yr: 0.44512440493557998

Reactive Organic Gases Tons/Yr: 0.439054

 Carbon Monoxide Emissions Tons/Yr:
 2.5799999999999998E-3

 NOX - Oxides of Nitrogen Tons/Yr:
 9.58999999999996E-3

 SOX - Oxides of Sulphur Tons/Yr:
 6.119999999999997E-5

Particulate Matter Tons/Yr: 0.000553
Part. Matter 10 Micrometers and Smllr Tons/Yr:0.000553

Name: SUPREME TRUCK BODIES OF CALIF30NIA

Address: 22135 ALESSANDRO BLVD City, State, Zip: M30ENO VALLEY, CA 92553

 Year:
 2015

 County Code:
 33

 Air Basin:
 SC

 Facility ID:
 110891

 Air District Name:
 SC

 SIC Code:
 7535

Air District Name: SOUTH COAST AQMD

Community Health Air Pollution Info System: Not reported Consolidated Emission Reporting Rule: Not reported Total Organic Hydrocarbon Gases Tons/Yr: 2.1711379707 Reactive Organic Gases Tons/Yr: 2.14357823 Carbon Monoxide Emissions Tons/Yr: 0.00750865 NOX - Oxides of Nitrogen Tons/Yr: 0.0278893 SOX - Oxides of Sulphur Tons/Yr: 0.00012872 Particulate Matter Tons/Yr: 0.001609 Part. Matter 10 Micrometers and Smllr Tons/Yr:0.001609

Name: SUPREME TRUCK BODIES OF CALIFORNIA

Address: 22135 ALESSANDRO BLVD
City, State, Zip: MORENO VALLEY, CA 92553

 Year:
 2016

 County Code:
 33

 Air Basin:
 SC

 Facility ID:
 110891

 Air District Name:
 SC

 SIC Code:
 3711

Air District Name: SOUTH COAST AQMD

Community Health Air Pollution Info System: Not reported Consolidated Emission Reporting Rule: Not reported Total Organic Hydrocarbon Gases Tons/Yr: 2.3263327824 Reactive Organic Gases Tons/Yr: 2.274868 Carbon Monoxide Emissions Tons/Yr: 0.0091 NOX - Oxides of Nitrogen Tons/Yr: 0.02 SOX - Oxides of Sulphur Tons/Yr: 0.000156 Particulate Matter Tons/Yr: 0.00195 Part. Matter 10 Micrometers and Smllr Tons/Yr:0.00195

Distance Elevation

ration Site Database(s) EPA ID Number

## SUPREME TRUCK BODIES OF CALIFORNIA (Continued)

1000351373

**EDR ID Number** 

NPDES:

Name: SUPREME TRUCK BODIES CA
Address: 22135 ALESSANDRO BLVD
City, State, Zip: MORENO VALLEY, CA 92553

Facility Status: Terminated NPDES Number: CAS000001

Region: Agency Number: Regulatory Measure ID: 210823 Place ID: Not reported 97-03-DWQ Order Number: WDID: 8 331012649 Regulatory Measure Type: Enrollee Program Type: Industrial Adoption Date Of Regulatory Measure: Not reported Effective Date Of Regulatory Measure: 11/13/1996 Termination Date Of Regulatory Measure: 03/20/2018 Expiration Date Of Regulatory Measure: Not reported

Discharge Address: 22135 Alessandro Blvd
Discharge Name: Supreme Truck Bodies

Discharge City: Moreno Valley Discharge State: California Discharge Zip: 92553 Status: Not reported Status Date: Not reported Operator Name: Not reported Operator Address: Not reported Operator City: Not reported Operator State: Not reported Not reported Operator Zip:

NPDES as of 03/2018:

NPDES Number: CAS000001 Status: Active Agency Number: Region: Regulatory Measure ID: 210823 Order Number: 97-03-DWQ Regulatory Measure Type: Enrollee Place ID: Not reported WDID: 8 331012649 Industrial Program Type: Adoption Date Of Regulatory Measure: Not reported Effective Date Of Regulatory Measure: 11/13/1996 Expiration Date Of Regulatory Measure: Not reported

Termination Date Of Regulatory Measure:

Discharge Name: Supreme Truck Bodies
Discharge Address: 22135 Alessandro Blvd

Not reported

Discharge City: Moreno Valley California Discharge State: Discharge Zip: 92553 Received Date: Not reported Not reported Processed Date: Status: Not reported Status Date: Not reported Place Size: Not reported Place Size Unit: Not reported

Elevation Site

Distance

Site Database(s) EPA ID Number

# SUPREME TRUCK BODIES OF CALIFORNIA (Continued)

1000351373

**EDR ID Number** 

Contact: Not reported Contact Title: Not reported Not reported Contact Phone: Not reported Contact Phone Ext: Contact Email: Not reported Not reported Operator Name: Not reported Operator Address: Operator City: Not reported Operator State: Not reported Operator Zip: Not reported **Operator Contact:** Not reported Operator Contact Title: Not reported **Operator Contact Phone:** Not reported Operator Contact Phone Ext: Not reported Operator Contact Email: Not reported Operator Type: Not reported Not reported Developer: Developer Address: Not reported Developer City: Not reported Developer State: Not reported Developer Zip: Not reported **Developer Contact:** Not reported **Developer Contact Title:** Not reported Constype Linear Utility Ind: Not reported **Emergency Phone:** Not reported Emergency Phone Ext: Not reported Constype Above Ground Ind: Not reported Constype Below Ground Ind: Not reported Constype Cable Line Ind: Not reported Constype Comm Line Ind: Not reported Constype Commertial Ind: Not reported Constype Electrical Line Ind: Not reported Constype Gas Line Ind: Not reported Constype Industrial Ind: Not reported Constype Other Description: Not reported Constype Other Ind: Not reported Constype Recons Ind: Not reported Constype Residential Ind: Not reported Constype Transport Ind: Not reported Constype Utility Description: Not reported Constype Utility Ind: Not reported Constype Water Sewer Ind: Not reported Dir Discharge Uswater Ind: Not reported Receiving Water Name: Not reported Not reported Certifier: Certifier Title: Not reported Certification Date: Not reported Primary Sic: Not reported Secondary Sic: Not reported Tertiary Sic: Not reported

NPDES Number: Not reported Status: Not reported Agency Number: Not reported

Region: 8
Regulatory Measure ID: 210823
Order Number: Not reported

Direction Distance

Elevation Site Database(s) EPA ID Number

## SUPREME TRUCK BODIES OF CALIFORNIA (Continued)

1000351373

**EDR ID Number** 

Regulatory Measure Type: Industrial Not reported Place ID: WDID: 8 331012649 Not reported Program Type: Adoption Date Of Regulatory Measure: Not reported Effective Date Of Regulatory Measure: Not reported Not reported Expiration Date Of Regulatory Measure: Termination Date Of Regulatory Measure: Not reported Discharge Name: Not reported Discharge Address: Not reported Discharge City: Not reported Discharge State: Not reported Discharge Zip: Not reported Received Date: 05/09/2008 Processed Date: 11/13/1996 Status: Active 11/13/1996 Status Date: Place Size: 20 Place Size Unit: Acres

Contact: Charlie Trujillo
Contact Title: E H S Manager
Contact Phone: 951-656-6101
Contact Phone Ext: Not reported

Contact Email: charlie.trujillo@supremecorp.com

Operator Name: Supreme Truck Bodies
Operator Address: 22135 Alessandro Blvd

Operator City:
Operator State:
Operator Zip:
Operator Contact:
Operator Contact:
Operator Contact Title:
Operator Contact Phone:
Operator Contact Phone Ext:

Moreno Valley
Operator State:
Not reported
Operator Contact Phone Ext:
Not reported

Operator Contact Email: Rod.cook@supremecorp.com

Operator Type: **Private Business** Developer: Not reported Developer Address: Not reported Developer City: Not reported Developer State: California Developer Zip: Not reported **Developer Contact:** Not reported **Developer Contact Title:** Not reported Constype Linear Utility Ind: Not reported **Emergency Phone:** 951-656-6101 Emergency Phone Ext: Not reported Constype Above Ground Ind: Not reported Constype Below Ground Ind: Not reported Constype Cable Line Ind: Not reported Constype Comm Line Ind: Not reported Constype Commertial Ind: Not reported Constype Electrical Line Ind: Not reported Constype Gas Line Ind: Not reported Not reported Constype Industrial Ind: Constype Other Description: Not reported Constype Other Ind: Not reported Constype Recons Ind: Not reported Constype Residential Ind: Not reported

Direction Distance Elevation

stance EDR ID Number evation Site Database(s) EPA ID Number

#### SUPREME TRUCK BODIES OF CALIFORNIA (Continued)

1000351373

Constype Transport Ind:

Constype Utility Description:

Constype Utility Ind:

Constype Water Sewer Ind:

Dir Discharge Uswater Ind:

Not reported

Not reported

Not reported

Receiving Water Name:

Certifier:

Certifier Title:

Certification Date:

Lake Perris

Charlie Trujillo

Safety Manager

17-JUN-15

Primary Sic: 3713-Truck and Bus Bodies

Secondary Sic:

Not reported
Tertiary Sic:

Not reported

Name:SUPREME TRUCK BODIESAddress:22135 ALESSANDRO BLVDCity,State,Zip:MORENO VALLEY, CA 92553

Facility Status: Active NPDES Number: CAS000001

Region: 8 Agency Number: 0 Regulatory Measure ID: 499541 Place ID: Not reported Order Number: 97-03-DWQ 8 331027798 WDID: Regulatory Measure Type: Enrollee Program Type: Industrial Adoption Date Of Regulatory Measure: Not reported 07/16/2018 Effective Date Of Regulatory Measure: Termination Date Of Regulatory Measure: Not reported

Expiration Date Of Regulatory Measure:

Discharge Address:

Discharge Name:

Not reported
22135 Alessandro Blvd
Supreme Truck Bodies

Discharge City: Moreno Valley Discharge State: California Discharge Zip: 92553 Status: Not reported Status Date: Not reported Operator Name: Not reported Operator Address: Not reported Operator City: Not reported Operator State: Not reported Operator Zip: Not reported

Name:SUPREME TRUCK BODIES CAAddress:22135 ALESSANDRO BLVDCity,State,Zip:MORENO VALLEY, CA 92553

Facility Status: Not reported NPDES Number: Not reported Not reported Region: Agency Number: Not reported Regulatory Measure ID: Not reported Not reported Place ID: Not reported Order Number: WDID: 8 331012649 Regulatory Measure Type: Industrial Program Type: Not reported

Distance
Elevation Site Database(s)

#### SUPREME TRUCK BODIES OF CALIFORNIA (Continued)

1000351373

**EDR ID Number** 

**EPA ID Number** 

Adoption Date Of Regulatory Measure: Not reported Effective Date Of Regulatory Measure: Not reported Termination Date Of Regulatory Measure: Not reported Expiration Date Of Regulatory Measure: Not reported Discharge Address: Not reported Discharge Name: Not reported Discharge City: Not reported Discharge State: Not reported Discharge Zip: Not reported Status: Terminated 05/04/2018 Status Date:

Operator Name: Supreme Truck Bodies
Operator Address: 22135 Alessandro Blvd

Operator City: Moreno Valley
Operator State: California
Operator Zip: 92553

# NPDES as of 03/2018:

NPDES Number: CAS000001 Status: Active Agency Number: n Region: R Regulatory Measure ID: 210823 Order Number: 97-03-DWQ Regulatory Measure Type: Enrollee Place ID: Not reported WDID: 8 331012649 Program Type: Industrial Adoption Date Of Regulatory Measure: Not reported Effective Date Of Regulatory Measure: 11/13/1996 Expiration Date Of Regulatory Measure: Not reported Termination Date Of Regulatory Measure: Not reported

Discharge Name: Supreme Truck Bodies
Discharge Address: 22135 Alessandro Blvd

Discharge City: Moreno Valley Discharge State: California Discharge Zip: 92553 Received Date: Not reported Processed Date: Not reported Status: Not reported Not reported Status Date: Not reported Place Size: Place Size Unit: Not reported Contact: Not reported Contact Title: Not reported Contact Phone: Not reported Contact Phone Ext: Not reported Contact Email: Not reported Operator Name: Not reported Operator Address: Not reported Operator City: Not reported Operator State: Not reported Operator Zip: Not reported Operator Contact: Not reported Operator Contact Title: Not reported **Operator Contact Phone:** Not reported Operator Contact Phone Ext: Not reported Operator Contact Email: Not reported

Distance Elevation

Site Database(s) EPA ID Number

#### SUPREME TRUCK BODIES OF CALIFORNIA (Continued)

1000351373

**EDR ID Number** 

Operator Type: Not reported Developer: Not reported Developer Address: Not reported Developer City: Not reported Developer State: Not reported Developer Zip: Not reported Developer Contact: Not reported **Developer Contact Title:** Not reported Constype Linear Utility Ind: Not reported **Emergency Phone:** Not reported Emergency Phone Ext: Not reported Constype Above Ground Ind: Not reported Constype Below Ground Ind: Not reported Constype Cable Line Ind: Not reported Constype Comm Line Ind: Not reported Constype Commertial Ind: Not reported Constype Electrical Line Ind: Not reported Constype Gas Line Ind: Not reported Constype Industrial Ind: Not reported Constype Other Description: Not reported Constype Other Ind: Not reported Constype Recons Ind: Not reported Not reported Constype Residential Ind: Constype Transport Ind: Not reported Constype Utility Description: Not reported Constype Utility Ind: Not reported Constype Water Sewer Ind: Not reported Dir Discharge Uswater Ind: Not reported Receiving Water Name: Not reported Certifier: Not reported Certifier Title: Not reported Certification Date: Not reported Not reported Primary Sic: Secondary Sic: Not reported Not reported **Tertiary Sic:** 

NPDES Number: Not reported Status: Not reported Agency Number: Not reported

Region: 8 Regulatory Measure ID: 210823 Order Number: Not reported Regulatory Measure Type: Industrial Place ID: Not reported WDID: 8 331012649 Program Type: Not reported Adoption Date Of Regulatory Measure: Not reported Effective Date Of Regulatory Measure: Not reported Expiration Date Of Regulatory Measure: Not reported Termination Date Of Regulatory Measure: Not reported Discharge Name: Not reported Discharge Address: Not reported Discharge City: Not reported Discharge State: Not reported Discharge Zip: Not reported 05/09/2008 Received Date: Processed Date: 11/13/1996

Contact Phone Ext:

Direction Distance Elevation

Site Database(s) EPA ID Number

# SUPREME TRUCK BODIES OF CALIFORNIA (Continued)

1000351373

**EDR ID Number** 

 Status:
 Active

 Status Date:
 11/13/1996

 Place Size:
 20

 Place Size Unit:
 Acres

 Contact:
 Charlie Trujillo

 Contact Title:
 E H S Manager

 Contact Phone:
 951-656-6101

Contact Email: charlie.trujillo@supremecorp.com

Not reported

Operator Name: Supreme Truck Bodies
Operator Address: 22135 Alessandro Blvd

Operator City:
Operator State:
Operator Zip:
Operator Contact:
Operator Contact:
Operator Contact Title:
Operator Contact Phone:
Operator Contact Phone Ext:

Moreno Valley
Operator State:
Operator Contact
Operator Contact Phone:
Operator Contact Phone Ext:
Not reported

Operator Contact Email: Rod.cook@supremecorp.com

Operator Type: **Private Business** Developer: Not reported Developer Address: Not reported Developer City: Not reported Developer State: California Developer Zip: Not reported Developer Contact: Not reported **Developer Contact Title:** Not reported Constype Linear Utility Ind: Not reported 951-656-6101 **Emergency Phone:** Emergency Phone Ext: Not reported Constype Above Ground Ind: Not reported Constype Below Ground Ind: Not reported Constype Cable Line Ind: Not reported Constype Comm Line Ind: Not reported Constype Commertial Ind: Not reported Constype Electrical Line Ind: Not reported Constype Gas Line Ind: Not reported Constype Industrial Ind: Not reported Constype Other Description: Not reported Constype Other Ind: Not reported Constype Recons Ind: Not reported Constype Residential Ind: Not reported Constype Transport Ind: Not reported Not reported Constype Utility Description:

Dir Discharge Uswater Ind:

Constype Utility Ind:

Constype Water Sewer Ind:

Receiving Water Name:

Certifier:

Certifier Title:

Certification Date:

Lake Perris

Charlie Trujillo

Safety Manager

17-JUN-15

Primary Sic: 3713-Truck and Bus Bodies

Not reported

Not reported

Secondary Sic: Not reported Tertiary Sic: Not reported

Name: SUPREME TRUCK BODIES

Direction Distance

Elevation Site Database(s) EPA ID Number

# SUPREME TRUCK BODIES OF CALIFORNIA (Continued)

1000351373

**EDR ID Number** 

Address: 22135 ALESSANDRO BLVD
City,State,Zip: MORENO VALLEY, CA 92553
Facility Status: Not reported

NPDES Number: Not reported Region: Not reported Not reported Agency Number: Not reported Regulatory Measure ID: Place ID: Not reported Order Number: Not reported WDID: 8 331027798 Regulatory Measure Type: Industrial Program Type: Not reported Adoption Date Of Regulatory Measure: Not reported Effective Date Of Regulatory Measure: Not reported Termination Date Of Regulatory Measure: Not reported Expiration Date Of Regulatory Measure: Not reported Discharge Address: Not reported Discharge Name: Not reported Discharge City: Not reported Discharge State: Not reported Discharge Zip: Not reported Status: Active Status Date: 07/16/2018

Operator Name: Supreme Truck Bodies
Operator Address: 22135 Alessandro Blvd

Operator City: Moreno Valley
Operator State: California
Operator Zip: 92553

WDS:

Name: SUPREME TRUCK BODIES OF CALIF.

Address: 22135 ALESSANDRO BLVD.

City: MORENO VALLEY

Facility ID: Santa Ana River 33I012649

Facility Type: Not reported

Facility Status: Active - Any facility with a continuous or seasonal discharge that is

under Waste Discharge Requirements.

NPDES Number: CAS000001 The 1st 2 characters designate the state. The remaining 7

are assigned by the Regional Board

Subregion: 8

Facility Telephone: Not reported Facility Contact: Not reported

Agency Name: SUPREME TRUCK BODIES

Agency Address: Not reported

Agency City, St, Zip: (

Agency Contact: Not reported Agency Telephone: Not reported Agency Type: Not reported

SIC Code: 0

SIC Code 2: Not reported
Primary Waste Type: Not reported
Primary Waste: Not reported
Waste Type2: Not reported
Waste2: Not reported
Primary Waste Type: Not reported
Secondary Waste: Not reported
Secondary Waste Type: Not reported

Direction Distance

Elevation Site Database(s) EPA ID Number

# SUPREME TRUCK BODIES OF CALIFORNIA (Continued)

1000351373

**EDR ID Number** 

Design Flow: 0
Baseline Flow: 0

Reclamation: Not reported POTW: Not reported

Treat To Water: Minor Threat to Water Quality. A violation of a regional board order

should cause a relatively minor impairment of beneficial uses compared to a major or minor threat. Not: All nurds without a TTWQ will be considered a minor threat to water quality unless coded at a higher Level. A Zero (0) may be used to code those NURDS that are found to

represent no threat to water quality.

Complexity: Category C - Facilities having no waste treatment systems, such as

cooling water dischargers or thosewho must comply through best management practices, facilities with passive waste treatment and disposal systems, such as septic systems with subsurface disposal, or dischargers having waste storage systems with land disposal such as

dairy waste ponds.

CERS:

Name: SUPREME TRUCK BODIES OF CALIFORNIA

Address: 22135 ALESSANDRO BLVD
City,State,Zip: MORENO VALLEY, CA 92553

Site ID: 158382 CERS ID: 10320424

CERS Description: Chemical Storage Facilities

Violations:

Site ID: 158382

Site Name: Supreme Truck Bodies Of California

Violation Date: 9/9/2014

Citation: 22 CCR 23 66273.2(a) - California Code of Regulations, Title 22,

Chapter 23, Section(s) 66273.2(a)

Violation Description: Failure to properly manage small sealed lead batteries destined for

reclamation or recycling.

Violation Notes: Returned to compliance on 09/22/2014.
Violation Division: Riverside County Department of Env Health

Violation Program: HW
Violation Source: CERS

Site ID: 158382

Site Name: Supreme Truck Bodies Of California

Violation Date: 9/9/2014

Citation: HSC 6.95 25508.2 - California Health and Safety Code, Chapter 6.95,

Section(s) 25508.2

Violation Description: Failure to annually review and electronically certify that the

business plan is complete, accurate, and up-to-date.

Violation Notes: Returned to compliance on 09/25/2014.

Violation Division: Riverside County Department of Env Health

Violation Program: HMRRP Violation Source: CERS

Site ID: 158382

Site Name: Supreme Truck Bodies Of California

Violation Date: 9/9/2014

Citation: HSC 6.95 25508(a)(1) - California Health and Safety Code, Chapter

6.95, Section(s) 25508(a)(1)

Violation Description: Failure to complete and electronically submit a site map with all

required content.

Direction Distance

Elevation Site Database(s) EPA ID Number

#### SUPREME TRUCK BODIES OF CALIFORNIA (Continued)

1000351373

**EDR ID Number** 

Violation Notes: Returned to compliance on 10/02/2014.
Violation Division: Riverside County Department of Env Health

Violation Program: HMRRP Violation Source: CERS

Site ID: 158382

Site Name: Supreme Truck Bodies Of California

Violation Date: 9/9/2014

Citation: HSC 6.95 25508.1(a)-(e) - California Health and Safety Code, Chapter

6.95, Section(s) 25508.1(a)-(e)

Violation Description: Failure to electronically update business plan within 30 days of any

one of the following events: A 100 percent or more increase in the quantity of a previously disclosed material. Any handling of a previously undisclosed hazardous materials at or above reportable quantities. A change of business address, business ownership, or

business name.

Violation Notes: Returned to compliance on 09/25/2014.
Violation Division: Riverside County Department of Env Health

Violation Program: HMRRP
Violation Source: CERS

Site ID: 158382

Site Name: Supreme Truck Bodies Of California

Violation Date: 9/9/2014

Citation: HSC 6.95 25507 - California Health and Safety Code, Chapter 6.95,

Section(s) 25507

Violation Description: Failure to adequately establish and implement a business plan when

storing/handling a hazardous material at or above reportable

quantities.

Violation Notes: Returned to compliance on 09/25/2014.
Violation Division: Riverside County Department of Env Health

Violation Program: HMRRP Violation Source: CERS

Site ID: 158382

Site Name: Supreme Truck Bodies Of California

Violation Date: 9/9/2014

Citation: 19 CCR 6.95 25508(a)(1) - California Code of Regulations, Title 19,

Chapter 6.95, Section(s) 25508(a)(1)

Violation Description: Failure to complete and electronically submit the Business Activities

Page and/or Business Owner Operator Identification Page.

Violation Notes: Returned to compliance on 09/25/2014.
Violation Division: Riverside County Department of Env Health

Violation Program: HMRRP Violation Source: CERS

Site ID: 158382

Site Name: Supreme Truck Bodies Of California

Violation Date: 9/9/2014

Citation: 22 CCR 23 66273.34 - California Code of Regulations, Title 22, Chapter

23, Section(s) 66273.34

Violation Description: Failure to properly label the following categories of universal waste

as: 1) Each batteries or the container in which the batteries are contained as "Universal Waste-Battery(ies)". 2) Each mercury-containing equipment or the container in which the mercury-containing equipment is contained as "Universal Waste-Mercury-Containing Equipment". 3) Each Florescent lamp or the

Direction Distance Elevation

ation Site Database(s) EPA ID Number

# SUPREME TRUCK BODIES OF CALIFORNIA (Continued)

1000351373

**EDR ID Number** 

container or package in which the lamps are contained as "Universal Waste-Lamp(s)". 4) Each electronic devices or the container or pallet in or on which the electronic devices are contained as "Universal Waste-Electronic Device(s)". 5) Each CRTs or the container or pallet in or on which the CRTs are contained as "Universal Waste-CRT(s)". 6) A container of CRT glass shall be labeled or marked clearly with the following phrase: "Universal Waste-CRT glass". 7) In lieu of labeling individual electronic devices, CRTs, and/or containers of CRT glass pursuant to subsections d) through f) of this section, a universal waste handler may combine, package, and accumulate those universal wastes in appropriate containers or within a designated area

demarcated by boundaries that are clearly labeled with the applicable portion(s) of the following phrase: "Universal Waste-Electronic Device(s)/Universal Waste - CRT(s)/Universal Waste-CRT Glass".

Violation Notes: Returned to compliance on 09/22/2014.
Violation Division: Riverside County Department of Env Health

Violation Program: HW
Violation Source: CERS

Site ID: 158382

Site Name: Supreme Truck Bodies Of California

Violation Date: 9/9/2014

Citation: HSC 6.95 25508(a)(1) - California Health and Safety Code, Chapter

6.95, Section(s) 25508(a)(1)

Violation Description: Failure to establish and electronically submit an adequate emergency

response plan and procedures for a release or threatened release of a

hazardous material.

Violation Notes: Returned to compliance on 09/25/2014.

Violation Division: Riverside County Department of Env Health

Violation Program: HMRRP Violation Source: CERS

Site ID: 158382

Site Name: Supreme Truck Bodies Of California

Violation Date: 9/9/2014

Citation: HSC 6.95 25508(d) - California Health and Safety Code, Chapter 6.95,

Section(s) 25508(d)

Violation Description: Failure to complete and/or electronically submit a business plan when

storing/handling a hazardous material at or above reportable

quantities.

Violation Notes: Returned to compliance on 09/25/2014.

Violation Division: Riverside County Department of Env Health

Violation Program: HMRRP
Violation Source: CERS

Site ID: 158382

Site Name: Supreme Truck Bodies Of California

Violation Date: 9/9/2014

Citation: HSC 6.95 25508(a)(1) - California Health and Safety Code, Chapter

6.95, Section(s) 25508(a)(1)

Violation Description: Failure to complete and electronically submit hazardous material

inventory information for all reportable hazardous materials on site

at or above reportable quantities.

Violation Notes: Returned to compliance on 09/25/2014.
Violation Division: Riverside County Department of Env Health

Violation Program: HMRRP Violation Source: CERS

Direction Distance

Elevation Site Database(s) EPA ID Number

# SUPREME TRUCK BODIES OF CALIFORNIA (Continued)

1000351373

**EDR ID Number** 

Site ID: 158382

Site Name: Supreme Truck Bodies Of California

Violation Date: 9/9/2014

Citation: 22 CCR 23 66273.5 - California Code of Regulations, Title 22, Chapter

23, Section(s) 66273.5

Violation Description: Failure to properly manage mercury containing lamp bulbs which are

destined for reclamation or recycling from the date the bulbs were

first discarded or broken.

Violation Notes: Returned to compliance on 09/22/2014.
Violation Division: Riverside County Department of Env Health

Violation Program: HW
Violation Source: CERS

Site ID: 158382

Site Name: Supreme Truck Bodies Of California

Violation Date: 9/9/2014

Citation: 22 CCR 23 66273.2(b)(2) - California Code of Regulations, Title 22,

Chapter 23, Section(s) 66273.2(b)(2)

Violation Description: Failure to properly manage Mercury and Rechargeable batteries as a

universal waste.

Violation Notes: Returned to compliance on 09/22/2014.
Violation Division: Riverside County Department of Env Health

Violation Program: HW
Violation Source: CERS

Site ID: 158382

Site Name: Supreme Truck Bodies Of California

Violation Date: 9/9/2014

Citation: 22 CCR 12 66262.20 - California Code of Regulations, Title 22, Chapter

12, Section(s) 66262.20

Violation Description: Failure to prepare a hazardous waste manifest for the transport of a

hazardous waste for off-site transfer, treatment, storage, or

disposal.

Violation Notes: Returned to compliance on 09/25/2014.
Violation Division: Riverside County Department of Env Health

Violation Program: HW
Violation Source: CERS

Site ID: 158382

Site Name: Supreme Truck Bodies Of California

Violation Date: 4/6/2018

Citation: HSC 6.95 25508(a)(1) - California Health and Safety Code, Chapter

6.95, Section(s) 25508(a)(1)

Violation Description: Failure to complete and electronically submit a site map with all

required content.

Violation Notes: Returned to compliance on 04/16/2018.

Violation Division: Riverside County Department of Env Health

Violation Program: HMRRP Violation Source: CERS

Site ID: 158382

Site Name: Supreme Truck Bodies Of California

Violation Date: 4/6/2018

Citation: HSC 6.95 25508(a)(1) - California Health and Safety Code, Chapter

6.95, Section(s) 25508(a)(1)

Violation Description: Failure to complete and electronically submit hazardous material

inventory information for all reportable hazardous materials on site

Direction Distance

Elevation Site Database(s) EPA ID Number

## SUPREME TRUCK BODIES OF CALIFORNIA (Continued)

1000351373

**EDR ID Number** 

at or above reportable quantities.

Violation Notes: Returned to compliance on 04/06/2018.
Violation Division: Riverside County Department of Env Health

Violation Program: HMRRP
Violation Source: CERS

Site ID: 158382

Site Name: Supreme Truck Bodies Of California

Violation Date: 9/9/2014

Citation: 22 CCR 16 66266.130 - California Code of Regulations, Title 22,

Chapter 16, Section(s) 66266.130

Violation Description: Failure to properly handle, manage, label, and recycle used oil and

fuel filters.

Violation Notes: Returned to compliance on 09/25/2014.
Violation Division: Riverside County Department of Env Health

Violation Program: HW
Violation Source: CERS

Site ID: 158382

Site Name: Supreme Truck Bodies Of California

Violation Date: 9/9/2014

Citation: HSC 6.95 Multiple - California Health and Safety Code, Chapter 6.95,

Section(s) Multiple

Violation Description: Business Plan Program - Administration/Documentation - General

Violation Notes: Returned to compliance on 09/22/2014. [LOCAL ORDINANCE VIOLATION 104A]

NFPA 704 sign(s) have been posted appropriately.

Violation Division: Riverside County Department of Env Health

Violation Program: HMRRP Violation Source: CERS

Evaluation:

Eval General Type: Other/Unknown Eval Date: 09-11-2014

Violations Found: No

Eval Type: Other, not routine, done by local agency

Eval Notes: Not reported

Eval Division: Riverside County Department of Env Health

Eval Program: HMRRP Eval Source: CERS

Eval General Type: Compliance Evaluation Inspection

Eval Date: 09-09-2014 Violations Found: Yes

Eval Type: Routine done by local agency

Eval Notes: Not reported

Eval Division: Riverside County Department of Env Health

Eval Program: HW
Eval Source: CERS

Eval General Type: Compliance Evaluation Inspection

Eval Date: 04-05-2018

Violations Found: No

Eval Type: Routine done by local agency

Eval Notes: Not reported

Eval Division: Riverside County Department of Env Health

Eval Program: HW
Eval Source: CERS

Direction Distance

Elevation Site Database(s) EPA ID Number

### SUPREME TRUCK BODIES OF CALIFORNIA (Continued)

1000351373

**EDR ID Number** 

Eval General Type: Other/Unknown Eval Date: 04-06-2018

Violations Found: No

Eval Type: Other, not routine, done by local agency

Eval Notes: Not reported

Eval Division: Riverside County Department of Env Health

Eval Program: HW
Eval Source: CERS

Eval General Type: Compliance Evaluation Inspection

Eval Date: 04-05-2018

Violations Found: No

Eval Type: Routine done by local agency

Eval Notes: Not reported

Eval Division: Riverside County Department of Env Health

Eval Program: HMRRP Eval Source: CERS

Eval General Type: Other/Unknown Eval Date: 04-06-2018

Violations Found: Yes

Eval Type: Other, not routine, done by local agency

Eval Notes: Not reported

Eval Division: Riverside County Department of Env Health

Eval Program: HMRRP Eval Source: CERS

Eval General Type: Compliance Evaluation Inspection

Eval Date: 09-09-2014 Violations Found: Yes

Eval Type: Routine done by local agency

Eval Notes: Not reported

Eval Division: Riverside County Department of Env Health

Eval Program: HMRRP Eval Source: CERS

Enforcement Action:

Site ID: 158382

Site Name: Supreme Truck Bodies Of California Site Address: 22135 ALESSANDRO BLVD

Site City: MORENO VALLEY

 Site Zip:
 92553

 Enf Action Date:
 09-09-2014

Enf Action Type: Notice of Violation (Unified Program)

Enf Action Description: Notice of Violation Issued by the Inspector at the Time of Inspection

Enf Action Notes: Not reported

Enf Action Division: Riverside County Department of Env Health

Enf Action Program: HMRRP Enf Action Source: CERS

Site ID: 158382

Site Name: Supreme Truck Bodies Of California Site Address: 22135 ALESSANDRO BLVD

Site City: MORENO VALLEY

 Site Zip:
 92553

 Enf Action Date:
 09-09-2014

Enf Action Type: Notice of Violation (Unified Program)

Direction Distance

**EDR ID Number** Elevation Site Database(s) **EPA ID Number** 

## SUPREME TRUCK BODIES OF CALIFORNIA (Continued)

1000351373

Enf Action Description: Notice of Violation Issued by the Inspector at the Time of Inspection

Enf Action Notes: Not reported

Enf Action Division: Riverside County Department of Env Health

Enf Action Program: HW Enf Action Source: **CERS** 

Coordinates:

Site ID: 158382

Facility Name: Supreme Truck Bodies Of California

Env Int Type Code: **HWG** Program ID: 10320424 Coord Name: Not reported

Ref Point Type Desc: Center of a facility or station.

Latitude: 33.915880 Longitude: -117.275420

Affiliation:

Affiliation Type Desc: Facility Mailing Address Mailing Address **Entity Name:** Entity Title: Not reported

Affiliation Address: 22135 Alessandro Blvd

Affiliation City: Moreno Valley

Affiliation State: CA

Affiliation Country: Not reported 92553 Affiliation Zip: Affiliation Phone: Not reported

Property Owner Affiliation Type Desc: Supreme Corp **Entity Name:** Entity Title: Not reported

Affiliation Address: 22135 Alessandro Blvd

Affiliation City: Moreno Valley

Affiliation State:

Affiliation Country: **United States** Affiliation Zip: 92553

Affiliation Phone: (951) 656-6101

Affiliation Type Desc: **Public Contact** Entity Name: Charlie Trulillo Entity Title: Not reported

Affiliation Address: 22135 ALESSANDRO BLVD.

Affiliation City: MORENO VALLEY

Affiliation State: CA

Affiliation Country: Not reported Affiliation Zip: 92553 Affiliation Phone: 9516566101

Affiliation Type Desc: **Technical Contact** Entity Name: Charlie Trulillo Entity Title: Not reported

22135 ALESSANDRO BLVD. Affiliation Address:

MORENO VALLEY Affiliation City:

Affiliation State:

Affiliation Country: Not reported Affiliation Zip: 92553 Affiliation Phone: 9516566101

Direction Distance

Elevation Site Database(s) EPA ID Number

## SUPREME TRUCK BODIES OF CALIFORNIA (Continued)

1000351373

**EDR ID Number** 

Affiliation Type Desc: Environmental Contact

Entity Name: Charlie Trujillo Entity Title: Not reported

Affiliation Address: 22135 Alessandro Blvd

Affiliation City: Moreno Valley

Affiliation State: CA

Affiliation Country: Not reported Affiliation Zip: 92553
Affiliation Phone: Not reported

Affiliation Type Desc: Identification Signer Entity Name: Charlie Trujillo Entity Title: Safety Manager Affiliation Address: Not reported Affiliation City: Not reported Not reported Affiliation State: Affiliation Country: Not reported Affiliation Zip: Not reported Affiliation Phone: Not reported

Affiliation Type Desc: Operator Entity Name: Supreme Truck **Entity Title:** Not reported Affiliation Address: Not reported Affiliation City: Not reported Affiliation State: Not reported Affiliation Country: Not reported Affiliation Zip: Not reported

Affiliation Type Desc: Company Official Entity Name: Jaime Ulloa

Entity Title: Regional Manufacturing Director Affiliation Address: 22135 ALESSANDRO BLVD.

(951) 656-6101

Affiliation City: MORENO VALLEY

Affiliation State: CA

Affiliation Phone:

Affiliation Country: Not reported
Affiliation Zip: 92553
Affiliation Phone: Not reported

Affiliation Type Desc: CUPA District

Entity Name: Riverside Cnty Env Health

Entity Title: Not reported

Affiliation Address: 4065 County Circle Drive, Room 104

Affiliation City: Riverside
Affiliation State: CA

Affiliation Country: Not reported Affiliation Zip: 92503

Affiliation Phone: (951) 358-5055

Affiliation Type Desc: Parent Company

Entity Name: WABASH NATIONAL CORP

Entity Title: Not reported

Affiliation Address: 22135 ALESSANDRO BLVD.

Affiliation City: MORENO VALLEY

Affiliation State: CA

Affiliation Country: Not reported

Direction Distance

Elevation Site Database(s) EPA ID Number

## SUPREME TRUCK BODIES OF CALIFORNIA (Continued)

1000351373

**EDR ID Number** 

Affiliation Zip: 92553
Affiliation Phone: Not reported

Affiliation Type Desc: **Document Preparer Entity Name:** Charlie Trujillo Entity Title: Not reported Not reported Affiliation Address: Affiliation City: Not reported Affiliation State: Not reported Affiliation Country: Not reported Affiliation Zip: Not reported Affiliation Phone: Not reported

Affiliation Type Desc: Legal Owner

Entity Name: Supreme Truck Bodies Of CA

Entity Title: Not reported

Affiliation Address: 22135 Alessandro Blvd

Affiliation City: Moreno Valley

Affiliation State: CA

Affiliation Country: United States
Affiliation Zip: 92553

Affiliation Phone: (951) 656-6101

Affiliation Type Desc: Parent Corporation

Entity Name: Supreme Truck Bodies Of California

Entity Title: Not reported
Affiliation Address: Not reported
Affiliation City: Not reported
Affiliation State: Not reported
Affiliation Country: Not reported
Affiliation Zip: Not reported
Affiliation Phone: Not reported

Name: SUPREME TRUCK BODIES OF CALIFORNIA

Address: 22135 ALESSANDRO BLVD City,State,Zip: MORENO VALLEY, CA 92553

Site ID: 158382

CERS ID: 92553SPRMT22135
CERS Description: Toxic Release Inventory

Violations:

Site ID: 158382

Site Name: Supreme Truck Bodies Of California

Violation Date: 9/9/2014

Citation: 22 CCR 23 66273.2(a) - California Code of Regulations, Title 22,

Chapter 23, Section(s) 66273.2(a)

Violation Description: Failure to properly manage small sealed lead batteries destined for

reclamation or recycling.

Violation Notes: Returned to compliance on 09/22/2014.
Violation Division: Riverside County Department of Env Health

Violation Program: HW
Violation Source: CERS

Site ID: 158382

Site Name: Supreme Truck Bodies Of California

Violation Date: 9/9/2014

Citation: HSC 6.95 25508.2 - California Health and Safety Code, Chapter 6.95,

Map ID MAP FINDINGS
Direction

Distance

Elevation Site Database(s) EPA ID Number

# SUPREME TRUCK BODIES OF CALIFORNIA (Continued)

1000351373

**EDR ID Number** 

Section(s) 25508.2

Violation Description: Failure to annually review and electronically certify that the

business plan is complete, accurate, and up-to-date.

Violation Notes: Returned to compliance on 09/25/2014.
Violation Division: Riverside County Department of Env Health

Violation Program: HMRRP
Violation Source: CERS

Site ID: 158382

Site Name: Supreme Truck Bodies Of California

Violation Date: 9/9/2014

Citation: HSC 6.95 25508(a)(1) - California Health and Safety Code, Chapter

6.95, Section(s) 25508(a)(1)

Violation Description: Failure to complete and electronically submit a site map with all

required content.

Violation Notes: Returned to compliance on 10/02/2014.
Violation Division: Riverside County Department of Env Health

Violation Program: HMRRP Violation Source: CERS

Site ID: 158382

Site Name: Supreme Truck Bodies Of California

Violation Date: 9/9/2014

Citation: HSC 6.95 25508.1(a)-(e) - California Health and Safety Code, Chapter

6.95, Section(s) 25508.1(a)-(e)

Violation Description: Failure to electronically update business plan within 30 days of any

one of the following events: A 100 percent or more increase in the quantity of a previously disclosed material. Any handling of a previously undisclosed hazardous materials at or above reportable quantities. A change of business address, business ownership, or

business name.

Violation Notes: Returned to compliance on 09/25/2014.

Violation Division: Riverside County Department of Env Health

Violation Program: HMRRP Violation Source: CERS

Site ID: 158382

Site Name: Supreme Truck Bodies Of California

Violation Date: 9/9/2014

Citation: HSC 6.95 25507 - California Health and Safety Code, Chapter 6.95,

Section(s) 25507

Violation Description: Failure to adequately establish and implement a business plan when

storing/handling a hazardous material at or above reportable

quantities.

Violation Notes: Returned to compliance on 09/25/2014.
Violation Division: Riverside County Department of Env Health

Violation Program: HMRRP Violation Source: CERS

Site ID: 158382

Site Name: Supreme Truck Bodies Of California

Violation Date: 9/9/2014

Citation: 19 CCR 6.95 25508(a)(1) - California Code of Regulations, Title 19,

Chapter 6.95, Section(s) 25508(a)(1)

Violation Description: Failure to complete and electronically submit the Business Activities

Page and/or Business Owner Operator Identification Page.

Violation Notes: Returned to compliance on 09/25/2014.

Direction Distance

Elevation Site Database(s) EPA ID Number

## SUPREME TRUCK BODIES OF CALIFORNIA (Continued)

1000351373

**EDR ID Number** 

Violation Division: Riverside County Department of Env Health

Violation Program: HMRRP
Violation Source: CERS

Site ID: 158382

Site Name: Supreme Truck Bodies Of California

Violation Date: 9/9/2014

Citation: 22 CCR 23 66273.34 - California Code of Regulations, Title 22, Chapter

23, Section(s) 66273.34

Violation Description: Failure to properly label the following categories of universal waste

as: 1) Each batteries or the container in which the batteries are

contained as "Universal Waste-Battery(ies)". 2) Each mercury-containing equipment or the container in which the mercury-containing equipment is contained as "Universal Waste-Mercury-Containing Equipment". 3) Each Florescent lamp or the container or package in which the lamps are contained as "Universal Waste-Lamp(s)". 4) Each electronic devices or the container or pallet in or on which the electronic devices are contained as "Universal Waste-Electronic Device(s)". 5) Each CRTs or the container or pallet in or on which the CRTs are contained as "Universal Waste-CRT(s)". 6) A container of CRT glass shall be labeled or marked clearly with the following phrase: "Universal Waste-CRT glass". 7) In lieu of labeling

waste handler may combine, package, and accumulate those universal wastes in appropriate containers or within a designated area demarcated by boundaries that are clearly labeled with the applicable portion(s) of the following phrase: "Universal Waste-Electronic Device(s)/Universal Waste - CRT(s)/Universal Waste-CRT Glass".

individual electronic devices, CRTs, and/or containers of CRT glass pursuant to subsections d) through f) of this section, a universal

Violation Notes: Returned to compliance on 09/22/2014.
Violation Division: Riverside County Department of Env Health

Violation Program: HW
Violation Source: CERS

Site ID: 158382

Site Name: Supreme Truck Bodies Of California

Violation Date: 9/9/2014

Citation: HSC 6.95 25508(a)(1) - California Health and Safety Code, Chapter

6.95, Section(s) 25508(a)(1)

Violation Description: Failure to establish and electronically submit an adequate emergency

response plan and procedures for a release or threatened release of a

hazardous material.

Violation Notes: Returned to compliance on 09/25/2014.

Violation Division: Riverside County Department of Env Health

Violation Program: HMRRP
Violation Source: CERS

Site ID: 158382

Site Name: Supreme Truck Bodies Of California

Violation Date: 9/9/2014

Citation: HSC 6.95 25508(d) - California Health and Safety Code, Chapter 6.95,

Section(s) 25508(d)

Violation Description: Failure to complete and/or electronically submit a business plan when

storing/handling a hazardous material at or above reportable

quantities.

Violation Notes: Returned to compliance on 09/25/2014.
Violation Division: Riverside County Department of Env Health

Direction Distance

Elevation Site Database(s) EPA ID Number

## SUPREME TRUCK BODIES OF CALIFORNIA (Continued)

1000351373

**EDR ID Number** 

Violation Program: HMRRP Violation Source: CERS

Site ID: 158382

Site Name: Supreme Truck Bodies Of California

Violation Date: 9/9/2014

Citation: HSC 6.95 25508(a)(1) - California Health and Safety Code, Chapter

6.95, Section(s) 25508(a)(1)

Violation Description: Failure to complete and electronically submit hazardous material

inventory information for all reportable hazardous materials on site

at or above reportable quantities.

Violation Notes: Returned to compliance on 09/25/2014.
Violation Division: Riverside County Department of Env Health

Violation Program: HMRRP Violation Source: CERS

Site ID: 158382

Site Name: Supreme Truck Bodies Of California

Violation Date: 9/9/2014

Citation: 22 CCR 23 66273.5 - California Code of Regulations, Title 22, Chapter

23, Section(s) 66273.5

Violation Description: Failure to properly manage mercury containing lamp bulbs which are

destined for reclamation or recycling from the date the bulbs were

first discarded or broken.

Violation Notes: Returned to compliance on 09/22/2014.
Violation Division: Riverside County Department of Env Health

Violation Program: HW
Violation Source: CERS

Site ID: 158382

Site Name: Supreme Truck Bodies Of California

Violation Date: 9/9/2014

Citation: 22 CCR 23 66273.2(b)(2) - California Code of Regulations, Title 22,

Chapter 23, Section(s) 66273.2(b)(2)

Violation Description: Failure to properly manage Mercury and Rechargeable batteries as a

universal waste.

Violation Notes: Returned to compliance on 09/22/2014.
Violation Division: Riverside County Department of Env Health

Violation Program: HW
Violation Source: CERS

Site ID: 158382

Site Name: Supreme Truck Bodies Of California

Violation Date: 9/9/2014

Citation: 22 CCR 12 66262.20 - California Code of Regulations, Title 22, Chapter

12, Section(s) 66262.20

Violation Description: Failure to prepare a hazardous waste manifest for the transport of a

hazardous waste for off-site transfer, treatment, storage, or

disposal.

Violation Notes: Returned to compliance on 09/25/2014.
Violation Division: Riverside County Department of Env Health

Violation Program: HW
Violation Source: CERS

Site ID: 158382

Site Name: Supreme Truck Bodies Of California

Violation Date: 4/6/2018

Map ID MAP FINDINGS Direction

Distance

**EDR ID Number** Elevation Site Database(s) **EPA ID Number** 

## SUPREME TRUCK BODIES OF CALIFORNIA (Continued)

1000351373

Citation: HSC 6.95 25508(a)(1) - California Health and Safety Code, Chapter

6.95, Section(s) 25508(a)(1)

Failure to complete and electronically submit a site map with all Violation Description:

required content.

Violation Notes: Returned to compliance on 04/16/2018. Violation Division: Riverside County Department of Env Health

Violation Program: **HMRRP** Violation Source: **CERS** 

Site ID: 158382

Site Name: Supreme Truck Bodies Of California

Violation Date: 4/6/2018

Citation: HSC 6.95 25508(a)(1) - California Health and Safety Code, Chapter

6.95, Section(s) 25508(a)(1)

Violation Description: Failure to complete and electronically submit hazardous material

inventory information for all reportable hazardous materials on site

at or above reportable quantities.

Violation Notes: Returned to compliance on 04/06/2018. Violation Division: Riverside County Department of Env Health

Violation Program: **HMRRP** Violation Source: **CERS** 

Site ID: 158382

Site Name: Supreme Truck Bodies Of California

Violation Date: 9/9/2014

Citation: 22 CCR 16 66266.130 - California Code of Regulations, Title 22,

Chapter 16, Section(s) 66266.130

Violation Description: Failure to properly handle, manage, label, and recycle used oil and

fuel filters.

Violation Notes: Returned to compliance on 09/25/2014. Riverside County Department of Env Health Violation Division:

Violation Program: HW Violation Source: **CERS** 

Site ID: 158382

Site Name: Supreme Truck Bodies Of California

Violation Date: 9/9/2014

Citation: HSC 6.95 Multiple - California Health and Safety Code, Chapter 6.95,

Section(s) Multiple

Violation Description: Business Plan Program - Administration/Documentation - General

Violation Notes: Returned to compliance on 09/22/2014. [LOCAL ORDINANCE VIOLATION 104A]

NFPA 704 sign(s) have been posted appropriately.

Violation Division: Riverside County Department of Env Health

Violation Program: **HMRRP** Violation Source: **CERS** 

Evaluation:

Eval General Type: Other/Unknown 09-11-2014 Eval Date:

Violations Found: No

Eval Type: Other, not routine, done by local agency

**Eval Notes:** Not reported

Riverside County Department of Env Health **Eval Division:** 

Eval Program: **HMRRP Eval Source: CERS** 

Eval General Type: Compliance Evaluation Inspection

Direction Distance

Elevation Site Database(s) EPA ID Number

## SUPREME TRUCK BODIES OF CALIFORNIA (Continued)

1000351373

**EDR ID Number** 

Eval Date: 09-09-2014

Violations Found: Yes

Eval Type: Routine done by local agency

Eval Notes: Not reported

Eval Division: Riverside County Department of Env Health

Eval Program: HW Eval Source: CERS

Eval General Type: Compliance Evaluation Inspection

Eval Date: 04-05-2018

Violations Found: No

Eval Type: Routine done by local agency

Eval Notes: Not reported

Eval Division: Riverside County Department of Env Health

Eval Program: HW Eval Source: CERS

Eval General Type: Other/Unknown Eval Date: 04-06-2018

Violations Found: No

Eval Type: Other, not routine, done by local agency

Eval Notes: Not reported

Eval Division: Riverside County Department of Env Health

Eval Program: HW
Eval Source: CERS

Eval General Type: Compliance Evaluation Inspection

Eval Date: 04-05-2018

Violations Found: No

Eval Type: Routine done by local agency

Eval Notes: Not reported

Eval Division: Riverside County Department of Env Health

Eval Program: HMRRP Eval Source: CERS

Eval General Type: Other/Unknown
Eval Date: 04-06-2018

Violations Found: Yes

Eval Type: Other, not routine, done by local agency

Eval Notes: Not reported

Eval Division: Riverside County Department of Env Health

Eval Program: HMRRP Eval Source: CERS

Eval General Type: Compliance Evaluation Inspection

Eval Date: 09-09-2014

Violations Found: Yes

Eval Type: Routine done by local agency

Eval Notes: Not reported

Eval Division: Riverside County Department of Env Health

Eval Program: HMRRP Eval Source: CERS

**Enforcement Action:** 

Site ID: 158382

Site Name: Supreme Truck Bodies Of California

Site Address: 22135 ALESSANDRO BLVD

Direction Distance

Elevation Site Database(s) EPA ID Number

#### SUPREME TRUCK BODIES OF CALIFORNIA (Continued)

1000351373

**EDR ID Number** 

Site City: MORENO VALLEY

 Site Zip:
 92553

 Enf Action Date:
 09-09-2014

Enf Action Type: Notice of Violation (Unified Program)

Enf Action Description: Notice of Violation Issued by the Inspector at the Time of Inspection

Enf Action Notes: Not reported

Enf Action Division: Riverside County Department of Env Health

Enf Action Program: HMRRP Enf Action Source: CERS

Site ID: 158382

Site Name: Supreme Truck Bodies Of California
Site Address: 22135 ALESSANDRO BLVD

Site City: MORENO VALLEY

Site Zip: 92553 Enf Action Date: 92503

Enf Action Type: Notice of Violation (Unified Program)

Enf Action Description: Notice of Violation Issued by the Inspector at the Time of Inspection

Enf Action Notes: Not reported

Enf Action Division: Riverside County Department of Env Health

Enf Action Program: HW
Enf Action Source: CERS

Coordinates:

Site ID: 158382

Facility Name: Supreme Truck Bodies Of California

Env Int Type Code: HWG
Program ID: 10320424
Coord Name: Not reported

Ref Point Type Desc: Center of a facility or station.

Latitude: 33.915880 Longitude: -117.275420

Affiliation:

Affiliation Type Desc: Facility Mailing Address
Entity Name: Mailing Address
Entity Title: Not reported

Affiliation Address: 22135 Alessandro Blvd

Affiliation City: Moreno Valley

Affiliation State: CA

Affiliation Country: Not reported
Affiliation Zip: 92553
Affiliation Phone: Not reported

Affiliation Type Desc: Property Owner
Entity Name: Supreme Corp
Entity Title: Not reported

Affiliation Address: 22135 Alessandro Blvd

Affiliation City: Moreno Valley

Affiliation State: CA

Affiliation Country: United States
Affiliation Zip: 92553
Affiliation Phone: (951) 656-6101

Affiliation Type Desc: Public Contact Entity Name: Charlie Trulillo

Direction Distance

Elevation Site Database(s) EPA ID Number

#### SUPREME TRUCK BODIES OF CALIFORNIA (Continued)

1000351373

**EDR ID Number** 

Entity Title: Not reported

Affiliation Address: 22135 ALESSANDRO BLVD.

Affiliation City: MORENO VALLEY

Affiliation State: CA

Affiliation Country: Not reported Affiliation Zip: 92553
Affiliation Phone: 9516566101

Affiliation Type Desc: Technical Contact
Entity Name: Charlie Trulillo
Entity Title: Not reported

Affiliation Address: 22135 ALESSANDRO BLVD.

Affiliation City: MORENO VALLEY

Affiliation State: CA

Affiliation Country: Not reported Affiliation Zip: 92553
Affiliation Phone: 9516566101

Affiliation Type Desc: Environmental Contact

Entity Name: Charlie Trujillo Entity Title: Not reported

Affiliation Address: 22135 Alessandro Blvd

Affiliation City: Moreno Valley

Affiliation State: CA

Affiliation Country: Not reported Affiliation Zip: 92553
Affiliation Phone: Not reported

Identification Signer Affiliation Type Desc: **Entity Name:** Charlie Trujillo Entity Title: Safety Manager Affiliation Address: Not reported Affiliation City: Not reported Affiliation State: Not reported Affiliation Country: Not reported Affiliation Zip: Not reported Affiliation Phone: Not reported

Affiliation Type Desc: Operator Supreme Truck Entity Name: Entity Title: Not reported Affiliation Address: Not reported Affiliation City: Not reported Not reported Affiliation State: Affiliation Country: Not reported Not reported Affiliation Zip: Affiliation Phone: (951) 656-6101

Affiliation Type Desc: Company Official Entity Name: Jaime Ulloa

Entity Title: Regional Manufacturing Director Affiliation Address: 22135 ALESSANDRO BLVD.

Affiliation City: MORENO VALLEY

Affiliation State: CA

Affiliation Country: Not reported Affiliation Zip: 92553
Affiliation Phone: Not reported

Distance

Elevation Site Database(s) EPA ID Number

## SUPREME TRUCK BODIES OF CALIFORNIA (Continued)

1000351373

**EDR ID Number** 

Affiliation Type Desc: CUPA District

Entity Name: Riverside Cnty Env Health

Entity Title: Not reported

Affiliation Address: 4065 County Circle Drive, Room 104

Affiliation City: Riverside
Affiliation State: CA
Affiliation Country: Not reported
Affiliation Zip: 92503

Affiliation Phone: (951) 358-5055

Affiliation Type Desc: Parent Company

Entity Name: WABASH NATIONAL CORP

Entity Title: Not reported

Affiliation Address: 22135 ALESSANDRO BLVD.

Affiliation City: MORENO VALLEY

Affiliation State: CA

Affiliation Country: Not reported
Affiliation Zip: 92553
Affiliation Phone: Not reported

Affiliation Type Desc: **Document Preparer** Entity Name: Charlie Trujillo **Entity Title:** Not reported Affiliation Address: Not reported Affiliation City: Not reported Not reported Affiliation State: Affiliation Country: Not reported Affiliation Zip: Not reported Affiliation Phone: Not reported

Affiliation Type Desc: Legal Owner

Entity Name: Supreme Truck Bodies Of CA

Entity Title: Not reported

Affiliation Address: 22135 Alessandro Blvd

Affiliation City: Moreno Valley

Affiliation State: CA

Affiliation Country: United States
Affiliation Zip: 92553

Affiliation Phone: (951) 656-6101

Affiliation Type Desc: Parent Corporation

Entity Name: Supreme Truck Bodies Of California

Entity Title: Not reported
Affiliation Address: Not reported
Affiliation City: Not reported
Affiliation State: Not reported
Affiliation Country: Not reported
Affiliation Zip: Not reported
Affiliation Phone: Not reported

Name: ROHR IND INC

Address: 22135 ALESSANDRO BOULEVARD City, State, Zip: MORENO VALLEY, CA 92553-8215

Site ID: 490806 CERS ID: 110012430084

CERS Description: US EPA Air Emission Inventory System (EIS)

Direction Distance

**EDR ID Number** Elevation Site Database(s) **EPA ID Number** 

### SUPREME TRUCK BODIES OF CALIFORNIA (Continued)

1000351373

Name: SUPREME TRUCK BODIES 22135 ALESSANDRO BLVD Address: City,State,Zip: MORENO VALLEY, CA 92553

Site ID: 543686 CERS ID: 865482

**CERS** Description: Industrial Facility Storm Water

Affiliation:

Owner/Operator Affiliation Type Desc: Entity Name: Supreme Truck Bodies **Entity Title:** Operator

Affiliation Address: 22135 Alessandro Blvd

Affiliation City: Moreno Valley

Affiliation State: CA

Affiliation Country: Not reported Affiliation Zip: 92553 Affiliation Phone: Not reported

LUST ARCO AM/PM S103821075

wsw 2624 ALESSANDRO BLVD **SWEEPS UST** N/A 1/4-1/2 RIVERSIDE, CA 92508 Cortese **CERS** 

0.287 mi.

D19

1515 ft. Site 3 of 4 in cluster D

Relative: RIVERSIDE CO. LUST:

Lower Name: ARCO #6345 Address: 2624 E ALESSANDRO BLVD

Actual: City,State,Zip: RIVERSIDE, CA 1531 ft.

**RIVERSIDE** Region: Facility ID: 970696 Employee: **Briones-LOP** 

Site Closed: Referred to Water Board Drinking Water Aquifer affected Case Type: Facility Status: closed/action completed

Casetype Decode: An Aquifer used for Drinking Water supply has been contaminated.

Fstatus Decode: Closed/Action completed

SWEEPS UST:

ARCO AM/PM Name:

Address: 2624 ALESSANDRO BLVD

City: **RIVERSIDE** Status: Active Comp Number: 1927 Number:

Board Of Equalization: 44-034702 Referral Date: 03-24-93 03-24-93 Action Date: Created Date: 03-24-93 Owner Tank Id: 625116

SWRCB Tank Id: 33-000-001927-000001

Tank Status: Α 10000 Capacity: Active Date: 03-24-93 Tank Use: M.V. FUEL

STG:

**REG UNLEADED** Content:

Number Of Tanks:

Direction
Distance

Elevation Site Database(s) EPA ID Number

#### ARCO AM/PM (Continued)

S103821075

**EDR ID Number** 

Name: ARCO AM/PM

Address: 2624 ALESSANDRO BLVD

City: RIVERSIDE Status: Active Comp Number: 1927 Number: 1

 Board Of Equalization:
 44-034702

 Referral Date:
 03-24-93

 Action Date:
 03-24-93

 Created Date:
 03-24-93

 Owner Tank Id:
 625112

SWRCB Tank Id: 33-000-001927-000002

Tank Status: A
Capacity: 10000
Active Date: 03-24-93
Tank Use: M.V. FUEL

STG: P

Content: REG UNLEADED Number Of Tanks: Not reported

Name: ARCO AM/PM

Address: 2624 ALESSANDRO BLVD

City: RIVERSIDE Status: Active Comp Number: 1927 Number: 1 Board Of Equalization: 44-034702 Referral Date: 03-24-93

Referral Date: 03-24-93
Action Date: 03-24-93
Created Date: 03-24-93
Owner Tank Id: 625115

SWRCB Tank Id: 33-000-001927-000003

 Tank Status:
 A

 Capacity:
 10000

 Active Date:
 03-24-93

 Tank Use:
 M.V. FUEL

STG: P

Content: PRM UNLEADED Number Of Tanks: Not reported

Name: ARCO AM/PM

Address: 2624 ALESSANDRO BLVD

City: RIVERSIDE
Status: Active
Comp Number: 1927
Number: 1

 Board Of Equalization:
 44-034702

 Referral Date:
 03-24-93

 Action Date:
 03-24-93

 Created Date:
 03-24-93

 Owner Tank Id:
 625114

SWRCB Tank Id: 33-000-001927-000004

Tank Status: A
Capacity: 10000
Active Date: 03-24-93
Tank Use: M.V. FUEL

STG: F

Direction Distance

**EDR ID Number** Elevation Site Database(s) **EPA ID Number** 

ARCO AM/PM (Continued) S103821075

Content: **REG UNLEADED** Number Of Tanks: Not reported

CORTESE:

Name: ARCO #6345

2624 E ALESSANDRO BLVD Address: RIVERSIDE, CA 92508 City, State, Zip:

**CORTESE** Region: Envirostor Id: Not reported Global ID: T0606500497

Site/Facility Type: LUST CLEANUP SITE Cleanup Status: **OPEN - REMEDIATION** 

Status Date: Not reported Site Code: Not reported Latitude: Not reported Not reported Longitude: Not reported Owner: Enf Type: Not reported Swat R: Not reported Flag: active Order No: Not reported Not reported Waste Discharge System No: Effective Date: Not reported Region 2: Not reported WID Id: Not reported Solid Waste Id No: Not reported Not reported Waste Management Uit Name: File Name: Active Open

CERS:

Name: ARCO #6345

Address: 2624 E ALESSANDRO BLVD City, State, Zip: RIVERSIDE, CA 92508

211390 Site ID: CERS ID: T0606500497

CERS Description: Leaking Underground Storage Tank Cleanup Site

Affiliation:

Affiliation Type Desc: Regional Board Caseworker

Entity Name: VALERIE JAHN-BULL - SANTA ANA RWQCB (REGION 8)

Entity Title: Not reported

Affiliation Address: 3737 MAIN STREET, SUITE 500

Affiliation City: **RIVERSIDE** 

Affiliation State: CA

Affiliation Country: Not reported Affiliation Zip: Not reported 9517824903 Affiliation Phone:

Direction Distance

Elevation Site Database(s) EPA ID Number

D20 ARCO #6345 LUST S113155134
WSW 2624 E ALESSANDRO BLVD N/A

WSW 2624 E ALESSANDRO BLVD 1/4-1/2 RIVERSIDE, CA 92508

0.287 mi.

1515 ft. Site 4 of 4 in cluster D

Relative: LUST:
Lower Name: ARCO #6345

Actual:Address:2624 E ALESSANDRO BLVD1531 ft.City,State,Zip:RIVERSIDE, CA 92508

Lead Agency: SANTA ANA RWQCB (REGION 8)

Case Type: LUST Cleanup Site

Geo Track: http://geotracker.waterboards.ca.gov/profile\_report.asp?global\_id=T0606500497

 Global Id:
 T0606500497

 Latitude:
 33.9172239662441

 Longitude:
 -117.28568315506

 Status:
 Open - Remediation

Status Date: 11/30/2007
Case Worker: Not reported
RB Case Number: 083303023T
Local Agency: Not reported
File Location: Local Agency
Local Case Number: Not reported

Potential Media Affect: Aquifer used for drinking water supply

Potential Contaminants of Concern: Gasoline

Site History: Environmental reports pertaining to subsurface investigations/testing

and site remediation performed in conjunction with this project, as well as the Regional Board case file, should be reviewed in their entirety to obtain further details regarding this cleanup effort.

Regional Board staff are not responsible for the accuracy of any professional interpretations provided in reports submitted by

consultants working for the responsible party.

LUST:

Global Id: T0606500497

Contact Type: Regional Board Caseworker

Contact Name: KYLE WRIGHT

Organization Name: SANTA ANA RWQCB (REGION 8)

Address: 3737 Main Street, Ste. 500

City: RIVERSIDE

Email: kyle.wright@waterboards.ca.gov

Phone Number: 9513206370

LUST:

 Global Id:
 T0606500497

 Action Type:
 ENFORCEMENT

 Date:
 01/25/2018

 Action:
 File review

 Global Id:
 T0606500497

 Action Type:
 ENFORCEMENT

 Date:
 07/01/2017

Action: Referral to Regional Board - #RCDEH notification letters

 Global Id:
 T0606500497

 Action Type:
 ENFORCEMENT

 Date:
 11/16/2017

 Action:
 File review

Distance Elevation

tion Site Database(s) EPA ID Number

ARCO #6345 (Continued) S113155134

 Global Id:
 T0606500497

 Action Type:
 Other

 Date:
 07/09/1997

 Action:
 Leak Reported

Global Id: T0606500497
Action Type: RESPONSE
Date: 02/14/2009

Action: Interim Remedial Action Report

Global Id: T0606500497
Action Type: RESPONSE
Date: 10/15/2012

Action: Monitoring Report - Quarterly

 Global Id:
 T0606500497

 Action Type:
 RESPONSE

 Date:
 01/15/2013

Action: Monitoring Report - Quarterly

Global Id: T0606500497
Action Type: RESPONSE
Date: 04/15/2013

Action: Monitoring Report - Annually

 Global Id:
 T0606500497

 Action Type:
 RESPONSE

 Date:
 07/15/2013

Action: Monitoring Report - Quarterly

 Global Id:
 T0606500497

 Action Type:
 ENFORCEMENT

 Date:
 07/01/2017

Action: File review - #RCDEH SITE SUMMARY

 Global Id:
 T0606500497

 Action Type:
 ENFORCEMENT

 Date:
 03/05/2015

Action: Waste Discharge Requirements

 Global Id:
 T0606500497

 Action Type:
 ENFORCEMENT

 Date:
 08/07/2017

 Action:
 Staff Letter

Global Id: T0606500497
Action Type: ENFORCEMENT
Date: 04/22/2019

Action: Technical Correspondence / Assistance / Other

 Global Id:
 T0606500497

 Action Type:
 ENFORCEMENT

 Date:
 02/03/2020

Action: Email Correspondence

Global Id: T0606500497
Action Type: ENFORCEMENT

Direction Distance Elevation

Site Database(s) EPA ID Number

ARCO #6345 (Continued) S113155134

Date: 02/24/2020 Action: Staff Letter

 Global Id:
 T0606500497

 Action Type:
 RESPONSE

 Date:
 08/24/2007

 Action:
 Other Workplan

 Global Id:
 T0606500497

 Action Type:
 RESPONSE

 Date:
 05/13/2013

 Action:
 Correspondence

 Global Id:
 T0606500497

 Action Type:
 RESPONSE

 Date:
 10/15/2013

Action: Monitoring Report - Quarterly

 Global Id:
 T0606500497

 Action Type:
 ENFORCEMENT

 Date:
 08/13/2009

Action: Staff Letter - #RCDEH081309

 Global Id:
 T0606500497

 Action Type:
 ENFORCEMENT

 Date:
 04/10/2015

Action: Staff Letter - #RCDEH#041015

Global Id: T0606500497
Action Type: ENFORCEMENT
Date: 02/25/2014

Action: Staff Letter - #RCDEH#022514

 Global Id:
 T0606500497

 Action Type:
 ENFORCEMENT

 Date:
 08/07/2019

 Action:
 Staff Letter

 Global Id:
 T0606500497

 Action Type:
 ENFORCEMENT

 Date:
 03/18/2019

 Action:
 File review

Global Id: T0606500497
Action Type: ENFORCEMENT
Date: 06/03/2019

Action: Technical Correspondence / Assistance / Other

Global Id: T0606500497
Action Type: RESPONSE
Date: 01/15/2009

Action: Monitoring Report - Quarterly

 Global Id:
 T0606500497

 Action Type:
 RESPONSE

 Date:
 10/15/2008

Action: Monitoring Report - Quarterly

Direction Distance Elevation

vation Site Database(s) EPA ID Number

ARCO #6345 (Continued) S113155134

 Global Id:
 T0606500497

 Action Type:
 RESPONSE

 Date:
 03/31/2014

Action: Other Report / Document

 Global Id:
 T0606500497

 Action Type:
 RESPONSE

 Date:
 06/02/2014

Action: Pilot Study/ Treatability Report

 Global Id:
 T0606500497

 Action Type:
 RESPONSE

 Date:
 07/15/2014

Action: Monitoring Report - Quarterly

 Global Id:
 T0606500497

 Action Type:
 RESPONSE

 Date:
 01/15/2015

Action: Monitoring Report - Quarterly

 Global Id:
 T0606500497

 Action Type:
 RESPONSE

 Date:
 04/15/2015

Action: Monitoring Report - Annually

 Global Id:
 T0606500497

 Action Type:
 RESPONSE

 Date:
 07/15/2015

Action: Monitoring Report - Quarterly

 Global Id:
 T0606500497

 Action Type:
 RESPONSE

 Date:
 10/15/2015

Action: Other Report / Document

 Global Id:
 T0606500497

 Action Type:
 ENFORCEMENT

 Date:
 01/22/2015

Action: Staff Letter - #RCDEH#012215

 Global Id:
 T0606500497

 Action Type:
 RESPONSE

 Date:
 01/15/2009

Action: Monitoring Report - Quarterly

Global Id: T0606500497
Action Type: RESPONSE
Date: 04/15/2010

Action: Monitoring Report - Quarterly

 Global Id:
 T0606500497

 Action Type:
 RESPONSE

 Date:
 10/15/2009

Action: Monitoring Report - Quarterly

Global Id: T0606500497 Action Type: RESPONSE

Direction Distance

**EDR ID Number** Elevation Site Database(s) **EPA ID Number** 

ARCO #6345 (Continued) S113155134

Date: 01/15/2010

Monitoring Report - Quarterly Action:

Global Id: T0606500497 Action Type: **RESPONSE** 10/15/2010 Date:

Action: Monitoring Report - Quarterly

Global Id: T0606500497 Action Type: **RESPONSE** Date: 07/15/2010

Monitoring Report - Quarterly Action:

T0606500497 Global Id: Action Type: **RESPONSE** Date: 04/15/2009

Action: Monitoring Report - Quarterly

Global Id: T0606500497 **RESPONSE** Action Type: Date: 08/07/2009

Other Report / Document Action:

Global Id: T0606500497 **RESPONSE** Action Type: 07/15/2009 Date:

Action: Monitoring Report - Quarterly

T0606500497 Global Id: **RESPONSE** Action Type: 07/01/2015 Date:

Action: Other Report / Document

Global Id: T0606500497 **RESPONSE** Action Type: 02/27/2015 Date: Action: Other Workplan

Global Id: T0606500497 Action Type: **ENFORCEMENT** Date: 07/13/2007

Action: Staff Letter - #RCDEH 071307

Global Id: T0606500497 Action Type: **ENFORCEMENT** Date: 05/16/2017 Action: File review

Global Id: T0606500497 Action Type: **RESPONSE** Date: 05/15/2014

Action: Monitoring Report - Annually

Global Id: T0606500497 Action Type: RESPONSE Date: 10/15/2015

Action: Monitoring Report - Quarterly

Direction Distance Elevation

ion Site Database(s) EPA ID Number

ARCO #6345 (Continued) S113155134

 Global Id:
 T0606500497

 Action Type:
 RESPONSE

 Date:
 01/15/2016

Action: Monitoring Report - Quarterly

 Global Id:
 T0606500497

 Action Type:
 RESPONSE

 Date:
 04/15/2016

Action: Monitoring Report - Quarterly

 Global Id:
 T0606500497

 Action Type:
 RESPONSE

 Date:
 07/15/2016

Action: Monitoring Report - Quarterly

Global Id: T0606500497
Action Type: RESPONSE
Date: 02/15/2016

Action: Other Report / Document

Global Id: T0606500497
Action Type: RESPONSE
Date: 08/04/2015

Action: Other Report / Document

Global Id: T0606500497
Action Type: RESPONSE
Date: 01/22/2018

Action: NPDES / WDR Reports

Global Id: T0606500497
Action Type: RESPONSE
Date: 08/30/2017

Action: Email Correspondence

 Global Id:
 T0606500497

 Action Type:
 RESPONSE

 Date:
 07/15/2018

Action: Monitoring Report - Other

 Global Id:
 T0606500497

 Action Type:
 RESPONSE

 Date:
 10/02/2019

 Action:
 Correspondence

 Global Id:
 T0606500497

 Action Type:
 RESPONSE

 Date:
 01/31/2019

Action: NPDES / WDR Reports

 Global Id:
 T0606500497

 Action Type:
 RESPONSE

 Date:
 10/31/2019

Action: Monitoring Report - Other

Global Id: T0606500497 Action Type: RESPONSE

Direction Distance

**EDR ID Number** Elevation Site Database(s) **EPA ID Number** 

ARCO #6345 (Continued) S113155134

Date: 10/15/2016

Other Report / Document Action:

Global Id: T0606500497 Action Type: **RESPONSE** 10/30/2019 Date:

Action: Site Assessment Report

Global Id: T0606500497 Action Type: **RESPONSE** Date: 10/15/2016

Monitoring Report - Quarterly Action:

T0606500497 Global Id: Action Type: **RESPONSE** Date: 01/15/2017

Action: Monitoring Report - Quarterly

Global Id: T0606500497 **RESPONSE** Action Type: Date: 04/15/2017

Action: Monitoring Report - Quarterly

Global Id: T0606500497 **RESPONSE** Action Type: 07/15/2017 Date:

Action: Monitoring Report - Quarterly

T0606500497 Global Id: Action Type: **RESPONSE** 07/31/2017 Date:

Action: NPDES / WDR Reports

Global Id: T0606500497 **ENFORCEMENT** Action Type: 11/19/2007 Date: Action: File review

Global Id: T0606500497 Action Type: **ENFORCEMENT** Date: 02/27/2008

Action: Technical Correspondence / Assistance / Other - #RCDEH 022708

Global Id: T0606500497 Action Type: Other Date: 07/01/1997 Action: Leak Discovery

Global Id: T0606500497 Action Type: **RESPONSE** Date: 07/30/2018

Action: NPDES / WDR Reports

Global Id: T0606500497 Action Type: RESPONSE Date: 02/13/2020

Action: NPDES / WDR Reports

Direction Distance

Elevation Site Database(s) EPA ID Number

ARCO #6345 (Continued) S113155134

 Global Id:
 T0606500497

 Action Type:
 RESPONSE

 Date:
 10/31/2017

Action: NPDES / WDR Reports

 Global Id:
 T0606500497

 Action Type:
 RESPONSE

 Date:
 01/31/2019

Action: Monitoring Report - Other

 Global Id:
 T0606500497

 Action Type:
 RESPONSE

 Date:
 10/31/2017

Action: Monitoring Report - Other

Global Id: T0606500497
Action Type: RESPONSE
Date: 10/30/2018

Action: Monitoring Report - Other

Global Id: T0606500497
Action Type: RESPONSE
Date: 01/12/2018

Action: Monitoring Report - Other

 Global Id:
 T0606500497

 Action Type:
 RESPONSE

 Date:
 10/30/2018

Action: NPDES / WDR Reports

Global Id: T0606500497
Action Type: RESPONSE
Date: 02/10/2014

Action: Pilot Study / Treatability Workplan - Regulator Responded

 Global Id:
 T0606500497

 Action Type:
 RESPONSE

 Date:
 01/21/2014

Action: Well Installation Workplan - Regulator Responded

 Global Id:
 T0606500497

 Action Type:
 RESPONSE

 Date:
 03/30/2015

Action: Other Workplan - Regulator Responded

 Global Id:
 T0606500497

 Action Type:
 ENFORCEMENT

 Date:
 12/03/2007

Action: Staff Letter - #RCDEH120307

 Global Id:
 T0606500497

 Action Type:
 RESPONSE

 Date:
 01/15/2008

Action: Monitoring Report - Quarterly

Global Id: T0606500497 Action Type: RESPONSE

Direction Distance

**EDR ID Number** Elevation Site Database(s) **EPA ID Number** 

ARCO #6345 (Continued) S113155134

Date: 04/15/2008

Monitoring Report - Quarterly Action:

Global Id: T0606500497 Action Type: **RESPONSE** 10/15/2007 Date:

Action: Monitoring Report - Quarterly

Global Id: T0606500497 Action Type: **RESPONSE** Date: 07/01/2017

Well Destruction Workplan - Regulator Responded Action:

Global Id: T0606500497 Action Type: **RESPONSE** Date: 06/30/2019

Action: Soil and Water Investigation Workplan - Regulator Responded

Global Id: T0606500497 **RESPONSE** Action Type: Date: 06/07/2017

Action: Other Report / Document - Regulator Responded

Global Id: T0606500497 **RESPONSE** Action Type: Date: 06/26/2018

Action: Email Correspondence - Regulator Responded

T0606500497 Global Id: Action Type: **RESPONSE** 05/16/2019 Date:

Action: Remedial Progress Report - Regulator Responded

Global Id: T0606500497 REMEDIATION Action Type: 12/03/2007 Date:

Action: Other (Use Description Field)

T0606500497 Global Id: Action Type: **ENFORCEMENT** Date: 08/29/2017

Action: **Verbal Communication** 

T0606500497 Global Id: Action Type: Other 12/01/2002 Date: Action: Leak Stopped

Global Id: T0606500497 Action Type: **RESPONSE** Date: 01/15/2011

Action: Monitoring Report - Quarterly

Global Id: T0606500497 Action Type: RESPONSE 04/15/2011 Date:

Action: Monitoring Report - Quarterly

Direction Distance

Elevation Site Database(s) EPA ID Number

ARCO #6345 (Continued) S113155134

 Global Id:
 T0606500497

 Action Type:
 RESPONSE

 Date:
 07/15/2011

Action: Monitoring Report - Quarterly

 Global Id:
 T0606500497

 Action Type:
 RESPONSE

 Date:
 10/15/2011

Action: Monitoring Report - Quarterly

 Global Id:
 T0606500497

 Action Type:
 RESPONSE

 Date:
 01/15/2012

Action: Monitoring Report - Quarterly

 Global Id:
 T0606500497

 Action Type:
 RESPONSE

 Date:
 04/15/2012

Action: Monitoring Report - Quarterly

 Global Id:
 T0606500497

 Action Type:
 RESPONSE

 Date:
 07/15/2012

Action: Monitoring Report - Quarterly

LUST:

Global Id: T0606500497

Status: Open - Case Begin Date

Status Date: 05/01/1997

Global Id: T0606500497

Status: Open - Site Assessment

Status Date: 05/01/1997

Global Id: T0606500497

Status: Open - Site Assessment

Status Date: 07/01/1997

 Global Id:
 T0606500497

 Status:
 Open - Remediation

 Status Date:
 11/30/2007

21 ARCO #6345 LUST \$105180954

ARCO #6345

WSW 2624 ALESSANDRO BLVD 1/4-1/2 RIVERSIDE, CA 92508

0.290 mi. 1532 ft.

Relative: LUST REG 8: Lower Name:

Actual: Address: 2624 ALESSANDRO BLVD

1531 ft. City: RIVERSIDE

Region: 8

County: Riverside
Regional Board: Santa Ana Region
Facility Status: Leak being confirmed

N/A

Direction Distance

**EDR ID Number** Elevation Site Database(s) **EPA ID Number** 

ARCO #6345 (Continued) S105180954

Case Number: 083303023T Local Case Num: 970696 Case Type: Aquifer affected Substance: Gasoline Qty Leaked: Not reported Abate Method: Not reported Cross Street: 215 FRW Enf Type: Not reported Funding: Not reported

How Discovered: OM

How Stopped: Not reported Leak Cause: Not reported Leak Source: Not reported Global ID: T0606500497 How Stopped Date: Not reported 7/23/1997 Enter Date: Date Confirmation of Leak Began: 1/1/1965 Date Preliminary Assessment Began: Not reported Discover Date: Not reported **Enforcement Date:** Not reported Close Date: Not reported Date Prelim Assessment Workplan Submitted: Not reported Date Pollution Characterization Began: Not reported Date Remediation Plan Submitted: Not reported Date Remedial Action Underway: Not reported Date Post Remedial Action Monitoring: Not reported 7/23/1997 Enter Date: **GW Qualifies:** 

Soil Qualifies: Operator: Not reported Facility Contact: Not reported Not reported Interim: Oversite Program: LUST Latitude: 33.916919 -117.2905304 Longitude: MTBE Date: 9/28/2004 Max MTBE GW: 90000 MTBE Concentration: 0 Max MTBE Soil: 2

MTBE Detected. Site tested for MTBE & MTBE detected MTBE Tested:

MTBE Class:

Staff: VJJStaff Initials: UNK

Lead Agency: Local Agency

Local Agency: 33000L

Hydr Basin #: SAN JACINTO (8-5) Beneficial: Not reported Priority: Not reported Cleanup Fund Id: Not reported Work Suspended: Not reported

Summary: MTBE DETECTED

MTBE Fuel:

Direction Distance

**EDR ID Number** Elevation Site Database(s) **EPA ID Number** 

22 **HOWARD LEE PROPERTY** LUST S105025050 NW 13390 HIGHWAY 215 Cortese N/A

**MORENO VALLEY, CA 92553** 1/4-1/2 **HIST CORTESE** 0.473 mi. **CERS** 

2498 ft.

Relative: LUST REG 8: Lower LEE, HOWARD PROPERTY Name: Address: 13390 HIGHWAY 215 Actual: MORENO VALLEY City: 1534 ft.

Region: 8

County: Riverside Regional Board: Santa Ana Region Facility Status: Case Closed Case Number: 083302342T Local Case Num: 93674 Case Type: Soil only Substance: Gasoline Qty Leaked: Not reported

Abate Method: Not reported COTTONWOOD Cross Street:

**CLOS** Enf Type: Funding: Not reported How Discovered: Tank Closure How Stopped: Not reported Leak Cause: Corrosion Tank Leak Source: Global ID: T0606500343

How Stopped Date: 6/15/1993 Enter Date: Not reported Date Confirmation of Leak Began: 7/21/1993 Date Preliminary Assessment Began: Not reported Discover Date: 6/15/1993 **Enforcement Date:** Not reported Close Date: 8/23/1993 Date Prelim Assessment Workplan Submitted: Not reported

Date Pollution Characterization Began: Not reported Date Remediation Plan Submitted: Not reported Date Remedial Action Underway: Not reported Date Post Remedial Action Monitoring: Not reported Enter Date: Not reported **GW Qualifies:** Not reported Soil Qualifies: Not reported Operator: Not reported Facility Contact: Not reported

Interim: Not reported LUST Oversite Program: 33.9235202 Latitude: Longitude: -117.2396255 MTBE Date: Not reported Max MTBE GW: Not reported

MTBE Concentration: 0 Max MTBE Soil:

Not reported MTBE Fuel:

MTBE Tested: Site NOT Tested for MTBE.Includes Unknown and Not Analyzed.

MTBE Class: Staff: RS Staff Initials: UNK

Lead Agency: Local Agency

Direction Distance

Elevation Site Database(s) EPA ID Number

## **HOWARD LEE PROPERTY (Continued)**

S105025050

**EDR ID Number** 

Local Agency: 33000L

Hydr Basin #: SAN JACINTO (8-5)
Beneficial: Not reported
Priority: Not reported
Cleanup Fund Id: Not reported
Work Suspended: Not reported

Summary: Not reported

RIVERSIDE CO. LUST:

Name: HOWARD LEE PROPERTY

Address: 13390 HWY 215 City,State,Zip: MORENO VALLEY, CA

Region: RIVERSIDE Facility ID: 93674 Employee: Boltinghous-LOP

Site Closed: Yes
Case Type: Soil only

Facility Status: closed/action completed
Casetype Decode: Soil only is impacted
Fstatus Decode: Closed/Action completed

LUST:

Name: HOWARD LEE PROPERTY
Address: 13390 HIGHWAY 215
City,State,Zip: MORENO VALLEY, CA 92553
Lead Agency: RIVERSIDE COUNTY LOP

Case Type: LUST Cleanup Site

Geo Track: http://geotracker.waterboards.ca.gov/profile\_report.asp?global\_id=T0606500343

Global Id: T0606500343
Latitude: 33.9112337143825
Longitude: -117.28103880719
Status: Completed - Case Closed

 Status Date:
 08/23/1993

 Case Worker:
 RIV

 RB Case Number:
 083302342T

Local Agency: RIVERSIDE COUNTY LOP File Location: Local Agency Warehouse

Local Case Number: 93674
Potential Media Affect: Soil
Potential Contaminants of Concern: Gasoline
Site History: Not reported

LUST:

Global Id: T0606500343

Contact Type: Regional Board Caseworker

Contact Name: ROSE SCOTT

Organization Name: SANTA ANA RWQCB (REGION 8)
Address: 3737 MAIN STREET, SUITE 500

City: RIVERSIDE

Email: rose.scott@waterboards.ca.gov

Phone Number: 9513206375

Global Id: T0606500343

Contact Type: Local Agency Caseworker
Contact Name: Riverside County LOP
Organization Name: RIVERSIDE COUNTY LOP
Address: 3880 LEMON ST SUITE 200

Direction Distance

Elevation Site Database(s) EPA ID Number

## **HOWARD LEE PROPERTY (Continued)**

S105025050

**EDR ID Number** 

City: RIVERSIDE Email: Not reported Phone Number: 9519558980

LUST:

Global Id: T0606500343
Action Type: ENFORCEMENT
Date: 03/06/2009

Action: Closure/No Further Action Letter - #Site Closure

 Global Id:
 T0606500343

 Action Type:
 Other

 Date:
 07/23/1993

 Action:
 Leak Reported

Global Id: T0606500343
Action Type: ENFORCEMENT
Date: 03/05/2009

Action: File review - #RCDEH Upload Site File 3/27/2015

 Global Id:
 T0606500343

 Action Type:
 ENFORCEMENT

 Date:
 08/23/1993

Action: Closure/No Further Action Letter

 Global Id:
 T0606500343

 Action Type:
 Other

 Date:
 06/15/1993

 Action:
 Leak Discovery

 Global Id:
 T0606500343

 Action Type:
 Other

 Date:
 06/15/1993

 Action:
 Leak Stopped

LUST:

Global Id: T0606500343

Status: Open - Case Begin Date

Status Date: 06/15/1993

Global Id: T0606500343

Status: Open - Site Assessment

Status Date: 07/21/1993

Global Id: T0606500343

Status: Completed - Case Closed

Status Date: 08/23/1993

CORTESE:

Name: HOWARD LEE PROPERTY
Address: 13390 HIGHWAY 215
City,State,Zip: MORENO VALLEY, CA 92553

Region: CORTESE
Envirostor Id: Not reported
Global ID: T0606500343

Direction Distance

Elevation Site Database(s) EPA ID Number

# **HOWARD LEE PROPERTY (Continued)**

S105025050

**EDR ID Number** 

Site/Facility Type: LUST CLEANUP SITE

Cleanup Status: COMPLETED - CASE CLOSED

Status Date: Not reported Site Code: Not reported Latitude: Not reported Longitude: Not reported Owner: Not reported Enf Type: Not reported Swat R: Not reported Flag: active Order No: Not reported Not reported Waste Discharge System No: Not reported Effective Date: Region 2: Not reported WID Id: Not reported Not reported Solid Waste Id No: Waste Management Uit Name: Not reported File Name: Active Open

HIST CORTESE:

edr\_fname: LEE, HOWARD PROPERTY

edr\_fadd1: 13390 215

City, State, Zip: MORENO VALLEY, CA

Region: CORTESE
Facility County Code: 33
Reg By: LTNKA
Reg Id: 083302342T

CERS:

Name: HOWARD LEE PROPERTY
Address: 13390 HIGHWAY 215
City,State,Zip: MORENO VALLEY, CA 92553

Site ID: 173183 CERS ID: T0606500343

CERS Description: Leaking Underground Storage Tank Cleanup Site

Affiliation:

Affiliation Type Desc: Regional Board Caseworker

Entity Name: ROSE SCOTT - SANTA ANA RWQCB (REGION 8)

Entity Title: Not reported

Affiliation Address: 3737 MAIN STREET, SUITE 500

Affiliation City: RIVERSIDE

Affiliation State: CA

Affiliation Country: Not reported Affiliation Zip: Not reported Affiliation Phone: 9513206375

Affiliation Type Desc: Local Agency Caseworker

Entity Name: Riverside County LOP - RIVERSIDE COUNTY LOP

Entity Title: Not reported

Affiliation Address: 3880 LEMON ST SUITE 200

Affiliation City: RIVERSIDE

Affiliation State: CA

Affiliation Country: Not reported Affiliation Zip: Not reported Affiliation Phone: 9519558980

Direction Distance

Distance EDR ID Number
Elevation Site EPA ID Number

23 SHELL MORENO LUST S100178966 NW 13260 HIGHWAY 215 Cortese N/A

1/2-1 MORENO VALLEY, CA 92553

0.591 mi. 3120 ft.

Relative: RIVERSIDE CO. LUST:

 Lower
 Name:
 SHELL MORENO

 Actual:
 Address:
 13260 HWY 215

 1543 ft.
 City,State,Zip:
 MORENO VALLEY, CA

Region: RIVERSIDE Facility ID: 89172

Employee: Boltinghous-LOP
Site Closed: Referred to Water Board
Case Type: Drinking Water Aquifer affected

Facility Status: (

Casetype Decode: An Aquifer used for Drinking Water supply has been contaminated.

Fstatus Decode: Not reported

LUST:

Name: SHELL MORENO Address: 13260 HIGHWAY 215

City,State,Zip: MORENO VALLEY, CA 92553 Lead Agency: SANTA ANA RWQCB (REGION 8)

Case Type: LUST Cleanup Site

Geo Track: http://geotracker.waterboards.ca.gov/profile\_report.asp?global\_id=T0606500255

Global Id: T0606500255
Latitude: 33.9235202
Longitude: -117.2396255

Status: Open - Eligible for Closure

 Status Date:
 04/05/2019

 Case Worker:
 MAO

 RB Case Number:
 083301990T

Local Agency: RIVERSIDE COUNTY LOP

File Location: Not reported Local Case Number: 89172

Potential Media Affect: Aquifer used for drinking water supply

Potential Contaminants of Concern: Gasoline

Site History: Semi annual groundwater monitoring and progress report dated July 15,

2012 shows concentration of benzene as 3,900 ug/L. This level of contamination is above the Regional Board (RB) water quality objective. Therefore, board staff disgrees with the Cleanup Fund

proposal to close this site at this time.

LUST:

Global Id: T0606500255

Contact Type: Regional Board Caseworker

Contact Name: MIGUEL OVIEDO

Organization Name: SANTA ANA RWQCB (REGION 8)
Address: 3737 Main Street, Suite 500

City: RIVERSIDE

Email: miguel.oviedo@waterboards.ca.gov

Phone Number: 9517823238

Global Id: T0606500255

Contact Type: Local Agency Caseworker
Contact Name: SHARON BOLTINGHOUSE
Organization Name: RIVERSIDE COUNTY LOP
Address: 3880 LEMON ST SUITE 200

Notify 65

**CERS** 

Direction Distance

Elevation Site Database(s) EPA ID Number

SHELL MORENO (Continued)

S100178966

**EDR ID Number** 

City: RIVERSIDE
Email: sbolting@rivco.org
Phone Number: 9519558980

LUST:

Global Id: T0606500255
Action Type: ENFORCEMENT
Date: 09/17/2012

Action: Technical Correspondence / Assistance / Other

 Global Id:
 T0606500255

 Action Type:
 ENFORCEMENT

 Date:
 03/27/2018

 Action:
 Closure Summary

Global Id: T0606500255
Action Type: ENFORCEMENT
Date: 03/31/2007

Action: Technical Correspondence / Assistance / Other

Global Id: T0606500255
Action Type: ENFORCEMENT
Date: 09/19/2008

Action: Technical Correspondence / Assistance / Other

 Global Id:
 T0606500255

 Action Type:
 ENFORCEMENT

 Date:
 10/08/2008

 Action:
 File review

 Global Id:
 T0606500255

 Action Type:
 ENFORCEMENT

 Date:
 08/20/2008

Action: Technical Correspondence / Assistance / Other

Global Id: T0606500255
Action Type: ENFORCEMENT
Date: 01/12/2009

Action: Technical Correspondence / Assistance / Other

 Global Id:
 T0606500255

 Action Type:
 ENFORCEMENT

 Date:
 04/17/2009

Action: Technical Correspondence / Assistance / Other

 Global Id:
 T0606500255

 Action Type:
 ENFORCEMENT

 Date:
 01/08/2013

 Action:
 File review

 Global Id:
 T0606500255

 Action Type:
 ENFORCEMENT

 Date:
 08/02/2018

Action: Closure Denial Letter

Global Id: T0606500255
Action Type: Other

Direction Distance

**EDR ID Number** Elevation Site Database(s) **EPA ID Number** 

## SHELL MORENO (Continued)

S100178966

Date: 03/13/1989 Action: Leak Reported

Global Id: T0606500255 Action Type: **RESPONSE** 01/29/2007 Date:

Action: Soil and Water Investigation Workplan

Global Id: T0606500255 Action Type: **RESPONSE** 04/02/2007 Date:

Action: Preliminary Site Assessment Workplan

Global Id: T0606500255 Action Type: **ENFORCEMENT** Date: 05/14/2019

Notification - Public Notice of Case Closure Action:

Global Id: T0606500255 **RESPONSE** Action Type: Date: 04/02/2007

Action: Interim Remedial Action Report

Global Id: T0606500255 Action Type: **ENFORCEMENT** Date: 07/20/2009

Action: Technical Correspondence / Assistance / Other

Global Id: T0606500255 **ENFORCEMENT** Action Type: Date: 07/16/2019 Action: Staff Letter

Global Id: T0606500255 Action Type: **RESPONSE** Date: 10/20/2008

Action: Remedial Progress Report

T0606500255 Global Id: Action Type: **ENFORCEMENT** Date: 12/04/2009

Action: Technical Correspondence / Assistance / Other

Global Id: T0606500255 **RESPONSE** Action Type: Date: 04/30/2008

Action: Interim Remedial Action Report

Global Id: T0606500255 Action Type: **ENFORCEMENT** Date: 07/15/2010

Action: Technical Correspondence / Assistance / Other

Global Id: T0606500255 Action Type: **ENFORCEMENT** Date: 06/21/2018

Action: Clean Up Fund - Case Closure Review Summary Report (RSR)

Direction Distance Elevation

evation Site Database(s) EPA ID Number

## SHELL MORENO (Continued)

S100178966

**EDR ID Number** 

Global Id: T0606500255
Action Type: ENFORCEMENT
Date: 01/10/2012

Action: Clean Up Fund - Case Closure Review Summary Report (RSR)

 Global Id:
 T0606500255

 Action Type:
 ENFORCEMENT

 Date:
 11/14/2013

Action: Clean Up Fund - Case Closure Review Summary Report (RSR)

Global Id: T0606500255
Action Type: ENFORCEMENT
Date: 09/28/2006

Action: Verbal Communication

Global Id: T0606500255
Action Type: ENFORCEMENT
Date: 02/01/2011

Action: Technical Correspondence / Assistance / Other

 Global Id:
 T0606500255

 Action Type:
 ENFORCEMENT

 Date:
 03/16/2016

 Action:
 File review

Global Id: T0606500255
Action Type: RESPONSE
Date: 02/05/2014

Action: Monitoring Report - Semi-Annually

 Global Id:
 T0606500255

 Action Type:
 ENFORCEMENT

 Date:
 12/11/2006

 Action:
 Staff Letter

 Global Id:
 T0606500255

 Action Type:
 Other

 Date:
 02/21/1989

 Action:
 Leak Discovery

 Global Id:
 T0606500255

 Action Type:
 RESPONSE

 Date:
 09/21/2018

Action: Site Assessment Report

Global Id: T0606500255
Action Type: RESPONSE
Date: 09/21/2018

Action: Site Assessment Report

Global Id: T0606500255
Action Type: RESPONSE
Date: 09/21/2018

Action: Well Installation Report

Global Id: T0606500255
Action Type: RESPONSE

Direction Distance

**EDR ID Number** Elevation Site Database(s) **EPA ID Number** 

#### SHELL MORENO (Continued)

S100178966

Date: 09/21/2018

Action: Site Assessment Report

Global Id: T0606500255 Action Type: **RESPONSE** Date: 03/21/2019

Action: Request for Closure - Regulator Responded

Global Id: T0606500255 Action Type: **RESPONSE** 02/16/2016 Date:

Request for Closure - Regulator Responded Action:

Global Id: T0606500255 Action Type: **ENFORCEMENT** Date: 02/10/2012

Action: Technical Correspondence / Assistance / Other

Global Id: T0606500255 Action Type: **ENFORCEMENT** 06/27/2016 Date: Action: File review

Global Id: T0606500255 Action Type: **ENFORCEMENT** Date: 02/05/2002

File review - #RCDEH Upload Site File 10/28/2015 Action:

Global Id: T0606500255 **ENFORCEMENT** Action Type: Date: 08/24/2016

Action: File Review - Closure

Global Id: T0606500255 Action Type: **ENFORCEMENT** Date: 06/12/2015

Action: Clean Up Fund - Case Closure Review Summary Report (RSR)

T0606500255 Global Id: Action Type: **ENFORCEMENT** Date: 03/29/2016

Technical Correspondence / Assistance / Other Action:

Global Id: T0606500255 **RESPONSE** Action Type: Date: 08/22/2018

Action: Soil and Water Investigation Workplan - Regulator Responded

Global Id: T0606500255 Action Type: **RESPONSE** Date: 03/21/2019

Action: Request for Closure - Regulator Responded

Global Id: T0606500255 Action Type: RESPONSE 07/20/2016 Date:

Action: Monitoring Report - Semi-Annually - Regulator Responded

Direction Distance

Elevation Site Database(s) EPA ID Number

SHELL MORENO (Continued)

S100178966

**EDR ID Number** 

 Global Id:
 T0606500255

 Action Type:
 REMEDIATION

 Date:
 02/01/1989

 Action:
 Excavation

 Global Id:
 T0606500255

 Action Type:
 ENFORCEMENT

 Date:
 10/20/2008

Action: Technical Correspondence / Assistance / Other

Global Id: T0606500255
Action Type: ENFORCEMENT
Date: 01/15/2013

Action: Technical Correspondence / Assistance / Other

 Global Id:
 T0606500255

 Action Type:
 ENFORCEMENT

 Date:
 10/02/2018

 Action:
 Staff Letter

 Global Id:
 T0606500255

 Action Type:
 RESPONSE

 Date:
 10/30/2007

Action: Monitoring Report - Quarterly

LUST:

Global Id: T0606500255

Status: Open - Case Begin Date

Status Date: 02/21/1989

Global Id: T0606500255

Status: Open - Site Assessment

Status Date: 04/13/1989

Global Id: T0606500255
Status: Open - Remediation

Status Date: 04/16/1991

Global Id: T0606500255

Status: Open - Site Assessment

Status Date: 11/12/1991

Global Id: T0606500255

Status: Open - Site Assessment

Global Id: T0606500255

Status: Open - Site Assessment

Status Date: 09/28/2006

Global Id: T0606500255

Status: Open - Site Assessment

Status Date: 03/05/2007

Global Id: T0606500255

Status: Open - Site Assessment

Status Date: 03/28/2007

Direction Distance

Elevation Site Database(s) EPA ID Number

SHELL MORENO (Continued)

S100178966

**EDR ID Number** 

Global Id: T0606500255

Status: Open - Site Assessment

Status Date: 04/02/2007

Global Id: T0606500255

Status: Open - Verification Monitoring

Status Date: 11/05/2007

Global Id: T0606500255

Status: Open - Eligible for Closure

Status Date: 02/15/2016

Global Id: T0606500255
Status: Open - Remediation

Status Date: 05/09/2016

Global Id: T0606500255

Status: Open - Eligible for Closure

Status Date: 04/05/2019

CORTESE:

Global ID:

Name: SHELL MORENO
Address: 13260 HIGHWAY 215
City,State,Zip: MORENO VALLEY, CA 92553

Region: CORTESE Envirostor Id: Not reported

Site/Facility Type: LUST CLEANUP SITE

Cleanup Status: OPEN - ELIGIBLE FOR CLOSURE

T0606500255

Not reported Active Open

Status Date: Not reported Site Code: Not reported Latitude: Not reported Longitude: Not reported Owner: Not reported Enf Type: Not reported Swat R: Not reported Flag: active Not reported Order No: Not reported Waste Discharge System No: Effective Date: Not reported Region 2: Not reported WID Id: Not reported Solid Waste Id No: Not reported

NOTIFY 65:

File Name:

Name: MORENA SHELL Address: 13260 HIGHWAY 215

City, State, Zip: MORENO VALLEY, CA 90062

Date Reported: Not reported
Staff Initials: Not reported
Board File Number: Not reported
Facility Type: Not reported
Discharge Date: Not reported

Waste Management Uit Name:

Direction Distance

Elevation Site Database(s) EPA ID Number

SHELL MORENO (Continued)

Issue Date: Not reported Incident Description: Not reported

CERS:

Name: SHELL MORENO
Address: 13260 HIGHWAY 215
City,State,Zip: MORENO VALLEY, CA 92553

 Site ID:
 202941

 CERS ID:
 T0606500255

CERS Description: Leaking Underground Storage Tank Cleanup Site

Affiliation:

Affiliation Type Desc: Regional Board Caseworker

Entity Name: MIGUEL OVIEDO - SANTA ANA RWQCB (REGION 8)

Entity Title: Not reported

Affiliation Address: 3737 Main Street, Suite 500

Affiliation City: RIVERSIDE

Affiliation State: CA

Affiliation Country: Not reported Affiliation Zip: Not reported Affiliation Phone: 9517823238

Affiliation Type Desc: Local Agency Caseworker

Entity Name: SHARON BOLTINGHOUSE - RIVERSIDE COUNTY LOP

Entity Title: Not reported

Affiliation Address: 3880 LEMON ST SUITE 200

Affiliation City: RIVERSIDE

Affiliation State: CA

Affiliation Country: Not reported
Affiliation Zip: Not reported
Affiliation Phone: 9519558980

24 ALPER CLEANERS ENVIROSTOR \$106797644 SE 14420 ELSWORTH ST., SUITE 114 N/A

1/2-1 MORENO VALLEY, CA 92553

0.730 mi. 3857 ft.

Relative: ENVIROSTOR:

Higher Name: ALPER CLEANERS

Actual: Address: 14420 ELSWORTH ST., SUITE 114
1553 ft. City,State,Zip: MORENO VALLEY, CA 92553

Facility ID: MORENO VALLEY, C

Status: Refer: 1248 Local Agency

Status Date: 06/07/2004
Site Code: Not reported
Site Type: Evaluation
Site Type Detailed: Evaluation

Acres: 0 NPL: NO

Regulatory Agencies: RIVERSIDE COUNTY Lead Agency: RIVERSIDE COUNTY

Program Manager: Not reported

Supervisor: Referred - Not Assigned Division Branch: Cleanup Cypress

Assembly: 61 Senate: 31 **EDR ID Number** 

S100178966

Direction Distance

Elevation Site Database(s) EPA ID Number

**ALPER CLEANERS (Continued)** 

S106797644

**EDR ID Number** 

Special Program: Not reported

Restricted Use: NO

Site Mgmt Req: NONE SPECIFIED Funding: Not Applicable Latitude: 33.91112 Longitude: -117.2692

APN: 297140026, 297150012 Past Use: NONE SPECIFIED Potential COC: NONE SPECIFIED Confirmed COC: NONE SPECIFIED Potential Description: NONE SPECIFIED Alias Name: 297140026 Alias Type: APN Alias Name: 297150012 Alias Type: APN Alias Name: 33720002

Alias Type: Envirostor ID Number

Completed Info:

Completed Area Name: Not reported Completed Sub Area Name: Not reported Completed Document Type: Not reported Comments: Not reported Not reported Not reported Not reported

Future Area Name: Not reported Future Sub Area Name: Not reported Not reported Future Document Type: Future Due Date: Not reported Schedule Area Name: Not reported Not reported Schedule Sub Area Name: Schedule Document Type: Not reported Schedule Due Date: Not reported Schedule Revised Date: Not reported

TOWNGATE ELEMENTARY SCHOOL ELSWORTH STREET/DRACAEA AVENUE

1/2-1 MORENO VALLEY, CA 92553

0.752 mi. 3972 ft.

25

NE

Relative: ENVIROSTOR:

 Higher
 Name:
 TOWNGATE ELEMENTARY SCHOOL

 Actual:
 Address:
 ELSWORTH STREET/DRACAEA AVENUE

**1572 ft.** City,State,Zip: MORENO VALLEY, CA 92553

Facility ID: 33650012

Status: No Action Required Status Date: 09/20/2002 Site Code: 404379

Site Type: School Investigation

Site Type Detailed: School
Acres: 8
NPL: NO
Regulatory Agencies: SMBRP
Lead Agency: SMBRP
Program Manager: Not reported
Supervisor: Shahir Haddad

Division Branch: Southern California Schools & Brownfields Outreach

**ENVIROSTOR** 

SCH

S118756735

N/A

Direction Distance

Elevation Site Database(s) EPA ID Number

# **TOWNGATE ELEMENTARY SCHOOL (Continued)**

S118756735

**EDR ID Number** 

Assembly: 61 Senate: 31

Special Program: Not reported

Restricted Use: NO

Site Mgmt Req: NONE SPECIFIED Funding: School District Latitude: 33.9283 Longitude: -117.2698 APN: NONE SPECIFIED

Past Use: NONE

Potential COC: NONE SPECIFIED No Contaminants found

Confirmed COC: NONE SPECIFIED

Potential Description: NMA

Alias Name: MORENO VALLEY USD-TOWNGATE ELEM SCHOOL

Alias Type: Alternate Name

Alias Name: TOWNGATE ELEMENTARY SCHOOL

Alias Type: Alternate Name

Alias Name: 404379

Alias Type: Project Code (Site Code)

Alias Name: 33650012

Alias Type: Envirostor ID Number

Completed Info:

Completed Area Name: PROJECT WIDE
Completed Sub Area Name: Not reported
Completed Document Type: Phase 1
Completed Date: 09/20/2002
Comments: Not reported

Completed Area Name: PROJECT WIDE Completed Sub Area Name: Not reported

Completed Document Type: Cost Recovery Closeout Memo

Completed Date: 11/25/2002 Comments: Not reported

Future Area Name: Not reported Not reported Future Sub Area Name: Future Document Type: Not reported Future Due Date: Not reported Not reported Schedule Area Name: Not reported Schedule Sub Area Name: Not reported Schedule Document Type: Schedule Due Date: Not reported Schedule Revised Date: Not reported

SCH:

Name: TOWNGATE ELEMENTARY SCHOOL
Address: ELSWORTH STREET/DRACAEA AVENUE

City, State, Zip: MORENO VALLEY, CA 92553

Facility ID: 33650012
Site Type: School Investigation

Site Type Detail: School

Site Mgmt. Req.: NONE SPECIFIED

Acres: 8
National Priorities List: NO
Cleanup Oversight Agencies: SMBRP

Direction Distance

Elevation Site Database(s) EPA ID Number

# **TOWNGATE ELEMENTARY SCHOOL (Continued)**

S118756735

**EDR ID Number** 

Lead Agency: SMBRP

Lead Agency Description: DTSC - Site Cleanup Program

Project Manager: Not reported Supervisor: Shahir Haddad

Division Branch: Southern California Schools & Brownfields Outreach

 Site Code:
 404379

 Assembly:
 61

 Senate:
 31

Special Program Status: Not reported
Status: No Action Required

Status Date: 09/20/2002

Restricted Use: NO

Funding: School District
Latitude: 33.9283
Longitude: -117.2698
APN: NONE SPECIFIED

Past Use: NONE

Potential COC: NONE SPECIFIED, No Contaminants found

Confirmed COC: NONE SPECIFIED

Potential Description: NMA

Alias Name: MORENO VALLEY USD-TOWNGATE ELEM SCHOOL

Alias Type: Alternate Name

Alias Name: TOWNGATE ELEMENTARY SCHOOL

Alias Type: Alternate Name

Alias Name: 404379

Alias Type: Project Code (Site Code)

Alias Name: 33650012

Alias Type: Envirostor ID Number

Completed Info:

Completed Area Name:
Completed Sub Area Name:
Completed Document Type:
Completed Date:
Comments:
PROJECT WIDE
Not reported
Phase 1
09/20/2002
Not reported

Completed Area Name: PROJECT WIDE Completed Sub Area Name: Not reported

Completed Document Type: Cost Recovery Closeout Memo

Completed Date: 11/25/2002 Comments: Not reported

Future Area Name: Not reported Future Sub Area Name: Not reported Future Document Type: Not reported Future Due Date: Not reported Not reported Schedule Area Name: Schedule Sub Area Name: Not reported Not reported Schedule Document Type: Not reported Schedule Due Date: Schedule Revised Date: Not reported

Direction Distance

Elevation Site Database(s) EPA ID Number

26 EDGEMONT ELEMENTARY SCHOOL ENVIROSTOR S118757177

21790 EUCALYPTUS AVENUE MORENO VALLEY, CA 92553

1/2-1 0.761 mi. 4016 ft.

NNW

Relative: ENVIROSTOR:

Lower Name: EDGEMONT ELEMENTARY SCHOOL
Actual: Address: 21790 EUCALYPTUS AVENUE

Actual:Address:21790 EUCALYPTUS AVENUE1551 ft.City,State,Zip:MORENO VALLEY, CA 92553

Facility ID: 60000888

Status: No Action Required Status Date: 02/11/2016 Site Code: 404797

Site Type: School Investigation

Site Type Detailed: School
Acres: 10
NPL: NO
Regulatory Agencies: SMBRP
Lead Agency: SMBRP

Program Manager: Johnson Abraham Supervisor: Shahir Haddad

Division Branch: Southern California Schools & Brownfields Outreach

Assembly: 61 Senate: 31

Special Program: Not reported

Restricted Use: NO

Site Mgmt Req: NONE SPECIFIED
Funding: School District
Latitude: 33.93141
Longitude: -117.2829
APN: 291-440-051-2
Past Use: NONE

Potential COC: NONE SPECIFIED No Contaminants found

Confirmed COC: NONE SPECIFIED

Potential Description: NMA

Alias Name: 291-440-051-2

Alias Type: APN Alias Name: 404797

Alias Type: Project Code (Site Code)

Alias Name: 60000888

Alias Type: Envirostor ID Number

Completed Info:

Completed Area Name: PROJECT WIDE Completed Sub Area Name: Not reported

Completed Document Type: Site Inspections/Visit (Non LUR)

Completed Date: 02/10/2016

Comments: DTSC completed site visit on 2/4/2016.

Completed Area Name: PROJECT WIDE Completed Sub Area Name: Not reported

Completed Document Type: Cost Recovery Closeout Memo

Completed Date: 03/07/2017

Comments: Closeout Form 1554 submitted 3/6/17 and processed by CRBS on 3/7/17;

closeout complete.

Completed Area Name: PROJECT WIDE Completed Sub Area Name: Not reported Completed Document Type: Phase 1

**EDR ID Number** 

N/A

SCH

**CIWQS** 

Direction Distance

Elevation Site Database(s) EPA ID Number

# **EDGEMONT ELEMENTARY SCHOOL (Continued)**

S118757177

**EDR ID Number** 

Completed Date: 06/18/2008
Comments: Not reported

Completed Area Name: PROJECT WIDE
Completed Sub Area Name: Not reported
Completed Document Type: Phase 1
Completed Date: 02/11/2016

Comments: DTSC approved the Phase I ESA with no action required determination.

Completed Area Name: PROJECT WIDE Completed Sub Area Name: Not reported

Completed Document Type: Cost Recovery Closeout Memo

Completed Date: 06/27/2008
Comments: Not reported

Future Area Name: Not reported Future Sub Area Name: Not reported Future Document Type: Not reported Future Due Date: Not reported Not reported Schedule Area Name: Schedule Sub Area Name: Not reported Schedule Document Type: Not reported Schedule Due Date: Not reported Schedule Revised Date: Not reported

#### SCH:

Name: EDGEMONT ELEMENTARY SCHOOL Address: 21790 EUCALYPTUS AVENUE City, State, Zip: MORENO VALLEY, CA 92553

Facility ID: 60000888

Site Type: School Investigation

Site Type Detail: School

Site Mgmt. Req.: NONE SPECIFIED

Acres: 10
National Priorities List: NO
Cleanup Oversight Agencies: SMBRP
Lead Agency: SMBRP

Lead Agency Description: DTSC - Site Cleanup Program

Project Manager: Johnson Abraham Supervisor: Shahir Haddad

Division Branch: Southern California Schools & Brownfields Outreach

 Site Code:
 404797

 Assembly:
 61

 Senate:
 31

Special Program Status: Not reported
Status: No Action Required

Status Date: 02/11/2016 Restricted Use: NO

 Funding:
 School District

 Latitude:
 33.93141

 Longitude:
 -117.2829

 APN:
 291-440-051-2

Past Use: NONE

Potential COC: NONE SPECIFIED, No Contaminants found

Confirmed COC: NONE SPECIFIED

Potential Description: NMA

Direction Distance

**EDR ID Number** Elevation Site Database(s) **EPA ID Number** 

#### **EDGEMONT ELEMENTARY SCHOOL (Continued)**

S118757177

Alias Name: 291-440-051-2

APN Alias Type: Alias Name: 404797

Project Code (Site Code) Alias Type:

Alias Name: 60000888

**Envirostor ID Number** Alias Type:

Completed Info:

PROJECT WIDE Completed Area Name: Completed Sub Area Name: Not reported

Completed Document Type: Site Inspections/Visit (Non LUR)

Completed Date: 02/10/2016

Comments: DTSC completed site visit on 2/4/2016.

Completed Area Name: PROJECT WIDE Completed Sub Area Name: Not reported

Completed Document Type: Cost Recovery Closeout Memo

Completed Date: 03/07/2017

Comments: Closeout Form 1554 submitted 3/6/17 and processed by CRBS on 3/7/17;

closeout complete.

PROJECT WIDE Completed Area Name: Completed Sub Area Name: Not reported Completed Document Type: Phase 1 Completed Date: 06/18/2008 Comments: Not reported

PROJECT WIDE Completed Area Name: Completed Sub Area Name: Not reported Completed Document Type: Phase 1 Completed Date: 02/11/2016

Comments: DTSC approved the Phase I ESA with no action required determination.

PROJECT WIDE Completed Area Name: Completed Sub Area Name: Not reported

Completed Document Type: Cost Recovery Closeout Memo

Completed Date: 06/27/2008 Comments: Not reported Future Area Name: Not reported Not reported Future Sub Area Name:

Not reported Future Document Type: Future Due Date: Not reported Schedule Area Name: Not reported Schedule Sub Area Name: Not reported Schedule Document Type: Not reported Schedule Due Date: Not reported Schedule Revised Date: Not reported

CIWQS:

**EDGEMONT ELEMENTARY SCHOOL** Name: Address: 21790 EUCALYPTUS AVENUE MORENO VALLEY, CA 92553 City, State, Zip: Moreno Valley Unified School District Agency:

Agency Address: 25634 Alessandro Boulevard, Moreno Valley, CA 92553

Place/Project Type: Construction SIC/NAICS: Not reported

Direction Distance

**EDR ID Number** Elevation Site Database(s) **EPA ID Number** 

# **EDGEMONT ELEMENTARY SCHOOL (Continued)**

S118757177

Region: CONSTW Program: Regulatory Measure Status: Active

Regulatory Measure Type: Storm water construction Order Number: 2009-0009-DWQ WDID: 8 33C375969 CAS000002 NPDES Number: Adoption Date: Not reported Effective Date: 04/12/2016 Termination Date: Not reported Expiration/Review Date: Not reported Design Flow: Not reported Major/Minor: Not reported Complexity: Not reported TTWQ: Not reported

Enforcement Actions within 5 years: Violations within 5 years:

Latitude: 33.93182 Longitude: -117.2827

27 **UNOCAL #7811/RIVERSIDE IN** LUST U000034689

NNE 22255 Cortese N/A **HIST CORTESE** 1/2-1 **MORENO VALLEY, CA 92388** Notify 65 0.835 mi. 4407 ft. **CERS** 

Relative: RIVERSIDE CO. LUST:

Higher Name: RIVERSIDE INTERNATIONAL RACEWY

22255 EUCALYPTUS AVE Address: Actual: City,State,Zip: MORENO VALLEY, CA 1563 ft.

Region: **RIVERSIDE** Facility ID: 89806

Employee: **Boltinghous-LOP** 

Site Closed: Yes

Case Type: Drinking Water Aquifer affected closed/action completed Facility Status:

Casetype Decode: An Aquifer used for Drinking Water supply has been contaminated.

Closed/Action completed Fstatus Decode:

LUST:

Name: RIVERSIDE INTERNATIONAL RACEWAY UNOCAL #7811

Address: 22255 EUCALYPTUS AVE MORENO VALLEY, CA 92388 City, State, Zip: RIVERSIDE COUNTY LOP Lead Agency: Case Type: **LUST Cleanup Site** 

Geo Track: http://geotracker.waterboards.ca.gov/profile\_report.asp?global\_id=T0606500153

T0606500153 Global Id: Latitude: 33.9293316807139 Longitude: -117.277333480396 Status: Completed - Case Closed

12/22/1999 Status Date: Case Worker: SCB RB Case Number: 083301318T

RIVERSIDE COUNTY LOP Local Agency: File Location: Local Agency Warehouse

Local Case Number: 89806

Potential Media Affect: Aquifer used for drinking water supply

Direction Distance

Elevation Site Database(s) EPA ID Number

# UNOCAL #7811/RIVERSIDE IN (Continued)

U000034689

**EDR ID Number** 

Potential Contaminants of Concern: Gasoline Site History: Not reported

LUST:

Global Id: T0606500153

Contact Type: Regional Board Caseworker

Contact Name: MIGUEL OVIEDO

Organization Name: SANTA ANA RWQCB (REGION 8)
Address: 3737 Main Street, Suite 500

City: RIVERSIDE

Email: miguel.oviedo@waterboards.ca.gov

Phone Number: 9517823238

Global Id: T0606500153

Contact Type: Local Agency Caseworker
Contact Name: SHARON BOLTINGHOUSE
Organization Name: RIVERSIDE COUNTY LOP
Address: 3880 LEMON ST SUITE 200

City: RIVERSIDE
Email: sbolting@rivco.org
Phone Number: 9519558980

LUST:

 Global Id:
 T0606500153

 Action Type:
 ENFORCEMENT

 Date:
 12/22/1999

Action: Closure/No Further Action Letter - #Riv Co Closure

 Global Id:
 T0606500153

 Action Type:
 Other

 Date:
 09/05/1989

 Action:
 Leak Reported

Global Id: T0606500153
Action Type: ENFORCEMENT
Date: 12/21/1999

Action: File review - #RCDEH Upload Site File 8/19/2010

 Global Id:
 T0606500153

 Action Type:
 Other

 Date:
 08/25/1989

 Action:
 Leak Discovery

 Global Id:
 T0606500153

 Action Type:
 Other

 Date:
 08/25/1989

 Action:
 Leak Stopped

LUST:

Global Id: T0606500153

Status: Open - Case Begin Date

Status Date: 08/25/1989

Global Id: T0606500153

Status: Open - Site Assessment

Status Date: 09/13/1989

Direction Distance

Elevation Site Database(s) EPA ID Number

# UNOCAL #7811/RIVERSIDE IN (Continued)

U000034689

**EDR ID Number** 

Global Id: T0606500153
Status: Open - Remediation

Status Date: 08/29/1990

Global Id: T0606500153
Status: Open - Remediation

Status Date: 11/29/1990

Global Id: T0606500153

Status: Completed - Case Closed

Status Date: 12/22/1999

CORTESE:

Name: RIVERSIDE INTERNATIONAL RACEWAY UNOCAL #7811

Address: 22255 EUCALYPTUS AVE
City, State, Zip: MORENO VALLEY, CA 92388

Region: CORTESE
Envirostor Id: Not reported
Global ID: T0606500153

Site/Facility Type: LUST CLEANUP SITE

Cleanup Status: COMPLETED - CASE CLOSED

Status Date: Not reported Site Code: Not reported Not reported Latitude: Longitude: Not reported Not reported Owner: Enf Type: Not reported Swat R: Not reported Flag: active Order No: Not reported Not reported Waste Discharge System No: Effective Date: Not reported Not reported Region 2: WID Id: Not reported Solid Waste Id No: Not reported Waste Management Uit Name: Not reported File Name: Active Open

HIST CORTESE:

edr\_fname: UNOCAL #7811/RIVERSIDE IN

edr\_fadd1: 22255

City,State,Zip: MORENO VALLEY, CA 92388

Region: CORTESE
Facility County Code: 33
Reg By: LTNKA
Reg Id: 083301318T

NOTIFY 65:

Name: RIVERSIDE INTERNATIONAL RACWAY

Address: 22255 EUCALYPTUS City,State,Zip: MORENO VALLEY, CA 90062

Date Reported: Not reported
Staff Initials: Not reported
Board File Number: Not reported
Facility Type: Not reported

Direction Distance

**EDR ID Number** Elevation Site Database(s) **EPA ID Number** 

UNOCAL #7811/RIVERSIDE IN (Continued)

Discharge Date: Not reported Issue Date: Not reported Incident Description: Not reported

CERS:

RIVERSIDE INTERNATIONAL RACEWAY UNOCAL #7811 Name:

22255 EUCALYPTUS AVE Address: City,State,Zip: MORENO VALLEY, CA 92388

Site ID: 230172 CERS ID: T0606500153

**CERS** Description: Leaking Underground Storage Tank Cleanup Site

Affiliation:

Affiliation Type Desc: Regional Board Caseworker

MIGUEL OVIEDO - SANTA ANA RWQCB (REGION 8) Entity Name:

**Entity Title:** Not reported

Affiliation Address: 3737 Main Street, Suite 500

Affiliation City: **RIVERSIDE** 

Affiliation State: CA

Affiliation Country: Not reported Affiliation Zip: Not reported 9517823238 Affiliation Phone:

Affiliation Type Desc: Local Agency Caseworker

SHARON BÓLTINGHOUSE - RIVERSIDE COUNTY LOP Entity Name:

Not reported Entity Title:

Affiliation Address: 3880 LEMON ST SUITE 200

Affiliation City: **RIVERSIDE** 

Affiliation State: CA

Affiliation Country: Not reported Affiliation Zip: Not reported Affiliation Phone: 9519558980

28 **ROBERTSONS READY MIX INC** 

S101590164 LUST North 12890 DAY ST **CERS HAZ WASTE** N/A

**MORENO VALLEY, CA 92388 SWEEPS UST** 1/2-1 0.880 mi. **CA FID UST** 

4649 ft. Cortese **HIST CORTESE** Relative: **NPDES** Higher Notify 65 Actual: CIWQS 1565 ft. **CERS** 

RIVERSIDE CO. LUST:

ROBERTSONS READY MIX INC Name:

Address: 12890 DAY ST City, State, Zip: MORENO VALLEY, CA

Region: **RIVERSIDE** Facility ID: 961179 Employee: Boltinghous-LOP

Site Closed: Yes Case Type: Soil only

Facility Status: closed/action completed Casetype Decode: Soil only is impacted Fstatus Decode: Closed/Action completed

TC6289206.2s Page 198

U000034689

Map ID MAP FINDINGS
Direction

Distance Elevation

Site Database(s) EPA ID Number

# **ROBERTSONS READY MIX INC (Continued)**

S101590164

**EDR ID Number** 

LUST:

Name: ROBERTSON'S READY MIX INC.

Address: 12890 DAY ST

City,State,Zip: MORENO VALLEY, CA 92388
Lead Agency: RIVERSIDE COUNTY LOP
Case Type: LUST Cleanup Site

Geo Track: http://geotracker.waterboards.ca.gov/profile\_report.asp?global\_id=T10000005178

 Global Id:
 T10000005178

 Latitude:
 33.9327049707873

 Longitude:
 -117.277477505808

 Status:
 Completed - Case Closed

Status Date: 03/07/2014 Case Worker: AB

RB Case Number: Not reported

Local Agency: RIVERSIDE COUNTY LOP

File Location: Local Agency Local Case Number: 2013RO6600622

Potential Media Affect: Soil Potential Contaminants of Concern: Diesel

Site History:

On September 11, 2013, one split diesel tank was removed from 12890 Day Street, Moreno Valley, CA. Soil samples were taken under the dispenser and tank with concentrations up to 1190 ppm TPHd under the tank and 880 ppm under the dispenser. Site History/Historic Release Information: A former LOP site existed at the property in a different UST location. In November 1996 a 12,000 gallon diesel UST (underground storage tank) was removed. Soil samples collected under the tank and dispenser indicated a release had occurred from the UST system. The former UST/dispenser areas were overexcavated and confirmation soil borings confirmed contaminated soil had been successfully removed. Excavated soil was successfully bioremediated at the site and used as backfill. LOP issued a site closure letter in January 1998. Current LOP Site: September 2013 One 12,000 gallon compartmentalized (10K & 2K) diesel UST was removed. The dispenser was located adjacent to the UST. A total of 12 soil samples were collected below the UST/dispenser/piping area (Soil Samples #1- #12). Soil sample concentrations at the dispenser were observed to be 370 ppm and 880 ppm TPHd at two and six feet, respectively, and samples under the tank were 1190 ppm at 2 ft and 124 ppm TPHd at 6 ft below the UST. All other soil samples collected were non-detect (ND) for BTEX, MTBE, ETBE, DIPE, TAME, TBA. The site was placed into LOP on October 1, 2013 due to increasing concentrations with depth. Assessment: October 2013 - three soil borings(B-1, B-2, B-3) were advanced in the area of the former dispenser area (B-1) and two in the vicinity of the fill end of the tank (B-2, B-3) to depths between 20 and 30 feet (ft) below grade (bg). Soil samples were analyzed for diesel-range hydrocarbons (C11-C22) using EPA Method 8015B and volatile organic compounds and oxygenates using EPA method 8260B. All samples were non-detect (ND) for all constituents tested. The stockpiled soil removed from the former dispenser area was also characterized and 12.1 ppm TPHd was detected in stockpile sample S#6. Groundwater was not encountered during the drilling to the maximum depth explored (30 ft bg). Groundwater Monitoring: Groundwater (GW) was not encountered to the depth explored (30 ft bg) at the site, therefore, GW sampling/monitoring has not been conducted and actual depth to GW below the site is not known. There are several closed UST cleanups in the vicinity of this site and the data from two of the closest sites shows the following: 1. Former Riverside International

Direction Distance Elevation

vation Site Database(s) EPA ID Number

# **ROBERTSONS READY MIX INC (Continued)**

S101590164

**EDR ID Number** 

Raceway located ~1500 ft to the south: Depth to GW was 110 ft bg in 1991 and rose to 81 ft bg in 1999. GW flow was consistently to the northwest during this time period. 2. Arco 5632/Riverside Better Gas located at 6287 Day St (~1800 ft to the north): There are two GW zones including a shallow zone ~4 ft bg to 15 ft bg and deeper zone ~30 ft bg to 50 ft bg. GW flow at this location was reported to the southwest. Verification: As described above, three soil borings were advanced in October 2013 and subsurface conditions in the former UST area were found to contain minimal subsurface hydrocarbon concentrations remaining in situ. Further delineation or assessment of soil conditions is not warranted. Based on the data, it appears that TPHd detected in soil samples is limited and further assessment and/or remediation is not warranted. Subsurface Soil types: Soil beneath the site generally consists of clayey, silty sand, mostly fine to coarse grain, relatively dense to very dense. Remediation: Remediation was not conducted. Nearby Wells: Two DPH supply wells are located within \\% mile of the site. Land Use: All USTs have been removed from this site and were not replaced. The site was previously occupied by a commercial cement supplier and is currently being redeveloped by the City of Moreno Valley for commercial purposes. The cement supply company is no longer operating at the site and has relocated. Case closure letter issued 3/7/2014

LUST:

Global Id: T10000005178

Contact Type: Local Agency Caseworker
Contact Name: ANDREA BRIONES
Organization Name: RIVERSIDE COUNTY LOP
Address: 3880 LEMON ST SUITE 200

City: RIVERSIDE
Email: abriones@rivco.org
Phone Number: 9519558980

LUST:

 Global Id:
 T10000005178

 Action Type:
 ENFORCEMENT

 Date:
 10/07/2013

Action: Notification - Proposition 65 - #RCDEH100713

Global Id: T10000005178
Action Type: ENFORCEMENT
Date: 10/07/2013

Action: Unauthorized Release Form - #RCDEH URF

Global Id: T10000005178
Action Type: Other
Date: 09/11/2013
Action: Leak Stopped

Global Id: T10000005178
Action Type: ENFORCEMENT
Date: 12/09/2013

Action: Notification - Public Notice of Case Closure - #RCDEH#12913

Global Id: T10000005178
Action Type: ENFORCEMENT
Date: 10/11/2013

Direction Distance

Elevation Site Database(s) EPA ID Number

# **ROBERTSONS READY MIX INC (Continued)**

S101590164

**EDR ID Number** 

Action: File review

Global Id: T1000005178
Action Type: ENFORCEMENT
Date: 12/09/2013

Action: LOP Case Closure Summary to RB - #RCDEH#12913

 Global Id:
 T10000005178

 Action Type:
 ENFORCEMENT

 Date:
 12/06/2013

Action: File review - #RCDEH SITE SUMMARY

Global Id: T10000005178
Action Type: ENFORCEMENT
Date: 12/09/2013

Action: Staff Letter - #RCDEH#12913

 Global Id:
 T10000005178

 Action Type:
 ENFORCEMENT

 Date:
 03/07/2014

Action: Closure/No Further Action Letter - #RCDEH closure docs

Global Id: T1000005178
Action Type: Other
Date: 10/01/2013
Action: Leak Reported

 Global Id:
 T10000005178

 Action Type:
 RESPONSE

 Date:
 09/25/2013

Action: Preliminary Site Assessment Report

 Global Id:
 T10000005178

 Action Type:
 RESPONSE

 Date:
 10/11/2013

Action: Preliminary Site Assessment Report

 Global Id:
 T10000005178

 Action Type:
 RESPONSE

 Date:
 12/31/2013

Action: Other Report / Document

Global Id: T10000005178
Action Type: ENFORCEMENT
Date: 10/07/2013

Action: Notice of Responsibility - #RCDEH#100713

 Global Id:
 T10000005178

 Action Type:
 Other

 Date:
 10/01/2013

 Action:
 Leak Discovery

LUST:

Global Id: T10000005178

Status: Open - Case Begin Date

Status Date: 09/11/2013

Direction Distance

Elevation Site Database(s) EPA ID Number

# **ROBERTSONS READY MIX INC (Continued)**

S101590164

**EDR ID Number** 

Global Id: T10000005178

Status: Open - Assessment & Interim Remedial Action

Status Date: 10/01/2013

Global Id: T10000005178

Status: Open - Eligible for Closure

Status Date: 10/01/2013

Global Id: T10000005178

Status: Completed - Case Closed

Status Date: 03/07/2014

Name: ROBERTSON'S READY MIX INC.

Address: 12890 DAY ST

City,State,Zip: MORENO VALLEY, CA 92553 Lead Agency: RIVERSIDE COUNTY LOP

Case Type: LUST Cleanup Site

Geo Track: http://geotracker.waterboards.ca.gov/profile\_report.asp?global\_id=T0606500485

 Global Id:
 T0606500485

 Latitude:
 33.932648

 Longitude:
 -117.277634

Status: Completed - Case Closed

 Status Date:
 01/22/1998

 Case Worker:
 SCB

 RB Case Number:
 083302961T

Local Agency: RIVERSIDE COUNTY LOP File Location: Local Agency Warehouse

Local Case Number: 961179
Potential Media Affect: Soil
Potential Contaminants of Concern: Diesel
Site History: Not reported

LUST:

Global Id: T0606500485

Contact Type: Regional Board Caseworker

Contact Name: ROSE SCOTT

Organization Name: SANTA ANA RWQCB (REGION 8)
Address: 3737 MAIN STREET, SUITE 500

City: RIVERSIDE

Email: rose.scott@waterboards.ca.gov

Phone Number: 9513206375

Global Id: T0606500485

Contact Type: Local Agency Caseworker
Contact Name: SHARON BOLTINGHOUSE
Organization Name: RIVERSIDE COUNTY LOP
Address: 3880 LEMON ST SUITE 200

City: RIVERSIDE
Email: sbolting@rivco.org
Phone Number: 9519558980

LUST:

 Global Id:
 T0606500485

 Action Type:
 Other

 Date:
 11/26/1996

 Action:
 Leak Reported

Direction Distance

Elevation Site Database(s) EPA ID Number

# ROBERTSONS READY MIX INC (Continued)

S101590164

**EDR ID Number** 

 Global Id:
 T0606500485

 Action Type:
 ENFORCEMENT

 Date:
 01/22/1998

Action: Closure/No Further Action Letter - #RCDEH0122

 Global Id:
 T0606500485

 Action Type:
 ENFORCEMENT

 Date:
 01/21/1998

Action: File review - #RCDEH Upload Site File 9/7/2010

 Global Id:
 T0606500485

 Action Type:
 Other

 Date:
 11/20/1996

 Action:
 Leak Discovery

 Global Id:
 T0606500485

 Action Type:
 REMEDIATION

 Date:
 01/07/1997

 Action:
 Excavation

 Global Id:
 T0606500485

 Action Type:
 Other

 Date:
 11/20/1996

 Action:
 Leak Stopped

LUST:

Global Id: T0606500485

Status: Open - Case Begin Date

Status Date: 11/20/1996

----------

Global Id: T0606500485 Status: Open - Site Assessment

Status: Open - Site Status Date: 11/26/1996

Global Id: T0606500485

Status: Open - Site Assessment

Status Date: 11/27/1996

Global Id: T0606500485
Status: Open - Remediation

Status Date: 01/07/1997

Global Id: T0606500485

Status: Completed - Case Closed

Status Date: 01/22/1998

CERS HAZ WASTE:

Name: AT&T MOBILITY - CANYON SPRGS (USID26339)

Address: 12890 DAY ST

City, State, Zip: MORENO VALLEY, CA 92553

 Site ID:
 9148

 CERS ID:
 10323253

CERS Description: Hazardous Waste Generator

Direction Distance

**EDR ID Number** Elevation Site Database(s) **EPA ID Number** 

# **ROBERTSONS READY MIX INC (Continued)**

S101590164

SWEEPS UST:

ROBERTSONS READY MIX INC Name:

12890 DAY ST Address: City: MORENO VALLEY

Status: Active Comp Number: 2110 Number:

Board Of Equalization: 44-017877 Referral Date: 11-18-92 Action Date: 11-18-92 Created Date: 02-29-88 Owner Tank Id: 000913

SWRCB Tank Id: 33-000-002110-000001

Tank Status: Capacity: 12000 Active Date: 11-18-92 Tank Use: M.V. FUEL STG: Content: **DIESEL** 

Number Of Tanks:

CA FID UST:

33005414 Facility ID: UTNKA Regulated By: Regulated ID: 00002110 Cortese Code: Not reported SIC Code: Not reported 7146567372 Facility Phone: Mail To: Not reported

Mailing Address: 6830 VAN BUREN BLVD

Mailing Address 2: Not reported

Mailing City, St, Zip: **MORENO VALLEY 92388** 

Contact: Not reported Not reported Contact Phone: DUNs Number: Not reported NPDES Number: Not reported EPA ID: Not reported Comments: Not reported Status: Active

CORTESE:

Name: ROBERTSON'S READY MIX INC.

Address: 12890 DAY ST

City,State,Zip: MORENO VALLEY, CA 92553

Region: **CORTESE** Envirostor Id: Not reported Global ID: T0606500485

Site/Facility Type: LUST CLEANUP SITE

Cleanup Status: **COMPLETED - CASE CLOSED** 

Status Date: Not reported Site Code: Not reported Latitude: Not reported Longitude: Not reported Owner: Not reported Enf Type: Not reported Swat R: Not reported

Direction Distance

Elevation Site Database(s) EPA ID Number

# **ROBERTSONS READY MIX INC (Continued)**

S101590164

**EDR ID Number** 

Flag: active Not reported Order No: Waste Discharge System No: Not reported Effective Date: Not reported Region 2: Not reported WID Id: Not reported Solid Waste Id No: Not reported Waste Management Uit Name: Not reported File Name: Active Open

Name: ROBERTSON'S READY MIX INC.

Address: 12890 DAY ST

City, State, Zip: MORENO VALLEY, CA 92388

Region: CORTESE
Envirostor Id: Not reported
Global ID: T10000005178
Site/Facility Type: LUST CLEANUP SITE

Cleanup Status: COMPLETED - CASE CLOSED

Status Date: Not reported Site Code: Not reported Latitude: Not reported Longitude: Not reported Owner: Not reported Enf Type: Not reported Not reported Swat R: Flag: active Order No: Not reported Waste Discharge System No: Not reported Effective Date: Not reported Region 2: Not reported WID Id: Not reported Solid Waste Id No: Not reported Waste Management Uit Name: Not reported

HIST CORTESE:

File Name:

edr\_fname: ROBERTSON'S READY MIX

edr\_fadd1: 12890

City, State, Zip: MORENO VALLEY, CA 92553

Region: CORTESE
Facility County Code: 33
Reg By: LTNKA
Reg Id: 083302961T

NPDES:

Name: ROBERTSONS READY MIX Address: 12890 DAY STREET

Active Open

City,State,Zip: MORENO VALLEY, CA 92878

Facility Status: Not reported NPDES Number: Not reported Region: Not reported Agency Number: Not reported Regulatory Measure ID: Not reported Place ID: Not reported Order Number: Not reported WDID: 8 33C367860

Direction Distance Elevation

ation Site Database(s) EPA ID Number

# **ROBERTSONS READY MIX INC (Continued)**

S101590164

**EDR ID Number** 

Regulatory Measure Type: Construction Program Type: Not reported Adoption Date Of Regulatory Measure: Not reported Effective Date Of Regulatory Measure: Not reported Termination Date Of Regulatory Measure: Not reported Expiration Date Of Regulatory Measure: Not reported Not reported Discharge Address: Discharge Name: Not reported Discharge City: Not reported Discharge State: Not reported Discharge Zip: Not reported Status: Terminated Status Date: 08/25/2015

Operator Name: Robertsons Ready Mix

Operator Address: PO Box 3600
Operator City: Corona
Operator State: California
Operator Zip: 92878

NPDES as of 03/2018:

NPDES Number: Not reported Status: Not reported Agency Number: Not reported

Region: Regulatory Measure ID: 441574 Order Number: Not reported Regulatory Measure Type: Construction Place ID: Not reported WDID: 8 33C367860 Program Type: Not reported Adoption Date Of Regulatory Measure: Not reported Effective Date Of Regulatory Measure: Not reported **Expiration Date Of Regulatory Measure:** Not reported 08/19/2015 Termination Date Of Regulatory Measure: Discharge Name: Not reported Discharge Address: Not reported Discharge City: Not reported Discharge State: Not reported Discharge Zip: Not reported 09/27/2013 Received Date: 10/01/2013 Processed Date: Status: **Terminated** Status Date: 08/25/2015 Place Size: 4.2 Place Size Unit: Acres

Contact: Roger Hortick
Contact Title: Not reported
Contact Phone: 951-685-2200
Contact Phone Ext: Not reported
Contact Email: roger@rrmca.com
Operator Name: Robertsons Ready Mix

Operator Address: PO Box 3600
Operator City: Corona
Operator State: California
Operator Zip: 92878
Operator Contact: Roger Hortick
Operator Contact Title: Not reported
Operator Contact Phone: 951-685-2200

Distance
Elevation Site

Site Database(s) EPA ID Number

#### **ROBERTSONS READY MIX INC (Continued)**

S101590164

**EDR ID Number** 

Operator Contact Phone Ext:
Operator Contact Email:
Operator Type:
Operator Op

Developer Address:

Developer City:

Developer State:

Developer Zip:

Developer Contact:

Developer Contact:

Developer Contact Title:

Developer Contact Title:

PO Box 3600

California

PO Box 3600

Rogrania

Constype Linear Utility Ind: N

Emergency Phone: Not reported Emergency Phone Ext: Not reported

Constype Above Ground Ind:

Constype Below Ground Ind:

N
Constype Cable Line Ind:

Constype Comm Line Ind:

N
Constype Commertial Ind:

N
Constype Electrical Line Ind:

N
Constype Gas Line Ind:

N
Constype Industrial Ind:

N

Constype Other Description: Demolition of existing Batch Plant.

Constype Other Ind: Y
Constype Recons Ind: N
Constype Residential Ind: N
Constype Transport Ind: N

Constype Utility Description: Not reported

Constype Utility Ind: N
Constype Water Sewer Ind: N
Dir Discharge Uswater Ind: N

Receiving Water Name: Not reported Certifier: Roger Hortick

Certifier Title: Environmental Director

Certification Date: 27-SEP-13
Primary Sic: Not reported
Secondary Sic: Not reported
Tertiary Sic: Not reported

NPDES Number: CAS000002 Status: Terminated

 Agency Number:
 0

 Region:
 8

 Regulatory Measure ID:
 441574

Order Number: 2009-0009-DWQ

Regulatory Measure Type: Enrollee Place ID: Not reported WDID: 8 33C367860 Program Type: Construction Adoption Date Of Regulatory Measure: Not reported Effective Date Of Regulatory Measure: 10/01/2013 Expiration Date Of Regulatory Measure: Not reported Termination Date Of Regulatory Measure: 08/19/2015

Discharge Name: Robertsons Ready Mix

Discharge Address: PO Box 3600
Discharge City: Corona
Discharge State: California
Discharge Zip: 92878

Distance
Elevation Site

ROBERTSONS READY MIX INC (Continued)

S101590164

Database(s)

**EDR ID Number** 

**EPA ID Number** 

# Received Date: Not reported

Processed Date: Not reported Not reported Status: Status Date: Not reported Place Size: Not reported Not reported Place Size Unit: Not reported Contact: Contact Title: Not reported Not reported Contact Phone: Contact Phone Ext: Not reported Not reported Contact Email: Operator Name: Not reported Operator Address: Not reported Operator City: Not reported Operator State: Not reported Operator Zip: Not reported **Operator Contact:** Not reported Operator Contact Title: Not reported **Operator Contact Phone:** Not reported Operator Contact Phone Ext: Not reported Operator Contact Email: Not reported Operator Type: Not reported Not reported Developer: Developer Address: Not reported Developer City: Not reported Developer State: Not reported Developer Zip: Not reported **Developer Contact:** Not reported **Developer Contact Title:** Not reported Constype Linear Utility Ind: Not reported **Emergency Phone:** Not reported Emergency Phone Ext: Not reported Constype Above Ground Ind: Not reported Constype Below Ground Ind: Not reported Not reported Constype Cable Line Ind: Constype Comm Line Ind: Not reported Constype Commertial Ind: Not reported Constype Electrical Line Ind: Not reported Constype Gas Line Ind: Not reported Constype Industrial Ind: Not reported Constype Other Description: Not reported Not reported Constype Other Ind: Constype Recons Ind: Not reported Constype Residential Ind: Not reported Constype Transport Ind: Not reported Constype Utility Description: Not reported Constype Utility Ind: Not reported Constype Water Sewer Ind: Not reported Dir Discharge Uswater Ind: Not reported Receiving Water Name: Not reported Certifier: Not reported Certifier Title: Not reported Certification Date: Not reported Primary Sic: Not reported Secondary Sic: Not reported

Not reported

**Tertiary Sic:** 

Direction Distance Elevation

Database(s) EPA ID Number

Database(s) EPA ID Number

# **ROBERTSONS READY MIX INC (Continued)**

S101590164

Name: ROBERTSONS READY MIX MORENO VALLEY BATCH PLANT

Address: 12890 DAY ST

City, State, Zip: MORENO VALLEY, CA -

Facility Status: Not reported NPDES Number: Not reported Not reported Region: Not reported Agency Number: Regulatory Measure ID: Not reported Place ID: Not reported Order Number: Not reported WDID: Not reported Industrial Regulatory Measure Type: Program Type: Not reported Adoption Date Of Regulatory Measure: Not reported Effective Date Of Regulatory Measure: Not reported Not reported Termination Date Of Regulatory Measure: Expiration Date Of Regulatory Measure: Not reported Not reported Discharge Address: Discharge Name: Not reported Discharge City: Not reported Discharge State: Not reported Discharge Zip: Not reported

Operator Name: Robertsons Ready Mix

Returned

09/24/2013

Operator Address: PO Box 3600
Operator City: Corona
Operator State: California
Operator Zip: 92878

NOTIFY 65:

Status:

Status Date:

Name: ROBERTSON'S READY MIX INC.

Address: 12890 DAY ST

City, State, Zip: MORENO VALLEY, CA 92388

Date Reported: Not reported Staff Initials: Not reported Board File Number: Not reported Facility Type: Not reported Discharge Date: Not reported Issue Date: 10/07/2013 Incident Description: Not reported

Name: ROBERTSON'S READY MIX INC

Address: 12890 DAY ST

City, State, Zip: MORENO VALLEY, CA 92388

Date Reported: Not reported
Staff Initials: Not reported
Board File Number: Not reported
Facility Type: Not reported
Discharge Date: Not reported
Issue Date: Not reported
Incident Description: Not reported

CIWQS:

Name: ROBERTSONS READY MIX Address: 12890 DAY STREET

Direction Distance

**EDR ID Number** Elevation Site Database(s) **EPA ID Number** 

# **ROBERTSONS READY MIX INC (Continued)**

S101590164

City, State, Zip: MORENO VALLEY, CA 92878

Agency: Robertsons Ready Mix

Agency Address: PO Box 3600, Corona, CA 92878

Place/Project Type: Construction - Other: Demolition of existing Batch Plant.

SIC/NAICS: Not reported

Region:

Program: CONSTW Regulatory Measure Status: **Terminated** 

Regulatory Measure Type: Storm water construction Order Number: 2009-0009-DWQ

WDID: 8 33C367860 NPDES Number: CAS000002 Adoption Date: Not reported Effective Date: 10/01/2013 08/19/2015 Termination Date: Expiration/Review Date: Not reported Design Flow: Not reported Major/Minor: Not reported Complexity: Not reported Not reported TTWQ:

Enforcement Actions within 5 years: 0 Violations within 5 years: 0 33.93265 Latitude:

Longitude: -117.27763

CERS:

Name: AT&T MOBILITY - CANYON SPRGS (USID26339)

Address: 12890 DAY ST

City, State, Zip: MORENO VALLEY, CA 92553

9148 Site ID: CERS ID: 10323253

**CERS** Description: Chemical Storage Facilities

Evaluation:

Eval General Type: Compliance Evaluation Inspection

03-21-2018 Eval Date:

Violations Found: No

Eval Type: Routine done by local agency

**Eval Notes:** Not reported

Eval Division: Riverside County Department of Env Health

Eval Program: **HMRRP** Eval Source: **CERS** 

Eval General Type: Compliance Evaluation Inspection

06-16-2015 Eval Date:

Violations Found:

Eval Type: Routine done by local agency **Eval Notes:** Routine Inspection w/Wes W.

**Eval Division:** Riverside County Department of Env Health

Eval Program: **HMRRP Eval Source: CERS** 

Affiliation:

Affiliation Type Desc: **CUPA District** 

**Entity Name:** Riverside Cnty Env Health

**Entity Title:** Not reported

4065 County Circle Drive, Room 104 Affiliation Address:

Direction Distance

**EDR ID Number** Elevation Site Database(s) **EPA ID Number** 

# **ROBERTSONS READY MIX INC (Continued)**

S101590164

Affiliation City: Riverside Affiliation State: CA Affiliation Country: Not reported Affiliation Zip: 92503 (951) 358-5055 Affiliation Phone:

Affiliation Type Desc: Legal Owner

Entity Name: New Cingular Wireless PCS, LLC dba AT&T Mobility

Entity Title: Not reported

Affiliation Address: 308 S. Akard St., 17th Floor

Affiliation City: Dallas Affiliation State: TX

Affiliation Country: **United States** Affiliation Zip: 75202

Affiliation Phone: (214) 464-1712

Affiliation Type Desc: **Document Preparer** 

Peter Burnell, Sigma Consultants, Inc. **Entity Name:** 

**Entity Title:** Not reported Affiliation Address: Not reported Affiliation City: Not reported Affiliation State: Not reported Affiliation Country: Not reported Affiliation Zip: Not reported Affiliation Phone: Not reported

Affiliation Type Desc: **Environmental Contact** 

**Entity Name:** AT&T EH&S Hotline - Option #1

Entity Title: Not reported

Affiliation Address: 308 S. Akard St., 17th Floor

Affiliation City: Dallas Affiliation State: ΤX

Affiliation Country: Not reported Affiliation Zip: 75202 Affiliation Phone: Not reported

Affiliation Type Desc: Facility Mailing Address

**Entity Name:** Mailing Address **Entity Title:** Not reported

Affiliation Address: 308 S. Akard St., 17th Floor

Affiliation City: Dallas Affiliation State: TX

Affiliation Country: Not reported Affiliation Zip: 75202 Affiliation Phone: Not reported

Affiliation Type Desc: Identification Signer Entity Name: Jeremy McGrue

National EPCRA Manager **Entity Title:** 

Affiliation Address: Not reported Affiliation City: Not reported Affiliation State: Not reported Affiliation Country: Not reported Affiliation Zip: Not reported Affiliation Phone: Not reported

Affiliation Type Desc: Operator

Direction Distance

Elevation Site Database(s) EPA ID Number

# **ROBERTSONS READY MIX INC (Continued)**

S101590164

**EDR ID Number** 

Entity Name: AT&T Mobility Entity Title: Not reported Affiliation Address: Not reported Affiliation City: Not reported Affiliation State: Not reported Affiliation Country: Not reported Not reported Affiliation Zip: Affiliation Phone: (800) 566-9347

Affiliation Type Desc: Parent Corporation **Entity Name:** AT&T Mobility Entity Title: Not reported Affiliation Address: Not reported Affiliation City: Not reported Affiliation State: Not reported Not reported Affiliation Country: Not reported Affiliation Zip: Affiliation Phone: Not reported

Name: ROBERTSON'S READY MIX INC.

Address: 12890 DAY ST

City, State, Zip: MORENO VALLEY, CA 92388

 Site ID:
 243520

 CERS ID:
 T10000005178

CERS Description: Leaking Underground Storage Tank Cleanup Site

Affiliation:

Affiliation Type Desc: Local Agency Caseworker

Entity Name: ANDREA BRIONES - RIVERSIDE COUNTY LOP

Entity Title: Not reported

Affiliation Address: 3880 LEMON ST SUITE 200

Affiliation City: RIVERSIDE

Affiliation State: CA

Affiliation Country: Not reported Affiliation Zip: Not reported Affiliation Phone: 9519558980

Name: ROBERTSONS READY MIX - MORENO VALLEY

Address: 12890 DAY ST

City, State, Zip: MORENO VALLEY, CA 92553

Site ID: 256966 CERS ID: 110041526131

CERS Description: US EPA Air Emission Inventory System (EIS)

Affiliation:

Affiliation Type Desc: **Environmental Contact** Entity Name: ANDY ARTHUR Entity Title: PLANT MANAGER Affiliation Address: Not reported Affiliation City: Not reported Affiliation State: Not reported Affiliation Country: Not reported Affiliation Zip: Not reported Affiliation Phone: Not reported

Affiliation Type Desc: Local Agency Caseworker

Direction Distance

Elevation Site Database(s) EPA ID Number

#### **ROBERTSONS READY MIX INC (Continued)**

S101590164

**EDR ID Number** 

Entity Name: SHARON BOLTINGHOUSE - RIVERSIDE COUNTY LOP

Entity Title: Not reported

Affiliation Address: 3880 LEMON ST SUITE 200

Affiliation City: RIVERSIDE

Affiliation State: CA

Affiliation Country: Not reported Affiliation Zip: Not reported Affiliation Phone: 9519558980

Affiliation Type Desc: Operator

Entity Name: ROBERTSONS READY MIX

Entity Title: OPERATOR
Affiliation Address: POBOX 3600
Affiliation City: CORONA
Affiliation State: CA

Affiliation Country: Not reported
Affiliation Zip: Not reported
Affiliation Phone: Not reported

Affiliation Type Desc: Regional Board Caseworker

Entity Name: NANCY OLSON MARTIN SANTA ANA RWQCB REGN 8

Entity Title: Not reported

Affiliation Address: 3737 MAIN STREETNA SUITE 500

Affiliation City: RIVERSIDE
Affiliation State: Not reported
Affiliation Country: Not reported
Affiliation Zip: Not reported
Affiliation Phone: Not reported

Affiliation Type Desc: Regional Board Caseworker

Entity Name: ROSE SCOTT - SANTA ANA RWQCB (REGION 8)

Entity Title: Not reported

Affiliation Address: 3737 MAIN STREET, SUITE 500

Affiliation City: RIVERSIDE

Affiliation State: CA

Affiliation Country: Not reported Affiliation Zip: Not reported Affiliation Phone: 9513206375

Affiliation Type Desc: Environmental Contact

Entity Name: David Feldhut Entity Title: Area Manager Affiliation Address: Not reported Not reported Affiliation City: Affiliation State: Not reported Not reported Affiliation Country: Affiliation Zip: Not reported Affiliation Phone: Not reported

Affiliation Type Desc: Environmental Contact

Entity Name: Jackie McEvoy
Entity Title: Administrator
Affiliation Address: POBOX 3600
Affiliation City: CORONA
Affiliation State: CA

Affiliation Country: Not reported
Affiliation Zip: Not reported

Direction Distance

Elevation Site Database(s) EPA ID Number

# **ROBERTSONS READY MIX INC (Continued)**

S101590164

**EDR ID Number** 

Affiliation Phone: Not reported

Affiliation Type Desc: Facility Owner

Entity Name: ROBERTSONS READY MIX

Entity Title:

Affiliation Address:

Affiliation City:

Affiliation State:

Affiliation Country:

Affiliation Country:

Affiliation Country:

Not reported

Affiliation Country: Not reported
Affiliation Zip: Not reported
Affiliation Phone: Not reported

Affiliation Type Desc: Local Agency Caseworker

Entity Name: ANDREA BRIONES RIVERSIDE CNTY LOP

Entity Title: Not reported

Affiliation Address: 3880 LEMON ST SUITE 200

Affiliation City: RIVERSIDE
Affiliation State: Not reported
Affiliation Country: Not reported
Affiliation Zip: Not reported
Affiliation Phone: Not reported

Affiliation Type Desc: Local Agency Caseworker

Entity Name: SHARON BOLTINGHOUSE RIVERSIDE CNTY LOP

Entity Title: Not reported

Affiliation Address: 3880 LEMON ST SUITE 200

Affiliation City: RIVERSIDE
Affiliation State: Not reported
Affiliation Country: Not reported
Affiliation Zip: Not reported
Affiliation Phone: Not reported

Affiliation Type Desc: Regional Board Caseworker

Entity Name: ROSE SCOTT SANTA ANA RWQCB REGN 8

Entity Title: Not reported

Affiliation Address: 3737 MAIN STREETNA SUITE 500

Affiliation City: RIVERSIDE
Affiliation State: Not reported
Affiliation Country: Not reported
Affiliation Zip: Not reported
Affiliation Phone: Not reported

Name: ROBERTSONS READY MIX - MORENO VALLEY

Address: 12890 DAY ST

City, State, Zip: MORENO VALLEY, CA 92553

Site ID: 256966 CERS ID: 70606500485

CERS Description: Leaking Underground Storage Tank Cleanup Site

Affiliation:

Affiliation Type Desc:
Entity Name:
Entity Title:
ANDY ARTHUR
Entity Title:
PLANT MANAGER
Affiliation Address:
Not reported
Affiliation City:
Not reported
Affiliation State:
Not reported
Not reported
Not reported
Affiliation Country:
Not reported

Direction Distance

Elevation Site Database(s) EPA ID Number

# **ROBERTSONS READY MIX INC (Continued)**

S101590164

**EDR ID Number** 

Affiliation Zip: Not reported Affiliation Phone: Not reported

Affiliation Type Desc: Local Agency Caseworker

Entity Name: SHARON BOLTINGHOUSE - RIVERSIDE COUNTY LOP

Entity Title: Not reported

Affiliation Address: 3880 LEMON ST SUITE 200

Affiliation City: RIVERSIDE

Affiliation State: CA

Affiliation Country: Not reported Affiliation Zip: Not reported Affiliation Phone: 9519558980

Affiliation Type Desc: Operator

Entity Name: ROBERTSONS READY MIX

Entity Title: OPERATOR
Affiliation Address: POBOX 3600
Affiliation City: CORONA
Affiliation State: CA

Affiliation Country: Not reported
Affiliation Zip: Not reported
Affiliation Phone: Not reported

Affiliation Type Desc: Regional Board Caseworker

Entity Name: NANCY OLSON MARTIN SANTA ANA RWQCB REGN 8

Entity Title: Not reported

Affiliation Address: 3737 MAIN STREETNA SUITE 500

Affiliation City: RIVERSIDE
Affiliation State: Not reported
Affiliation Country: Not reported
Affiliation Zip: Not reported
Affiliation Phone: Not reported

Affiliation Type Desc: Regional Board Caseworker

Entity Name: ROSE SCOTT - SANTA ANA RWQCB (REGION 8)

Entity Title: Not reported

Affiliation Address: 3737 MAIN STREET, SUITE 500

Affiliation City: RIVERSIDE Affiliation State: CA

Affiliation Country: Not reported
Affiliation Zip: Not reported
Affiliation Phone: 9513206375

Affiliation Type Desc: Environmental Contact

Entity Name: David Feldhut Entity Title: Area Manager Affiliation Address: Not reported Affiliation City: Not reported Affiliation State: Not reported Affiliation Country: Not reported Affiliation Zip: Not reported Affiliation Phone: Not reported

Affiliation Type Desc: Environmental Contact Entity Name: Jackie McEvoy Entity Title: Administrator Affiliation Address: POBOX 3600

Direction Distance

Elevation Site Database(s) **EPA ID Number** 

# **ROBERTSONS READY MIX INC (Continued)**

Affiliation Phone:

S101590164

**EDR ID Number** 

CORONA Affiliation City: Affiliation State: CA

Affiliation Country: Not reported Affiliation Zip: Not reported Affiliation Phone: Not reported

Facility Owner Affiliation Type Desc:

Entity Name: ROBERTSONS READY MIX

Entity Title: **OWNER** Affiliation Address: **POBOX 3600** Affiliation City: **CORONA** Affiliation State: CA Affiliation Country: Not reported Affiliation Zip: Not reported

Affiliation Type Desc: Local Agency Caseworker

ANDREA BRIONES RIVERSIDE CNTY LOP **Entity Name:** 

Not reported

**Entity Title:** Not reported

3880 LEMON ST SUITE 200 Affiliation Address:

Affiliation City: **RIVERSIDE** Affiliation State: Not reported Affiliation Country: Not reported Affiliation Zip: Not reported Not reported Affiliation Phone:

Affiliation Type Desc: Local Agency Caseworker

**Entity Name:** SHARON BOLTINGHOUSE RIVERSIDE CNTY LOP

Entity Title: Not reported

Affiliation Address: 3880 LEMON ST SUITE 200

Affiliation City: **RIVERSIDE** Affiliation State: Not reported Affiliation Country: Not reported Affiliation Zip: Not reported Affiliation Phone: Not reported

Affiliation Type Desc: Regional Board Caseworker

**ROSE SCOTT SANTA ANA RWQCB REGN 8 Entity Name:** 

**Entity Title:** Not reported

Affiliation Address: 3737 MAIN STREETNA SUITE 500

Affiliation City: **RIVERSIDE** Affiliation State: Not reported Affiliation Country: Not reported Not reported Affiliation Zip: Affiliation Phone: Not reported

Name: MORENO VALLEY PLANT 2

Address: 12890 DAY STREET City,State,Zip: MORENO VALLEY, CA 92553

Site ID: 50125

CERS ID: 9238WMRNVL1289D CERS Description: Toxic Release Inventory

Affiliation:

Affiliation Type Desc: **Technical Contact** Entity Name: Jackie McEvoy Entity Title: Not reported

Direction Distance

**EDR ID Number** Elevation Site Database(s) **EPA ID Number** 

# **ROBERTSONS READY MIX INC (Continued)**

S101590164

P.O. BOX 3600 Affiliation Address: Affiliation City: **CORONA** Affiliation State: CA Affiliation Country: Not reported Affiliation Zip: 92553 9514936500 Affiliation Phone:

Affiliation Type Desc: Company Official Entity Name: Jacalene McEvoy **Entity Title:** Administrator Affiliation Address: P.O. BOX 3600 Affiliation City: **CORONA** Affiliation State: CA

Affiliation Country: Not reported Affiliation Zip: 92553 Affiliation Phone: Not reported

Affiliation Type Desc: Parent Company

Entity Name: MCC DEVELOPMENT CORP

Entity Title: Not reported Affiliation Address: P.O. BOX 3600 Affiliation City: **CORONA** Affiliation State: CA Affiliation Country: Not reported Affiliation Zip: 92553 Affiliation Phone: Not reported

Affiliation Type Desc: **Public Contact Entity Name:** Jackie McEvoy Entity Title: Not reported Affiliation Address: P.O. BOX 3600 Affiliation City: **CORONA** 

Affiliation State: CA Affiliation Country: Not reported Affiliation Zip: 92553

Affiliation Phone: 9514936500

MARCH USAR ENVIROSTOR S107736677 29 ssw 3,545 ACRES; E. OF RIVERSIDE N/A

1/2-1 RIVERSIDE, CA 92518

0.886 mi. 4678 ft.

**ENVIROSTOR:** Relative:

Higher Name: MARCH USAR

3,545 ACRES; E. OF RIVERSIDE Address: Actual: City,State,Zip: RIVERSIDE, CA 92518 1567 ft.

Facility ID: 71000040 Status: No Further Action Status Date: 04/05/2005 Site Code: 400685

Site Type: Military Evaluation Open Base Site Type Detailed: Acres: 3545

NPL: NO Regulatory Agencies:

RWQCB 8 - Santa Ana Lead Agency: RWQCB 8 - Santa Ana Map ID MAP FINDINGS Direction

Distance

Elevation Site Database(s) EPA ID Number

#### MARCH USAR (Continued)

S107736677

**EDR ID Number** 

Program Manager: Not reported
Supervisor: Not reported
Division Branch: Cleanup Cypress

Assembly: 64

Senate: Not reported
Special Program: Not reported

Restricted Use: NO

Site Mgmt Req: NONE SPECIFIED

Funding: DERA Latitude: Not reported Longitude: Not reported APN: NONE SPECIFIED Past Use: NONE SPECIFIED Potential COC: NONE SPECIFIED Confirmed COC: NONE SPECIFIED NONE SPECIFIED Potential Description: Alias Name: 400685

Alias Type: Project Code (Site Code)

Alias Name: 71000040

Alias Type: Envirostor ID Number

#### Completed Info:

Completed Area Name: Not reported Completed Sub Area Name: Not reported Completed Document Type: Not reported Comments: Not reported Not reported Comments: Not reported

Future Area Name: Not reported Future Sub Area Name: Not reported Not reported Future Document Type: Future Due Date: Not reported Schedule Area Name: Not reported Schedule Sub Area Name: Not reported Schedule Document Type: Not reported Schedule Due Date: Not reported Schedule Revised Date: Not reported

Count: 14 records. ORPHAN SUMMARY

City	EDR ID	Site Name	Site Address	Zip	Database(s)
EDGEMONT	S121697723	SUBURBAN CLEANERS	22592 ALESSANDRO BLVD	92508	DRYCLEANERS
HEMET	S107538190		CORNER OF STATE & STETSON	92553	CDL
MORENO VALLEY	S107538567		GAWN TRAIL, CROSS OF BOXSPRING		CDL
MORENO VALLEY	S125431918	ALESSANDRO PROPERTIES	14044 OLD 215 FRONTAGE ROAD AN	92553	ENVIROSTOR, VCP
MORENO VALLEY	S107540071		ON SIDE OF OFF-RAMP (SEE GREEN	92553	CDL
RIVERSIDE	S107536322		7800 BLOCK DUFFERN ST, W OF JE		CDL
RIVERSIDE	S107537906		900 BLOCK OF BRADLEY, NEAR WAS	92506	CDL
RIVERSIDE	S107526611		1/2 MILE EAST OF VALLEY WAY/SI		CDL
RIVERSIDE	S107540549		S OF OVERLOOK PARKWAY, E OF GO	92506	CDL
RIVERSIDE	S107539649		OLD EL TORO RD, 2 MI W OF PIED		CDL
RIVERSIDE	S107539475		N SIDE OF CAJALCO RD 1/2M W LA		CDL
RIVERSIDE	S104970783	UCR - PARKING LOT 6	UNIVERSITY OF CALIF, RIVERSIDE		LUST
RIVERSIDE	S107526644		1/4 ML W OF KRAMEDIA ST & BART	92507	CDL
RIVERSIDE COUNTY	S107541240		WINEVILLE, SW CORNER OF GAGELE		CDL

# **GOVERNMENT RECORDS SEARCHED / DATA CURRENCY TRACKING**

To maintain currency of the following federal and state databases, EDR contacts the appropriate governmental agency on a monthly or quarterly basis, as required.

**Number of Days to Update:** Provides confirmation that EDR is reporting records that have been updated within 90 days from the date the government agency made the information available to the public.

#### STANDARD ENVIRONMENTAL RECORDS

#### Federal NPL site list

NPL: National Priority List

National Priorities List (Superfund). The NPL is a subset of CERCLIS and identifies over 1,200 sites for priority cleanup under the Superfund Program. NPL sites may encompass relatively large areas. As such, EDR provides polygon coverage for over 1,000 NPL site boundaries produced by EPA's Environmental Photographic Interpretation Center (EPIC) and regional EPA offices.

Date of Government Version: 10/28/2020 Source: EPA
Date Data Arrived at EDR: 11/05/2020 Telephone: N/A

Date Made Active in Reports: 11/25/2020 Last EDR Contact: 12/02/2020

Number of Days to Update: 20 Next Scheduled EDR Contact: 01/11/2021
Data Release Frequency: Quarterly

**NPL Site Boundaries** 

Sources

EPA's Environmental Photographic Interpretation Center (EPIC)

Telephone: 202-564-7333

EPA Region 1 EPA Region 6

Telephone 617-918-1143 Telephone: 214-655-6659

EPA Region 3 EPA Region 7

Telephone 215-814-5418 Telephone: 913-551-7247

EPA Region 4 EPA Region 8

Telephone 404-562-8033 Telephone: 303-312-6774

EPA Region 5 EPA Region 9

Telephone 312-886-6686 Telephone: 415-947-4246

EPA Region 10

Telephone 206-553-8665

Proposed NPL: Proposed National Priority List Sites

A site that has been proposed for listing on the National Priorities List through the issuance of a proposed rule in the Federal Register. EPA then accepts public comments on the site, responds to the comments, and places on the NPL those sites that continue to meet the requirements for listing.

Date of Government Version: 10/28/2020 Source: EPA
Date Data Arrived at EDR: 11/05/2020 Telephone: N/A

Date Made Active in Reports: 11/25/2020 Last EDR Contact: 12/02/2020

Next Scheduled EDR Contact: 01/11/2021 Data Release Frequency: Quarterly

NPL LIENS: Federal Superfund Liens

Number of Days to Update: 20

Federal Superfund Liens. Under the authority granted the USEPA by CERCLA of 1980, the USEPA has the authority to file liens against real property in order to recover remedial action expenditures or when the property owner received notification of potential liability. USEPA compiles a listing of filed notices of Superfund Liens.

# **GOVERNMENT RECORDS SEARCHED / DATA CURRENCY TRACKING**

Date of Government Version: 10/15/1991 Date Data Arrived at EDR: 02/02/1994 Date Made Active in Reports: 03/30/1994

Number of Days to Update: 56

Source: EPA

Telephone: 202-564-4267 Last EDR Contact: 08/15/2011

Next Scheduled EDR Contact: 11/28/2011 Data Release Frequency: No Update Planned

#### Federal Delisted NPL site list

Delisted NPL: National Priority List Deletions

The National Oil and Hazardous Substances Pollution Contingency Plan (NCP) establishes the criteria that the EPA uses to delete sites from the NPL. In accordance with 40 CFR 300.425.(e), sites may be deleted from the NPL where no further response is appropriate.

Date of Government Version: 10/28/2020 Date Data Arrived at EDR: 11/05/2020 Date Made Active in Reports: 11/25/2020

Number of Days to Update: 20

Source: EPA Telephone: N/A

Last EDR Contact: 12/02/2020

Next Scheduled EDR Contact: 01/11/2021 Data Release Frequency: Quarterly

#### Federal CERCLIS list

FEDERAL FACILITY: Federal Facility Site Information listing

A listing of National Priority List (NPL) and Base Realignment and Closure (BRAC) sites found in the Comprehensive Environmental Response, Compensation and Liability Information System (CERCLIS) Database where EPA Federal Facilities Restoration and Reuse Office is involved in cleanup activities.

Date of Government Version: 04/03/2019 Date Data Arrived at EDR: 04/05/2019 Date Made Active in Reports: 05/14/2019

Number of Days to Update: 39

Source: Environmental Protection Agency

Telephone: 703-603-8704 Last EDR Contact: 10/02/2020

Next Scheduled EDR Contact: 01/11/2021 Data Release Frequency: Varies

#### SEMS: Superfund Enterprise Management System

SEMS (Superfund Enterprise Management System) tracks hazardous waste sites, potentially hazardous waste sites, and remedial activities performed in support of EPA's Superfund Program across the United States. The list was formerly know as CERCLIS, renamed to SEMS by the EPA in 2015. The list contains data on potentially hazardous waste sites that have been reported to the USEPA by states, municipalities, private companies and private persons, pursuant to Section 103 of the Comprehensive Environmental Response, Compensation, and Liability Act (CERCLA). This dataset also contains sites which are either proposed to or on the National Priorities List (NPL) and the sites which are in the screening and assessment phase for possible inclusion on the NPL.

Date of Government Version: 10/28/2020 Date Data Arrived at EDR: 11/05/2020 Date Made Active in Reports: 11/25/2020

Number of Days to Update: 20

Source: EPA

Telephone: 800-424-9346 Last EDR Contact: 12/02/2020

Next Scheduled EDR Contact: 01/25/2021 Data Release Frequency: Quarterly

#### Federal CERCLIS NFRAP site list

SEMS-ARCHIVE: Superfund Enterprise Management System Archive

SEMS-ARCHIVE (Superfund Enterprise Management System Archive) tracks sites that have no further interest under the Federal Superfund Program based on available information. The list was formerly known as the CERCLIS-NFRAP, renamed to SEMS ARCHIVE by the EPA in 2015. EPA may perform a minimal level of assessment work at a site while it is archived if site conditions change and/or new information becomes available. Archived sites have been removed and archived from the inventory of SEMS sites. Archived status indicates that, to the best of EPA's knowledge, assessment at a site has been completed and that EPA has determined no further steps will be taken to list the site on the National Priorities List (NPL), unless information indicates this decision was not appropriate or other considerations require a recommendation for listing at a later time. The decision does not necessarily mean that there is no hazard associated with a given site; it only means that based upon available information, the location is not judged to be potential NPL site.

Date of Government Version: 10/28/2020 Date Data Arrived at EDR: 11/05/2020 Date Made Active in Reports: 11/25/2020

Number of Days to Update: 20

Source: EPA

Telephone: 800-424-9346 Last EDR Contact: 12/02/2020

Next Scheduled EDR Contact: 01/25/2021 Data Release Frequency: Quarterly

### Federal RCRA CORRACTS facilities list

CORRACTS: Corrective Action Report

CORRACTS identifies hazardous waste handlers with RCRA corrective action activity.

Date of Government Version: 06/15/2020 Date Data Arrived at EDR: 06/22/2020 Date Made Active in Reports: 09/17/2020

Number of Days to Update: 87

Source: EPA

Telephone: 800-424-9346 Last EDR Contact: 09/22/2020

Next Scheduled EDR Contact: 01/04/2021 Data Release Frequency: Quarterly

#### Federal RCRA non-CORRACTS TSD facilities list

RCRA-TSDF: RCRA - Treatment, Storage and Disposal

RCRAInfo is EPA's comprehensive information system, providing access to data supporting the Resource Conservation and Recovery Act (RCRA) of 1976 and the Hazardous and Solid Waste Amendments (HSWA) of 1984. The database includes selective information on sites which generate, transport, store, treat and/or dispose of hazardous waste as defined by the Resource Conservation and Recovery Act (RCRA). Transporters are individuals or entities that move hazardous waste from the generator offsite to a facility that can recycle, treat, store, or dispose of the waste. TSDFs treat, store, or dispose of the waste.

Date of Government Version: 06/15/2020 Date Data Arrived at EDR: 06/22/2020 Date Made Active in Reports: 09/18/2020

Number of Days to Update: 88

Source: Environmental Protection Agency

Telephone: (415) 495-8895 Last EDR Contact: 09/22/2020

Next Scheduled EDR Contact: 01/04/2021 Data Release Frequency: Quarterly

## Federal RCRA generators list

RCRA-LQG: RCRA - Large Quantity Generators

RCRAInfo is EPA's comprehensive information system, providing access to data supporting the Resource Conservation and Recovery Act (RCRA) of 1976 and the Hazardous and Solid Waste Amendments (HSWA) of 1984. The database includes selective information on sites which generate, transport, store, treat and/or dispose of hazardous waste as defined by the Resource Conservation and Recovery Act (RCRA). Large quantity generators (LQGs) generate over 1,000 kilograms (kg) of hazardous waste, or over 1 kg of acutely hazardous waste per month.

Date of Government Version: 06/15/2020 Date Data Arrived at EDR: 06/22/2020 Date Made Active in Reports: 09/18/2020

Number of Days to Update: 88

Source: Environmental Protection Agency

Telephone: (415) 495-8895 Last EDR Contact: 09/22/2020

Next Scheduled EDR Contact: 01/04/2021 Data Release Frequency: Quarterly

#### RCRA-SQG: RCRA - Small Quantity Generators

RCRAInfo is EPA's comprehensive information system, providing access to data supporting the Resource Conservation and Recovery Act (RCRA) of 1976 and the Hazardous and Solid Waste Amendments (HSWA) of 1984. The database includes selective information on sites which generate, transport, store, treat and/or dispose of hazardous waste as defined by the Resource Conservation and Recovery Act (RCRA). Small quantity generators (SQGs) generate between 100 kg and 1,000 kg of hazardous waste per month.

Date of Government Version: 06/15/2020 Date Data Arrived at EDR: 06/22/2020 Date Made Active in Reports: 09/18/2020

Number of Days to Update: 88

Source: Environmental Protection Agency

Telephone: (415) 495-8895 Last EDR Contact: 09/22/2020

Next Scheduled EDR Contact: 01/04/2021 Data Release Frequency: Quarterly

RCRA-VSQG: RCRA - Very Small Quantity Generators (Formerly Conditionally Exempt Small Quantity Generators)
RCRAInfo is EPA's comprehensive information system, providing access to data supporting the Resource Conservation
and Recovery Act (RCRA) of 1976 and the Hazardous and Solid Waste Amendments (HSWA) of 1984. The database
includes selective information on sites which generate, transport, store, treat and/or dispose of hazardous waste
as defined by the Resource Conservation and Recovery Act (RCRA). Very small quantity generators (VSQGs) generate
less than 100 kg of hazardous waste, or less than 1 kg of acutely hazardous waste per month.

Date of Government Version: 06/15/2020 Date Data Arrived at EDR: 06/22/2020 Date Made Active in Reports: 09/18/2020

Number of Days to Update: 88

Source: Environmental Protection Agency

Telephone: (415) 495-8895 Last EDR Contact: 09/22/2020

Next Scheduled EDR Contact: 01/04/2021 Data Release Frequency: Quarterly

### Federal institutional controls / engineering controls registries

#### LUCIS: Land Use Control Information System

LUCIS contains records of land use control information pertaining to the former Navy Base Realignment and Closure properties.

Date of Government Version: 08/06/2020 Date Data Arrived at EDR: 08/21/2020 Date Made Active in Reports: 11/11/2020

Number of Days to Update: 82

Source: Department of the Navy Telephone: 843-820-7326 Last EDR Contact: 11/05/2020

Next Scheduled EDR Contact: 02/22/2021 Data Release Frequency: Varies

#### US ENG CONTROLS: Engineering Controls Sites List

A listing of sites with engineering controls in place. Engineering controls include various forms of caps, building foundations, liners, and treatment methods to create pathway elimination for regulated substances to enter environmental media or effect human health.

Date of Government Version: 10/28/2020 Date Data Arrived at EDR: 11/05/2020 Date Made Active in Reports: 11/18/2020

Number of Days to Update: 13

Source: Environmental Protection Agency

Telephone: 703-603-0695 Last EDR Contact: 11/05/2020

Next Scheduled EDR Contact: 03/08/2021 Data Release Frequency: Varies

### US INST CONTROLS: Institutional Controls Sites List

A listing of sites with institutional controls in place. Institutional controls include administrative measures, such as groundwater use restrictions, construction restrictions, property use restrictions, and post remediation care requirements intended to prevent exposure to contaminants remaining on site. Deed restrictions are generally required as part of the institutional controls.

Date of Government Version: 10/28/2020 Date Data Arrived at EDR: 11/05/2020 Date Made Active in Reports: 11/18/2020

Number of Days to Update: 13

Source: Environmental Protection Agency

Telephone: 703-603-0695 Last EDR Contact: 11/05/2020

Next Scheduled EDR Contact: 03/08/2021

Data Release Frequency: Varies

#### Federal ERNS list

ERNS: Emergency Response Notification System

Emergency Response Notification System. ERNS records and stores information on reported releases of oil and hazardous substances.

Date of Government Version: 06/15/2020 Date Data Arrived at EDR: 06/22/2020 Date Made Active in Reports: 09/17/2020

Number of Days to Update: 87

Source: National Response Center, United States Coast Guard

Telephone: 202-267-2180 Last EDR Contact: 09/22/2020

Next Scheduled EDR Contact: 01/04/2021 Data Release Frequency: Quarterly

### State- and tribal - equivalent NPL

RESPONSE: State Response Sites

Identifies confirmed release sites where DTSC is involved in remediation, either in a lead or oversight capacity. These confirmed release sites are generally high-priority and high potential risk.

Date of Government Version: 07/27/2020 Date Data Arrived at EDR: 07/27/2020 Date Made Active in Reports: 10/08/2020

Number of Days to Update: 73

Source: Department of Toxic Substances Control

Telephone: 916-323-3400 Last EDR Contact: 10/26/2020

Next Scheduled EDR Contact: 02/08/2021 Data Release Frequency: Quarterly

### State- and tribal - equivalent CERCLIS

**ENVIROSTOR:** EnviroStor Database

The Department of Toxic Substances Control's (DTSC's) Site Mitigation and Brownfields Reuse Program's (SMBRP's) EnviroStor database identifes sites that have known contamination or sites for which there may be reasons to investigate further. The database includes the following site types: Federal Superfund sites (National Priorities List (NPL)); State Response, including Military Facilities and State Superfund; Voluntary Cleanup; and School sites. EnviroStor provides similar information to the information that was available in CalSites, and provides additional site information, including, but not limited to, identification of formerly-contaminated properties that have been released for reuse, properties where environmental deed restrictions have been recorded to prevent inappropriate land uses, and risk characterization information that is used to assess potential impacts to public health and the environment at contaminated sites.

Date of Government Version: 07/27/2020 Date Data Arrived at EDR: 07/27/2020 Date Made Active in Reports: 10/08/2020

Number of Days to Update: 73

Source: Department of Toxic Substances Control

Telephone: 916-323-3400 Last EDR Contact: 10/26/2020

Next Scheduled EDR Contact: 02/08/2021 Data Release Frequency: Quarterly

### State and tribal landfill and/or solid waste disposal site lists

SWF/LF (SWIS): Solid Waste Information System

Active, Closed and Inactive Landfills. SWF/LF records typically contain an inventory of solid waste disposal facilities or landfills. These may be active or inactive facilities or open dumps that failed to meet RCRA Section 4004 criteria for solid waste landfills or disposal sites.

Date of Government Version: 05/11/2020 Date Data Arrived at EDR: 05/12/2020 Date Made Active in Reports: 07/27/2020

Number of Days to Update: 76

Source: Department of Resources Recycling and Recovery

Telephone: 916-341-6320 Last EDR Contact: 11/10/2020

Next Scheduled EDR Contact: 02/22/2021 Data Release Frequency: Quarterly

### State and tribal leaking storage tank lists

LUST REG 6V: Leaking Underground Storage Tank Case Listing

Leaking Underground Storage Tank locations. Inyo, Kern, Los Angeles, Mono, San Bernardino counties.

Date of Government Version: 06/07/2005 Date Data Arrived at EDR: 06/07/2005 Date Made Active in Reports: 06/29/2005

Number of Days to Update: 22

Source: California Regional Water Quality Control Board Victorville Branch Office (6)

Telephone: 760-241-7365 Last EDR Contact: 09/12/2011

Next Scheduled EDR Contact: 12/26/2011 Data Release Frequency: No Update Planned

LUST REG 5: Leaking Underground Storage Tank Database

Leaking Underground Storage Tank locations. Alameda, Alpine, Amador, Butte, Colusa, Contra Costa, Calveras, El Dorado, Fresno, Glenn, Kern, Kings, Lake, Lassen, Madera, Mariposa, Merced, Modoc, Napa, Nevada, Placer, Plumas, Sacramento, San Joaquin, Shasta, Solano, Stanislaus, Sutter, Tehama, Tulare, Tuolumne, Yolo, Yuba counties.

Date of Government Version: 07/01/2008 Date Data Arrived at EDR: 07/22/2008 Date Made Active in Reports: 07/31/2008

Number of Days to Update: 9

Source: California Regional Water Quality Control Board Central Valley Region (5)

Telephone: 916-464-4834 Last EDR Contact: 07/01/2011

Next Scheduled EDR Contact: 10/17/2011 Data Release Frequency: No Update Planned

LUST REG 4: Underground Storage Tank Leak List

Los Angeles, Ventura counties. For more current information, please refer to the State Water Resources Control Board's LUST database.

Date of Government Version: 09/07/2004 Date Data Arrived at EDR: 09/07/2004 Date Made Active in Reports: 10/12/2004

Number of Days to Update: 35

Source: California Regional Water Quality Control Board Los Angeles Region (4)

Telephone: 213-576-6710 Last EDR Contact: 09/06/2011

Next Scheduled EDR Contact: 12/19/2011 Data Release Frequency: No Update Planned

LUST REG 3: Leaking Underground Storage Tank Database

Leaking Underground Storage Tank locations. Monterey, San Benito, San Luis Obispo, Santa Barbara, Santa Cruz counties.

Date of Government Version: 05/19/2003 Date Data Arrived at EDR: 05/19/2003 Date Made Active in Reports: 06/02/2003

Number of Days to Update: 14

Source: California Regional Water Quality Control Board Central Coast Region (3)

Telephone: 805-542-4786 Last EDR Contact: 07/18/2011

Next Scheduled EDR Contact: 10/31/2011 Data Release Frequency: No Update Planned

LUST REG 2: Fuel Leak List

Leaking Underground Storage Tank locations. Alameda, Contra Costa, Marin, Napa, San Francisco, San Mateo, Santa

Clara, Solano, Sonoma counties.

Date of Government Version: 09/30/2004 Date Data Arrived at EDR: 10/20/2004 Date Made Active in Reports: 11/19/2004

Number of Days to Update: 30

Source: California Regional Water Quality Control Board San Francisco Bay Region (2)

Telephone: 510-622-2433 Last EDR Contact: 09/19/2011

Next Scheduled EDR Contact: 01/02/2012 Data Release Frequency: No Update Planned

LUST: Leaking Underground Fuel Tank Report (GEOTRACKER)

Leaking Underground Storage Tank (LUST) Sites included in GeoTracker. GeoTracker is the Water Boards data management system for sites that impact, or have the potential to impact, water quality in California, with emphasis on groundwater.

Date of Government Version: 09/08/2020 Date Data Arrived at EDR: 09/08/2020 Date Made Active in Reports: 11/30/2020

Number of Days to Update: 83

Source: State Water Resources Control Board

Telephone: see region list Last EDR Contact: 09/08/2020

Next Scheduled EDR Contact: 12/21/2020 Data Release Frequency: Quarterly

LUST REG 1: Active Toxic Site Investigation

Del Norte, Humboldt, Lake, Mendocino, Modoc, Siskiyou, Sonoma, Trinity counties. For more current information, please refer to the State Water Resources Control Board's LUST database.

Date of Government Version: 02/01/2001 Date Data Arrived at EDR: 02/28/2001 Date Made Active in Reports: 03/29/2001

Number of Days to Update: 29

Source: California Regional Water Quality Control Board North Coast (1)

Telephone: 707-570-3769 Last EDR Contact: 08/01/2011

Next Scheduled EDR Contact: 11/14/2011 Data Release Frequency: No Update Planned

LUST REG 8: Leaking Underground Storage Tanks

California Regional Water Quality Control Board Santa Ana Region (8). For more current information, please refer to the State Water Resources Control Board's LUST database.

Date of Government Version: 02/14/2005 Date Data Arrived at EDR: 02/15/2005 Date Made Active in Reports: 03/28/2005

Number of Days to Update: 41

Source: California Regional Water Quality Control Board Santa Ana Region (8)

Telephone: 909-782-4496 Last EDR Contact: 08/15/2011

Next Scheduled EDR Contact: 11/28/2011 Data Release Frequency: No Update Planned

LUST REG 9: Leaking Underground Storage Tank Report

Orange, Riverside, San Diego counties. For more current information, please refer to the State Water Resources Control Board's LUST database.

Date of Government Version: 03/01/2001 Date Data Arrived at EDR: 04/23/2001 Date Made Active in Reports: 05/21/2001

Number of Days to Update: 28

Source: California Regional Water Quality Control Board San Diego Region (9)

Telephone: 858-637-5595 Last EDR Contact: 09/26/2011

Next Scheduled EDR Contact: 01/09/2012

Data Release Frequency: No Update Planned

LUST REG 6L: Leaking Underground Storage Tank Case Listing

For more current information, please refer to the State Water Resources Control Board's LUST database.

Date of Government Version: 09/09/2003 Date Data Arrived at EDR: 09/10/2003 Date Made Active in Reports: 10/07/2003

Number of Days to Update: 27

Source: California Regional Water Quality Control Board Lahontan Region (6)

Telephone: 530-542-5572 Last EDR Contact: 09/12/2011

Next Scheduled EDR Contact: 12/26/2011 Data Release Frequency: No Update Planned

LUST REG 7: Leaking Underground Storage Tank Case Listing

Leaking Underground Storage Tank locations. Imperial, Riverside, San Diego, Santa Barbara counties.

Date of Government Version: 02/26/2004 Date Data Arrived at EDR: 02/26/2004 Date Made Active in Reports: 03/24/2004

Number of Days to Update: 27

Source: California Regional Water Quality Control Board Colorado River Basin Region (7)

Telephone: 760-776-8943 Last EDR Contact: 08/01/2011

Next Scheduled EDR Contact: 11/14/2011 Data Release Frequency: No Update Planned

INDIAN LUST R10: Leaking Underground Storage Tanks on Indian Land LUSTs on Indian land in Alaska, Idaho, Oregon and Washington.

Date of Government Version: 04/14/2020 Date Data Arrived at EDR: 05/20/2020 Date Made Active in Reports: 08/12/2020

Number of Days to Update: 84

Source: EPA Region 10 Telephone: 206-553-2857 Last EDR Contact: 10/23/2020

Next Scheduled EDR Contact: 02/01/2021 Data Release Frequency: Varies

INDIAN LUST R1: Leaking Underground Storage Tanks on Indian Land
A listing of leaking underground storage tank locations on Indian Land.

Date of Government Version: 04/29/2020 Date Data Arrived at EDR: 05/20/2020 Date Made Active in Reports: 08/12/2020

Number of Days to Update: 84

Source: EPA Region 1 Telephone: 617-918-1313 Last EDR Contact: 10/23/2020

Next Scheduled EDR Contact: 02/01/2021 Data Release Frequency: Varies

INDIAN LUST R4: Leaking Underground Storage Tanks on Indian Land LUSTs on Indian land in Florida, Mississippi and North Carolina.

Date of Government Version: 04/14/2020 Date Data Arrived at EDR: 05/26/2020 Date Made Active in Reports: 08/12/2020

Number of Days to Update: 78

Source: EPA Region 4 Telephone: 404-562-8677 Last EDR Contact: 10/23/2020

Next Scheduled EDR Contact: 02/01/2021 Data Release Frequency: Varies

INDIAN LUST R5: Leaking Underground Storage Tanks on Indian Land

Leaking underground storage tanks located on Indian Land in Michigan, Minnesota and Wisconsin.

Date of Government Version: 04/14/2020 Date Data Arrived at EDR: 05/20/2020 Date Made Active in Reports: 08/12/2020

Number of Days to Update: 84

Source: EPA, Region 5 Telephone: 312-886-7439 Last EDR Contact: 10/23/2020

Next Scheduled EDR Contact: 02/01/2021 Data Release Frequency: Varies

INDIAN LUST R9: Leaking Underground Storage Tanks on Indian Land LUSTs on Indian land in Arizona, California, New Mexico and Nevada

Date of Government Version: 04/08/2020 Date Data Arrived at EDR: 05/20/2020 Date Made Active in Reports: 08/12/2020

Number of Days to Update: 84

Source: Environmental Protection Agency

Telephone: 415-972-3372 Last EDR Contact: 10/23/2020

Next Scheduled EDR Contact: 02/01/2021 Data Release Frequency: Varies

INDIAN LUST R8: Leaking Underground Storage Tanks on Indian Land

LUSTs on Indian land in Colorado, Montana, North Dakota, South Dakota, Utah and Wyoming.

Date of Government Version: 04/14/2020 Date Data Arrived at EDR: 05/20/2020 Date Made Active in Reports: 08/12/2020

Number of Days to Update: 84

Source: EPA Region 8 Telephone: 303-312-6271 Last EDR Contact: 10/23/2020

Next Scheduled EDR Contact: 02/01/2021 Data Release Frequency: Varies

INDIAN LUST R7: Leaking Underground Storage Tanks on Indian Land LUSTs on Indian land in Iowa, Kansas, and Nebraska

Date of Government Version: 04/15/2020 Date Data Arrived at EDR: 05/20/2020 Date Made Active in Reports: 08/12/2020

Number of Days to Update: 84

Source: EPA Region 7 Telephone: 913-551-7003 Last EDR Contact: 10/23/2020

Next Scheduled EDR Contact: 02/01/2021 Data Release Frequency: Varies

INDIAN LUST R6: Leaking Underground Storage Tanks on Indian Land LUSTs on Indian land in New Mexico and Oklahoma.

Date of Government Version: 04/08/2020 Date Data Arrived at EDR: 05/20/2020 Date Made Active in Reports: 08/12/2020

Number of Days to Update: 84

Source: EPA Region 6 Telephone: 214-665-6597 Last EDR Contact: 10/23/2020

Next Scheduled EDR Contact: 02/01/2021 Data Release Frequency: Varies

CPS-SLIC: Statewide SLIC Cases (GEOTRACKER)

Cleanup Program Sites (CPS; also known as Site Cleanups [SC] and formerly known as Spills, Leaks, Investigations, and Cleanups [SLIC] sites) included in GeoTracker. GeoTracker is the Water Boards data management system for sites that impact, or have the potential to impact, water quality in California, with emphasis on groundwater.

Date of Government Version: 09/08/2020 Date Data Arrived at EDR: 09/08/2020 Date Made Active in Reports: 11/30/2020

Number of Days to Update: 83

Source: State Water Resources Control Board

Telephone: 866-480-1028 Last EDR Contact: 09/08/2020

Next Scheduled EDR Contact: 12/21/2020 Data Release Frequency: Varies

SLIC REG 1: Active Toxic Site Investigations

The SLIC (Spills, Leaks, Investigations and Cleanup) program is designed to protect and restore water quality from spills, leaks, and similar discharges.

from spills, leaks, and similar discharges.

Date of Government Version: 04/03/2003 Date Data Arrived at EDR: 04/07/2003 Date Made Active in Reports: 04/25/2003

Number of Days to Update: 18

Source: California Regional Water Quality Control Board, North Coast Region (1)

Telephone: 707-576-2220 Last EDR Contact: 08/01/2011

Next Scheduled EDR Contact: 11/14/2011 Data Release Frequency: No Update Planned

SLIC REG 2: Spills, Leaks, Investigation & Cleanup Cost Recovery Listing

The SLIC (Spills, Leaks, Investigations and Cleanup) program is designed to protect and restore water quality

from spills, leaks, and similar discharges.

Date of Government Version: 09/30/2004 Date Data Arrived at EDR: 10/20/2004 Date Made Active in Reports: 11/19/2004

Number of Days to Update: 30

Source: Regional Water Quality Control Board San Francisco Bay Region (2)

Telephone: 510-286-0457 Last EDR Contact: 09/19/2011

Next Scheduled EDR Contact: 01/02/2012 Data Release Frequency: No Update Planned

SLIC REG 3: Spills, Leaks, Investigation & Cleanup Cost Recovery Listing

The SLIC (Spills, Leaks, Investigations and Cleanup) program is designed to protect and restore water quality

from spills, leaks, and similar discharges.

Date of Government Version: 05/18/2006 Date Data Arrived at EDR: 05/18/2006 Date Made Active in Reports: 06/15/2006

Number of Days to Update: 28

Source: California Regional Water Quality Control Board Central Coast Region (3)

Telephone: 805-549-3147 Last EDR Contact: 07/18/2011

Next Scheduled EDR Contact: 10/31/2011 Data Release Frequency: No Update Planned

SLIC REG 4: Spills, Leaks, Investigation & Cleanup Cost Recovery Listing

The SLIC (Spills, Leaks, Investigations and Cleanup) program is designed to protect and restore water quality

from spills, leaks, and similar discharges.

Date of Government Version: 11/17/2004 Date Data Arrived at EDR: 11/18/2004 Date Made Active in Reports: 01/04/2005

Number of Days to Update: 47

Source: Region Water Quality Control Board Los Angeles Region (4)

Telephone: 213-576-6600 Last EDR Contact: 07/01/2011

Next Scheduled EDR Contact: 10/17/2011
Data Release Frequency: No Update Planned

SLIC REG 5: Spills, Leaks, Investigation & Cleanup Cost Recovery Listing

The SLIC (Spills, Leaks, Investigations and Cleanup) program is designed to protect and restore water quality

from spills, leaks, and similar discharges.

Date of Government Version: 04/01/2005 Date Data Arrived at EDR: 04/05/2005 Date Made Active in Reports: 04/21/2005

Number of Days to Update: 16

Source: Regional Water Quality Control Board Central Valley Region (5)

Telephone: 916-464-3291 Last EDR Contact: 09/12/2011

Next Scheduled EDR Contact: 12/26/2011 Data Release Frequency: No Update Planned

SLIC REG 6V: Spills, Leaks, Investigation & Cleanup Cost Recovery Listing

The SLIC (Spills, Leaks, Investigations and Cleanup) program is designed to protect and restore water quality

from spills, leaks, and similar discharges.

Date of Government Version: 05/24/2005 Date Data Arrived at EDR: 05/25/2005 Date Made Active in Reports: 06/16/2005

Number of Days to Update: 22

Source: Regional Water Quality Control Board, Victorville Branch

Telephone: 619-241-6583 Last EDR Contact: 08/15/2011

Next Scheduled EDR Contact: 11/28/2011 Data Release Frequency: No Update Planned

SLIC REG 6L: SLIC Sites

The SLIC (Spills, Leaks, Investigations and Cleanup) program is designed to protect and restore water quality

from spills, leaks, and similar discharges.

Date of Government Version: 09/07/2004 Date Data Arrived at EDR: 09/07/2004 Date Made Active in Reports: 10/12/2004

Number of Days to Update: 35

Source: California Regional Water Quality Control Board, Lahontan Region

Telephone: 530-542-5574 Last EDR Contact: 08/15/2011

Next Scheduled EDR Contact: 11/28/2011 Data Release Frequency: No Update Planned

SLIC REG 7: SLIC List

The SLIC (Spills, Leaks, Investigations and Cleanup) program is designed to protect and restore water quality

from spills, leaks, and similar discharges.

Date of Government Version: 11/24/2004 Date Data Arrived at EDR: 11/29/2004 Date Made Active in Reports: 01/04/2005

Number of Days to Update: 36

Source: California Regional Quality Control Board, Colorado River Basin Region

Telephone: 760-346-7491 Last EDR Contact: 08/01/2011

Next Scheduled EDR Contact: 11/14/2011 Data Release Frequency: No Update Planned

SLIC REG 8: Spills, Leaks, Investigation & Cleanup Cost Recovery Listing

The SLIC (Spills, Leaks, Investigations and Cleanup) program is designed to protect and restore water quality

from spills, leaks, and similar discharges.

Date of Government Version: 04/03/2008 Date Data Arrived at EDR: 04/03/2008 Date Made Active in Reports: 04/14/2008

Number of Days to Update: 11

Source: California Region Water Quality Control Board Santa Ana Region (8)

Telephone: 951-782-3298 Last EDR Contact: 09/12/2011

Next Scheduled EDR Contact: 12/26/2011 Data Release Frequency: No Update Planned

SLIC REG 9: Spills, Leaks, Investigation & Cleanup Cost Recovery Listing

The SLIC (Spills, Leaks, Investigations and Cleanup) program is designed to protect and restore water quality

from spills, leaks, and similar discharges.

Date of Government Version: 09/10/2007 Date Data Arrived at EDR: 09/11/2007 Date Made Active in Reports: 09/28/2007

Number of Days to Update: 17

Source: California Regional Water Quality Control Board San Diego Region (9)

Telephone: 858-467-2980 Last EDR Contact: 08/08/2011

Next Scheduled EDR Contact: 11/21/2011 Data Release Frequency: No Update Planned

## State and tribal registered storage tank lists

FEMA UST: Underground Storage Tank Listing

A listing of all FEMA owned underground storage tanks.

Date of Government Version: 07/21/2020 Date Data Arrived at EDR: 09/03/2020 Date Made Active in Reports: 11/25/2020

Number of Days to Update: 83

Source: FEMA

Telephone: 202-646-5797 Last EDR Contact: 10/01/2020

Next Scheduled EDR Contact: 01/18/2021 Data Release Frequency: Varies

MILITARY UST SITES: Military UST Sites (GEOTRACKER)

Military ust sites

Date of Government Version: 09/08/2020 Date Data Arrived at EDR: 09/08/2020 Date Made Active in Reports: 11/30/2020

Number of Days to Update: 83

Source: State Water Resources Control Board

Telephone: 866-480-1028 Last EDR Contact: 09/08/2020

Next Scheduled EDR Contact: 12/21/2020 Data Release Frequency: Varies

UST: Active UST Facilities

Active UST facilities gathered from the local regulatory agencies

Date of Government Version: 09/08/2020 Date Data Arrived at EDR: 09/08/2020 Date Made Active in Reports: 11/30/2020

Number of Days to Update: 83

Source: SWRCB Telephone: 916-341-5851 Last EDR Contact: 09/08/2020

Next Scheduled EDR Contact: 12/21/2020 Data Release Frequency: Semi-Annually

UST CLOSURE: Proposed Closure of Underground Storage Tank (UST) Cases

UST cases that are being considered for closure by either the State Water Resources Control Board or the Executive Director have been posted for a 60-day public comment period. UST Case Closures being proposed for consideration by the State Water Resources Control Board. These are primarily UST cases that meet closure criteria under the decisional framework in State Water Board Resolution No. 92-49 and other Board orders. UST Case Closures proposed for consideration by the Executive Director pursuant to State Water Board Resolution No. 2012-0061. These are cases that meet the criteria of the Low-Threat UST Case Closure Policy. UST Case Closure Review Denials and Approved Orders.

Date of Government Version: 09/03/2020 Date Data Arrived at EDR: 09/08/2020 Date Made Active in Reports: 12/03/2020

Number of Days to Update: 86

Source: State Water Resources Control Board

Telephone: 916-327-7844 Last EDR Contact: 09/08/2020

Next Scheduled EDR Contact: 12/21/2020

Data Release Frequency: Varies

AST: Aboveground Petroleum Storage Tank Facilities

A listing of aboveground storage tank petroleum storage tank locations.

Date of Government Version: 07/06/2016 Date Data Arrived at EDR: 07/12/2016 Date Made Active in Reports: 09/19/2016

Number of Days to Update: 69

Source: California Environmental Protection Agency

Telephone: 916-327-5092 Last EDR Contact: 09/15/2020

Next Scheduled EDR Contact: 12/28/2020

Data Release Frequency: Varies

INDIAN UST R8: Underground Storage Tanks on Indian Land

The Indian Underground Storage Tank (UST) database provides information about underground storage tanks on Indian land in EPA Region 8 (Colorado, Montana, North Dakota, South Dakota, Utah, Wyoming and 27 Tribal Nations).

Date of Government Version: 04/14/2020 Date Data Arrived at EDR: 05/20/2020 Date Made Active in Reports: 08/13/2020

Number of Days to Update: 85

Source: EPA Region 8 Telephone: 303-312-6137 Last EDR Contact: 10/23/2020

Next Scheduled EDR Contact: 02/01/2021 Data Release Frequency: Varies

INDIAN UST R1: Underground Storage Tanks on Indian Land

The Indian Underground Storage Tank (UST) database provides information about underground storage tanks on Indian land in EPA Region 1 (Connecticut, Maine, Massachusetts, New Hampshire, Rhode Island, Vermont and ten Tribal Nations).

Date of Government Version: 04/29/2020 Date Data Arrived at EDR: 05/20/2020 Date Made Active in Reports: 08/12/2020

Number of Days to Update: 84

Source: EPA, Region 1 Telephone: 617-918-1313 Last EDR Contact: 10/23/2020

Next Scheduled EDR Contact: 02/01/2021 Data Release Frequency: Varies

INDIAN UST R6: Underground Storage Tanks on Indian Land

The Indian Underground Storage Tank (UST) database provides information about underground storage tanks on Indian land in EPA Region 6 (Louisiana, Arkansas, Oklahoma, New Mexico, Texas and 65 Tribes).

Date of Government Version: 04/08/2020 Date Data Arrived at EDR: 05/20/2020 Date Made Active in Reports: 08/12/2020

Number of Days to Update: 84

Source: EPA Region 6 Telephone: 214-665-7591 Last EDR Contact: 10/23/2020

Next Scheduled EDR Contact: 02/01/2021 Data Release Frequency: Varies

INDIAN UST R7: Underground Storage Tanks on Indian Land

The Indian Underground Storage Tank (UST) database provides information about underground storage tanks on Indian land in EPA Region 7 (Iowa, Kansas, Missouri, Nebraska, and 9 Tribal Nations).

Date of Government Version: 04/03/2020 Date Data Arrived at EDR: 05/20/2020 Date Made Active in Reports: 08/12/2020

Number of Days to Update: 84

Source: EPA Region 7 Telephone: 913-551-7003 Last EDR Contact: 10/23/2020

Next Scheduled EDR Contact: 02/01/2021 Data Release Frequency: Varies

INDIAN UST R9: Underground Storage Tanks on Indian Land

The Indian Underground Storage Tank (UST) database provides information about underground storage tanks on Indian land in EPA Region 9 (Arizona, California, Hawaii, Nevada, the Pacific Islands, and Tribal Nations).

Date of Government Version: 04/08/2020 Date Data Arrived at EDR: 05/20/2020 Date Made Active in Reports: 08/12/2020

Number of Days to Update: 84

Source: EPA Region 9 Telephone: 415-972-3368 Last EDR Contact: 10/23/2020

Next Scheduled EDR Contact: 02/01/2021 Data Release Frequency: Varies

INDIAN UST R4: Underground Storage Tanks on Indian Land

The Indian Underground Storage Tank (UST) database provides information about underground storage tanks on Indian land in EPA Region 4 (Alabama, Florida, Georgia, Kentucky, Mississippi, North Carolina, South Carolina, Tennessee and Tribal Nations)

Date of Government Version: 04/14/2020 Date Data Arrived at EDR: 05/26/2020 Date Made Active in Reports: 08/12/2020

Number of Days to Update: 78

Source: EPA Region 4 Telephone: 404-562-9424 Last EDR Contact: 10/23/2020

Next Scheduled EDR Contact: 02/01/2021 Data Release Frequency: Varies

INDIAN UST R5: Underground Storage Tanks on Indian Land

The Indian Underground Storage Tank (UST) database provides information about underground storage tanks on Indian land in EPA Region 5 (Michigan, Minnesota and Wisconsin and Tribal Nations).

Date of Government Version: 04/14/2020 Date Data Arrived at EDR: 05/20/2020 Date Made Active in Reports: 08/12/2020

Number of Days to Update: 84

Source: EPA Region 5 Telephone: 312-886-6136 Last EDR Contact: 10/23/2020

Next Scheduled EDR Contact: 02/01/2021 Data Release Frequency: Varies

INDIAN UST R10: Underground Storage Tanks on Indian Land

The Indian Underground Storage Tank (UST) database provides information about underground storage tanks on Indian land in EPA Region 10 (Alaska, Idaho, Oregon, Washington, and Tribal Nations).

Date of Government Version: 04/14/2020 Date Data Arrived at EDR: 05/20/2020 Date Made Active in Reports: 08/12/2020

Number of Days to Update: 84

Source: EPA Region 10 Telephone: 206-553-2857 Last EDR Contact: 10/23/2020

Next Scheduled EDR Contact: 02/01/2021 Data Release Frequency: Varies

### State and tribal voluntary cleanup sites

INDIAN VCP R7: Voluntary Cleanup Priority Lisitng

A listing of voluntary cleanup priority sites located on Indian Land located in Region 7.

Date of Government Version: 03/20/2008 Date Data Arrived at EDR: 04/22/2008 Date Made Active in Reports: 05/19/2008

Number of Days to Update: 27

Source: EPA, Region 7 Telephone: 913-551-7365 Last EDR Contact: 04/20/2009

Next Scheduled EDR Contact: 07/20/2009 Data Release Frequency: Varies

INDIAN VCP R1: Voluntary Cleanup Priority Listing

A listing of voluntary cleanup priority sites located on Indian Land located in Region 1.

Date of Government Version: 07/27/2015 Date Data Arrived at EDR: 09/29/2015 Date Made Active in Reports: 02/18/2016

Number of Days to Update: 142

Source: EPA, Region 1 Telephone: 617-918-1102 Last EDR Contact: 09/16/2020

Next Scheduled EDR Contact: 01/04/2021 Data Release Frequency: Varies

VCP: Voluntary Cleanup Program Properties

Contains low threat level properties with either confirmed or unconfirmed releases and the project proponents have request that DTSC oversee investigation and/or cleanup activities and have agreed to provide coverage for DTSC's costs.

Date of Government Version: 07/27/2020 Date Data Arrived at EDR: 07/27/2020 Date Made Active in Reports: 10/08/2020

Number of Days to Update: 73

Source: Department of Toxic Substances Control

Telephone: 916-323-3400 Last EDR Contact: 10/26/2020

Next Scheduled EDR Contact: 02/08/2021 Data Release Frequency: Quarterly

### State and tribal Brownfields sites

BROWNFIELDS: Considered Brownfieds Sites Listing

A listing of sites the SWRCB considers to be Brownfields since these are sites have come to them through the MOA Process.

Date of Government Version: 06/22/2020 Date Data Arrived at EDR: 06/22/2020 Date Made Active in Reports: 09/04/2020

Number of Days to Update: 74

Source: State Water Resources Control Board

Telephone: 916-323-7905 Last EDR Contact: 09/22/2020

Next Scheduled EDR Contact: 01/04/2021 Data Release Frequency: Quarterly

## ADDITIONAL ENVIRONMENTAL RECORDS

### Local Brownfield lists

US BROWNFIELDS: A Listing of Brownfields Sites

Brownfields are real property, the expansion, redevelopment, or reuse of which may be complicated by the presence or potential presence of a hazardous substance, pollutant, or contaminant. Cleaning up and reinvesting in these properties takes development pressures off of undeveloped, open land, and both improves and protects the environment. Assessment, Cleanup and Redevelopment Exchange System (ACRES) stores information reported by EPA Brownfields grant recipients on brownfields properties assessed or cleaned up with grant funding as well as information on Targeted Brownfields Assessments performed by EPA Regions. A listing of ACRES Brownfield sites is obtained from Cleanups in My Community. Cleanups in My Community provides information on Brownfields properties for which information is reported back to EPA, as well as areas served by Brownfields grant programs.

Date of Government Version: 06/01/2020 Date Data Arrived at EDR: 06/02/2020 Date Made Active in Reports: 06/09/2020

Number of Days to Update: 7

Source: Environmental Protection Agency

Telephone: 202-566-2777 Last EDR Contact: 09/15/2020

Next Scheduled EDR Contact: 12/28/2020 Data Release Frequency: Semi-Annually

### Local Lists of Landfill / Solid Waste Disposal Sites

WMUDS/SWAT: Waste Management Unit Database

Waste Management Unit Database System. WMUDS is used by the State Water Resources Control Board staff and the Regional Water Quality Control Boards for program tracking and inventory of waste management units. WMUDS is composed of the following databases: Facility Information, Scheduled Inspections Information, Waste Management Unit Information, SWAT Program Information, SWAT Report Summary Information, SWAT Report Summary Data, Chapter 15 (formerly Subchapter 15) Information, Chapter 15 Monitoring Parameters, TPCA Program Information, RCRA Program Information, Closure Information, and Interested Parties Information.

Date of Government Version: 04/01/2000 Date Data Arrived at EDR: 04/10/2000 Date Made Active in Reports: 05/10/2000

Number of Days to Update: 30

Source: State Water Resources Control Board

Telephone: 916-227-4448 Last EDR Contact: 10/20/2020

Next Scheduled EDR Contact: 02/08/2021 Data Release Frequency: No Update Planned

SWRCY: Recycler Database

A listing of recycling facilities in California.

Date of Government Version: 09/08/2020 Date Data Arrived at EDR: 09/08/2020 Date Made Active in Reports: 11/30/2020

Number of Days to Update: 83

Source: Department of Conservation

Telephone: 916-323-3836 Last EDR Contact: 09/08/2020

Next Scheduled EDR Contact: 12/21/2020 Data Release Frequency: Quarterly

HAULERS: Registered Waste Tire Haulers Listing A listing of registered waste tire haulers.

Date of Government Version: 05/28/2020 Date Data Arrived at EDR: 05/29/2020 Date Made Active in Reports: 08/12/2020

Number of Days to Update: 75

Source: Integrated Waste Management Board

Telephone: 916-341-6422 Last EDR Contact: 11/05/2020

Next Scheduled EDR Contact: 02/22/2021 Data Release Frequency: Varies

INDIAN ODI: Report on the Status of Open Dumps on Indian Lands

Location of open dumps on Indian land.

Date of Government Version: 12/31/1998 Date Data Arrived at EDR: 12/03/2007 Date Made Active in Reports: 01/24/2008

Number of Days to Update: 52

Source: Environmental Protection Agency

Telephone: 703-308-8245 Last EDR Contact: 10/20/2020

Next Scheduled EDR Contact: 02/08/2021 Data Release Frequency: Varies

ODI: Open Dump Inventory

An open dump is defined as a disposal facility that does not comply with one or more of the Part 257 or Part 258 Subtitle D Criteria.

Date of Government Version: 06/30/1985 Date Data Arrived at EDR: 08/09/2004 Date Made Active in Reports: 09/17/2004

Number of Days to Update: 39

Source: Environmental Protection Agency

Telephone: 800-424-9346 Last EDR Contact: 06/09/2004 Next Scheduled EDR Contact: N/A

Data Release Frequency: No Update Planned

DEBRIS REGION 9: Torres Martinez Reservation Illegal Dump Site Locations

A listing of illegal dump sites location on the Torres Martinez Indian Reservation located in eastern Riverside County and northern Imperial County, California.

Date of Government Version: 01/12/2009 Date Data Arrived at EDR: 05/07/2009 Date Made Active in Reports: 09/21/2009

Number of Days to Update: 137

Source: EPA, Region 9 Telephone: 415-947-4219 Last EDR Contact: 10/13/2020

Next Scheduled EDR Contact: 02/01/2021 Data Release Frequency: No Update Planned

Telephone: 301-443-1452

IHS OPEN DUMPS: Open Dumps on Indian Land

A listing of all open dumps located on Indian Land in the United States

Date of Government Version: 04/01/2014 Date Data Arrived at EDR: 08/06/2014 Date Made Active in Reports: 01/29/2015

Last EDR Contact: 10/30/2020

Number of Days to Update: 176 Next Scheduled EDR Contact: 02/08/2021 Data Release Frequency: Varies

#### Local Lists of Hazardous waste / Contaminated Sites

US HIST CDL: National Clandestine Laboratory Register

A listing of clandestine drug lab locations that have been removed from the DEAs National Clandestine Laboratory Register.

Date of Government Version: 03/18/2020 Date Data Arrived at EDR: 03/19/2020 Date Made Active in Reports: 06/09/2020

Telephone: 202-307-1000 Last EDR Contact: 11/16/2020

Number of Days to Update: 82

Next Scheduled EDR Contact: 03/08/2021 Data Release Frequency: No Update Planned

Source: Drug Enforcement Administration

Source: Department of Health & Human Serivces, Indian Health Service

HIST CAL-SITES: Calsites Database

The Calsites database contains potential or confirmed hazardous substance release properties. In 1996, California EPA reevaluated and significantly reduced the number of sites in the Calsites database. No longer updated by the state agency. It has been replaced by ENVIROSTOR.

Date of Government Version: 08/08/2005 Date Data Arrived at EDR: 08/03/2006 Date Made Active in Reports: 08/24/2006 Source: Department of Toxic Substance Control Telephone: 916-323-3400

Number of Days to Update: 21

Last EDR Contact: 02/23/2009 Next Scheduled EDR Contact: 05/25/2009

Data Release Frequency: No Update Planned

SCH: School Property Evaluation Program

This category contains proposed and existing school sites that are being evaluated by DTSC for possible hazardous materials contamination. In some cases, these properties may be listed in the CalSites category depending on the level of threat to public health and safety or the environment they pose.

Date of Government Version: 07/27/2020 Date Data Arrived at EDR: 07/27/2020

Source: Department of Toxic Substances Control

Date Made Active in Reports: 10/08/2020

Telephone: 916-323-3400 Last EDR Contact: 10/26/2020

Number of Days to Update: 73

Next Scheduled EDR Contact: 02/08/2021 Data Release Frequency: Quarterly

CDL: Clandestine Drug Labs

A listing of drug lab locations. Listing of a location in this database does not indicate that any illegal drug lab materials were or were not present there, and does not constitute a determination that the location either requires or does not require additional cleanup work.

Date of Government Version: 06/30/2019 Date Data Arrived at EDR: 05/28/2020

Source: Department of Toxic Substances Control

Date Made Active in Reports: 08/12/2020

Telephone: 916-255-6504 Last EDR Contact: 11/11/2020

Number of Days to Update: 76

Next Scheduled EDR Contact: 01/18/2021 Data Release Frequency: Varies

CERS HAZ WASTE: CERS HAZ WASTE

List of sites in the California Environmental Protection Agency (CalEPA) Regulated Site Portal which fall under the Hazardous Chemical Management, Hazardous Waste Onsite Treatment, Household Hazardous Waste Collection, Hazardous Waste Generator, and RCRA LQ HW Generator programs.

Date of Government Version: 07/20/2020 Date Data Arrived at EDR: 07/21/2020 Date Made Active in Reports: 10/07/2020

Number of Days to Update: 78

Source: CalEPA

Telephone: 916-323-2514 Last EDR Contact: 10/19/2020

Next Scheduled EDR Contact: 02/01/2021 Data Release Frequency: Quarterly

TOXIC PITS: Toxic Pits Cleanup Act Sites

Toxic PITS Cleanup Act Sites. TOXIC PITS identifies sites suspected of containing hazardous substances where cleanup

has not yet been completed.

Date of Government Version: 07/01/1995 Date Data Arrived at EDR: 08/30/1995 Date Made Active in Reports: 09/26/1995

Number of Days to Update: 27

Source: State Water Resources Control Board

Telephone: 916-227-4364 Last EDR Contact: 01/26/2009

Next Scheduled EDR Contact: 04/27/2009

Data Release Frequency: No Update Planned

US CDL: Clandestine Drug Labs

A listing of clandestine drug lab locations. The U.S. Department of Justice ("the Department") provides this web site as a public service. It contains addresses of some locations where law enforcement agencies reported they found chemicals or other items that indicated the presence of either clandestine drug laboratories or dumpsites. In most cases, the source of the entries is not the Department, and the Department has not verified the entry and does not guarantee its accuracy. Members of the public must verify the accuracy of all entries by, for example, contacting local law enforcement and local health departments.

Date of Government Version: 03/18/2020 Date Data Arrived at EDR: 03/19/2020 Date Made Active in Reports: 06/09/2020

Number of Days to Update: 82

Source: Drug Enforcement Administration

Telephone: 202-307-1000 Last EDR Contact: 11/16/2020

Next Scheduled EDR Contact: 03/08/2021 Data Release Frequency: Quarterly

PFAS: PFAS Contamination Site Location Listing

A listing of PFAS contaminated sites included in the GeoTracker database.

Date of Government Version: 09/08/2020 Date Data Arrived at EDR: 09/08/2020 Date Made Active in Reports: 12/01/2020

Number of Days to Update: 84

Source: State Water Resources Control Board

Telephone: 866-480-1028 Last EDR Contact: 09/08/2020

Next Scheduled EDR Contact: 12/21/2020

Data Release Frequency: Varies

### Local Lists of Registered Storage Tanks

SWEEPS UST: SWEEPS UST Listing

Statewide Environmental Evaluation and Planning System. This underground storage tank listing was updated and maintained by a company contacted by the SWRCB in the early 1990's. The listing is no longer updated or maintained. The local agency is the contact for more information on a site on the SWEEPS list.

Date of Government Version: 06/01/1994 Date Data Arrived at EDR: 07/07/2005 Date Made Active in Reports: 08/11/2005

Number of Days to Update: 35

Source: State Water Resources Control Board

Telephone: N/A

Last EDR Contact: 06/03/2005 Next Scheduled EDR Contact: N/A

Data Release Frequency: No Update Planned

UST MENDOCINO: Mendocino County UST Database

A listing of underground storage tank locations in Mendocino County.

Date of Government Version: 05/20/2020 Date Data Arrived at EDR: 05/20/2020 Date Made Active in Reports: 08/06/2020

Number of Days to Update: 78

Source: Department of Public Health Telephone: 707-463-4466

Last EDR Contact: 11/16/2020

Next Scheduled EDR Contact: 03/08/2021 Data Release Frequency: Annually

HIST UST: Hazardous Substance Storage Container Database

The Hazardous Substance Storage Container Database is a historical listing of UST sites. Refer to local/county source for current data.

Date of Government Version: 10/15/1990 Date Data Arrived at EDR: 01/25/1991 Date Made Active in Reports: 02/12/1991

Number of Days to Update: 18

Source: State Water Resources Control Board

Telephone: 916-341-5851 Last EDR Contact: 07/26/2001 Next Scheduled EDR Contact: N/A

Data Release Frequency: No Update Planned

SAN FRANCISCO AST: Aboveground Storage Tank Site Listing

Aboveground storage tank sites

Date of Government Version: 08/03/2020 Date Data Arrived at EDR: 08/05/2020 Date Made Active in Reports: 10/22/2020

Number of Days to Update: 78

Source: San Francisco County Department of Public Health

Telephone: 415-252-3896 Last EDR Contact: 10/28/2020

Next Scheduled EDR Contact: 02/15/2021 Data Release Frequency: Varies

CERS TANKS: California Environmental Reporting System (CERS) Tanks

List of sites in the California Environmental Protection Agency (CalEPA) Regulated Site Portal which fall under the Aboveground Petroleum Storage and Underground Storage Tank regulatory programs.

Date of Government Version: 07/20/2020 Date Data Arrived at EDR: 07/21/2020 Date Made Active in Reports: 10/07/2020

Number of Days to Update: 78

Source: California Environmental Protection Agency

Telephone: 916-323-2514 Last EDR Contact: 10/19/2020

Next Scheduled EDR Contact: 02/01/2021 Data Release Frequency: Quarterly

CA FID UST: Facility Inventory Database

The Facility Inventory Database (FID) contains a historical listing of active and inactive underground storage tank locations from the State Water Resource Control Board. Refer to local/county source for current data.

Date of Government Version: 10/31/1994 Date Data Arrived at EDR: 09/05/1995 Date Made Active in Reports: 09/29/1995

Number of Days to Update: 24

Source: California Environmental Protection Agency

Telephone: 916-341-5851 Last EDR Contact: 12/28/1998 Next Scheduled EDR Contact: N/A

Data Release Frequency: No Update Planned

## Local Land Records

LIENS: Environmental Liens Listing

A listing of property locations with environmental liens for California where DTSC is a lien holder.

Date of Government Version: 08/26/2020 Date Data Arrived at EDR: 08/28/2020 Date Made Active in Reports: 11/17/2020

Number of Days to Update: 81

Source: Department of Toxic Substances Control

Telephone: 916-323-3400 Last EDR Contact: 11/23/2020

Next Scheduled EDR Contact: 03/15/2021 Data Release Frequency: Varies

LIENS 2: CERCLA Lien Information

A Federal CERCLA ('Superfund') lien can exist by operation of law at any site or property at which EPA has spent Superfund monies. These monies are spent to investigate and address releases and threatened releases of contamination. CERCLIS provides information as to the identity of these sites and properties.

Date of Government Version: 10/28/2020 Date Data Arrived at EDR: 11/05/2020 Date Made Active in Reports: 11/25/2020

Number of Days to Update: 20

Source: Environmental Protection Agency Telephone: 202-564-6023

Last EDR Contact: 12/02/2020

Next Scheduled EDR Contact: 01/11/2021 Data Release Frequency: Semi-Annually

### DEED: Deed Restriction Listing

Site Mitigation and Brownfields Reuse Program Facility Sites with Deed Restrictions & Hazardous Waste Management Program Facility Sites with Deed / Land Use Restriction. The DTSC Site Mitigation and Brownfields Reuse Program (SMBRP) list includes sites cleaned up under the program's oversight and generally does not include current or former hazardous waste facilities that required a hazardous waste facility permit. The list represents deed restrictions that are active. Some sites have multiple deed restrictions. The DTSC Hazardous Waste Management Program (HWMP) has developed a list of current or former hazardous waste facilities that have a recorded land use restriction at the local county recorder's office. The land use restrictions on this list were required by the DTSC HWMP as a result of the presence of hazardous substances that remain on site after the facility (or part of the facility) has been closed or cleaned up. The types of land use restriction include deed notice, deed restriction, or a land use restriction that binds current and future owners.

Date of Government Version: 08/31/2020 Date Data Arrived at EDR: 08/31/2020 Date Made Active in Reports: 11/20/2020

Number of Days to Update: 81

Source: DTSC and SWRCB Telephone: 916-323-3400 Last EDR Contact: 12/01/2020

Next Scheduled EDR Contact: 03/15/2021 Data Release Frequency: Semi-Annually

## Records of Emergency Release Reports

### HMIRS: Hazardous Materials Information Reporting System

Hazardous Materials Incident Report System. HMIRS contains hazardous material spill incidents reported to DOT.

Date of Government Version: 06/22/2020 Date Data Arrived at EDR: 06/23/2020 Date Made Active in Reports: 09/17/2020

Number of Days to Update: 86

Source: U.S. Department of Transportation

Telephone: 202-366-4555 Last EDR Contact: 09/22/2020

Next Scheduled EDR Contact: 01/04/2021 Data Release Frequency: Quarterly

### CHMIRS: California Hazardous Material Incident Report System

California Hazardous Material Incident Reporting System. CHMIRS contains information on reported hazardous material incidents (accidental releases or spills).

Date of Government Version: 06/30/2020 Date Data Arrived at EDR: 07/21/2020 Date Made Active in Reports: 10/07/2020

Number of Days to Update: 78

Source: Office of Emergency Services

Telephone: 916-845-8400 Last EDR Contact: 10/19/2020

Next Scheduled EDR Contact: 02/01/2021 Data Release Frequency: Semi-Annually

### LDS: Land Disposal Sites Listing (GEOTRACKER)

Land Disposal sites (Landfills) included in GeoTracker. GeoTracker is the Water Boards data management system for sites that impact, or have the potential to impact, water quality in California, with emphasis on groundwater.

Date of Government Version: 09/08/2020 Date Data Arrived at EDR: 09/08/2020 Date Made Active in Reports: 11/30/2020

Number of Days to Update: 83

Source: State Water Quality Control Board

Telephone: 866-480-1028 Last EDR Contact: 09/08/2020

Next Scheduled EDR Contact: 12/21/2020 Data Release Frequency: Quarterly

### MCS: Military Cleanup Sites Listing (GEOTRACKER)

Military sites (consisting of: Military UST sites; Military Privatized sites; and Military Cleanup sites [formerly known as DoD non UST]) included in GeoTracker. GeoTracker is the Water Boards data management system for sites that impact, or have the potential to impact, water quality in California, with emphasis on groundwater.

Date of Government Version: 09/08/2020 Date Data Arrived at EDR: 09/08/2020 Date Made Active in Reports: 11/30/2020

Number of Days to Update: 83

Source: State Water Resources Control Board

Telephone: 866-480-1028 Last EDR Contact: 09/08/2020

Next Scheduled EDR Contact: 12/21/2020 Data Release Frequency: Quarterly

#### SPILLS 90: SPILLS90 data from FirstSearch

Spills 90 includes those spill and release records available exclusively from FirstSearch databases. Typically, they may include chemical, oil and/or hazardous substance spills recorded after 1990. Duplicate records that are already included in EDR incident and release records are not included in Spills 90.

Date of Government Version: 06/06/2012 Date Data Arrived at EDR: 01/03/2013 Date Made Active in Reports: 02/22/2013

Number of Days to Update: 50

Source: FirstSearch Telephone: N/A

Last EDR Contact: 01/03/2013 Next Scheduled EDR Contact: N/A

Data Release Frequency: No Update Planned

#### Other Ascertainable Records

### RCRA NonGen / NLR: RCRA - Non Generators / No Longer Regulated

RCRAInfo is EPA's comprehensive information system, providing access to data supporting the Resource Conservation and Recovery Act (RCRA) of 1976 and the Hazardous and Solid Waste Amendments (HSWA) of 1984. The database includes selective information on sites which generate, transport, store, treat and/or dispose of hazardous waste as defined by the Resource Conservation and Recovery Act (RCRA). Non-Generators do not presently generate hazardous waste.

Date of Government Version: 06/15/2020 Date Data Arrived at EDR: 06/22/2020 Date Made Active in Reports: 09/18/2020

Number of Days to Update: 88

Source: Environmental Protection Agency

Telephone: (415) 495-8895 Last EDR Contact: 09/22/2020

Next Scheduled EDR Contact: 01/04/2021 Data Release Frequency: Quarterly

### FUDS: Formerly Used Defense Sites

The listing includes locations of Formerly Used Defense Sites properties where the US Army Corps of Engineers is actively working or will take necessary cleanup actions.

Date of Government Version: 08/05/2020 Date Data Arrived at EDR: 08/13/2020 Date Made Active in Reports: 10/21/2020

Number of Days to Update: 69

Source: U.S. Army Corps of Engineers

Telephone: 202-528-4285 Last EDR Contact: 11/17/2020

Next Scheduled EDR Contact: 03/01/2021 Data Release Frequency: Varies

## DOD: Department of Defense Sites

This data set consists of federally owned or administered lands, administered by the Department of Defense, that have any area equal to or greater than 640 acres of the United States, Puerto Rico, and the U.S. Virgin Islands.

Date of Government Version: 12/31/2005 Date Data Arrived at EDR: 11/10/2006 Date Made Active in Reports: 01/11/2007

Number of Days to Update: 62

Source: USGS

Telephone: 888-275-8747 Last EDR Contact: 10/13/2020

Next Scheduled EDR Contact: 01/25/2021 Data Release Frequency: Semi-Annually

### FEDLAND: Federal and Indian Lands

Federally and Indian administrated lands of the United States. Lands included are administrated by: Army Corps of Engineers, Bureau of Reclamation, National Wild and Scenic River, National Wildlife Refuge, Public Domain Land, Wilderness, Wilderness Study Area, Wildlife Management Area, Bureau of Indian Affairs, Bureau of Land Management, Department of Justice, Forest Service, Fish and Wildlife Service, National Park Service.

Date of Government Version: 04/02/2018 Date Data Arrived at EDR: 04/11/2018 Date Made Active in Reports: 11/06/2019

Number of Days to Update: 574

Source: U.S. Geological Survey Telephone: 888-275-8747 Last EDR Contact: 10/08/2020

Next Scheduled EDR Contact: 01/18/2021

Data Release Frequency: N/A

## SCRD DRYCLEANERS: State Coalition for Remediation of Drycleaners Listing

The State Coalition for Remediation of Drycleaners was established in 1998, with support from the U.S. EPA Office of Superfund Remediation and Technology Innovation. It is comprised of representatives of states with established drycleaner remediation programs. Currently the member states are Alabama, Connecticut, Florida, Illinois, Kansas, Minnesota, Missouri, North Carolina, Oregon, South Carolina, Tennessee, Texas, and Wisconsin.

Date of Government Version: 01/01/2017 Date Data Arrived at EDR: 02/03/2017 Date Made Active in Reports: 04/07/2017

Number of Days to Update: 63

Source: Environmental Protection Agency

Telephone: 615-532-8599 Last EDR Contact: 11/09/2020

Next Scheduled EDR Contact: 02/22/2021 Data Release Frequency: Varies

## US FIN ASSUR: Financial Assurance Information

All owners and operators of facilities that treat, store, or dispose of hazardous waste are required to provide proof that they will have sufficient funds to pay for the clean up, closure, and post-closure care of their facilities.

Date of Government Version: 06/15/2020 Date Data Arrived at EDR: 06/22/2020 Date Made Active in Reports: 09/10/2020

Number of Days to Update: 80

Source: Environmental Protection Agency

Telephone: 202-566-1917 Last EDR Contact: 09/22/2020

Next Scheduled EDR Contact: 01/04/2021 Data Release Frequency: Quarterly

## EPA WATCH LIST: EPA WATCH LIST

EPA maintains a "Watch List" to facilitate dialogue between EPA, state and local environmental agencies on enforcement matters relating to facilities with alleged violations identified as either significant or high priority. Being on the Watch List does not mean that the facility has actually violated the law only that an investigation by EPA or a state or local environmental agency has led those organizations to allege that an unproven violation has in fact occurred. Being on the Watch List does not represent a higher level of concern regarding the alleged violations that were detected, but instead indicates cases requiring additional dialogue between EPA, state and local agencies - primarily because of the length of time the alleged violation has gone unaddressed or unresolved.

Date of Government Version: 08/30/2013 Date Data Arrived at EDR: 03/21/2014 Date Made Active in Reports: 06/17/2014

Number of Days to Update: 88

Source: Environmental Protection Agency

Telephone: 617-520-3000 Last EDR Contact: 11/02/2020

Next Scheduled EDR Contact: 02/15/2021 Data Release Frequency: Quarterly

### 2020 COR ACTION: 2020 Corrective Action Program List

The EPA has set ambitious goals for the RCRA Corrective Action program by creating the 2020 Corrective Action Universe. This RCRA cleanup baseline includes facilities expected to need corrective action. The 2020 universe contains a wide variety of sites. Some properties are heavily contaminated while others were contaminated but have since been cleaned up. Still others have not been fully investigated yet, and may require little or no remediation. Inclusion in the 2020 Universe does not necessarily imply failure on the part of a facility to meet its RCRA obligations.

Date of Government Version: 09/30/2017 Date Data Arrived at EDR: 05/08/2018 Date Made Active in Reports: 07/20/2018

Number of Days to Update: 73

Source: Environmental Protection Agency

Telephone: 703-308-4044 Last EDR Contact: 11/06/2020

Next Scheduled EDR Contact: 02/15/2021 Data Release Frequency: Varies

### TSCA: Toxic Substances Control Act

Toxic Substances Control Act. TSCA identifies manufacturers and importers of chemical substances included on the TSCA Chemical Substance Inventory list. It includes data on the production volume of these substances by plant site.

Date of Government Version: 12/31/2016 Date Data Arrived at EDR: 06/17/2020 Date Made Active in Reports: 09/10/2020

Number of Days to Update: 85

Source: EPA

Telephone: 202-260-5521 Last EDR Contact: 09/18/2020

Next Scheduled EDR Contact: 12/28/2020 Data Release Frequency: Every 4 Years

## TRIS: Toxic Chemical Release Inventory System

Toxic Release Inventory System. TRIS identifies facilities which release toxic chemicals to the air, water and land in reportable quantities under SARA Title III Section 313.

Date of Government Version: 12/31/2018 Date Data Arrived at EDR: 08/14/2020 Date Made Active in Reports: 11/04/2020

Number of Days to Update: 82

Source: EPA

Telephone: 202-566-0250 Last EDR Contact: 11/17/2020

Next Scheduled EDR Contact: 03/01/2021 Data Release Frequency: Annually

SSTS: Section 7 Tracking Systems

Section 7 of the Federal Insecticide, Fungicide and Rodenticide Act, as amended (92 Stat. 829) requires all registered pesticide-producing establishments to submit a report to the Environmental Protection Agency by March 1st each year. Each establishment must report the types and amounts of pesticides, active ingredients and devices being produced, and those having been produced and sold or distributed in the past year.

Date of Government Version: 07/20/2020 Date Data Arrived at EDR: 07/21/2020 Date Made Active in Reports: 10/08/2020

Number of Days to Update: 79

Source: EPA Telephone: 202-564-4203

Last EDR Contact: 10/19/2020

Next Scheduled EDR Contact: 02/01/2021 Data Release Frequency: Annually

ROD: Records Of Decision

Record of Decision. ROD documents mandate a permanent remedy at an NPL (Superfund) site containing technical and health information to aid in the cleanup.

Date of Government Version: 10/28/2020 Date Data Arrived at EDR: 11/05/2020 Date Made Active in Reports: 11/25/2020

Number of Days to Update: 20

Source: EPA

Telephone: 703-416-0223 Last EDR Contact: 12/02/2020

Next Scheduled EDR Contact: 03/15/2021 Data Release Frequency: Annually

RMP: Risk Management Plans

When Congress passed the Clean Air Act Amendments of 1990, it required EPA to publish regulations and guidance for chemical accident prevention at facilities using extremely hazardous substances. The Risk Management Program Rule (RMP Rule) was written to implement Section 112(r) of these amendments. The rule, which built upon existing industry codes and standards, requires companies of all sizes that use certain flammable and toxic substances to develop a Risk Management Program, which includes a(n): Hazard assessment that details the potential effects of an accidental release, an accident history of the last five years, and an evaluation of worst-case and alternative accidental releases; Prevention program that includes safety precautions and maintenance, monitoring, and employee training measures; and Emergency response program that spells out emergency health care, employee training measures and procedures for informing the public and response agencies (e.g the fire department) should an accident occur.

Date of Government Version: 07/24/2020 Date Data Arrived at EDR: 08/03/2020 Date Made Active in Reports: 10/21/2020

Number of Days to Update: 79

Source: Environmental Protection Agency

Telephone: 202-564-8600 Last EDR Contact: 10/14/2020

Next Scheduled EDR Contact: 02/01/2021 Data Release Frequency: Varies

RAATS: RCRA Administrative Action Tracking System

RCRA Administration Action Tracking System. RAATS contains records based on enforcement actions issued under RCRA pertaining to major violators and includes administrative and civil actions brought by the EPA. For administration actions after September 30, 1995, data entry in the RAATS database was discontinued. EPA will retain a copy of the database for historical records. It was necessary to terminate RAATS because a decrease in agency resources made it impossible to continue to update the information contained in the database.

Date of Government Version: 04/17/1995 Date Data Arrived at EDR: 07/03/1995 Date Made Active in Reports: 08/07/1995

Number of Days to Update: 35

Source: EPA

Telephone: 202-564-4104 Last EDR Contact: 06/02/2008

Next Scheduled EDR Contact: 09/01/2008 Data Release Frequency: No Update Planned

PRP: Potentially Responsible Parties

A listing of verified Potentially Responsible Parties

Date of Government Version: 04/27/2020 Date Data Arrived at EDR: 05/06/2020 Date Made Active in Reports: 06/09/2020

Number of Days to Update: 34

Source: EPA

Telephone: 202-564-6023 Last EDR Contact: 12/02/2020

Next Scheduled EDR Contact: 02/15/2021 Data Release Frequency: Quarterly

PADS: PCB Activity Database System

PCB Activity Database. PADS Identifies generators, transporters, commercial storers and/or brokers and disposers of PCB's who are required to notify the EPA of such activities.

Date of Government Version: 10/09/2019 Date Data Arrived at EDR: 10/11/2019 Date Made Active in Reports: 12/20/2019

Number of Days to Update: 70

Source: EPA

Telephone: 202-566-0500 Last EDR Contact: 10/02/2020

Next Scheduled EDR Contact: 01/18/2021 Data Release Frequency: Annually

ICIS: Integrated Compliance Information System

The Integrated Compliance Information System (ICIS) supports the information needs of the national enforcement and compliance program as well as the unique needs of the National Pollutant Discharge Elimination System (NPDES) program.

Date of Government Version: 11/18/2016 Date Data Arrived at EDR: 11/23/2016 Date Made Active in Reports: 02/10/2017

Number of Days to Update: 79

Source: Environmental Protection Agency

Telephone: 202-564-2501 Last EDR Contact: 10/01/2020

Next Scheduled EDR Contact: 01/18/2021 Data Release Frequency: Quarterly

FTTS: FIFRA/ TSCA Tracking System - FIFRA (Federal Insecticide, Fungicide, & Rodenticide Act)/TSCA (Toxic Substances Control Act)

FTTS tracks administrative cases and pesticide enforcement actions and compliance activities related to FIFRA, TSCA and EPCRA (Emergency Planning and Community Right-to-Know Act). To maintain currency, EDR contacts the Agency on a quarterly basis.

Date of Government Version: 04/09/2009 Date Data Arrived at EDR: 04/16/2009 Date Made Active in Reports: 05/11/2009

Number of Days to Update: 25

Source: EPA/Office of Prevention, Pesticides and Toxic Substances

Telephone: 202-566-1667 Last EDR Contact: 08/18/2017

Next Scheduled EDR Contact: 12/04/2017 Data Release Frequency: No Update Planned

FTTS INSP: FIFRA/ TSCA Tracking System - FIFRA (Federal Insecticide, Fungicide, & Rodenticide Act)/TSCA (Toxic Substances Control Act) A listing of FIFRA/TSCA Tracking System (FTTS) inspections and enforcements.

Date of Government Version: 04/09/2009 Date Data Arrived at EDR: 04/16/2009 Date Made Active in Reports: 05/11/2009

Number of Days to Update: 25

Source: EPA

Telephone: 202-566-1667 Last EDR Contact: 08/18/2017

Next Scheduled EDR Contact: 12/04/2017 Data Release Frequency: No Update Planned

MLTS: Material Licensing Tracking System

MLTS is maintained by the Nuclear Regulatory Commission and contains a list of approximately 8,100 sites which possess or use radioactive materials and which are subject to NRC licensing requirements. To maintain currency, EDR contacts the Agency on a quarterly basis.

Date of Government Version: 08/05/2020 Date Data Arrived at EDR: 08/10/2020 Date Made Active in Reports: 10/08/2020

Number of Days to Update: 59

Source: Nuclear Regulatory Commission Telephone: 301-415-7169

Last EDR Contact: 10/13/2020

Next Scheduled EDR Contact: 01/31/2021 Data Release Frequency: Quarterly

COAL ASH DOE: Steam-Electric Plant Operation Data
A listing of power plants that store ash in surface ponds.

Date of Government Version: 12/31/2018 Date Data Arrived at EDR: 12/04/2019 Date Made Active in Reports: 01/15/2020

Number of Days to Update: 42

Source: Department of Energy Telephone: 202-586-8719 Last EDR Contact: 12/01/2020

Next Scheduled EDR Contact: 03/15/2021 Data Release Frequency: Varies

COAL ASH EPA: Coal Combustion Residues Surface Impoundments List

A listing of coal combustion residues surface impoundments with high hazard potential ratings.

Date of Government Version: 01/12/2017 Date Data Arrived at EDR: 03/05/2019 Date Made Active in Reports: 11/11/2019

Number of Days to Update: 251

Source: Environmental Protection Agency

Telephone: N/A

Last EDR Contact: 11/30/2020

Next Scheduled EDR Contact: 03/15/2021 Data Release Frequency: Varies

PCB TRANSFORMER: PCB Transformer Registration Database

The database of PCB transformer registrations that includes all PCB registration submittals.

Date of Government Version: 09/13/2019 Date Data Arrived at EDR: 11/06/2019 Date Made Active in Reports: 02/10/2020

Number of Days to Update: 96

Source: Environmental Protection Agency

Telephone: 202-566-0517 Last EDR Contact: 11/06/2021

Next Scheduled EDR Contact: 02/15/2021 Data Release Frequency: Varies

RADINFO: Radiation Information Database

The Radiation Information Database (RADINFO) contains information about facilities that are regulated by U.S. Environmental Protection Agency (EPA) regulations for radiation and radioactivity.

Date of Government Version: 07/01/2019 Date Data Arrived at EDR: 07/01/2019 Date Made Active in Reports: 09/23/2019

Number of Days to Update: 84

Source: Environmental Protection Agency

Telephone: 202-343-9775 Last EDR Contact: 09/24/2020

Next Scheduled EDR Contact: 01/11/2021 Data Release Frequency: Quarterly

HIST FTTS: FIFRA/TSCA Tracking System Administrative Case Listing

A complete administrative case listing from the FIFRA/TSCA Tracking System (FTTS) for all ten EPA regions. The information was obtained from the National Compliance Database (NCDB). NCDB supports the implementation of FIFRA (Federal Insecticide, Fungicide, and Rodenticide Act) and TSCA (Toxic Substances Control Act). Some EPA regions are now closing out records. Because of that, and the fact that some EPA regions are not providing EPA Headquarters with updated records, it was decided to create a HIST FTTS database. It included records that may not be included in the newer FTTS database updates. This database is no longer updated.

Date of Government Version: 10/19/2006 Date Data Arrived at EDR: 03/01/2007 Date Made Active in Reports: 04/10/2007

Number of Days to Update: 40

Source: Environmental Protection Agency

Telephone: 202-564-2501 Last EDR Contact: 12/17/2007

Next Scheduled EDR Contact: 03/17/2008

Data Release Frequency: No Update Planned

HIST FTTS INSP: FIFRA/TSCA Tracking System Inspection & Enforcement Case Listing

A complete inspection and enforcement case listing from the FIFRA/TSCA Tracking System (FTTS) for all ten EPA regions. The information was obtained from the National Compliance Database (NCDB). NCDB supports the implementation of FIFRA (Federal Insecticide, Fungicide, and Rodenticide Act) and TSCA (Toxic Substances Control Act). Some EPA regions are now closing out records. Because of that, and the fact that some EPA regions are not providing EPA Headquarters with updated records, it was decided to create a HIST FTTS database. It included records that may not be included in the newer FTTS database updates. This database is no longer updated.

Date of Government Version: 10/19/2006 Date Data Arrived at EDR: 03/01/2007 Date Made Active in Reports: 04/10/2007

Number of Days to Update: 40

Source: Environmental Protection Agency

Telephone: 202-564-2501 Last EDR Contact: 12/17/2008

Next Scheduled EDR Contact: 03/17/2008 Data Release Frequency: No Update Planned

DOT OPS: Incident and Accident Data

Department of Transporation, Office of Pipeline Safety Incident and Accident data.

Date of Government Version: 01/02/2020 Date Data Arrived at EDR: 01/28/2020 Date Made Active in Reports: 04/17/2020

Number of Days to Update: 80

Source: Department of Transporation, Office of Pipeline Safety

Telephone: 202-366-4595 Last EDR Contact: 10/27/2020

Next Scheduled EDR Contact: 02/08/2021 Data Release Frequency: Quarterly

CONSENT: Superfund (CERCLA) Consent Decrees

Major legal settlements that establish responsibility and standards for cleanup at NPL (Superfund) sites. Released periodically by United States District Courts after settlement by parties to litigation matters.

Date of Government Version: 06/30/2020 Date Data Arrived at EDR: 07/15/2020 Date Made Active in Reports: 07/21/2020

Number of Days to Update: 6

Source: Department of Justice, Consent Decree Library

Telephone: Varies

Last EDR Contact: 10/01/2020

Next Scheduled EDR Contact: 01/18/2021

Data Release Frequency: Varies

BRS: Biennial Reporting System

The Biennial Reporting System is a national system administered by the EPA that collects data on the generation and management of hazardous waste. BRS captures detailed data from two groups: Large Quantity Generators (LQG) and Treatment, Storage, and Disposal Facilities.

Date of Government Version: 12/31/2017 Date Data Arrived at EDR: 06/22/2020 Date Made Active in Reports: 11/20/2020

Number of Days to Update: 151

Source: EPA/NTIS Telephone: 800-424-9346 Last EDR Contact: 09/22/2020

Next Scheduled EDR Contact: 01/04/2021 Data Release Frequency: Biennially

INDIAN RESERV: Indian Reservations

This map layer portrays Indian administered lands of the United States that have any area equal to or greater than 640 acres.

Date of Government Version: 12/31/2014 Date Data Arrived at EDR: 07/14/2015 Date Made Active in Reports: 01/10/2017

Number of Days to Update: 546

Source: USGS

Telephone: 202-208-3710 Last EDR Contact: 10/06/2020

Next Scheduled EDR Contact: 01/18/2021 Data Release Frequency: Semi-Annually

FUSRAP: Formerly Utilized Sites Remedial Action Program

DOE established the Formerly Utilized Sites Remedial Action Program (FUSRAP) in 1974 to remediate sites where radioactive contamination remained from Manhattan Project and early U.S. Atomic Energy Commission (AEC) operations.

Date of Government Version: 08/08/2017 Date Data Arrived at EDR: 09/11/2018 Date Made Active in Reports: 09/14/2018

Number of Days to Update: 3

Source: Department of Energy Telephone: 202-586-3559 Last EDR Contact: 11/06/2020

Next Scheduled EDR Contact: 02/15/2021 Data Release Frequency: Varies

UMTRA: Uranium Mill Tailings Sites

Uranium ore was mined by private companies for federal government use in national defense programs. When the mills shut down, large piles of the sand-like material (mill tailings) remain after uranium has been extracted from the ore. Levels of human exposure to radioactive materials from the piles are low; however, in some cases tailings were used as construction materials before the potential health hazards of the tailings were recognized.

Date of Government Version: 08/30/2019 Date Data Arrived at EDR: 11/15/2019 Date Made Active in Reports: 01/28/2020

Number of Days to Update: 74

Source: Department of Energy Telephone: 505-845-0011 Last EDR Contact: 11/20/2020

Next Scheduled EDR Contact: 03/01/2021 Data Release Frequency: Varies

LEAD SMELTER 1: Lead Smelter Sites

A listing of former lead smelter site locations.

Date of Government Version: 10/28/2020 Date Data Arrived at EDR: 11/05/2020 Date Made Active in Reports: 11/25/2020

Number of Days to Update: 20

Source: Environmental Protection Agency

Telephone: 703-603-8787 Last EDR Contact: 12/02/2020

Next Scheduled EDR Contact: 01/11/2021 Data Release Frequency: Varies

LEAD SMELTER 2: Lead Smelter Sites

A list of several hundred sites in the U.S. where secondary lead smelting was done from 1931and 1964. These sites

may pose a threat to public health through ingestion or inhalation of contaminated soil or dust

Date of Government Version: 04/05/2001 Date Data Arrived at EDR: 10/27/2010 Date Made Active in Reports: 12/02/2010

Number of Days to Update: 36

Source: American Journal of Public Health

Telephone: 703-305-6451 Last EDR Contact: 12/02/2009 Next Scheduled EDR Contact: N/A

Data Release Frequency: No Update Planned

US AIRS (AFS): Aerometric Information Retrieval System Facility Subsystem (AFS)

The database is a sub-system of Aerometric Information Retrieval System (AIRS). AFS contains compliance data on air pollution point sources regulated by the U.S. EPA and/or state and local air regulatory agencies. This information comes from source reports by various stationary sources of air pollution, such as electric power plants, steel mills, factories, and universities, and provides information about the air pollutants they produce. Action, air program, air program pollutant, and general level plant data. It is used to track emissions and compliance data from industrial plants.

Date of Government Version: 10/12/2016 Date Data Arrived at EDR: 10/26/2016 Date Made Active in Reports: 02/03/2017

Number of Days to Update: 100

Source: EPA

Telephone: 202-564-2496 Last EDR Contact: 09/26/2017

Next Scheduled EDR Contact: 01/08/2018 Data Release Frequency: Annually

US AIRS MINOR: Air Facility System Data A listing of minor source facilities.

Date of Government Version: 10/12/2016 Date Data Arrived at EDR: 10/26/2016 Date Made Active in Reports: 02/03/2017

Number of Days to Update: 100

Source: EPA

Telephone: 202-564-2496 Last EDR Contact: 09/26/2017

Next Scheduled EDR Contact: 01/08/2018 Data Release Frequency: Annually

MINES VIOLATIONS: MSHA Violation Assessment Data

Mines violation and assessment information. Department of Labor, Mine Safety & Health Administration.

Date of Government Version: 09/10/2020 Date Data Arrived at EDR: 09/15/2020 Date Made Active in Reports: 11/20/2020

Number of Days to Update: 66

Source: DOL, Mine Safety & Health Admi

Telephone: 202-693-9424 Last EDR Contact: 11/24/2020

Next Scheduled EDR Contact: 03/15/2021 Data Release Frequency: Quarterly

US MINES: Mines Master Index File

Contains all mine identification numbers issued for mines active or opened since 1971. The data also includes violation information.

Date of Government Version: 08/04/2020 Date Data Arrived at EDR: 08/25/2020 Date Made Active in Reports: 11/18/2020

Number of Days to Update: 85

Source: Department of Labor, Mine Safety and Health Administration

Telephone: 303-231-5959 Last EDR Contact: 11/23/2020

Next Scheduled EDR Contact: 03/08/2021 Data Release Frequency: Semi-Annually

### US MINES 2: Ferrous and Nonferrous Metal Mines Database Listing

This map layer includes ferrous (ferrous metal mines are facilities that extract ferrous metals, such as iron ore or molybdenum) and nonferrous (Nonferrous metal mines are facilities that extract nonferrous metals, such as gold, silver, copper, zinc, and lead) metal mines in the United States.

Date of Government Version: 05/06/2020 Date Data Arrived at EDR: 05/27/2020 Date Made Active in Reports: 08/13/2020

Number of Days to Update: 78

Source: USGS

Telephone: 703-648-7709 Last EDR Contact: 11/25/2020

Next Scheduled EDR Contact: 03/08/2021 Data Release Frequency: Varies

#### US MINES 3: Active Mines & Mineral Plants Database Listing

Active Mines and Mineral Processing Plant operations for commodities monitored by the Minerals Information Team of the USGS.

Date of Government Version: 04/14/2011 Date Data Arrived at EDR: 06/08/2011 Date Made Active in Reports: 09/13/2011

Number of Days to Update: 97

Source: USGS

Telephone: 703-648-7709 Last EDR Contact: 11/25/2020

Next Scheduled EDR Contact: 03/08/2021 Data Release Frequency: Varies

#### ABANDONED MINES: Abandoned Mines

An inventory of land and water impacted by past mining (primarily coal mining) is maintained by OSMRE to provide information needed to implement the Surface Mining Control and Reclamation Act of 1977 (SMCRA). The inventory contains information on the location, type, and extent of AML impacts, as well as, information on the cost associated with the reclamation of those problems. The inventory is based upon field surveys by State, Tribal, and OSMRE program officials. It is dynamic to the extent that it is modified as new problems are identified and existing problems are reclaimed.

Date of Government Version: 06/22/2020 Date Data Arrived at EDR: 06/22/2020 Date Made Active in Reports: 09/10/2020

Number of Days to Update: 80

Source: Department of Interior Telephone: 202-208-2609 Last EDR Contact: 12/01/2020

Next Scheduled EDR Contact: 03/22/2021 Data Release Frequency: Quarterly

# FINDS: Facility Index System/Facility Registry System

Facility Index System. FINDS contains both facility information and 'pointers' to other sources that contain more detail. EDR includes the following FINDS databases in this report: PCS (Permit Compliance System), AIRS (Aerometric Information Retrieval System), DOCKET (Enforcement Docket used to manage and track information on civil judicial enforcement cases for all environmental statutes), FURS (Federal Underground Injection Control), C-DOCKET (Criminal Docket System used to track criminal enforcement actions for all environmental statutes), FFIS (Federal Facilities Information System), STATE (State Environmental Laws and Statutes), and PADS (PCB Activity Data System).

Date of Government Version: 09/04/2020 Date Data Arrived at EDR: 09/15/2020 Date Made Active in Reports: 11/20/2020

Number of Days to Update: 66

Source: EPA

Telephone: (415) 947-8000 Last EDR Contact: 12/01/2020

Next Scheduled EDR Contact: 03/15/2021 Data Release Frequency: Quarterly

### ECHO: Enforcement & Compliance History Information

ECHO provides integrated compliance and enforcement information for about 800,000 regulated facilities nationwide.

Date of Government Version: 06/27/2020 Date Data Arrived at EDR: 07/02/2020 Date Made Active in Reports: 09/28/2020

Number of Days to Update: 88

Source: Environmental Protection Agency

Telephone: 202-564-2280 Last EDR Contact: 10/06/2020

Next Scheduled EDR Contact: 01/18/2021 Data Release Frequency: Quarterly

DOCKET HWC: Hazardous Waste Compliance Docket Listing

A complete list of the Federal Agency Hazardous Waste Compliance Docket Facilities.

Date of Government Version: 05/31/2018 Date Data Arrived at EDR: 07/26/2018 Date Made Active in Reports: 10/05/2018

Number of Days to Update: 71

Source: Environmental Protection Agency

Telephone: 202-564-0527 Last EDR Contact: 11/17/2020

Next Scheduled EDR Contact: 03/08/2021 Data Release Frequency: Varies

UXO: Unexploded Ordnance Sites

A listing of unexploded ordnance site locations

Date of Government Version: 12/31/2018 Date Data Arrived at EDR: 07/02/2020 Date Made Active in Reports: 09/17/2020

Number of Days to Update: 77

Source: Department of Defense Telephone: 703-704-1564 Last EDR Contact: 10/08/2020

Next Scheduled EDR Contact: 01/25/2021 Data Release Frequency: Varies

FUELS PROGRAM: EPA Fuels Program Registered Listing

This listing includes facilities that are registered under the Part 80 (Code of Federal Regulations) EPA Fuels

Programs. All companies now are required to submit new and updated registrations.

Date of Government Version: 08/17/2020 Date Data Arrived at EDR: 08/17/2020 Date Made Active in Reports: 10/21/2020

Number of Days to Update: 65

Source: EPA

Telephone: 800-385-6164 Last EDR Contact: 11/13/2020

Next Scheduled EDR Contact: 03/01/2021 Data Release Frequency: Quarterly

CA BOND EXP. PLAN: Bond Expenditure Plan

Department of Health Services developed a site-specific expenditure plan as the basis for an appropriation of

Hazardous Substance Cleanup Bond Act funds. It is not updated.

Date of Government Version: 01/01/1989 Date Data Arrived at EDR: 07/27/1994 Date Made Active in Reports: 08/02/1994

Number of Days to Update: 6

Source: Department of Health Services

Telephone: 916-255-2118 Last EDR Contact: 05/31/1994 Next Scheduled EDR Contact: N/A

Data Release Frequency: No Update Planned

CORTESE: "Cortese" Hazardous Waste & Substances Sites List

The sites for the list are designated by the State Water Resource Control Board (LUST), the Integrated Waste

Board (SWF/LS), and the Department of Toxic Substances Control (Cal-Sites).

Date of Government Version: 06/22/2020 Date Data Arrived at EDR: 06/22/2020 Date Made Active in Reports: 09/04/2020

Number of Days to Update: 74

Source: CAL EPA/Office of Emergency Information

Telephone: 916-323-3400 Last EDR Contact: 09/23/2020

Next Scheduled EDR Contact: 01/04/2021 Data Release Frequency: Quarterly

CUPA LIVERMORE-PLEASANTON: CUPA Facility Listing

list of facilities associated with the various CUPA programs in Livermore-Pleasanton

Date of Government Version: 05/01/2019 Date Data Arrived at EDR: 05/14/2019 Date Made Active in Reports: 07/17/2019

Number of Days to Update: 64

Source: Livermore-Pleasanton Fire Department

Telephone: 925-454-2361 Last EDR Contact: 11/13/2020

Next Scheduled EDR Contact: 02/22/2021 Data Release Frequency: Varies

DRYCLEAN SOUTH COAST: South Coast Air Quality Management District Drycleaner Listing

A listing of dry cleaners in the South Coast Air Quality Management District

Date of Government Version: 08/19/2020 Date Data Arrived at EDR: 08/21/2020 Date Made Active in Reports: 09/04/2020

Number of Days to Update: 14

Source: South Coast Air Quality Management District

Telephone: 909-396-3211 Last EDR Contact: 11/16/2020

Next Scheduled EDR Contact: 03/08/2021 Data Release Frequency: Varies

DRYCLEAN AVAQMD: Antelope Valley Air Quality Management District Drycleaner Listing

A listing of dry cleaners in the Antelope Valley Air Quality Management District.

Date of Government Version: 08/25/2020 Date Data Arrived at EDR: 08/26/2020 Date Made Active in Reports: 11/13/2020

Number of Days to Update: 79

Source: Antelope Valley Air Quality Management District

Telephone: 661-723-8070 Last EDR Contact: 11/23/2020

Next Scheduled EDR Contact: 03/15/2021 Data Release Frequency: Varies

**DRYCLEANERS: Cleaner Facilities** 

A list of drycleaner related facilities that have EPA ID numbers. These are facilities with certain SIC codes: power laundries, family and commercial; garment pressing and cleaner's agents; linen supply; coin-operated laundries and cleaning; drycleaning plants, except rugs; carpet and upholster cleaning; industrial launderers; laundry and garment services.

Date of Government Version: 08/06/2020 Date Data Arrived at EDR: 08/28/2020 Date Made Active in Reports: 11/17/2020

Number of Days to Update: 81

Source: Department of Toxic Substance Control

Telephone: 916-327-4498 Last EDR Contact: 11/23/2020

Next Scheduled EDR Contact: 03/15/2021 Data Release Frequency: Annually

EMI: Emissions Inventory Data

Toxics and criteria pollutant emissions data collected by the ARB and local air pollution agencies.

Date of Government Version: 12/31/2018 Date Data Arrived at EDR: 06/16/2020 Date Made Active in Reports: 08/28/2020

Number of Days to Update: 73

Source: California Air Resources Board

Telephone: 916-322-2990 Last EDR Contact: 09/18/2020

Next Scheduled EDR Contact: 12/28/2020

Data Release Frequency: Varies

ENF: Enforcement Action Listing

A listing of Water Board Enforcement Actions. Formal is everything except Oral/Verbal Communication, Notice of Violation, Expedited Payment Letter, and Staff Enforcement Letter.

Date of Government Version: 07/20/2020 Date Data Arrived at EDR: 07/21/2020 Date Made Active in Reports: 10/07/2020

Number of Days to Update: 78

Source: State Water Resoruces Control Board

Telephone: 916-445-9379 Last EDR Contact: 10/19/2020

Next Scheduled EDR Contact: 02/01/2021 Data Release Frequency: Varies

Financial Assurance 1: Financial Assurance Information Listing

Financial Assurance information

Date of Government Version: 07/13/2020 Date Data Arrived at EDR: 07/16/2020 Date Made Active in Reports: 09/29/2020

Number of Days to Update: 75

Source: Department of Toxic Substances Control

Telephone: 916-255-3628 Last EDR Contact: 10/13/2020

Next Scheduled EDR Contact: 02/01/2021 Data Release Frequency: Varies

Financial Assurance 2: Financial Assurance Information Listing

A listing of financial assurance information for solid waste facilities. Financial assurance is intended to ensure that resources are available to pay for the cost of closure, post-closure care, and corrective measures if the owner or operator of a regulated facility is unable or unwilling to pay.

Date of Government Version: 08/05/2020 Date Data Arrived at EDR: 08/05/2020 Date Made Active in Reports: 10/23/2020

Number of Days to Update: 79

Source: California Integrated Waste Management Board

Telephone: 916-341-6066 Last EDR Contact: 11/04/2020

Next Scheduled EDR Contact: 02/22/2021 Data Release Frequency: Varies

HAZNET: Facility and Manifest Data

Facility and Manifest Data. The data is extracted from the copies of hazardous waste manifests received each year by the DTSC. The annual volume of manifests is typically 700,000 - 1,000,000 annually, representing approximately 350,000 - 500,000 shipments. Data are from the manifests submitted without correction, and therefore many contain some invalid values for data elements such as generator ID, TSD ID, waste category, and disposal method. This database begins with calendar year 1993.

Date of Government Version: 12/31/2019 Date Data Arrived at EDR: 04/15/2020 Date Made Active in Reports: 07/02/2020

Number of Days to Update: 78

Source: California Environmental Protection Agency

Telephone: 916-255-1136 Last EDR Contact: 10/05/2020

Next Scheduled EDR Contact: 01/18/2021 Data Release Frequency: Annually

ICE: ICE

Contains data pertaining to the Permitted Facilities with Inspections / Enforcements sites tracked in Envirostor.

Date of Government Version: 08/17/2020 Date Data Arrived at EDR: 08/17/2020 Date Made Active in Reports: 11/05/2020

Number of Days to Update: 80

Source: Department of Toxic Subsances Control

Telephone: 877-786-9427 Last EDR Contact: 11/13/2020

Next Scheduled EDR Contact: 03/01/2021 Data Release Frequency: Quarterly

HIST CORTESE: Hazardous Waste & Substance Site List

The sites for the list are designated by the State Water Resource Control Board [LUST], the Integrated Waste Board [SWF/LS], and the Department of Toxic Substances Control [CALSITES]. This listing is no longer updated by the state agency.

Date of Government Version: 04/01/2001 Date Data Arrived at EDR: 01/22/2009 Date Made Active in Reports: 04/08/2009

Number of Days to Update: 76

Source: Department of Toxic Substances Control

Telephone: 916-323-3400 Last EDR Contact: 01/22/2009 Next Scheduled EDR Contact: N/A Data Release Frequency: No Update Planned

HWP: EnviroStor Permitted Facilities Listing

Detailed information on permitted hazardous waste facilities and corrective action ("cleanups") tracked in EnviroStor.

Date of Government Version: 08/17/2020 Date Data Arrived at EDR: 08/17/2020 Date Made Active in Reports: 11/05/2020

Number of Days to Update: 80

Source: Department of Toxic Substances Control

Telephone: 916-323-3400 Last EDR Contact: 11/13/2020

Next Scheduled EDR Contact: 03/01/2021 Data Release Frequency: Quarterly

HWT: Registered Hazardous Waste Transporter Database

A listing of hazardous waste transporters. In California, unless specifically exempted, it is unlawful for any person to transport hazardous wastes unless the person holds a valid registration issued by DTSC. A hazardous waste transporter registration is valid for one year and is assigned a unique registration number.

Date of Government Version: 07/06/2020 Date Data Arrived at EDR: 07/07/2020 Date Made Active in Reports: 09/17/2020

Number of Days to Update: 72

Source: Department of Toxic Substances Control

Telephone: 916-440-7145 Last EDR Contact: 10/06/2020

Next Scheduled EDR Contact: 01/18/2021 Data Release Frequency: Quarterly

MINES: Mines Site Location Listing

A listing of mine site locations from the Office of Mine Reclamation.

Date of Government Version: 09/08/2020 Date Data Arrived at EDR: 09/08/2020 Date Made Active in Reports: 11/30/2020

Number of Days to Update: 83

Source: Department of Conservation Telephone: 916-322-1080

Last EDR Contact: 09/08/2020

Next Scheduled EDR Contact: 12/21/2020 Data Release Frequency: Quarterly

MWMP: Medical Waste Management Program Listing

The Medical Waste Management Program (MWMP) ensures the proper handling and disposal of medical waste by permitting and inspecting medical waste Offsite Treatment Facilities (PDF) and Transfer Stations (PDF) throughout the

state. MWMP also oversees all Medical Waste Transporters.

Date of Government Version: 08/31/2020 Date Data Arrived at EDR: 08/31/2020 Date Made Active in Reports: 11/20/2020

Number of Days to Update: 81

Source: Department of Public Health

Telephone: 916-558-1784 Last EDR Contact: 12/01/2020

Next Scheduled EDR Contact: 03/15/2021 Data Release Frequency: Varies

NPDES: NPDES Permits Listing

A listing of NPDES permits, including stormwater.

Date of Government Version: 08/10/2020 Date Data Arrived at EDR: 08/10/2020 Date Made Active in Reports: 10/29/2020

Number of Days to Update: 80

Source: State Water Resources Control Board

Telephone: 916-445-9379 Last EDR Contact: 11/09/2020

Next Scheduled EDR Contact: 02/22/2021 Data Release Frequency: Quarterly

PEST LIC: Pesticide Regulation Licenses Listing

A listing of licenses and certificates issued by the Department of Pesticide Regulation. The DPR issues licenses and/or certificates to: Persons and businesses that apply or sell pesticides; Pest control dealers and brokers; Persons who advise on agricultural pesticide applications.

Date of Government Version: 08/31/2020 Date Data Arrived at EDR: 08/31/2020 Date Made Active in Reports: 11/20/2020

Number of Days to Update: 81

Source: Department of Pesticide Regulation

Telephone: 916-445-4038 Last EDR Contact: 12/01/2020

Next Scheduled EDR Contact: 03/15/2021 Data Release Frequency: Quarterly

PROC: Certified Processors Database A listing of certified processors.

> Date of Government Version: 09/08/2020 Date Data Arrived at EDR: 09/08/2020 Date Made Active in Reports: 12/01/2020

Number of Days to Update: 84

Source: Department of Conservation

Telephone: 916-323-3836 Last EDR Contact: 09/08/2020

Next Scheduled EDR Contact: 12/21/2020 Data Release Frequency: Quarterly

NOTIFY 65: Proposition 65 Records

Listings of all Proposition 65 incidents reported to counties by the State Water Resources Control Board and the Regional Water Quality Control Board. This database is no longer updated by the reporting agency.

Date of Government Version: 08/21/2020 Date Data Arrived at EDR: 08/21/2020 Date Made Active in Reports: 08/27/2020

Number of Days to Update: 6

Source: State Water Resources Control Board

Telephone: 916-445-3846 Last EDR Contact: 08/20/2020

Next Scheduled EDR Contact: 12/28/2020 Data Release Frequency: No Update Planned

UIC: UIC Listing

A listing of wells identified as underground injection wells, in the California Oil and Gas Wells database.

Date of Government Version: 09/08/2020 Date Data Arrived at EDR: 09/08/2020 Date Made Active in Reports: 12/01/2020

Number of Days to Update: 84

Source: Deaprtment of Conservation

Telephone: 916-445-2408 Last EDR Contact: 09/08/2020

Next Scheduled EDR Contact: 12/21/2020 Data Release Frequency: Varies

UIC GEO: Underground Injection Control Sites (GEOTRACKER)

Underground control injection sites

Date of Government Version: 09/08/2020 Date Data Arrived at EDR: 09/08/2020 Date Made Active in Reports: 11/30/2020

Number of Days to Update: 83

Source: State Water Resource Control Board

Telephone: 866-480-1028 Last EDR Contact: 09/08/2020

Next Scheduled EDR Contact: 12/21/2020

Data Release Frequency: Varies

WASTEWATER PITS: Oil Wastewater Pits Listing

Water officials discovered that oil producers have been dumping chemical-laden wastewater into hundreds of unlined pits that are operating without proper permits. Inspections completed by the Central Valley Regional Water Quality Control Board revealed the existence of previously unidentified waste sites. The water boards review found that more than one-third of the region's active disposal pits are operating without permission.

Date of Government Version: 11/19/2019 Date Data Arrived at EDR: 01/07/2020 Date Made Active in Reports: 03/09/2020

Number of Days to Update: 62

Source: RWQCB, Central Valley Region

Telephone: 559-445-5577 Last EDR Contact: 10/09/2020

Next Scheduled EDR Contact: 01/18/2021 Data Release Frequency: Varies

WDS: Waste Discharge System

Sites which have been issued waste discharge requirements.

Date of Government Version: 06/19/2007 Date Data Arrived at EDR: 06/20/2007 Date Made Active in Reports: 06/29/2007

Number of Days to Update: 9

Source: State Water Resources Control Board

Telephone: 916-341-5227 Last EDR Contact: 11/13/2020

Next Scheduled EDR Contact: 03/01/2021 Data Release Frequency: No Update Planned

WIP: Well Investigation Program Case List

Well Investigation Program case in the San Gabriel and San Fernando Valley area.

Date of Government Version: 07/03/2009 Date Data Arrived at EDR: 07/21/2009 Date Made Active in Reports: 08/03/2009

Number of Days to Update: 13

Source: Los Angeles Water Quality Control Board

Telephone: 213-576-6726 Last EDR Contact: 09/16/2020

Next Scheduled EDR Contact: 01/04/2021 Data Release Frequency: No Update Planned

MILITARY PRIV SITES: Military Privatized Sites (GEOTRACKER)

Military privatized sites

Date of Government Version: 09/08/2020 Date Data Arrived at EDR: 09/08/2020 Date Made Active in Reports: 11/30/2020

Number of Days to Update: 83

Source: State Water Resources Control Board

Telephone: 866-480-1028 Last EDR Contact: 09/08/2020

Next Scheduled EDR Contact: 12/21/2020

Data Release Frequency: Varies

PROJECT: Project Sites (GEOTRACKER)

Projects sites

Date of Government Version: 09/08/2020 Date Data Arrived at EDR: 09/08/2020 Date Made Active in Reports: 11/30/2020

Number of Days to Update: 83

Source: State Water Resources Control Board

Telephone: 866-480-1028 Last EDR Contact: 09/08/2020

Next Scheduled EDR Contact: 12/21/2020 Data Release Frequency: Varies

### WDR: Waste Discharge Requirements Listing

In general, the Waste Discharge Requirements (WDRs) Program (sometimes also referred to as the "Non Chapter 15 (Non 15) Program") regulates point discharges that are exempt pursuant to Subsection 20090 of Title 27 and not subject to the Federal Water Pollution Control Act. Exemptions from Title 27 may be granted for nine categories of discharges (e.g., sewage, wastewater, etc.) that meet, and continue to meet, the preconditions listed for each specific exemption. The scope of the WDRs Program also includes the discharge of wastes classified as inert, pursuant to section 20230 of Title 27.

Date of Government Version: 09/08/2020 Date Data Arrived at EDR: 09/08/2020 Date Made Active in Reports: 12/01/2020

Number of Days to Update: 84

Source: State Water Resources Control Board

Telephone: 916-341-5810 Last EDR Contact: 09/08/2020

Next Scheduled EDR Contact: 12/21/2020 Data Release Frequency: Quarterly

### CIWQS: California Integrated Water Quality System

The California Integrated Water Quality System (CIWQS) is a computer system used by the State and Regional Water Quality Control Boards to track information about places of environmental interest, manage permits and other orders, track inspections, and manage violations and enforcement activities.

Date of Government Version: 08/31/2020 Date Data Arrived at EDR: 08/31/2020 Date Made Active in Reports: 11/20/2020

Number of Days to Update: 81

Source: State Water Resources Control Board

Telephone: 866-794-4977 Last EDR Contact: 12/01/2020

Next Scheduled EDR Contact: 03/01/2021

Data Release Frequency: Varies

### CERS: CalEPA Regulated Site Portal Data

The CalEPA Regulated Site Portal database combines data about environmentally regulated sites and facilities in California into a single database. It combines data from a variety of state and federal databases, and provides an overview of regulated activities across the spectrum of environmental programs for any given location in California. These activities include hazardous materials and waste, state and federal cleanups, impacted ground and surface waters, and toxic materials

Date of Government Version: 07/20/2020 Date Data Arrived at EDR: 07/21/2020 Date Made Active in Reports: 10/07/2020

Number of Days to Update: 78

Source: California Environmental Protection Agency

Telephone: 916-323-2514 Last EDR Contact: 10/19/2020

Next Scheduled EDR Contact: 02/01/2021 Data Release Frequency: Varies

## NON-CASE INFO: Non-Case Information Sites (GEOTRACKER)

Non-Case Information sites

Date of Government Version: 09/08/2020 Date Data Arrived at EDR: 09/08/2020 Date Made Active in Reports: 11/30/2020

Number of Days to Update: 83

Source: State Water Resources Control Board

Telephone: 866-480-1028 Last EDR Contact: 09/08/2020

Next Scheduled EDR Contact: 12/21/2020 Data Release Frequency: Varies

### OTHER OIL GAS: Other Oil & Gas Projects Sites (GEOTRACKER)

Other Oil & Gas Projects sites

Date of Government Version: 09/08/2020 Date Data Arrived at EDR: 09/08/2020 Date Made Active in Reports: 11/30/2020

Number of Days to Update: 83

Source: State Water Resources Control Board

Telephone: 866-480-1028 Last EDR Contact: 09/08/2020

Next Scheduled EDR Contact: 12/21/2020

Data Release Frequency: Varies

PROD WATER PONDS: Produced Water Ponds Sites (GEOTRACKER)

Produced water ponds sites

Date of Government Version: 09/08/2020 Date Data Arrived at EDR: 09/08/2020 Date Made Active in Reports: 11/30/2020

Number of Days to Update: 83

Source: State Water Resources Control Board

Telephone: 866-480-1028 Last EDR Contact: 09/08/2020

Next Scheduled EDR Contact: 12/21/2020 Data Release Frequency: Varies

SAMPLING POINT: Sampling Point? Public Sites (GEOTRACKER)

Sampling point - public sites

Date of Government Version: 09/08/2020 Date Data Arrived at EDR: 09/08/2020 Date Made Active in Reports: 11/30/2020

Number of Days to Update: 83

Source: State Water Resources Control Board

Telephone: 866-480-1028 Last EDR Contact: 09/08/2020

Next Scheduled EDR Contact: 12/21/2020

Data Release Frequency: Varies

WELL STIM PROJ: Well Stimulation Project (GEOTRACKER)

Includes areas of groundwater monitoring plans, a depiction of the monitoring network, and the facilities, boundaries, and subsurface characteristics of the oilfield and the features (oil and gas wells, produced water ponds, UIC

wells, water supply wells, etc?) being monitored

Date of Government Version: 09/08/2020 Date Data Arrived at EDR: 09/08/2020 Date Made Active in Reports: 11/30/2020

Number of Days to Update: 83

Source: State Water Resources Control Board

Telephone: 866-480-1028 Last EDR Contact: 09/08/2020

Next Scheduled EDR Contact: 12/21/2020

Data Release Frequency: Varies

PCS: Permit Compliance System

PCS is a computerized management information system that contains data on National Pollutant Discharge Elimination System (NPDES) permit holding facilities. PCS tracks the permit, compliance, and enforcement status of NPDES

facilities.

Date of Government Version: 07/14/2011 Date Data Arrived at EDR: 08/05/2011 Date Made Active in Reports: 09/29/2011

Number of Days to Update: 55

Source: EPA, Office of Water Telephone: 202-564-2496 Last EDR Contact: 10/02/2020

Next Scheduled EDR Contact: 01/18/2021 Data Release Frequency: Semi-Annually

PCS INACTIVE: Listing of Inactive PCS Permits

An inactive permit is a facility that has shut down or is no longer discharging.

Date of Government Version: 11/05/2014 Date Data Arrived at EDR: 01/06/2015 Date Made Active in Reports: 05/06/2015

Number of Days to Update: 120

Source: EPA

Telephone: 202-564-2496 Last EDR Contact: 10/02/2020

Next Scheduled EDR Contact: 01/18/2021 Data Release Frequency: Semi-Annually

PCS ENF: Enforcement data

No description is available for this data

Date of Government Version: 12/31/2014 Date Data Arrived at EDR: 02/05/2015 Date Made Active in Reports: 03/06/2015

Number of Days to Update: 29

Source: EPA

Telephone: 202-564-2497 Last EDR Contact: 10/02/2020

Next Scheduled EDR Contact: 01/18/2021 Data Release Frequency: Varies

MINES MRDS: Mineral Resources Data System Mineral Resources Data System

Date of Government Version: 04/06/2018 Date Data Arrived at EDR: 10/21/2019 Date Made Active in Reports: 10/24/2019

Number of Days to Update: 3

Source: USGS

Telephone: 703-648-6533 Last EDR Contact: 11/25/2020

Next Scheduled EDR Contact: 03/08/2021 Data Release Frequency: Varies

HWTS: Hazardous Waste Tracking System

DTSC maintains the Hazardous Waste Tracking System that stores ID number information since the early 1980s and manifest data since 1993. The system collects both manifest copies from the generator and destination facility.

Date of Government Version: 10/13/2020 Date Data Arrived at EDR: 10/14/2020 Date Made Active in Reports: 11/03/2020

Number of Days to Update: 20

Source: Department of Toxic Substances Control

Telephone: 916-324-2444 Last EDR Contact: 10/01/2020

Next Scheduled EDR Contact: 01/18/2021 Data Release Frequency: Varies

### **EDR HIGH RISK HISTORICAL RECORDS**

### **EDR Exclusive Records**

EDR MGP: EDR Proprietary Manufactured Gas Plants

The EDR Proprietary Manufactured Gas Plant Database includes records of coal gas plants (manufactured gas plants) compiled by EDR's researchers. Manufactured gas sites were used in the United States from the 1800's to 1950's to produce a gas that could be distributed and used as fuel. These plants used whale oil, rosin, coal, or a mixture of coal, oil, and water that also produced a significant amount of waste. Many of the byproducts of the gas production, such as coal tar (oily waste containing volatile and non-volatile chemicals), sludges, oils and other compounds are potentially hazardous to human health and the environment. The byproduct from this process was frequently disposed of directly at the plant site and can remain or spread slowly, serving as a continuous source of soil and groundwater contamination.

Date of Government Version: N/A Date Data Arrived at EDR: N/A Date Made Active in Reports: N/A Number of Days to Update: N/A Source: EDR, Inc. Telephone: N/A Last EDR Contact: N/A

Next Scheduled EDR Contact: N/A

Data Release Frequency: No Update Planned

EDR Hist Auto: EDR Exclusive Historical Auto Stations

EDR has searched selected national collections of business directories and has collected listings of potential gas station/filling station/service station sites that were available to EDR researchers. EDR's review was limited to those categories of sources that might, in EDR's opinion, include gas station/filling station/service station establishments. The categories reviewed included, but were not limited to gas, gas station, gasoline station, filling station, auto, automobile repair, auto service station, service station, etc. This database falls within a category of information EDR classifies as "High Risk Historical Records", or HRHR. EDR's HRHR effort presents unique and sometimes proprietary data about past sites and operations that typically create environmental concerns, but may not show up in current government records searches.

Date of Government Version: N/A Date Data Arrived at EDR: N/A Date Made Active in Reports: N/A

Number of Days to Update: N/A

Source: EDR, Inc. Telephone: N/A Last EDR Contact: N/A

Next Scheduled EDR Contact: N/A Data Release Frequency: Varies

EDR Hist Cleaner: EDR Exclusive Historical Cleaners

EDR has searched selected national collections of business directories and has collected listings of potential dry cleaner sites that were available to EDR researchers. EDR's review was limited to those categories of sources that might, in EDR's opinion, include dry cleaning establishments. The categories reviewed included, but were not limited to dry cleaners, cleaners, laundry, laundromat, cleaning/laundry, wash & dry etc. This database falls within a category of information EDR classifies as "High Risk Historical Records", or HRHR. EDR's HRHR effort presents unique and sometimes proprietary data about past sites and operations that typically create environmental concerns, but may not show up in current government records searches.

Date of Government Version: N/A
Date Data Arrived at EDR: N/A
Date Made Active in Reports: N/A
Number of Days to Update: N/A

Source: EDR, Inc.
Telephone: N/A
Last EDR Contact: N/A

Next Scheduled EDR Contact: N/A Data Release Frequency: Varies

#### **EDR RECOVERED GOVERNMENT ARCHIVES**

### **Exclusive Recovered Govt. Archives**

RGA LF: Recovered Government Archive Solid Waste Facilities List

The EDR Recovered Government Archive Landfill database provides a list of landfills derived from historical databases and includes many records that no longer appear in current government lists. Compiled from Records formerly available from the Department of Resources Recycling and Recovery in California.

Date of Government Version: N/A
Date Data Arrived at EDR: 07/01/2013
Date Made Active in Reports: 01/13/2014
Number of Days to Update: 196

Source: Department of Resources Recycling and Recovery Telephone: N/A Last EDR Contact: 06/01/2012

Next Scheduled EDR Contact: N/A
Data Release Frequency: Varies

RGA LUST: Recovered Government Archive Leaking Underground Storage Tank

The EDR Recovered Government Archive Leaking Underground Storage Tank database provides a list of LUST incidents derived from historical databases and includes many records that no longer appear in current government lists. Compiled from Records formerly available from the State Water Resources Control Board in California.

Date of Government Version: N/A
Date Data Arrived at EDR: 07/01/2013
Date Made Active in Reports: 12/30/2013
Number of Days to Update: 182

Source: State Water Resources Control Board Telephone: N/A

Last EDR Contact: 06/01/2012 Next Scheduled EDR Contact: N/A Data Release Frequency: Varies

### **COUNTY RECORDS**

## ALAMEDA COUNTY:

CS ALAMEDA: Contaminated Sites

A listing of contaminated sites overseen by the Toxic Release Program (oil and groundwater contamination from chemical releases and spills) and the Leaking Underground Storage Tank Program (soil and ground water contamination from leaking petroleum USTs).

Date of Government Version: 01/09/2019 Date Data Arrived at EDR: 01/11/2019 Date Made Active in Reports: 03/05/2019

Source: Alameda County Environmental Health Services

Telephone: 510-567-6700 Last EDR Contact: 10/01/2020

Number of Days to Update: 53 Next Scheduled EDR Contact: 01/18/2021
Data Release Frequency: Semi-Annually

UST ALAMEDA: Underground Tanks

Underground storage tank sites located in Alameda county.

Date of Government Version: 06/30/2020 Date Data Arrived at EDR: 07/01/2020 Date Made Active in Reports: 07/17/2020 Number of Days to Update: 16 Source: Alameda County Environmental Health Services

Telephone: 510-567-6700 Last EDR Contact: 10/01/2020

Next Scheduled EDR Contact: 01/18/2021 Data Release Frequency: Semi-Annually

AMADOR COUNTY:

CUPA AMADOR: CUPA Facility List

Cupa Facility List

Date of Government Version: 05/18/2020 Date Data Arrived at EDR: 05/19/2020 Date Made Active in Reports: 06/01/2020

Number of Days to Update: 13

Source: Amador County Environmental Health

Telephone: 209-223-6439 Last EDR Contact: 10/19/2020

Next Scheduled EDR Contact: 02/15/2021

Data Release Frequency: Varies

#### **BUTTE COUNTY:**

CUPA BUTTE: CUPA Facility Listing

Cupa facility list.

Date of Government Version: 04/21/2017 Date Data Arrived at EDR: 04/25/2017 Date Made Active in Reports: 08/09/2017

Number of Days to Update: 106

Source: Public Health Department Telephone: 530-538-7149 Last EDR Contact: 10/01/2020

Next Scheduled EDR Contact: 01/18/2021 Data Release Frequency: No Update Planned

#### CALVERAS COUNTY:

CUPA CALVERAS: CUPA Facility Listing

Cupa Facility Listing

Date of Government Version: 06/17/2020 Date Data Arrived at EDR: 06/18/2020 Date Made Active in Reports: 09/02/2020

Number of Days to Update: 76

Source: Calveras County Environmental Health

Telephone: 209-754-6399 Last EDR Contact: 10/01/2020

Next Scheduled EDR Contact: 01/04/2021 Data Release Frequency: Quarterly

#### COLUSA COUNTY:

CUPA COLUSA: CUPA Facility List

Cupa facility list.

Date of Government Version: 04/06/2020 Date Data Arrived at EDR: 04/23/2020 Date Made Active in Reports: 07/10/2020

Number of Days to Update: 78

Source: Health & Human Services Telephone: 530-458-0396 Last EDR Contact: 10/28/2020

Next Scheduled EDR Contact: 02/15/2021 Data Release Frequency: Semi-Annually

### CONTRA COSTA COUNTY:

SL CONTRA COSTA: Site List

List includes sites from the underground tank, hazardous waste generator and business plan/2185 programs.

Date of Government Version: 07/16/2020 Date Data Arrived at EDR: 07/22/2020 Date Made Active in Reports: 10/08/2020

Number of Days to Update: 78

Source: Contra Costa Health Services Department

Telephone: 925-646-2286 Last EDR Contact: 10/20/2020

Next Scheduled EDR Contact: 02/08/2021 Data Release Frequency: Semi-Annually

## DEL NORTE COUNTY:

CUPA DEL NORTE: CUPA Facility List

Cupa Facility list

Date of Government Version: 06/08/2020 Date Data Arrived at EDR: 08/13/2020 Date Made Active in Reports: 10/22/2020

Number of Days to Update: 70

Source: Del Norte County Environmental Health Division

Telephone: 707-465-0426 Last EDR Contact: 10/20/2020

Next Scheduled EDR Contact: 02/08/2021

Data Release Frequency: Varies

#### EL DORADO COUNTY:

CUPA EL DORADO: CUPA Facility List

CUPA facility list.

Date of Government Version: 08/13/2020 Date Data Arrived at EDR: 08/13/2020 Date Made Active in Reports: 10/22/2020

Number of Days to Update: 70

Source: El Dorado County Environmental Management Department

Telephone: 530-621-6623 Last EDR Contact: 10/20/2020

Next Scheduled EDR Contact: 02/08/2021

Data Release Frequency: Varies

#### FRESNO COUNTY:

CUPA FRESNO: CUPA Resources List

Certified Unified Program Agency. CUPA's are responsible for implementing a unified hazardous materials and hazardous waste management regulatory program. The agency provides oversight of businesses that deal with hazardous materials, operate underground storage tanks or aboveground storage tanks.

Date of Government Version: 06/30/2020 Date Data Arrived at EDR: 07/01/2020 Date Made Active in Reports: 09/17/2020

Number of Days to Update: 78

Source: Dept. of Community Health Telephone: 559-445-3271 Last EDR Contact: 10/02/2020

Next Scheduled EDR Contact: 01/11/2021 Data Release Frequency: Semi-Annually

## **GLENN COUNTY:**

CUPA GLENN: CUPA Facility List

Cupa facility list

Date of Government Version: 01/22/2018 Date Data Arrived at EDR: 01/24/2018 Date Made Active in Reports: 03/14/2018

Number of Days to Update: 49

Source: Glenn County Air Pollution Control District

Telephone: 830-934-6500 Last EDR Contact: 10/13/2020

Next Scheduled EDR Contact: 02/01/2021 Data Release Frequency: No Update Planned

### **HUMBOLDT COUNTY:**

CUPA HUMBOLDT: CUPA Facility List

CUPA facility list.

Date of Government Version: 08/13/2020 Date Data Arrived at EDR: 08/17/2020 Date Made Active in Reports: 11/05/2020

Number of Days to Update: 80

Source: Humboldt County Environmental Health

Telephone: N/A

Last EDR Contact: 11/11/2020

Next Scheduled EDR Contact: 03/01/2021 Data Release Frequency: Semi-Annually

### IMPERIAL COUNTY:

CUPA IMPERIAL: CUPA Facility List

Cupa facility list.

Date of Government Version: 07/14/2020 Date Data Arrived at EDR: 07/16/2020 Date Made Active in Reports: 09/29/2020

Number of Days to Update: 75

Source: San Diego Border Field Office

Telephone: 760-339-2777 Last EDR Contact: 10/13/2020

Next Scheduled EDR Contact: 02/01/2021 Data Release Frequency: Varies

INYO COUNTY:

CUPA INYO: CUPA Facility List

Cupa facility list.

Date of Government Version: 04/02/2018 Date Data Arrived at EDR: 04/03/2018 Date Made Active in Reports: 06/14/2018

Number of Days to Update: 72

Source: Inyo County Environmental Health Services

Telephone: 760-878-0238 Last EDR Contact: 11/11/2020

Next Scheduled EDR Contact: 03/01/2021

Data Release Frequency: Varies

KERN COUNTY:

CUPA KERN: CUPA Facility List

A listing of sites included in the Kern County Hazardous Material Business Plan.

Date of Government Version: 07/28/2020 Date Data Arrived at EDR: 07/30/2020 Date Made Active in Reports: 10/13/2020

Number of Days to Update: 75

Source: Kern County Public Health Telephone: 661-321-3000 Last EDR Contact: 10/28/2020

Next Scheduled EDR Contact: 02/15/2021

Data Release Frequency: Varies

UST KERN: Underground Storage Tank Sites & Tank Listing

Kern County Sites and Tanks Listing.

Date of Government Version: 07/28/2020 Date Data Arrived at EDR: 07/30/2020 Date Made Active in Reports: 10/14/2020

Number of Days to Update: 76

Source: Kern County Environment Health Services Department

Telephone: 661-862-8700 Last EDR Contact: 10/28/2020

Next Scheduled EDR Contact: 02/15/2021 Data Release Frequency: Quarterly

KINGS COUNTY:

CUPA KINGS: CUPA Facility List

A listing of sites included in the county's Certified Unified Program Agency database. California's Secretary for Environmental Protection established the unified hazardous materials and hazardous waste regulatory program as required by chapter 6.11 of the California Health and Safety Code. The Unified Program consolidates the administration, permits, inspections, and enforcement activities.

Date of Government Version: 05/11/2020 Date Data Arrived at EDR: 05/12/2020 Date Made Active in Reports: 07/27/2020

Number of Days to Update: 76

Source: Kings County Department of Public Health

Telephone: 559-584-1411 Last EDR Contact: 12/03/2020

Next Scheduled EDR Contact: 03/01/2021

Data Release Frequency: Varies

LAKE COUNTY:

CUPA LAKE: CUPA Facility List

Cupa facility list

Date of Government Version: 08/13/2020 Date Data Arrived at EDR: 08/13/2020 Date Made Active in Reports: 10/23/2020

Number of Days to Update: 71

Source: Lake County Environmental Health

Telephone: 707-263-1164 Last EDR Contact: 10/07/2020

Next Scheduled EDR Contact: 01/25/2021 Data Release Frequency: Varies

LASSEN COUNTY:

CUPA LASSEN: CUPA Facility List

Cupa facility list

Date of Government Version: 07/31/2020 Date Data Arrived at EDR: 08/21/2020 Date Made Active in Reports: 11/09/2020

Number of Days to Update: 80

Source: Lassen County Environmental Health

Telephone: 530-251-8528 Last EDR Contact: 10/13/2020

Next Scheduled EDR Contact: 02/01/2021 Data Release Frequency: Varies

LOS ANGELES COUNTY:

AOCONCERN: Key Areas of Concerns in Los Angeles County

San Gabriel Valley areas where VOC contamination is at or above the MCL as designated by region 9 EPA office. Date of Government Version: 3/30/2009 Exide Site area is a cleanup plan of lead-impacted soil surrounding the former

Exide Facility as designated by the DTSC. Date of Government Version: 7/17/2017

Date of Government Version: 03/30/2009 Date Data Arrived at EDR: 03/31/2009 Date Made Active in Reports: 10/23/2009

Number of Days to Update: 206

Source: N/A Telephone: N/A

Last EDR Contact: 09/10/2020

Next Scheduled EDR Contact: 12/28/2020 Data Release Frequency: No Update Planned

HMS LOS ANGELES: HMS: Street Number List

Industrial Waste and Underground Storage Tank Sites.

Date of Government Version: 07/06/2020 Date Data Arrived at EDR: 07/10/2020 Date Made Active in Reports: 09/28/2020

Number of Days to Update: 80

Source: Department of Public Works

Telephone: 626-458-3517 Last EDR Contact: 10/01/2020

Next Scheduled EDR Contact: 01/18/2021 Data Release Frequency: Semi-Annually

LF LOS ANGELES: List of Solid Waste Facilities Solid Waste Facilities in Los Angeles County.

> Date of Government Version: 07/13/2020 Date Data Arrived at EDR: 07/13/2020 Date Made Active in Reports: 09/29/2020

Number of Days to Update: 78

Source: La County Department of Public Works

Telephone: 818-458-5185 Last EDR Contact: 10/09/2020

Next Scheduled EDR Contact: 01/25/2021 Data Release Frequency: Varies

LF LOS ANGELES CITY: City of Los Angeles Landfills

Landfills owned and maintained by the City of Los Angeles.

Date of Government Version: 12/31/2019
Date Data Arrived at EDR: 08/17/2020
Date Made Active in Reports: 11/05/2020

Number of Days to Update: 80

Source: Engineering & Construction Division

Telephone: 213-473-7869 Last EDR Contact: 10/07/2020

Next Scheduled EDR Contact: 01/25/2021 Data Release Frequency: Varies

TC6289206.2s Page GR-39

#### LOS ANGELES AST: Active & Inactive AST Inventory

A listing of active & inactive above ground petroleum storage tank site locations, located in the City of Los Angeles.

Date of Government Version: 06/01/2019 Date Data Arrived at EDR: 06/25/2019 Date Made Active in Reports: 08/22/2019

Number of Days to Update: 58

Source: Los Angeles Fire Department

Telephone: 213-978-3800 Last EDR Contact: 09/25/2020

Next Scheduled EDR Contact: 01/04/2021 Data Release Frequency: Varies

#### LOS ANGELES CO LF METHANE: Methane Producing Landfills

This data was created on April 30, 2012 to represent known disposal sites in Los Angeles County that may produce and emanate methane gas. The shapefile contains disposal sites within Los Angeles County that once accepted degradable refuse material. Information used to create this data was extracted from a landfill survey performed by County Engineers (Major Waste System Map, 1973) as well as historical records from CalRecycle, Regional Water Quality Control Board, and Los Angeles County Department of Public Health

Date of Government Version: 04/30/2012 Date Data Arrived at EDR: 04/17/2019 Date Made Active in Reports: 05/29/2019

Number of Days to Update: 42

Source: Los Angeles County Department of Public Works

Telephone: 626-458-6973 Last EDR Contact: 10/12/2020

Next Scheduled EDR Contact: 01/25/2021 Data Release Frequency: No Update Planned

#### LOS ANGELES HM: Active & Inactive Hazardous Materials Inventory

A listing of active & inactive hazardous materials facility locations, located in the City of Los Angeles.

Date of Government Version: 06/01/2019 Date Data Arrived at EDR: 06/25/2019 Date Made Active in Reports: 08/22/2019

Number of Days to Update: 58

Source: Los Angeles Fire Department

Telephone: 213-978-3800 Last EDR Contact: 09/25/2020

Next Scheduled EDR Contact: 01/04/2021 Data Release Frequency: Varies

#### LOS ANGELES UST: Active & Inactive UST Inventory

A listing of active & inactive underground storage tank site locations and underground storage tank historical sites, located in the City of Los Angeles.

Date of Government Version: 06/01/2019 Date Data Arrived at EDR: 06/25/2019 Date Made Active in Reports: 08/22/2019

Number of Days to Update: 58

Source: Los Angeles Fire Department

Telephone: 213-978-3800 Last EDR Contact: 09/25/2020

Next Scheduled EDR Contact: 01/04/2021 Data Release Frequency: Varies

## SITE MIT LOS ANGELES: Site Mitigation List

Industrial sites that have had some sort of spill or complaint.

Date of Government Version: 03/25/2020 Date Data Arrived at EDR: 04/14/2020 Date Made Active in Reports: 07/01/2020

Number of Days to Update: 78

Source: Community Health Services

Telephone: 323-890-7806 Last EDR Contact: 10/09/2020

Next Scheduled EDR Contact: 01/25/2021 Data Release Frequency: Annually

#### UST EL SEGUNDO: City of El Segundo Underground Storage Tank

Underground storage tank sites located in El Segundo city.

Date of Government Version: 01/21/2017 Date Data Arrived at EDR: 04/19/2017 Date Made Active in Reports: 05/10/2017

Number of Days to Update: 21

Source: City of El Segundo Fire Department

Telephone: 310-524-2236 Last EDR Contact: 10/07/2020

Next Scheduled EDR Contact: 01/25/2021 Data Release Frequency: No Update Planned

UST LONG BEACH: City of Long Beach Underground Storage Tank
Underground storage tank sites located in the city of Long Beach.

Date of Government Version: 04/22/2019 Date Data Arrived at EDR: 04/23/2019 Date Made Active in Reports: 06/27/2019

Number of Days to Update: 65

Source: City of Long Beach Fire Department

Telephone: 562-570-2563 Last EDR Contact: 10/13/2020

Next Scheduled EDR Contact: 02/01/2021 Data Release Frequency: Varies

UST TORRANCE: City of Torrance Underground Storage Tank
Underground storage tank sites located in the city of Torrance.

Date of Government Version: 06/27/2019 Date Data Arrived at EDR: 07/30/2019 Date Made Active in Reports: 10/02/2019

Number of Days to Update: 64

Source: City of Torrance Fire Department

Telephone: 310-618-2973 Last EDR Contact: 10/05/2020

Next Scheduled EDR Contact: 02/01/2021 Data Release Frequency: Semi-Annually

#### MADERA COUNTY:

CUPA MADERA: CUPA Facility List

A listing of sites included in the county's Certified Unified Program Agency database. California's Secretary for Environmental Protection established the unified hazardous materials and hazardous waste regulatory program as required by chapter 6.11 of the California Health and Safety Code. The Unified Program consolidates the administration, permits, inspections, and enforcement activities.

Date of Government Version: 08/10/2020 Date Data Arrived at EDR: 08/12/2020 Date Made Active in Reports: 10/23/2020

Number of Days to Update: 72

Source: Madera County Environmental Health

Telephone: 559-675-7823 Last EDR Contact: 11/11/2020

Next Scheduled EDR Contact: 03/01/2021

Data Release Frequency: Varies

#### MARIN COUNTY:

UST MARIN: Underground Storage Tank Sites Currently permitted USTs in Marin County.

> Date of Government Version: 09/26/2018 Date Data Arrived at EDR: 10/04/2018 Date Made Active in Reports: 11/02/2018

Number of Days to Update: 29

Source: Public Works Department Waste Management

Telephone: 415-473-6647 Last EDR Contact: 09/23/2020

Next Scheduled EDR Contact: 01/11/2021 Data Release Frequency: Semi-Annually

#### MERCED COUNTY:

CUPA MERCED: CUPA Facility List CUPA facility list.

Date of Government Version: 07/28/2020 Date Data Arrived at EDR: 07/30/2020 Date Made Active in Reports: 07/31/2020

Number of Days to Update: 1

Source: Merced County Environmental Health

Telephone: 209-381-1094 Last EDR Contact: 11/11/2020

Next Scheduled EDR Contact: 03/01/2021

Data Release Frequency: Varies

### MONO COUNTY:

CUPA MONO: CUPA Facility List CUPA Facility List

> Date of Government Version: 08/20/2020 Date Data Arrived at EDR: 08/24/2020 Date Made Active in Reports: 11/09/2020

Number of Days to Update: 77

Source: Mono County Health Department

Telephone: 760-932-5580 Last EDR Contact: 11/15/2020

Next Scheduled EDR Contact: 03/08/3021 Data Release Frequency: Varies

#### MONTEREY COUNTY:

CUPA MONTEREY: CUPA Facility Listing

CUPA Program listing from the Environmental Health Division.

Date of Government Version: 07/13/2020 Date Data Arrived at EDR: 07/15/2020 Date Made Active in Reports: 07/31/2020

Number of Days to Update: 16

Source: Monterey County Health Department

Telephone: 831-796-1297 Last EDR Contact: 09/23/2020

Next Scheduled EDR Contact: 01/11/2021 Data Release Frequency: Varies

NAPA COUNTY:

LUST NAPA: Sites With Reported Contamination

A listing of leaking underground storage tank sites located in Napa county.

Date of Government Version: 01/09/2017 Date Data Arrived at EDR: 01/11/2017 Date Made Active in Reports: 03/02/2017

Number of Days to Update: 50

Source: Napa County Department of Environmental Management

Telephone: 707-253-4269 Last EDR Contact: 11/16/2020

Next Scheduled EDR Contact: 03/08/2021 Data Release Frequency: No Update Planned

UST NAPA: Closed and Operating Underground Storage Tank Sites Underground storage tank sites located in Napa county.

Date of Government Version: 09/05/2019

Date Data Arrived at EDR: 09/09/2019 Date Made Active in Reports: 10/31/2019

Number of Days to Update: 52

Source: Napa County Department of Environmental Management

Telephone: 707-253-4269 Last EDR Contact: 11/16/2020

Next Scheduled EDR Contact: 03/08/2021 Data Release Frequency: No Update Planned

### **NEVADA COUNTY:**

CUPA NEVADA: CUPA Facility List CUPA facility list.

Date of Government Version: 07/29/2020 Date Data Arrived at EDR: 07/30/2020 Date Made Active in Reports: 10/13/2020

Number of Days to Update: 75

Source: Community Development Agency

Telephone: 530-265-1467 Last EDR Contact: 10/20/2020

Next Scheduled EDR Contact: 02/08/2021 Data Release Frequency: Varies

### ORANGE COUNTY:

IND\_SITE ORANGE: List of Industrial Site Cleanups

Petroleum and non-petroleum spills.

Date of Government Version: 06/10/2020 Date Data Arrived at EDR: 08/03/2020 Date Made Active in Reports: 10/19/2020

Number of Days to Update: 77

Source: Health Care Agency Telephone: 714-834-3446 Last EDR Contact: 11/02/2020

Next Scheduled EDR Contact: 02/15/2021 Data Release Frequency: Annually

LUST ORANGE: List of Underground Storage Tank Cleanups Orange County Underground Storage Tank Cleanups (LUST).

Date of Government Version: 07/02/2020 Date Data Arrived at EDR: 08/05/2020 Date Made Active in Reports: 10/23/2020

Number of Days to Update: 79

Source: Health Care Agency Telephone: 714-834-3446 Last EDR Contact: 11/02/2020

Next Scheduled EDR Contact: 02/15/2021 Data Release Frequency: Quarterly

UST ORANGE: List of Underground Storage Tank Facilities Orange County Underground Storage Tank Facilities (UST).

Date of Government Version: 07/01/2020 Date Data Arrived at EDR: 08/03/2020 Date Made Active in Reports: 10/19/2020

Number of Days to Update: 77

Source: Health Care Agency Telephone: 714-834-3446 Last EDR Contact: 11/03/2020

Next Scheduled EDR Contact: 02/15/2021 Data Release Frequency: Quarterly

#### PLACER COUNTY:

MS PLACER: Master List of Facilities

List includes aboveground tanks, underground tanks and cleanup sites.

Date of Government Version: 11/24/2020 Date Data Arrived at EDR: 11/24/2020 Date Made Active in Reports: 11/25/2020

Number of Days to Update: 1

Source: Placer County Health and Human Services

Telephone: 530-745-2363 Last EDR Contact: 11/23/2020

Next Scheduled EDR Contact: 03/15/2021 Data Release Frequency: Semi-Annually

### PLUMAS COUNTY:

CUPA PLUMAS: CUPA Facility List

Plumas County CUPA Program facilities.

Date of Government Version: 03/31/2019 Date Data Arrived at EDR: 04/23/2019 Date Made Active in Reports: 06/26/2019

Number of Days to Update: 64

Source: Plumas County Environmental Health

Telephone: 530-283-6355 Last EDR Contact: 10/13/2020

Next Scheduled EDR Contact: 02/01/2021

Data Release Frequency: Varies

#### RIVERSIDE COUNTY:

LUST RIVERSIDE: Listing of Underground Tank Cleanup Sites

Riverside County Underground Storage Tank Cleanup Sites (LUST).

Date of Government Version: 10/06/2020 Date Data Arrived at EDR: 10/07/2020 Date Made Active in Reports: 11/03/2020

Number of Days to Update: 27

Source: Department of Environmental Health

Telephone: 951-358-5055 Last EDR Contact: 09/15/2020

Next Scheduled EDR Contact: 12/28/2020 Data Release Frequency: Quarterly

UST RIVERSIDE: Underground Storage Tank Tank List

Underground storage tank sites located in Riverside county.

Date of Government Version: 10/06/2020 Date Data Arrived at EDR: 10/07/2020 Date Made Active in Reports: 11/03/2020

Number of Days to Update: 27

Source: Department of Environmental Health

Telephone: 951-358-5055 Last EDR Contact: 09/10/2020

Next Scheduled EDR Contact: 12/28/2020 Data Release Frequency: Quarterly

#### SACRAMENTO COUNTY:

CS SACRAMENTO: Toxic Site Clean-Up List

List of sites where unauthorized releases of potentially hazardous materials have occurred.

Date of Government Version: 02/18/2020 Date Data Arrived at EDR: 03/31/2020 Date Made Active in Reports: 06/15/2020

Number of Days to Update: 76

Source: Sacramento County Environmental Management

Telephone: 916-875-8406 Last EDR Contact: 10/02/2020

Next Scheduled EDR Contact: 01/11/2021 Data Release Frequency: Quarterly

ML SACRAMENTO: Master Hazardous Materials Facility List

Any business that has hazardous materials on site - hazardous material storage sites, underground storage tanks,

waste generators.

Date of Government Version: 02/24/2020 Date Data Arrived at EDR: 03/31/2020 Date Made Active in Reports: 06/17/2020

Number of Days to Update: 78

Source: Sacramento County Environmental Management

Telephone: 916-875-8406 Last EDR Contact: 10/02/2020

Next Scheduled EDR Contact: 01/11/2021 Data Release Frequency: Quarterly

#### SAN BENITO COUNTY:

CUPA SAN BENITO: CUPA Facility List

Cupa facility list

Date of Government Version: 08/04/2020 Date Data Arrived at EDR: 08/05/2020

Number of Days to Update: 78

Date Made Active in Reports: 10/22/2020

Telephone: N/A

Last EDR Contact: 10/28/2020

Next Scheduled EDR Contact: 02/15/2021 Data Release Frequency: Varies

Source: San Benito County Environmental Health

#### SAN BERNARDINO COUNTY:

PERMITS SAN BERNARDINO: Hazardous Material Permits

This listing includes underground storage tanks, medical waste handlers/generators, hazardous materials handlers, hazardous waste generators, and waste oil generators/handlers.

Date of Government Version: 08/04/2020 Date Data Arrived at EDR: 08/05/2020 Date Made Active in Reports: 10/26/2020

Number of Days to Update: 82

Source: San Bernardino County Fire Department Hazardous Materials Division

Telephone: 909-387-3041 Last EDR Contact: 10/28/2020

Next Scheduled EDR Contact: 02/15/2021 Data Release Frequency: Quarterly

SAN DIEGO COUNTY:

#### HMMD SAN DIEGO: Hazardous Materials Management Division Database

The database includes: HE58 - This report contains the business name, site address, business phone number, establishment 'H' permit number, type of permit, and the business status. HE17 - In addition to providing the same information provided in the HE58 listing, HE17 provides inspection dates, violations received by the establishment, hazardous waste generated, the quantity, method of storage, treatment/disposal of waste and the hauler, and information on underground storage tanks. Unauthorized Release List - Includes a summary of environmental contamination cases in San Diego County (underground tank cases, non-tank cases, groundwater contamination, and soil contamination are included.)

Date of Government Version: 08/31/2020 Date Data Arrived at EDR: 08/31/2020 Date Made Active in Reports: 11/23/2020

Number of Days to Update: 84

Source: Hazardous Materials Management Division

Telephone: 619-338-2268 Last EDR Contact: 12/01/2020

Next Scheduled EDR Contact: 03/15/2021 Data Release Frequency: Quarterly

LF SAN DIEGO: Solid Waste Facilities
San Diego County Solid Waste Facilities.

Date of Government Version: 04/18/2018 Date Data Arrived at EDR: 04/24/2018 Date Made Active in Reports: 06/19/2018

Number of Days to Update: 56

Source: Department of Health Services

Telephone: 619-338-2209 Last EDR Contact: 11/16/2020

Next Scheduled EDR Contact: 02/01/2021 Data Release Frequency: Varies

#### SAN DIEGO CO LOP: Local Oversight Program Listing

A listing of all LOP release sites that are or were under the County of San Diego's jurisdiction. Included are closed or transferred cases, open cases, and cases that did not have a case type indicated. The cases without a case type are mostly complaints; however, some of them could be LOP cases.

Date of Government Version: 07/14/2020 Date Data Arrived at EDR: 07/16/2020 Date Made Active in Reports: 09/29/2020

Number of Days to Update: 75

Source: Department of Environmental Health

Telephone: 858-505-6874 Last EDR Contact: 10/13/2020

Next Scheduled EDR Contact: 02/01/2021 Data Release Frequency: Varies

### SAN DIEGO CO SAM: Environmental Case Listing

The listing contains all underground tank release cases and projects pertaining to properties contaminated with hazardous substances that are actively under review by the Site Assessment and Mitigation Program.

Date of Government Version: 03/23/2010 Date Data Arrived at EDR: 06/15/2010 Date Made Active in Reports: 07/09/2010

Number of Days to Update: 24

Source: San Diego County Department of Environmental Health

Telephone: 619-338-2371 Last EDR Contact: 11/23/2020

Next Scheduled EDR Contact: 03/15/2021 Data Release Frequency: No Update Planned

#### SAN FRANCISCO COUNTY:

CUPA SAN FRANCISCO CO: CUPA Facility Listing

Cupa facilities

Date of Government Version: 08/03/2020 Date Data Arrived at EDR: 08/05/2020 Date Made Active in Reports: 10/22/2020

Number of Days to Update: 78

Source: San Francisco County Department of Environmental Health

Telephone: 415-252-3896 Last EDR Contact: 10/28/2020

Next Scheduled EDR Contact: 02/15/2021

Data Release Frequency: Varies

LUST SAN FRANCISCO: Local Oversite Facilities

A listing of leaking underground storage tank sites located in San Francisco county.

Date of Government Version: 09/19/2008 Date Data Arrived at EDR: 09/19/2008 Date Made Active in Reports: 09/29/2008

Number of Days to Update: 10

Source: Department Of Public Health San Francisco County

Telephone: 415-252-3920 Last EDR Contact: 10/28/2020

Next Scheduled EDR Contact: 02/15/2021 Data Release Frequency: No Update Planned

UST SAN FRANCISCO: Underground Storage Tank Information Underground storage tank sites located in San Francisco county.

Date of Government Version: 08/03/2020 Date Data Arrived at EDR: 08/05/2020 Date Made Active in Reports: 10/26/2020

Number of Days to Update: 82

Source: Department of Public Health Telephone: 415-252-3920

Last EDR Contact: 10/28/2020

Next Scheduled EDR Contact: 02/15/2021 Data Release Frequency: Quarterly

#### SAN JOAQUIN COUNTY:

UST SAN JOAQUIN: San Joaquin Co. UST

A listing of underground storage tank locations in San Joaquin county.

Date of Government Version: 06/22/2018 Date Data Arrived at EDR: 06/26/2018 Date Made Active in Reports: 07/11/2018

Number of Days to Update: 15

Source: Environmental Health Department

Telephone: N/A

Last EDR Contact: 09/10/2020

Next Scheduled EDR Contact: 12/28/2020 Data Release Frequency: Semi-Annually

#### SAN LUIS OBISPO COUNTY:

CUPA SAN LUIS OBISPO: CUPA Facility List Cupa Facility List.

> Date of Government Version: 07/27/2020 Date Data Arrived at EDR: 08/12/2020 Date Made Active in Reports: 10/26/2020

Number of Days to Update: 75

Source: San Luis Obispo County Public Health Department

Telephone: 805-781-5596 Last EDR Contact: 11/11/2020

Next Scheduled EDR Contact: 03/01/2021

Data Release Frequency: Varies

### SAN MATEO COUNTY:

BI SAN MATEO: Business Inventory

List includes Hazardous Materials Business Plan, hazardous waste generators, and underground storage tanks.

Date of Government Version: 02/20/2020 Date Data Arrived at EDR: 02/20/2020 Date Made Active in Reports: 04/24/2020

Number of Days to Update: 64

Source: San Mateo County Environmental Health Services Division

Telephone: 650-363-1921 Last EDR Contact: 09/11/2020

Next Scheduled EDR Contact: 12/21/2020 Data Release Frequency: Annually

LUST SAN MATEO: Fuel Leak List

A listing of leaking underground storage tank sites located in San Mateo county.

Date of Government Version: 03/29/2019 Date Data Arrived at EDR: 03/29/2019 Date Made Active in Reports: 05/29/2019

Number of Days to Update: 61

Source: San Mateo County Environmental Health Services Division

Telephone: 650-363-1921 Last EDR Contact: 12/01/2020

Next Scheduled EDR Contact: 03/22/2021 Data Release Frequency: Semi-Annually

#### SANTA BARBARA COUNTY:

CUPA SANTA BARBARA: CUPA Facility Listing

CUPA Program Listing from the Environmental Health Services division.

Date of Government Version: 09/08/2011 Date Data Arrived at EDR: 09/09/2011 Date Made Active in Reports: 10/07/2011

Number of Days to Update: 28

Source: Santa Barbara County Public Health Department

Telephone: 805-686-8167 Last EDR Contact: 11/11/2020

Next Scheduled EDR Contact: 03/01/2021 Data Release Frequency: No Update Planned

SANTA CLARA COUNTY:

CUPA SANTA CLARA: Cupa Facility List

Cupa facility list

Date of Government Version: 08/20/2020 Date Data Arrived at EDR: 08/20/2020 Date Made Active in Reports: 11/09/2020

Number of Days to Update: 81

Source: Department of Environmental Health

Telephone: 408-918-1973 Last EDR Contact: 11/11/2020

Next Scheduled EDR Contact: 03/01/2021 Data Release Frequency: Varies

HIST LUST SANTA CLARA: HIST LUST - Fuel Leak Site Activity Report

A listing of open and closed leaking underground storage tanks. This listing is no longer updated by the county.

Leaking underground storage tanks are now handled by the Department of Environmental Health.

Date of Government Version: 03/29/2005 Date Data Arrived at EDR: 03/30/2005 Date Made Active in Reports: 04/21/2005

Number of Days to Update: 22

Source: Santa Clara Valley Water District

Telephone: 408-265-2600 Last EDR Contact: 03/23/2009

Next Scheduled EDR Contact: 06/22/2009 Data Release Frequency: No Update Planned

LUST SANTA CLARA: LOP Listing

A listing of leaking underground storage tanks located in Santa Clara county.

Date of Government Version: 03/03/2014 Date Data Arrived at EDR: 03/05/2014 Date Made Active in Reports: 03/18/2014

Number of Days to Update: 13

Source: Department of Environmental Health

Telephone: 408-918-3417 Last EDR Contact: 11/16/2020

Next Scheduled EDR Contact: 03/08/2021 Data Release Frequency: No Update Planned

SAN JOSE HAZMAT: Hazardous Material Facilities

Hazardous material facilities, including underground storage tank sites.

Date of Government Version: 07/30/2020 Date Data Arrived at EDR: 07/31/2020 Date Made Active in Reports: 10/16/2020

Number of Days to Update: 77

Source: City of San Jose Fire Department

Telephone: 408-535-7694 Last EDR Contact: 10/28/2020

Next Scheduled EDR Contact: 02/15/2021 Data Release Frequency: Annually

SANTA CRUZ COUNTY:

CUPA SANTA CRUZ: CUPA Facility List

CUPA facility listing.

Date of Government Version: 01/21/2017 Date Data Arrived at EDR: 02/22/2017 Date Made Active in Reports: 05/23/2017

Number of Days to Update: 90

Source: Santa Cruz County Environmental Health

Telephone: 831-464-2761 Last EDR Contact: 11/11/2020

Next Scheduled EDR Contact: 03/01/2021 Data Release Frequency: Varies

SHASTA COUNTY:

CUPA SHASTA: CUPA Facility List

Cupa Facility List.

Date of Government Version: 06/15/2017 Date Data Arrived at EDR: 06/19/2017 Date Made Active in Reports: 08/09/2017

Number of Days to Update: 51

Source: Shasta County Department of Resource Management

Telephone: 530-225-5789 Last EDR Contact: 11/11/2020

Next Scheduled EDR Contact: 03/01/2021 Data Release Frequency: Varies

#### SOLANO COUNTY:

LUST SOLANO: Leaking Underground Storage Tanks

A listing of leaking underground storage tank sites located in Solano county.

Date of Government Version: 06/04/2019 Date Data Arrived at EDR: 06/06/2019 Date Made Active in Reports: 08/13/2019

Number of Days to Update: 68

Source: Solano County Department of Environmental Management

Telephone: 707-784-6770 Last EDR Contact: 06/03/2019

Next Scheduled EDR Contact: 03/15/2021 Data Release Frequency: Quarterly

UST SOLANO: Underground Storage Tanks

Underground storage tank sites located in Solano county.

Date of Government Version: 08/25/2020 Date Data Arrived at EDR: 08/26/2020 Date Made Active in Reports: 09/16/2020

Number of Days to Update: 21

Source: Solano County Department of Environmental Management

Telephone: 707-784-6770 Last EDR Contact: 12/03/2020

Next Scheduled EDR Contact: 03/15/2021 Data Release Frequency: Quarterly

#### SONOMA COUNTY:

CUPA SONOMA: Cupa Facility List

Cupa Facility list

Date of Government Version: 07/07/2020 Date Data Arrived at EDR: 07/08/2020 Date Made Active in Reports: 09/25/2020

Number of Days to Update: 79

Source: County of Sonoma Fire & Emergency Services Department

Telephone: 707-565-1174 Last EDR Contact: 09/16/2020

Next Scheduled EDR Contact: 01/04/2021 Data Release Frequency: Varies

LUST SONOMA: Leaking Underground Storage Tank Sites

A listing of leaking underground storage tank sites located in Sonoma county.

Date of Government Version: 07/01/2020 Date Data Arrived at EDR: 07/02/2020 Date Made Active in Reports: 09/17/2020

Number of Days to Update: 77

Source: Department of Health Services

Telephone: 707-565-6565 Last EDR Contact: 09/16/2020

Next Scheduled EDR Contact: 01/04/2021 Data Release Frequency: Quarterly

#### STANISLAUS COUNTY:

CUPA STANISLAUS: CUPA Facility List

Cupa facility list

Date of Government Version: 02/04/2020 Date Data Arrived at EDR: 02/05/2020 Date Made Active in Reports: 04/15/2020

Number of Days to Update: 70

Source: Stanislaus County Department of Ennvironmental Protection

Telephone: 209-525-6751 Last EDR Contact: 10/02/2020

Next Scheduled EDR Contact: 01/25/2021 Data Release Frequency: Varies

SUTTER COUNTY:

UST SUTTER: Underground Storage Tanks

Underground storage tank sites located in Sutter county.

Date of Government Version: 08/25/2020 Date Data Arrived at EDR: 08/26/2020 Date Made Active in Reports: 11/17/2020

Number of Days to Update: 83

Source: Sutter County Environmental Health Services

Telephone: 530-822-7500 Last EDR Contact: 11/23/2020

Next Scheduled EDR Contact: 03/15/2021 Data Release Frequency: Semi-Annually

TEHAMA COUNTY:

CUPA TEHAMA: CUPA Facility List

Cupa facilities

Date of Government Version: 08/11/2020 Date Data Arrived at EDR: 08/12/2020 Date Made Active in Reports: 10/26/2020

Number of Days to Update: 75

Source: Tehama County Department of Environmental Health

Telephone: 530-527-8020 Last EDR Contact: 11/11/2020

Next Scheduled EDR Contact: 02/15/2021

Data Release Frequency: Varies

TRINITY COUNTY:

CUPA TRINITY: CUPA Facility List

Cupa facility list

Date of Government Version: 07/14/2020 Date Data Arrived at EDR: 07/16/2020 Date Made Active in Reports: 09/29/2020

Number of Days to Update: 75

Source: Department of Toxic Substances Control

Telephone: 760-352-0381 Last EDR Contact: 10/13/2020

Next Scheduled EDR Contact: 02/01/2021

Data Release Frequency: Varies

TULARE COUNTY:

CUPA TULARE: CUPA Facility List Cupa program facilities

Date of Government Version: 08/06/2020 Date Data Arrived at EDR: 08/06/2020 Date Made Active in Reports: 10/26/2020

Number of Days to Update: 81

Source: Tulare County Environmental Health Services Division

Telephone: 559-624-7400 Last EDR Contact: 10/28/2020

Next Scheduled EDR Contact: 02/15/2021

Data Release Frequency: Varies

TUOLUMNE COUNTY:

CUPA TUOLUMNE: CUPA Facility List

Cupa facility list

Date of Government Version: 04/23/2018 Date Data Arrived at EDR: 04/25/2018 Date Made Active in Reports: 06/25/2018

Number of Days to Update: 61

Source: Divison of Environmental Health

Telephone: 209-533-5633 Last EDR Contact: 10/13/2020

Next Scheduled EDR Contact: 02/01/2021 Data Release Frequency: Varies

VENTURA COUNTY:

BWT VENTURA: Business Plan, Hazardous Waste Producers, and Operating Underground Tanks

The BWT list indicates by site address whether the Environmental Health Division has Business Plan (B), Waste

Producer (W), and/or Underground Tank (T) information.

Date of Government Version: 07/10/2020 Date Data Arrived at EDR: 07/22/2020 Date Made Active in Reports: 10/08/2020

Number of Days to Update: 78

Source: Ventura County Environmental Health Division

Telephone: 805-654-2813 Last EDR Contact: 10/19/2020

Next Scheduled EDR Contact: 02/01/2021 Data Release Frequency: Quarterly

LF VENTURA: Inventory of Illegal Abandoned and Inactive Sites

Ventura County Inventory of Closed, Illegal Abandoned, and Inactive Sites.

Date of Government Version: 12/01/2011 Date Data Arrived at EDR: 12/01/2011 Date Made Active in Reports: 01/19/2012

Number of Days to Update: 49

Source: Environmental Health Division Telephone: 805-654-2813

Telephone: 805-654-2813 Last EDR Contact: 09/23/2020

Next Scheduled EDR Contact: 01/11/2021 Data Release Frequency: No Update Planned

LUST VENTURA: Listing of Underground Tank Cleanup Sites

Ventura County Underground Storage Tank Cleanup Sites (LUST).

Date of Government Version: 05/29/2008 Date Data Arrived at EDR: 06/24/2008 Date Made Active in Reports: 07/31/2008

Number of Days to Update: 37

Source: Environmental Health Division

Telephone: 805-654-2813 Last EDR Contact: 11/05/2020

Next Scheduled EDR Contact: 02/22/2021 Data Release Frequency: No Update Planned

MED WASTE VENTURA: Medical Waste Program List

To protect public health and safety and the environment from potential exposure to disease causing agents, the Environmental Health Division Medical Waste Program regulates the generation, handling, storage, treatment and disposal of medical waste throughout the County.

Date of Government Version: 07/10/2020 Date Data Arrived at EDR: 07/22/2020 Date Made Active in Reports: 10/07/2020

Number of Days to Update: 77

Source: Ventura County Resource Management Agency

Telephone: 805-654-2813 Last EDR Contact: 10/19/2020

Next Scheduled EDR Contact: 02/01/2021 Data Release Frequency: Quarterly

UST VENTURA: Underground Tank Closed Sites List

Ventura County Operating Underground Storage Tank Sites (UST)/Underground Tank Closed Sites List.

Date of Government Version: 08/26/2020 Date Data Arrived at EDR: 09/08/2020 Date Made Active in Reports: 12/01/2020

Number of Days to Update: 84

Source: Environmental Health Division Telephone: 805-654-2813

Last EDR Contact: 09/08/2020

Next Scheduled EDR Contact: 12/21/2020 Data Release Frequency: Quarterly

YOLO COUNTY:

UST YOLO: Underground Storage Tank Comprehensive Facility Report Underground storage tank sites located in Yolo county.

Date of Government Version: 06/23/2020 Date Data Arrived at EDR: 06/29/2020 Date Made Active in Reports: 09/15/2020

Number of Days to Update: 78

Source: Yolo County Department of Health

Telephone: 530-666-8646 Last EDR Contact: 10/07/2020

Next Scheduled EDR Contact: 01/11/2021 Data Release Frequency: Annually

YUBA COUNTY:

CUPA YUBA: CUPA Facility List

CUPA facility listing for Yuba County.

Date of Government Version: 08/06/2020 Date Data Arrived at EDR: 08/07/2020 Date Made Active in Reports: 10/26/2020

Number of Days to Update: 80

Source: Yuba County Environmental Health Department

Telephone: 530-749-7523 Last EDR Contact: 11/03/2020

Next Scheduled EDR Contact: 02/08/2021

Data Release Frequency: Varies

#### OTHER DATABASE(S)

Depending on the geographic area covered by this report, the data provided in these specialty databases may or may not be complete. For example, the existence of wetlands information data in a specific report does not mean that all wetlands in the area covered by the report are included. Moreover, the absence of any reported wetlands information does not necessarily mean that wetlands do not exist in the area covered by the report.

CT MANIFEST: Hazardous Waste Manifest Data

Facility and manifest data. Manifest is a document that lists and tracks hazardous waste from the generator through transporters to a tsd facility.

Date of Government Version: 08/10/2020 Date Data Arrived at EDR: 10/20/2020 Date Made Active in Reports: 11/02/2020

Number of Days to Update: 13

Source: Department of Energy & Environmental Protection

Telephone: 860-424-3375 Last EDR Contact: 11/09/2020

Next Scheduled EDR Contact: 02/22/2021 Data Release Frequency: No Update Planned

NJ MANIFEST: Manifest Information

Hazardous waste manifest information.

Date of Government Version: 12/31/2018 Date Data Arrived at EDR: 04/10/2019 Date Made Active in Reports: 05/16/2019

Number of Days to Update: 36

Source: Department of Environmental Protection

Telephone: N/A

Last EDR Contact: 10/09/2020

Next Scheduled EDR Contact: 01/18/2021 Data Release Frequency: Annually

NY MANIFEST: Facility and Manifest Data

Manifest is a document that lists and tracks hazardous waste from the generator through transporters to a TSD facility.

Date of Government Version: 01/01/2019 Date Data Arrived at EDR: 04/29/2020 Date Made Active in Reports: 07/10/2020

Number of Days to Update: 72

Source: Department of Environmental Conservation

Telephone: 518-402-8651 Last EDR Contact: 10/30/2020

Next Scheduled EDR Contact: 02/08/2021 Data Release Frequency: Quarterly

PA MANIFEST: Manifest Information

Hazardous waste manifest information.

Date of Government Version: 06/30/2018 Date Data Arrived at EDR: 07/19/2019 Date Made Active in Reports: 09/10/2019

Number of Days to Update: 53

Source: Department of Environmental Protection

Telephone: 717-783-8990 Last EDR Contact: 10/07/2020

Next Scheduled EDR Contact: 01/25/2021 Data Release Frequency: Annually

RI MANIFEST: Manifest information

Hazardous waste manifest information

Date of Government Version: 12/31/2018 Date Data Arrived at EDR: 10/02/2019 Date Made Active in Reports: 12/10/2019

Number of Days to Update: 69

Source: Department of Environmental Management

Telephone: 401-222-2797 Last EDR Contact: 11/11/2020

Next Scheduled EDR Contact: 03/01/2021 Data Release Frequency: Annually

WI MANIFEST: Manifest Information

Hazardous waste manifest information.

Date of Government Version: 05/31/2018 Date Data Arrived at EDR: 06/19/2019 Date Made Active in Reports: 09/03/2019

Number of Days to Update: 76

Source: Department of Natural Resources

Telephone: N/A

Last EDR Contact: 12/03/2020

Next Scheduled EDR Contact: 03/22/2021 Data Release Frequency: Annually

#### Oil/Gas Pipelines

Source: Endeavor Business Media

Petroleum Bundle (Crude Oil, Refined Products, Petrochemicals, Gas Liquids (LPG/NGL), and Specialty Gases (Miscellaneous)) N = Natural Gas Bundle (Natural Gas, Gas Liquids (LPG/NGL), and Specialty Gases (Miscellaneous)). This map includes information copyrighted by Endeavor Business Media. This information is provided on a best effort basis and Endeavor Business Media does not guarantee its accuracy nor warrant its fitness for any particular purpose. Such information has been reprinted with the permission of Endeavor Business Media.

#### Electric Power Transmission Line Data

Source: Endeavor Business Media

This map includes information copyrighted by Endeavor Business Media. This information is provided on a best effort basis and Endeavor Business Media does not guarantee its accuracy nor warrant its fitness for any particular purpose. Such information has been reprinted with the permission of Endeavor Business Media.

Sensitive Receptors: There are individuals deemed sensitive receptors due to their fragile immune systems and special sensitivity to environmental discharges. These sensitive receptors typically include the elderly, the sick, and children. While the location of all sensitive receptors cannot be determined, EDR indicates those buildings and facilities - schools, daycares, hospitals, medical centers, and nursing homes - where individuals who are sensitive receptors are likely to be located.

#### AHA Hospitals:

Source: American Hospital Association, Inc.

Telephone: 312-280-5991

The database includes a listing of hospitals based on the American Hospital Association's annual survey of hospitals.

Medical Centers: Provider of Services Listing

Source: Centers for Medicare & Medicaid Services

Telephone: 410-786-3000

A listing of hospitals with Medicare provider number, produced by Centers of Medicare & Medicaid Services,

a federal agency within the U.S. Department of Health and Human Services.

## **Nursing Homes**

Source: National Institutes of Health

Telephone: 301-594-6248

Information on Medicare and Medicaid certified nursing homes in the United States.

#### **Public Schools**

Source: National Center for Education Statistics

Telephone: 202-502-7300

The National Center for Education Statistics' primary database on elementary

and secondary public education in the United States. It is a comprehensive, annual, national statistical database of all public elementary and secondary schools and school districts, which contains data that are comparable across all states.

Private Schools

Source: National Center for Education Statistics

Telephone: 202-502-7300

The National Center for Education Statistics' primary database on private school locations in the United States.

Daycare Centers: Licensed Facilities Source: Department of Social Services

Telephone: 916-657-4041

Flood Zone Data: This data was obtained from the Federal Emergency Management Agency (FEMA). It depicts 100-year and 500-year flood zones as defined by FEMA. It includes the National Flood Hazard Layer (NFHL) which incorporates Flood Insurance Rate Map (FIRM) data and Q3 data from FEMA in areas not covered by NFHL.

Source: FEMA

Telephone: 877-336-2627

Date of Government Version: 2003, 2015

NWI: National Wetlands Inventory. This data, available in select counties across the country, was obtained by EDR in 2002, 2005 and 2010 from the U.S. Fish and Wildlife Service.

State Wetlands Data: Wetland Inventory
Source: Department of Fish and Wildlife

Telephone: 916-445-0411

Current USGS 7.5 Minute Topographic Map Source: U.S. Geological Survey

## STREET AND ADDRESS INFORMATION

© 2015 TomTom North America, Inc. All rights reserved. This material is proprietary and the subject of copyright protection and other intellectual property rights owned by or licensed to Tele Atlas North America, Inc. The use of this material is subject to the terms of a license agreement. You will be held liable for any unauthorized copying or disclosure of this material.

# **GEOCHECK®-PHYSICAL SETTING SOURCE ADDENDUM**

#### **TARGET PROPERTY ADDRESS**

LOTS#29 BURDEN, 30 HARRIS AND 31 BANSAL SOUTHWEST OF BAY AVENUE AND DAY STREET MORENO VALLEY, CA 92553

### **TARGET PROPERTY COORDINATES**

Latitude (North): 33.919664 - 33° 55' 10.79" Longitude (West): 117.280012 - 117° 16' 48.04"

Universal Tranverse Mercator: Zone 11 UTM X (Meters): 474116.6 UTM Y (Meters): 3753089.8

Elevation: 1552 ft. above sea level

### **USGS TOPOGRAPHIC MAP**

Target Property Map: 5641312 RIVERSIDE EAST, CA

Version Date: 2012

EDR's GeoCheck Physical Setting Source Addendum is provided to assist the environmental professional in forming an opinion about the impact of potential contaminant migration.

Assessment of the impact of contaminant migration generally has two principle investigative components:

- 1. Groundwater flow direction, and
- 2. Groundwater flow velocity.

Groundwater flow direction may be impacted by surface topography, hydrology, hydrogeology, characteristics of the soil, and nearby wells. Groundwater flow velocity is generally impacted by the nature of the geologic strata.

## **GROUNDWATER FLOW DIRECTION INFORMATION**

Groundwater flow direction for a particular site is best determined by a qualified environmental professional using site-specific well data. If such data is not reasonably ascertainable, it may be necessary to rely on other sources of information, such as surface topographic information, hydrologic information, hydrogeologic data collected on nearby properties, and regional groundwater flow information (from deep aquifers).

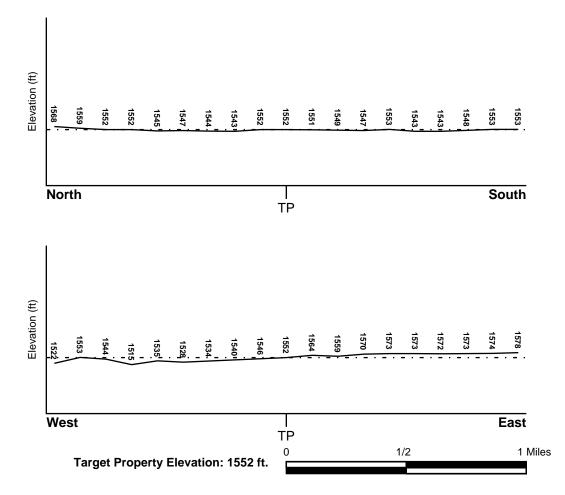
### **TOPOGRAPHIC INFORMATION**

Surface topography may be indicative of the direction of surficial groundwater flow. This information can be used to assist the environmental professional in forming an opinion about the impact of nearby contaminated properties or, should contamination exist on the target property, what downgradient sites might be impacted.

#### TARGET PROPERTY TOPOGRAPHY

General Topographic Gradient: General WNW

#### **SURROUNDING TOPOGRAPHY: ELEVATION PROFILES**



Source: Topography has been determined from the USGS 7.5' Digital Elevation Model and should be evaluated on a relative (not an absolute) basis. Relative elevation information between sites of close proximity should be field verified.

### HYDROLOGIC INFORMATION

Surface water can act as a hydrologic barrier to groundwater flow. Such hydrologic information can be used to assist the environmental professional in forming an opinion about the impact of nearby contaminated properties or, should contamination exist on the target property, what downgradient sites might be impacted.

Refer to the Physical Setting Source Map following this summary for hydrologic information (major waterways and bodies of water).

#### **FEMA FLOOD ZONE**

Flood Plain Panel at Target Property FEMA Source Type

06065C0745G FEMA FIRM Flood data

Additional Panels in search area: FEMA Source Type

Not Reported

NATIONAL WETLAND INVENTORY

NWI Quad at Target Property Data Coverage

NOT AVAILABLE YES - refer to the Overview Map and Detail Map

### HYDROGEOLOGIC INFORMATION

Hydrogeologic information obtained by installation of wells on a specific site can often be an indicator of groundwater flow direction in the immediate area. Such hydrogeologic information can be used to assist the environmental professional in forming an opinion about the impact of nearby contaminated properties or, should contamination exist on the target property, what downgradient sites might be impacted.

### Site-Specific Hydrogeological Data\*:

Search Radius: 1.25 miles Status: Not found

### **AQUIFLOW®**

Search Radius: 1.000 Mile.

EDR has developed the AQUIFLOW Information System to provide data on the general direction of groundwater flow at specific points. EDR has reviewed reports submitted by environmental professionals to regulatory authorities at select sites and has extracted the date of the report, groundwater flow direction as determined hydrogeologically, and the depth to water table.

	LOCATION	GENERAL DIRECTION
MAP ID	FROM TP	GROUNDWATER FLOW
1	1/8 - 1/4 Mile SSW	SE
49	1/2 - 1 Mile WNW	W-SW
51	1/2 - 1 Mile NE	Not Reported
1G	1/2 - 1 Mile NE	Not Reported
2G	1/2 - 1 Mile WNW	W-SW
3G	1/8 - 1/4 Mile SSW	SE

For additional site information, refer to Physical Setting Source Map Findings.

## **GROUNDWATER FLOW VELOCITY INFORMATION**

Groundwater flow velocity information for a particular site is best determined by a qualified environmental professional using site specific geologic and soil strata data. If such data are not reasonably ascertainable, it may be necessary to rely on other sources of information, including geologic age identification, rock stratigraphic unit and soil characteristics data collected on nearby properties and regional soil information. In general, contaminant plumes move more quickly through sandy-gravelly types of soils than silty-clayey types of soils.

## GEOLOGIC INFORMATION IN GENERAL AREA OF TARGET PROPERTY

Geologic information can be used by the environmental professional in forming an opinion about the relative speed at which contaminant migration may be occurring.

#### **ROCK STRATIGRAPHIC UNIT**

#### **GEOLOGIC AGE IDENTIFICATION**

Era: Mesozoic Category: Plutonic and Intrusive Rocks

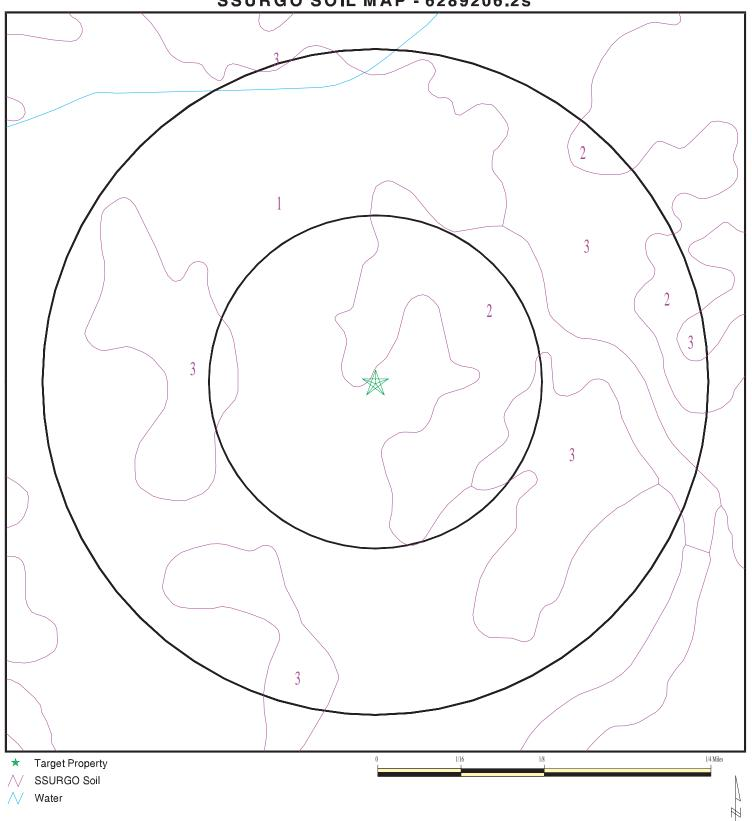
System: Cretaceous

Series: Cretaceous granitic rocks

Code: Kg (decoded above as Era, System & Series)

Geologic Age and Rock Stratigraphic Unit Source: P.G. Schruben, R.E. Arndt and W.J. Bawiec, Geology of the Conterminous U.S. at 1:2,500,000 Scale - a digital representation of the 1974 P.B. King and H.M. Beikman Map, USGS Digital Data Series DDS - 11 (1994).

# **SSURGO SOIL MAP - 6289206.2s**



SITE NAME: Lots#29 Burden, 30 Harris and 31 Bansal ADDRESS: Southwest of Bay Avenue and Day Street Moreno Valley CA 92553 LAT/LONG: 33.919664 / 117.280012

CLIENT: V3 Companies of IL, LTD CONTACT: Ana Apostolopoulos

INQUIRY#: 6289206.2s

DATE: December 04, 2020 8:40 am

## DOMINANT SOIL COMPOSITION IN GENERAL AREA OF TARGET PROPERTY

The U.S. Department of Agriculture's (USDA) Soil Conservation Service (SCS) leads the National Cooperative Soil Survey (NCSS) and is responsible for collecting, storing, maintaining and distributing soil survey information for privately owned lands in the United States. A soil map in a soil survey is a representation of soil patterns in a landscape. The following information is based on Soil Conservation Service SSURGO data.

Soil Map ID: 1

Soil Component Name: MONSERATE

Soil Surface Texture: sandy loam

Hydrologic Group: Class C - Slow infiltration rates. Soils with layers impeding downward

movement of water, or soils with moderately fine or fine textures.

Soil Drainage Class: Well drained

Hydric Status: Not hydric

Corrosion Potential - Uncoated Steel: Low

Depth to Bedrock Min: > 0 inches

Depth to Watertable Min: > 0 inches

Soil Layer Information							
	Boundary			Classification		Saturated hydraulic	
Layer	Upper	Lower	Soil Texture Class	AASHTO Group	Unified Soil	conductivity micro m/sec	Soil Reaction (pH)
1	0 inches	9 inches	sandy loam	Silt-Clay Materials (more than 35 pct. passing No. 200), Silty Soils.	COARSE-GRAINED SOILS, Sands, Sands with fines, Silty Sand.	Max: 14 Min: 4	Max: 8.4 Min: 6.6
2	9 inches	27 inches	sandy clay loam	Silt-Clay Materials (more than 35 pct. passing No. 200), Silty Soils.	COARSE-GRAINED SOILS, Sands, Sands with fines, Silty Sand.	Max: 14 Min: 4	Max: 8.4 Min: 6.6
3	27 inches	44 inches	indurated	Silt-Clay Materials (more than 35 pct. passing No. 200), Silty Soils.	COARSE-GRAINED SOILS, Sands, Sands with fines, Silty Sand.	Max: 14 Min: 4	Max: 8.4 Min: 6.6
4	44 inches	57 inches	cemented	Silt-Clay Materials (more than 35 pct. passing No. 200), Silty Soils.	COARSE-GRAINED SOILS, Sands, Sands with fines, Silty Sand.	Max: 14 Min: 4	Max: 8.4 Min: 6.6

	Soil Layer Information						
	Bou	ndary	Classification			Saturated hydraulic	
Layer	Upper	Lower	Soil Texture Class	AASHTO Group	Unified Soil	l *	
5	57 inches	70 inches	loamy coarse sand	Silt-Clay Materials (more than 35 pct. passing No. 200), Silty Soils.	COARSE-GRAINED SOILS, Sands, Sands with fines, Silty Sand.	Max: 14 Min: 4	Max: 8.4 Min: 6.6

Soil Map ID: 2

Soil Component Name: MONSERATE

Soil Surface Texture: sandy loam

Hydrologic Group: Class C - Slow infiltration rates. Soils with layers impeding downward

movement of water, or soils with moderately fine or fine textures.

Soil Drainage Class: Well drained

Hydric Status: Not hydric

Corrosion Potential - Uncoated Steel: Low

Depth to Bedrock Min: > 0 inches

Depth to Watertable Min: > 0 inches

			Soil Layer	Information			
	Воц	ındary		Classi	fication	Saturated hydraulic	
Layer	Upper	Upper Lower Soil Textu		AASHTO Group	Unified Soil	conductivity micro m/sec	Oon Roadiion
1	0 inches	9 inches	sandy loam	Silt-Clay Materials (more than 35 pct. passing No. 200), Silty Soils.	COARSE-GRAINED SOILS, Sands, Sands with fines, Silty Sand.	Max: 14 Min: 4	Max: 8.4 Min: 6.6
2	9 inches	27 inches	sandy clay loam	Silt-Clay Materials (more than 35 pct. passing No. 200), Silty Soils.	COARSE-GRAINED SOILS, Sands, Sands with fines, Silty Sand.	Max: 14 Min: 4	Max: 8.4 Min: 6.6

Soil Layer Information							
Boundary		ındary		Classification		Saturated hydraulic	
Layer	Upper	Lower	Soil Texture Class	AASHTO Group	Unified Soil	conductivity micro m/sec	Soil Reaction (pH)
3	27 inches	44 inches	indurated	Silt-Clay Materials (more than 35 pct. passing No. 200), Silty Soils.	COARSE-GRAINED SOILS, Sands, Sands with fines, Silty Sand.	Max: 14 Min: 4	Max: 8.4 Min: 6.6
4	44 inches	57 inches	cemented	Silt-Clay Materials (more than 35 pct. passing No. 200), Silty Soils.	COARSE-GRAINED SOILS, Sands, Sands with fines, Silty Sand.	Max: 14 Min: 4	Max: 8.4 Min: 6.6
5	57 inches	70 inches	loamy coarse sand	Silt-Clay Materials (more than 35 pct. passing No. 200), Silty Soils.	COARSE-GRAINED SOILS, Sands, Sands with fines, Silty Sand.	Max: 14 Min: 4	Max: 8.4 Min: 6.6

# Soil Map ID: 3

Soil Component Name: MONSERATE

Soil Surface Texture: sandy loam

Hydrologic Group: Class C - Slow infiltration rates. Soils with layers impeding downward

movement of water, or soils with moderately fine or fine textures.

Soil Drainage Class: Well drained

Hydric Status: Not hydric

Corrosion Potential - Uncoated Steel: Low

Depth to Bedrock Min: > 0 inches

Depth to Watertable Min: > 0 inches

			Soil Layer	Information			
	Boundary			Classification		Saturated hydraulic	
Layer	Upper	Lower	Soil Texture Class	AASHTO Group	Unified Soil	conductivity micro m/sec	Soil Reaction (pH)
1	0 inches	9 inches	sandy loam	Silt-Clay Materials (more than 35 pct. passing No. 200), Silty Soils.	COARSE-GRAINED SOILS, Sands, Sands with fines, Silty Sand.	Max: 14 Min: 4	Max: 8.4 Min: 6.6
2	9 inches	27 inches	sandy clay loam	Silt-Clay Materials (more than 35 pct. passing No. 200), Silty Soils.	COARSE-GRAINED SOILS, Sands, Sands with fines, Silty Sand.	Max: 14 Min: 4	Max: 8.4 Min: 6.6
3	27 inches	44 inches	indurated	Silt-Clay Materials (more than 35 pct. passing No. 200), Silty Soils.	COARSE-GRAINED SOILS, Sands, Sands with fines, Silty Sand.	Max: 14 Min: 4	Max: 8.4 Min: 6.6
4	44 inches	57 inches	cemented	Silt-Clay Materials (more than 35 pct. passing No. 200), Silty Soils.	COARSE-GRAINED SOILS, Sands, Sands with fines, Silty Sand.	Max: 14 Min: 4	Max: 8.4 Min: 6.6
5	57 inches	70 inches	loamy coarse sand	Silt-Clay Materials (more than 35 pct. passing No. 200), Silty Soils.	COARSE-GRAINED SOILS, Sands, Sands with fines, Silty Sand.	Max: 14 Min: 4	Max: 8.4 Min: 6.6

# **LOCAL / REGIONAL WATER AGENCY RECORDS**

EDR Local/Regional Water Agency records provide water well information to assist the environmental professional in assessing sources that may impact ground water flow direction, and in forming an opinion about the impact of contaminant migration on nearby drinking water wells.

# WELL SEARCH DISTANCE INFORMATION

DATABASE SEARCH DISTANCE (miles)

Federal USGS 1.000

Federal FRDS PWS Nearest PWS within 1 mile

State Database 1.000

# FEDERAL USGS WELL INFORMATION

 C34
 USGS40000139090
 1/2 - 1 Mile NNW

 D38
 USGS40000139094
 1/2 - 1 Mile North

### FEDERAL FRDS PUBLIC WATER SUPPLY SYSTEM INFORMATION

MAP ID WELL ID LOCATION FROM TP

No PWS System Found

Note: PWS System location is not always the same as well location.

## STATE DATABASE WELL INFORMATION

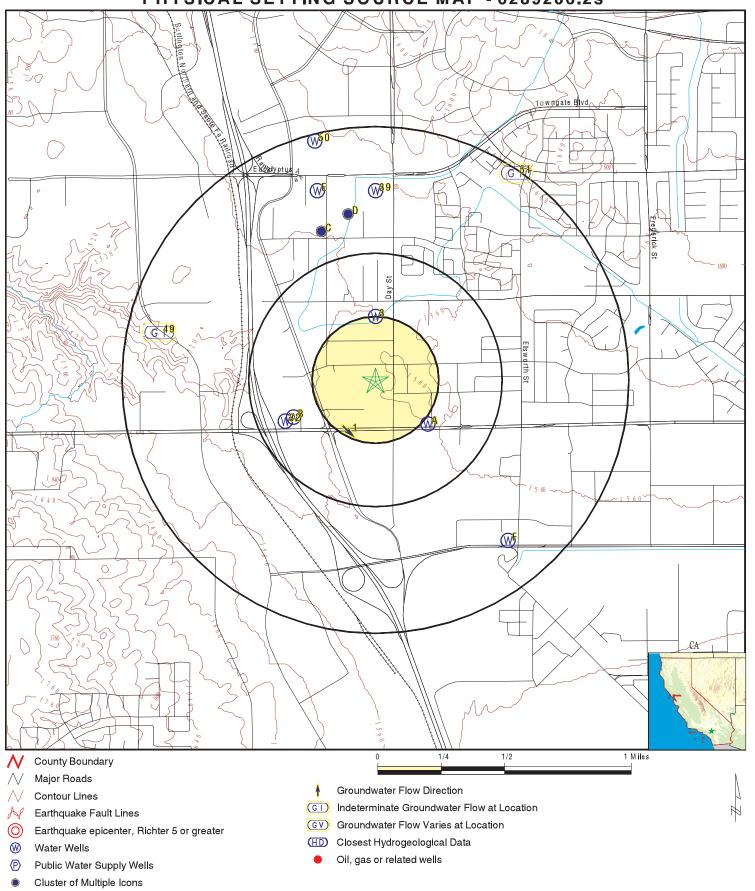
MAP ID	WELL ID	LOCATION FROM TP
A2 3	CAEDF0000105767 CADWR0000037696	1/8 - 1/4 Mile SE 1/4 - 1/2 Mile North
A4 A5	CAEDF0000127643 CAEDF0000119582	1/4 - 1/2 Mile SE 1/4 - 1/2 Mile SE
A6	CAEDF0000075718	1/4 - 1/2 Mile SE
A7	CAEDF0000104166	1/4 - 1/2 Mile SE
A8	CAEDF0000088242	1/4 - 1/2 Mile SE
A9	CAEDF0000048248	1/4 - 1/2 Mile SE
A10	CAEDF0000040174	1/4 - 1/2 Mile SE
A11	CAEDF0000071960	1/4 - 1/2 Mile SE
A12	CAEDF0000116832	1/4 - 1/2 Mile SE
A13	CAEDF0000118836	1/4 - 1/2 Mile SE
A14	CAEDF0000124073	1/4 - 1/2 Mile SE
A15	CAEDF0000014861	1/4 - 1/2 Mile SE
B16	CAEDF0000114129	1/4 - 1/2 Mile WSW
B17	CAEDF0000091956	1/4 - 1/2 Mile WSW
B18	CAEDF0000120174	1/4 - 1/2 Mile WSW
B19	CAEDF0000107015	1/4 - 1/2 Mile WSW
B20	CAEDF0000069229	1/4 - 1/2 Mile WSW
B21	CAEDF0000018194	1/4 - 1/2 Mile WSW
B22	CAEDF0000131245	1/4 - 1/2 Mile WSW
B23	CAEDF0000107310	1/4 - 1/2 Mile WSW
B24	CAEDF0000048531	1/4 - 1/2 Mile WSW
B25	CAEDF0000054543	1/4 - 1/2 Mile WSW
B26	CAEDF0000086771	1/4 - 1/2 Mile WSW
B27	CAEDF0000088652	1/4 - 1/2 Mile WSW
B28	CAEDF0000099904	1/4 - 1/2 Mile WSW
B29	CAEDF0000123250	1/4 - 1/2 Mile WSW
B30	CAEDF0000042187	1/4 - 1/2 Mile WSW
B31	CAEDF0000031239	1/4 - 1/2 Mile WSW
32	CAEDF0000010442	1/4 - 1/2 Mile WSW
C33 D35	CADDW000008412	1/2 - 1 Mile NNW 1/2 - 1 Mile North
	CADDW000010297 CAUSGSN00005826	1/2 - 1 Mile North
D36 D37	CAUSGSN00005826 CAUSGS000002916	1/2 - 1 Mile North
וגע	CAUSGS000002916	1/∠ - 1 Wille North

# **GEOCHECK<sup>®</sup> - PHYSICAL SETTING SOURCE SUMMARY**

# STATE DATABASE WELL INFORMATION

MAP ID	WELL ID	LOCATION FROM TP
39	CADWR0000033081	1/2 - 1 Mile North
E40	CADWR000003192	1/2 - 1 Mile NNW
E41	CADWR0000019075	1/2 - 1 Mile NNW
F42	CAEDF0000089930	1/2 - 1 Mile SE
F43	CAEDF0000126335	1/2 - 1 Mile SE
F44	CAEDF0000065931	1/2 - 1 Mile SE
F45	CAEDF0000126926	1/2 - 1 Mile SE
F46	CAEDF0000125780	1/2 - 1 Mile SE
F47	CAEDF0000035647	1/2 - 1 Mile SE
F48	CAEDF0000074121	1/2 - 1 Mile SE
50	3522	1/2 - 1 Mile NNW

# PHYSICAL SETTING SOURCE MAP - 6289206.2s



SITE NAME: Lots#29 Burden, 30 Harris and 31 Bansal ADDRESS: Southwest of Bay Avenue and Day Street

Moreno Valley CA 92553 LAT/LONG: 33.919664 / 117.280012 CLIENT: V3 Companies of IL, LTD CONTACT: Ana Apostolopoulos

INQUIRY#: 6289206.2s

DATE: December 04, 2020 8:40 am

Map ID Direction Distance

EDR ID Number Elevation Database

SSW 1/8 - 1/4 Mile Lower

083300088T Site ID: Groundwater Flow: SE

Shallow Water Depth: 58.84 Deep Water Depth: 59.44

Average Water Depth: Not Reported 03/30/1990 Date:

**CA WELLS** CAEDF0000105767

1/8 - 1/4 Mile Higher

> Well ID: T0606599142-MW-13 Well Type: MONITORING Source: **EDF** Other Name: MW-13

**GAMA PFAS Testing:** Not Reported

Groundwater Quality Data: https://gamagroundwater.waterboards.ca.gov/gama/gamamap/public/GamaDataDisplay.asp?dataset=EDF&samp\_

date=&global\_id=T0606599142&assigned\_name=MW-13&store\_num=

GeoTracker Data: https://geotracker.waterboards.ca.gov/profile\_report.asp?cmd=MWEDFResults&global\_id=T0606599142&assi

gned\_name=MW-13

North 1/4 - 1/2 Mile

**CA WELLS** CADWR0000037696

**AQUIFLOW** 

66409

Lower

Well ID: 03S04W10J001S Well Type: UNK

Department of Water Resources Source:

Other Name: 03S04W10J001S GAMA PFAS Testing: Not Reported

Groundwater Quality Data: https://gamagroundwater.waterboards.ca.gov/gama/gamamap/public/GamaDataDisplay.asp?dataset=DWR&samp\_

date=&global\_id=&assigned\_name=03S04W10J001S&store\_num=

GeoTracker Data: Not Reported

SE

**CA WELLS** CAEDF0000127643

1/4 - 1/2 Mile Higher

> Well ID: T0606599142-MW-10 Well Type: MONITORING **EDF** Other Name: MW-10 Source:

GAMA PFAS Testing: Not Reported

Groundwater Quality Data: https://gamagroundwater.waterboards.ca.gov/gama/gamamap/public/GamaDataDisplay.asp?dataset=EDF&samp\_

date=&global\_id=T0606599142&assigned\_name=MW-10&store\_num=

https://geotracker.waterboards.ca.gov/profile\_report.asp?cmd=MWEDFResults&global\_id=T0606599142&assi GeoTracker Data:

gned\_name=MW-10

A5 SE

**CA WELLS** CAEDF0000119582

1/4 - 1/2 Mile Higher

> T0606599142-MW-9 Well Type: MONITORING Well ID: Source: **EDF** Other Name: MW-9

> > TC6289206.2s Page A-13

GAMA PFAS Testing: Not Reported

https://gamagroundwater.waterboards.ca.gov/gama/gamamap/public/GamaDataDisplay.asp?dataset=EDF&samp\_ Groundwater Quality Data:

date=&global\_id=T0606599142&assigned\_name=MW-9&store\_num=

https://geotracker.waterboards.ca.gov/profile\_report.asp?cmd=MWEDFResults&global\_id=T0606599142&assi GeoTracker Data:

gned\_name=MW-9

A6 SE

**CA WELLS** CAEDF0000075718 1/4 - 1/2 Mile

Higher

Well ID: T0606599142-MW-7 Well Type: MONITORING

Source: **EDF** Other Name: MW-7

GAMA PFAS Testing: Not Reported Groundwater Quality Data: https://gamagroundwater.waterboards.ca.gov/gama/gamamap/public/GamaDataDisplay.asp?dataset=EDF&samp\_

date=&global\_id=T0606599142&assigned\_name=MW-7&store\_num=

https://geotracker.waterboards.ca.gov/profile\_report.asp?cmd=MWEDFResults&global\_id=T0606599142&assi GeoTracker Data:

gned name=MW-7

SE - 1/2 Mile Higher

> Well ID: T0606599142-MW-4 Well Type: MONITORING

Source: **EDF** Other Name: MW-4

**GAMA PFAS Testing:** Not Reported

Groundwater Quality Data: https://gamagroundwater.waterboards.ca.gov/gama/gamamap/public/GamaDataDisplay.asp?dataset=EDF&samp\_

date=&global\_id=T0606599142&assigned\_name=MW-4&store\_num=

https://geotracker.waterboards.ca.gov/profile\_report.asp?cmd=MWEDFResults&global\_id=T0606599142&assi GeoTracker Data:

gned name=MW-4

SE **CA WELLS** CAEDF0000088242

1/4 - 1/2 Mile Higher

> **MONITORING** Well ID: T0606599142-MW-12 Well Type: **EDF** Other Name: MW-12 Source:

GAMA PFAS Testing: Not Reported

Groundwater Quality Data: https://gamagroundwater.waterboards.ca.gov/gama/gamamap/public/GamaDataDisplay.asp?dataset=EDF&samp\_

date=&global\_id=T0606599142&assigned\_name=MW-12&store\_num=

GeoTracker Data: https://geotracker.waterboards.ca.gov/profile\_report.asp?cmd=MWEDFResults&global\_id=T0606599142&assi

gned\_name=MW-12

T0606599142-MW-11

1/4 - 1/2 Mile Higher

Groundwater Quality Data:

Well ID:

**CA WELLS** CAEDF0000048248

Source: **EDF** 

Other Name: MW-11 **GAMA PFAS Testing:** Not Reported

https://gamagroundwater.waterboards.ca.gov/gama/gamamap/public/GamaDataDisplay.asp?dataset=EDF&samp\_ date=&global\_id=T0606599142&assigned\_name=MW-11&store\_num=

Well Type:

MONITORING

CAEDF0000104166

**CA WELLS** 

GeoTracker Data: https://geotracker.waterboards.ca.gov/profile\_report.asp?cmd=MWEDFResults&global\_id=T0606599142&assi

gned\_name=MW-11

A10

SE CA WELLS CAEDF000040174

1/4 - 1/2 Mile Higher

Well ID: T0606599142-MW-1 Well Type: MONITORING

Source: EDF Other Name: MW-1

GAMA PFAS Testing: Not Reported

Groundwater Quality Data: https://gamagroundwater.waterboards.ca.gov/gama/gamamap/public/GamaDataDisplay.asp?dataset=EDF&samp\_

date=&global\_id=T0606599142&assigned\_name=MW-1&store\_num=

GeoTracker Data: https://geotracker.waterboards.ca.gov/profile\_report.asp?cmd=MWEDFResults&global\_id=T0606599142&assi

gned\_name=MW-1

A11 SE 1/4 - 1/2 Mile Higher

E CA WELLS CAEDF0000071960 4 - 1/2 Mile

 Well ID:
 T0606599142-MW-5
 Well Type:
 MONITORING

 Source:
 EDF
 Other Name:
 MW-5

GAMA PFAS Testing: Not Reported

Groundwater Quality Data: https://gamagroundwater.waterboards.ca.gov/gama/gamamap/public/GamaDataDisplay.asp?dataset=EDF&samp\_

date=&global\_id=T0606599142&assigned\_name=MW-5&store\_num=

 $GeoTracker\ Data: \\ https://geotracker.waterboards.ca.gov/profile\_report.asp?cmd=MWEDFResults\&global\_id=T0606599142\&assings and the substitution of the substitution$ 

gned\_name=MW-5

A12

SE CA WELLS CAEDF0000116832

1/4 - 1/2 Mile Higher

Well ID: T0606599142-MW-3 Well Type: MONITORING

Source: EDF Other Name: MW-3

GAMA PFAS Testing: Not Reported

Groundwater Quality Data: https://gamagroundwater.waterboards.ca.gov/gama/gamamap/public/GamaDataDisplay.asp?dataset=EDF&samp\_

date=&global\_id=T0606599142&assigned\_name=MW-3&store\_num=

GeoTracker Data: https://geotracker.waterboards.ca.gov/profile\_report.asp?cmd=MWEDFResults&global\_id=T0606599142&assi

gned\_name=MW-3

A13 SE 1/4 - 1/2 Mile

1/4 - 1/2 Mile

Higher

Well ID: T0606599142-MW-2 Well Type: MONITORING

Source: EDF Other Name: MW-2

GAMA PFAS Testing: Not Reported

Groundwater Quality Data: https://gamagroundwater.waterboards.ca.gov/gama/gamamap/public/GamaDataDisplay.asp?dataset=EDF&samp\_

date=&global\_id=T0606599142&assigned\_name=MW-2&store\_num=

GeoTracker Data: https://geotracker.waterboards.ca.gov/profile\_report.asp?cmd=MWEDFResults&global\_id=T0606599142&assi

gned\_name=MW-2

**CA WELLS** 

CAEDF0000118836

Map ID Direction Distance

EDR ID Number Elevation Database

A14 SE

1/4 - 1/2 Mile Higher

**CA WELLS** CAEDF0000124073

Well ID: **EDF** Source:

T0606599142-MW-6 Well Type: MONITORING MW-6

Other Name:

**GAMA PFAS Testing:** Not Reported

Groundwater Quality Data: https://gamagroundwater.waterboards.ca.gov/gama/gamamap/public/GamaDataDisplay.asp?dataset=EDF&samp\_

date=&global\_id=T0606599142&assigned\_name=MW-6&store\_num=

GeoTracker Data: https://geotracker.waterboards.ca.gov/profile\_report.asp?cmd=MWEDFResults&global\_id=T0606599142&assi

gned\_name=MW-6

A15

**CA WELLS** CAEDF0000014861 SE

1/4 - 1/2 Mile Higher

> Well ID: T0606599142-MW-8 Well Type: MONITORING Source: **EDF** Other Name: MW-8

**GAMA PFAS Testing:** Not Reported

Groundwater Quality Data: https://gamagroundwater.waterboards.ca.gov/gama/gamamap/public/GamaDataDisplay.asp?dataset=EDF&samp\_

date=&global\_id=T0606599142&assigned\_name=MW-8&store\_num=

https://geotracker.waterboards.ca.gov/profile\_report.asp?cmd=MWEDFResults&global\_id=T0606599142&assi GeoTracker Data:

gned\_name=MW-8

**B16** WSW 1/4 - 1/2 Mile Lower

Lower

**CA WELLS** 

CAEDF0000114129

**MONITORING** Well ID: T0606500497-MW-14 Well Type: **EDF** Other Name: MW-14 Source:

**GAMA PFAS Testing:** Not Reported

Groundwater Quality Data: https://gamagroundwater.waterboards.ca.gov/gama/gamamap/public/GamaDataDisplay.asp?dataset=EDF&samp\_ date=&global\_id=T0606500497&assigned\_name=MW-14&store\_num=

GeoTracker Data: https://geotracker.waterboards.ca.gov/profile\_report.asp?cmd=MWEDFResults&global\_id=T0606500497&assi

gned\_name=MW-14

**B17** CAEDF0000091956 **WSW CA WELLS** 1/4 - 1/2 Mile

Well Type: Well ID: T0606500497-PZ-1 **MONITORING EDF** Other Name: PZ-1 Source:

GAMA PFAS Testing:

Groundwater Quality Data: https://gamagroundwater.waterboards.ca.gov/gama/gamamap/public/GamaDataDisplay.asp?dataset=EDF&samp\_

date=&global\_id=T0606500497&assigned\_name=PZ-1&store\_num=

GeoTracker Data: https://geotracker.waterboards.ca.gov/profile\_report.asp?cmd=MWEDFResults&global\_id=T0606500497&assi

gned\_name=PZ-1

Map ID Direction Distance

Elevation Database EDR ID Number

B18 WSW 1/4 - 1/2 Mile

1/4 - 1/2 Mile Lower

 Well ID:
 T0606500497-MW-13
 Well Type:
 MONITORING

 Source:
 EDF
 Other Name:
 MW-13

GAMA PFAS Testing: Not Reported

Groundwater Quality Data: https://gamagroundwater.waterboards.ca.gov/gama/gamamap/public/GamaDataDisplay.asp?dataset=EDF&samp\_

date=&global\_id=T0606500497&assigned\_name=MW-13&store\_num=

GeoTracker Data: https://geotracker.waterboards.ca.gov/profile\_report.asp?cmd=MWEDFResults&global\_id=T0606500497&assi

gned\_name=MW-13

B19 WSW 1/4 - 1/2 Mile

CA WELLS CAEDF0000107015

Lower

 Well ID:
 T0606500497-MW-1
 Well Type:
 MONITORING

 Source:
 EDF
 Other Name:
 MW-1

GAMA PFAS Testing: Not Reported

Groundwater Quality Data: https://gamagroundwater.waterboards.ca.gov/gama/gamamap/public/GamaDataDisplay.asp?dataset=EDF&samp\_

date=&global\_id=T0606500497&assigned\_name=MW-1&store\_num=

GeoTracker Data: https://geotracker.waterboards.ca.gov/profile\_report.asp?cmd=MWEDFResults&global\_id=T0606500497&assi

gned\_name=MW-1

B20 WSW 1/4 - 1/2 Mile Lower

CA WELLS CAEDF0000069229

**MONITORING** 

 Well ID:
 T0606500497-MW-11
 Well Type:

 Source:
 EDF
 Other Name

EDF Other Name: MW-11
Not Reported

GAMA PFAS Testing: Not Report Groundwater Quality Data: https://gar

 $https://gamagroundwater.waterboards.ca.gov/gama/gamamap/public/GamaDataDisplay.asp?dataset=EDF\&samp\_table.gamaDataDisplay.asp?dataset=EDF\&samp\_table.gamaDataDisplay.asp?dataset=EDF\&samp\_table.gamaDataDisplay.asp?dataset=EDF\&samp\_table.gamaDataDisplay.asp?dataset=EDF\&samp\_table.gamaDataDisplay.asp?dataset=EDF\&samp\_table.gamaDataDisplay.asp?dataset=EDF\&samp\_table.gamaDataDisplay.asp?dataset=EDF\&samp\_table.gamaDataDisplay.asp?dataset=EDF\&samp\_table.gamaDataDisplay.asp?dataset=EDF\&samp\_table.gamaDataDisplay.asp?dataset=EDF\&samp\_table.gamaDataDisplay.asp?dataset=EDF\&samp\_table.gamaDataDisplay.asp?dataset=EDF\&samp\_table.gamaDataDisplay.asp?dataset=EDF\&samp\_table.gamaDataDisplay.asp?dataset=EDF\&samp\_table.gamaDataDisplay.asp?dataset=EDF\&samp\_table.gamaDataDisplay.asp?dataset=EDF\&samp\_table.gamaDataDisplay.asp.gamaDataDi$ 

date=&global\_id=T0606500497&assigned\_name=MW-11&store\_num=

GeoTracker Data: https://geotracker.waterboards.ca.gov/profile\_report.asp?cmd=MWEDFResults&global\_id=T0606500497&assi

gned\_name=MW-11

B21 WSW 1/4 - 1/2 Mile Lower

CA WELLS CAEDF0000018194

 Well ID:
 T0606500497-OS-3
 Well Type:
 MONITORING

 Source:
 EDF
 Other Name:
 OS-3

GAMA PFAS Testing: Not Reported

Groundwater Quality Data: https://gamagroundwater.waterboards.ca.gov/gama/gamamap/public/GamaDataDisplay.asp?dataset=EDF&samp\_

date=&global\_id=T0606500497&assigned\_name=OS-3&store\_num=

GeoTracker Data: https://geotracker.waterboards.ca.gov/profile\_report.asp?cmd=MWEDFResults&global\_id=T0606500497&assi

gned\_name=OS-3

Map ID Direction Distance

Elevation Database EDR ID Number

B22 WSW 1/4 - 1/2 Mile

1/4 - 1/2 Mile Lower

Well ID: T0606500497-MW-2 Well Type: MONITORING

Source: EDF Other Name: MW-2

GAMA PFAS Testing: Not Reported

Groundwater Quality Data: https://gamagroundwater.waterboards.ca.gov/gama/gamamap/public/GamaDataDisplay.asp?dataset=EDF&samp\_

date=&global\_id=T0606500497&assigned\_name=MW-2&store\_num=

GeoTracker Data: https://geotracker.waterboards.ca.gov/profile\_report.asp?cmd=MWEDFResults&global\_id=T0606500497&assi

gned\_name=MW-2

B23 WSW 1/4 - 1/2 Mile

CA WELLS CAEDF0000107310

Lower

Well ID: T0606500497-OS-4 Well Type: MONITORING

Source: EDF Other Name: OS-4

GAMA PFAS Testing: Not Reported

Groundwater Quality Data: https://gamagroundwater.waterboards.ca.gov/gama/gamamap/public/GamaDataDisplay.asp?dataset=EDF&samp\_

date=&global\_id=T0606500497&assigned\_name=OS-4&store\_num=

GeoTracker Data: https://geotracker.waterboards.ca.gov/profile\_report.asp?cmd=MWEDFResults&global\_id=T0606500497&assi

gned\_name=OS-4

B24 WSW 1/4 - 1/2 Mile Lower

Well ID:

CA WELLS CAEDF0000048531

Source: E
GAMA PFAS Testing: N

T0606500497-MW-12 Well Type: MONITORING EDF Other Name: MW-12 Not Reported

Groundwater Quality Data:

 $https://gamagroundwater.waterboards.ca.gov/gama/gamamap/public/GamaDataDisplay.asp?dataset=EDF\&samp\_table.gamaDataDisplay.asp?dataset=EDF\&samp\_table.gamaDataDisplay.asp?dataset=EDF\&samp\_table.gamaDataDisplay.asp?dataset=EDF\&samp\_table.gamaDataDisplay.asp?dataset=EDF\&samp\_table.gamaDataDisplay.asp?dataset=EDF\&samp\_table.gamaDataDisplay.asp?dataset=EDF\&samp\_table.gamaDataDisplay.asp?dataset=EDF\&samp\_table.gamaDataDisplay.asp?dataset=EDF\&samp\_table.gamaDataDisplay.asp?dataset=EDF\&samp\_table.gamaDataDisplay.asp?dataset=EDF\&samp\_table.gamaDataDisplay.asp?dataset=EDF\&samp\_table.gamaDataDisplay.asp?dataset=EDF\&samp\_table.gamaDataDisplay.asp?dataset=EDF\&samp\_table.gamaDataDisplay.asp?dataset=EDF\&samp\_table.gamaDataDisplay.asp?dataset=EDF\&samp\_table.gamaDataDisplay.asp?dataset=EDF\&samp\_table.gamaDataDisplay.asp.gamaDataDi$ 

date=&global\_id=T0606500497&assigned\_name=MW-12&store\_num=

GeoTracker Data: https://geotracker.waterboards.ca.gov/profile\_report.asp?cmd=MWEDFResults&global\_id=T0606500497&assi

gned\_name=MW-12

B25 WSW 1/4 - 1/2 Mile Lower

CA WELLS CAEDF0000054543

 Well ID:
 T0606500497-OS-6
 Well Type:
 MONITORING

 Source:
 EDF
 Other Name:
 OS-6

GAMA PFAS Testing: Not Reported

Groundwater Quality Data: https://gamagroundwater.waterboards.ca.gov/gama/gamamap/public/GamaDataDisplay.asp?dataset=EDF&samp\_

date=&global\_id=T0606500497&assigned\_name=OS-6&store\_num=

GeoTracker Data: https://geotracker.waterboards.ca.gov/profile\_report.asp?cmd=MWEDFResults&global\_id=T0606500497&assi

gned\_name=OS-6

Map ID Direction Distance

Elevation Database EDR ID Number

B26 WSW 1/4 - 1/2 Mile

CA WELLS CAEDF0000086771

Lower

Well ID: T0606500497-MW-9 Well Type: MONITORING

Source: EDF Other Name: MW-9

GAMA PFAS Testing: Not Reported

Groundwater Quality Data: https://gamagroundwater.waterboards.ca.gov/gama/gamamap/public/GamaDataDisplay.asp?dataset=EDF&samp\_

date=&global\_id=T0606500497&assigned\_name=MW-9&store\_num=

GeoTracker Data: https://geotracker.waterboards.ca.gov/profile\_report.asp?cmd=MWEDFResults&global\_id=T0606500497&assi

gned\_name=MW-9

B27 WSW 1/4 - 1/2 Mile

CA WELLS CAEDF0000088652

Lower

Well ID: T0606500497-OS-1 Well Type: MONITORING

Source: EDF Other Name: OS-1

GAMA PFAS Testing: Not Reported

Groundwater Quality Data: https://gamagroundwater.waterboards.ca.gov/gama/gamamap/public/GamaDataDisplay.asp?dataset=EDF&samp\_

date=&global\_id=T0606500497&assigned\_name=OS-1&store\_num=

GeoTracker Data: https://geotracker.waterboards.ca.gov/profile\_report.asp?cmd=MWEDFResults&global\_id=T0606500497&assi

gned\_name=OS-1

B28 WSW 1/4 - 1/2 Mile Lower

Well ID:

CA WELLS CAEDF0000099904

Source: EDF
GAMA PFAS Testing: Not Reported

 T0606500497-MW-10
 Well Type:
 MONITORING

 EDF
 Other Name:
 MW-10

Groundwater Quality Data:

https://gamagroundwater.waterboards.ca.gov/gama/gamamap/public/GamaDataDisplay.asp?dataset=EDF&samp\_

date=&global\_id=T0606500497&assigned\_name=MW-10&store\_num=

GeoTracker Data: https://geotracker.waterboards.ca.gov/profile\_report.asp?cmd=MWEDFResults&global\_id=T0606500497&assi

gned\_name=MW-10

B29 WSW 1/4 - 1/2 Mile Lower

CA WELLS CAEDF0000123250

 Well ID:
 T0606500497-OS-5
 Well Type:
 MONITORING

 Source:
 EDF
 Other Name:
 OS-5

GAMA PFAS Testing: Not Reported

Groundwater Quality Data: https://gamagroundwater.waterboards.ca.gov/gama/gamamap/public/GamaDataDisplay.asp?dataset=EDF&samp\_

date=&global\_id=T0606500497&assigned\_name=OS-5&store\_num=

GeoTracker Data: https://geotracker.waterboards.ca.gov/profile\_report.asp?cmd=MWEDFResults&global\_id=T0606500497&assi

gned\_name=OS-5

Map ID Direction Distance

Elevation Database EDR ID Number

B30 WSW 1/4 - 1/2 Mile

1/4 - 1/2 Mile Lower

 Well ID:
 T0606500497-MW-15
 Well Type:
 MONITORING

 Source:
 EDF
 Other Name:
 MW-15

GAMA PFAS Testing: Not Reported

Groundwater Quality Data: https://gamagroundwater.waterboards.ca.gov/gama/gamamap/public/GamaDataDisplay.asp?dataset=EDF&samp\_

date=&global\_id=T0606500497&assigned\_name=MW-15&store\_num=

GeoTracker Data: https://geotracker.waterboards.ca.gov/profile\_report.asp?cmd=MWEDFResults&global\_id=T0606500497&assi

gned\_name=MW-15

B31 WSW 1/4 - 1/2 Mile

CA WELLS CAEDF0000031239

Lower

 Well ID:
 T0606500497-MW-4
 Well Type:
 MONITORING

 Source:
 EDF
 Other Name:
 MW-4

GAMA PFAS Testing: Not Reported

Groundwater Quality Data: https://gamagroundwater.waterboards.ca.gov/gama/gamamap/public/GamaDataDisplay.asp?dataset=EDF&samp\_

date=&global\_id=T0606500497&assigned\_name=MW-4&store\_num=

GeoTracker Data: https://geotracker.waterboards.ca.gov/profile\_report.asp?cmd=MWEDFResults&global\_id=T0606500497&assi

gned\_name=MW-4

32 WSW 1/4 - 1/2 Mile Lower

Well ID:

CA WELLS CAEDF0000010442

Source: EDF
GAMA PFAS Testing: Not Reported

T0606500497-MW-5 Well Type: MONITORING

EDF Other Name: MW-5

Groundwater Quality Data: https://gamag

 $https://gamagroundwater.waterboards.ca.gov/gama/gamamap/public/GamaDataDisplay.asp? dataset = EDF\&samp\_total for the control of the control$ 

date=&global\_id=T0606500497&assigned\_name=MW-5&store\_num=

GeoTracker Data: https://geotracker.waterboards.ca.gov/profile\_report.asp?cmd=MWEDFResults&global\_id=T0606500497&assi

gned\_name=MW-5

C33 NNW 1/2 - 1 Mile Lower

CA WELLS CADDW0000008412

Well ID: 3310004-001 Well Type: MUNICIPAL Source: Department of Health Services

Other Name: WELL 16 - INACTIVE GAMA PFAS Testing: Not Reported

Groundwater Quality Data: https://gamagroundwater.waterboards.ca.gov/gama/gamamap/public/GamaDataDisplay.asp?dataset=DHS&samp\_

date=&global\_id=&assigned\_name=3310004-001&store\_num=

GeoTracker Data: Not Reported

Map ID Direction Distance

Database EDR ID Number Elevation

NNW

C34

**FED USGS** USGS40000139090

1/2 - 1 Mile Lower

> Organization ID: **USGS-CA**

Organization Name: USGS California Water Science Center

003S004W10B002S Monitor Location: Well Type: Description: Not Reported HUC: 18070203 Drainage Area: Not Reported Drainage Area Units: Not Reported Contrib Drainage Area: Not Reported Contrib Drainage Area Unts: Not Reported Aquifer: Other aquifers Formation Type: Not Reported Construction Date: Not Reported Aquifer Type: Not Reported

Well Depth: Well Depth Units: 231 ft Well Hole Depth: 231 Well Hole Depth Units: ft

North **CA WELLS** CADDW0000010297 1/2 - 1 Mile

Lower

Well ID: 3310004-002 Well Type: MUNICIPAL

Source: Department of Health Services

WELL 17 (PLANT 17) GAMA PFAS Testing: Other Name: Not Reported

https://gamagroundwater.waterboards.ca.gov/gama/gamamap/public/GamaDataDisplay.asp?dataset=DHS&samp\_ Groundwater Quality Data:

date=&global\_id=&assigned\_name=3310004-002&store\_num=

GeoTracker Data: Not Reported

**D36** North **CA WELLS** CAUSGSN00005826

1/2 - 1 Mile Lower

North 1/2 - 1 Mile

Well ID: USGS-335544117165201 Well Type: UNK

Source: United States Geological Survey

USGS-335544117165201 **GAMA PFAS Testing:** Not Reported Other Name:

Groundwater Quality Data: https://gamagroundwater.waterboards.ca.gov/gama/gamamap/public/GamaDataDisplay.asp?dataset=USGSNEW&s

amp\_date=&global\_id=&assigned\_name=USGS-335544117165201&store\_num=

GeoTracker Data: Not Reported

**D37 CA WELLS** CAUSGS000002916

Lower Well ID: USAWS-01 Well Type: **MUNICIPAL** 

Source: United States Geological Survey

Other Name: USAWS-01 GAMA PFAS Testing: Not Reported

Groundwater Quality Data: https://gamagroundwater.waterboards.ca.gov/gama/gamamap/public/GamaDataDisplay.asp?dataset=USGS&samp

\_date=&global\_id=&assigned\_name=USAWS-01&store\_num=

GeoTracker Data: Not Reported

#### **GEOCHECK®-PHYSICAL SETTING SOURCE MAP FINDINGS**

Map ID Direction Distance

Database EDR ID Number Elevation

D38 North

**FED USGS** USGS40000139094

CADWR0000033081

CADWR0000003192

Well

**CA WELLS** 

**CA WELLS** 

UNK

1/2 - 1 Mile Lower

> Organization ID: **USGS-CA**

Organization Name: USGS California Water Science Center 003S004W10A001S Monitor Location: Type:

18070203 Description: Not Reported HUC: Drainage Area: Not Reported Drainage Area Units: Not Reported Contrib Drainage Area: Not Reported Contrib Drainage Area Unts: Not Reported Aquifer: Other aquifers Formation Type: Not Reported Construction Date: Aquifer Type: Not Reported 195602 Well Depth: Well Depth Units: 225 ft Well Hole Depth: 225 Well Hole Depth Units: ft

North 1/2 - 1 Mile Higher

Well ID: 03S04W10A001S Source: Department of Water Resources

03S04W10A001S GAMA PFAS Testing: Other Name: Not Reported

https://gamagroundwater.waterboards.ca.gov/gama/gamamap/public/GamaDataDisplay.asp?dataset=DWR&samp\_ Groundwater Quality Data:

Well Type:

date=&global\_id=&assigned\_name=03S04W10A001S&store\_num=

GeoTracker Data: Not Reported

E40

NNW 1/2 - 1 Mile Lower

> Well ID: 03S04W10B001S Well Type: UNK

Source: Department of Water Resources

03S04W10B001S **GAMA PFAS Testing:** Other Name: Not Reported

Groundwater Quality Data: https://gamagroundwater.waterboards.ca.gov/gama/gamamap/public/GamaDataDisplay.asp?dataset=DWR&samp\_

date=&global\_id=&assigned\_name=03S04W10B001S&store\_num=

GeoTracker Data: Not Reported

E41 NNW **CA WELLS** CADWR0000019075

1/2 - 1 Mile Lower

> Well ID: 03S04W10B002S Well Type: UNK

Source: Department of Water Resources

03S04W10B002S Other Name: GAMA PFAS Testing: Not Reported

https://gamagroundwater.waterboards.ca.gov/gama/gamamap/public/GamaDataDisplay.asp?dataset=DWR&samp\_ Groundwater Quality Data:

date=&global\_id=&assigned\_name=03S04W10B002S&store\_num=

GeoTracker Data: Not Reported

#### **GEOCHECK®-PHYSICAL SETTING SOURCE MAP FINDINGS**

Map ID Direction Distance

EDR ID Number Elevation Database

F42

1/2 - 1 Mile Higher

> Well ID: T0606566676-MW-4 Well Type: MONITORING

**EDF** Source: Other Name: MW-4

**GAMA PFAS Testing:** Not Reported

Groundwater Quality Data: https://gamagroundwater.waterboards.ca.gov/gama/gamamap/public/GamaDataDisplay.asp?dataset=EDF&samp\_

**CA WELLS** 

CAEDF0000089930

date=&global\_id=T0606566676&assigned\_name=MW-4&store\_num=

GeoTracker Data: https://geotracker.waterboards.ca.gov/profile\_report.asp?cmd=MWEDFResults&global\_id=T0606566676&assi

gned\_name=MW-4

F43 CAEDF0000126335 **CA WELLS** SE

1/2 - 1 Mile Higher

> Well ID: T0606566676-MW-1 Well Type: MONITORING

Source: **FDF** Other Name: MW-1

GAMA PFAS Testing: Not Reported

Groundwater Quality Data: https://gamagroundwater.waterboards.ca.gov/gama/gamamap/public/GamaDataDisplay.asp?dataset=EDF&samp\_

date=&global\_id=T0606566676&assigned\_name=MW-1&store\_num=

https://geotracker.waterboards.ca.gov/profile\_report.asp?cmd=MWEDFResults&global\_id=T0606566676&assi GeoTracker Data:

gned\_name=MW-1

F44 SE **CA WELLS** CAEDF0000065931

1/2 - 1 Mile Higher

> **MONITORING** Well ID: T0606566676-MW-13 Well Type: **EDF** Other Name: MW-13 Source:

**GAMA PFAS Testing:** Not Reported

Groundwater Quality Data: https://gamagroundwater.waterboards.ca.gov/gama/gamamap/public/GamaDataDisplay.asp?dataset=EDF&samp\_ date=&global\_id=T0606566676&assigned\_name=MW-13&store\_num=

GeoTracker Data: https://geotracker.waterboards.ca.gov/profile\_report.asp?cmd=MWEDFResults&global\_id=T0606566676&assi

gned\_name=MW-13

F45 CAEDF0000126926 **CA WELLS** 

1/2 - 1 Mile Higher

> Well ID: T0606566676-MW-2 Well Type: **MONITORING EDF** Other Name: MW-2 Source:

GAMA PFAS Testing:

Groundwater Quality Data: https://gamagroundwater.waterboards.ca.gov/gama/gamamap/public/GamaDataDisplay.asp?dataset=EDF&samp\_

date=&global\_id=T0606566676&assigned\_name=MW-2&store\_num=

GeoTracker Data: https://geotracker.waterboards.ca.gov/profile\_report.asp?cmd=MWEDFResults&global\_id=T0606566676&assi

gned name=MW-2

#### **GEOCHECK®- PHYSICAL SETTING SOURCE MAP FINDINGS**

Map ID Direction Distance

Elevation Database EDR ID Number

F46 SE

CA WELLS CAEDF0000125780

1/2 - 1 Mile Higher

 Well ID:
 T0606566676-MW-14
 Well Type:
 MONITORING

 Source:
 EDF
 Other Name:
 MW-14

GAMA PFAS Testing: Not Reported

Groundwater Quality Data: https://gamagroundwater.waterboards.ca.gov/gama/gamamap/public/GamaDataDisplay.asp?dataset=EDF&samp\_

date=&global\_id=T0606566676&assigned\_name=MW-14&store\_num=

GeoTracker Data: https://geotracker.waterboards.ca.gov/profile\_report.asp?cmd=MWEDFResults&global\_id=T0606566676&assi

gned\_name=MW-14

F47

SE CA WELLS CAEDF0000035647

1/2 - 1 Mile Higher

 Well ID:
 T0606566676-MW-12
 Well Type:
 MONITORING

 Source:
 EDF
 Other Name:
 MW-12

GAMA PFAS Testing: Not Reported

Groundwater Quality Data: https://gamagroundwater.waterboards.ca.gov/gama/gamamap/public/GamaDataDisplay.asp?dataset=EDF&samp\_

date=&global\_id=T0606566676&assigned\_name=MW-12&store\_num=

GeoTracker Data: https://geotracker.waterboards.ca.gov/profile\_report.asp?cmd=MWEDFResults&global\_id=T0606566676&assi

gned\_name=MW-12

F48

SE 1/2 - 1 Mile Higher

 Well ID:
 T0606566676-MW-15
 Well Type:
 MONITORING

Source: EDF Other Name: MW-15

GAMA PFAS Testing: Not Reported

Groundwater Quality Data: https://gamagroundwater.waterboards.ca.gov/gama/gamamap/public/GamaDataDisplay.asp?dataset=EDF&samp\_date=&global\_id=T0606566676&assigned\_name=MW-15&store\_num=

GeoTracker Data: https://geotracker.waterboards.ca.gov/profile\_report.asp?cmd=MWEDFResults&global\_id=T0606566676&assi

gned\_name=MW-15

49 WNW 1/2 - 1 Mile

Lower

Site ID: 083301765T Groundwater Flow: W-SW

Shallow Water Depth: 19.91
Deep Water Depth: 21.44
Average Water Depth: Not Reported

Date: 02/12/1998

50 NNW CA WELLS 3522

1/2 - 1 Mile Higher

Seq: 3522 Prim sta c: 03S/04W-10B02 S

Frds no: 3310004001 County: 33

**CA WELLS** 

**AQUIFLOW** 

51028

CAEDF0000074121

#### **GEOCHECK®-PHYSICAL SETTING SOURCE MAP FINDINGS**

District: 14 User id: WAT System no: 3310004 Water type: G

Source nam:WELL 16 - INACTIVEStation ty:WELL/AMBNTLatitude:335600.0Longitude:1171700.0Precision:4Status:IU

Comment 1: Not Reported Comment 2: Not Reported Comment 3: Not Reported Comment 4: Not Reported Comment 5: Not Reported Comment 6: Not Reported Comment 7: Not Reported

System no: 3310004 System nam: Box Springs Mutual Wc Hqname: Not Reported Address: 21740 Dracaea Ave.

City: Moreno Valley State: CA

Zip: 92553 Zip ext: Not Reported

Pop serv: 2043 Connection: 598
Area serve: EDGEMONT TRACT

Higher

Lower

Date:

51 Site ID: 083301318T

NE Groundwater Flow: Not Reported AQUIFLOW 50147

1/2 - 1 Mile Shallow Water Dooth: 138

Shallow Water Depth: 138

Deep Water Depth: Not Reported

Average Water Depth: Not Reported

Date: 08/17/1989

 1G
 Site ID:
 083301318T

 NE
 Groundwater Flow:
 Not Reported
 AQUIFLOW
 50147

 1/2 - 1 Mile
 Shallow Water Depth:
 138

Deep Water Depth: Not Reported
Average Water Depth: Not Reported
Date: 08/17/1989

 2G
 Site ID:
 083301765T

 WNW
 Groundwater Flow:
 W-SW
 AQUIFLOW
 51028

1/2 - 1 Mile Lower Shallow Water Depth: 19.91
Deep Water Depth: 21.44
Average Water Depth: Not Reported

Date: 02/12/1998

 3G
 Site ID:
 083300088T

 SSW
 Groundwater Flow:
 SE
 AQUIFLOW
 66409

 1/8 - 1/4 Mile Lower
 Shallow Water Depth:
 58.84

03/30/1990

Deep Water Depth: 59.44
Average Water Depth: Not Reported

# GEOCHECK®- PHYSICAL SETTING SOURCE MAP FINDINGS RADON

#### AREA RADON INFORMATION

State Database: CA Radon

Radon Test Results

Zipcode	Num Tests	> 4 pCi/L
92553	13	0

#### Federal EPA Radon Zone for RIVERSIDE County: 2

Note: Zone 1 indoor average level > 4 pCi/L.

: Zone 2 indoor average level >= 2 pCi/L and <= 4 pCi/L.

: Zone 3 indoor average level < 2 pCi/L.

Federal Area Radon Information for RIVERSIDE COUNTY, CA

Number of sites tested: 12

Area	Average Activity	% <4 pCi/L	% 4-20 pCi/L	% >20 pCi/L	
Living Area - 1st Floor	0.117 pCi/L	100%	0%	0%	
Living Area - 2nd Floor	0.450 pCi/L	100%	0%	0%	
Basement	1.700 pCi/L	100%	0%	0%	

#### PHYSICAL SETTING SOURCE RECORDS SEARCHED

#### **TOPOGRAPHIC INFORMATION**

USGS 7.5' Digital Elevation Model (DEM)

Source: United States Geologic Survey

EDR acquired the USGS 7.5' Digital Elevation Model in 2002 and updated it in 2006. The 7.5 minute DEM corresponds to the USGS 1:24,000- and 1:25,000-scale topographic quadrangle maps. The DEM provides elevation data with consistent elevation units and projection.

Current USGS 7.5 Minute Topographic Map Source: U.S. Geological Survey

#### HYDROLOGIC INFORMATION

Flood Zone Data: This data was obtained from the Federal Emergency Management Agency (FEMA). It depicts 100-year and 500-year flood zones as defined by FEMA. It includes the National Flood Hazard Layer (NFHL) which incorporates Flood Insurance Rate Map (FIRM) data and Q3 data from FEMA in areas not covered by NFHL.

Source: FEMA

Telephone: 877-336-2627

Date of Government Version: 2003, 2015

NWI: National Wetlands Inventory. This data, available in select counties across the country, was obtained by EDR in 2002, 2005 and 2010 from the U.S. Fish and Wildlife Service.

State Wetlands Data: Wetland Inventory Source: Department of Fish and Wildlife

Telephone: 916-445-0411

#### HYDROGEOLOGIC INFORMATION

AQUIFLOW<sup>R</sup> Information System

Source: EDR proprietary database of groundwater flow information

EDR has developed the AQUIFLOW Information System (AIS) to provide data on the general direction of groundwater flow at specific points. EDR has reviewed reports submitted to regulatory authorities at select sites and has extracted the date of the report, hydrogeologically determined groundwater flow direction and depth to water table information.

#### **GEOLOGIC INFORMATION**

Geologic Age and Rock Stratigraphic Unit

Source: P.G. Schruben, R.E. Arndt and W.J. Bawiec, Geology of the Conterminous U.S. at 1:2,500,000 Scale - A digital representation of the 1974 P.B. King and H.M. Beikman Map, USGS Digital Data Series DDS - 11 (1994).

STATSGO: State Soil Geographic Database

Source: Department of Agriculture, Natural Resources Conservation Service (NRCS)

The U.S. Department of Agriculture's (USDA) Natural Resources Conservation Service (NRCS) leads the national Conservation Soil Survey (NCSS) and is responsible for collecting, storing, maintaining and distributing soil survey information for privately owned lands in the United States. A soil map in a soil survey is a representation of soil patterns in a landscape. Soil maps for STATSGO are compiled by generalizing more detailed (SSURGO) soil survey maps.

SSURGO: Soil Survey Geographic Database

Source: Department of Agriculture, Natural Resources Conservation Service (NRCS)

Telephone: 800-672-5559

SSURGO is the most detailed level of mapping done by the Natural Resources Conservation Service, mapping scales generally range from 1:12,000 to 1:63,360. Field mapping methods using national standards are used to construct the soil maps in the Soil Survey Geographic (SSURGO) database. SSURGO digitizing duplicates the original soil survey maps. This level of mapping is designed for use by landowners, townships and county natural resource planning and management.

#### PHYSICAL SETTING SOURCE RECORDS SEARCHED

#### LOCAL / REGIONAL WATER AGENCY RECORDS

FEDERAL WATER WELLS

PWS: Public Water Systems

Source: EPA/Office of Drinking Water

Telephone: 202-564-3750

Public Water System data from the Federal Reporting Data System. A PWS is any water system which provides water to at least 25 people for at least 60 days annually. PWSs provide water from wells, rivers and other sources.

PWS ENF: Public Water Systems Violation and Enforcement Data

Source: EPA/Office of Drinking Water

Telephone: 202-564-3750

Violation and Enforcement data for Public Water Systems from the Safe Drinking Water Information System (SDWIS) after August 1995. Prior to August 1995, the data came from the Federal Reporting Data System (FRDS).

USGS Water Wells: USGS National Water Inventory System (NWIS)

This database contains descriptive information on sites where the USGS collects or has collected data on surface water and/or groundwater. The groundwater data includes information on wells, springs, and other sources of groundwater.

#### OTHER STATE DATABASE INFORMATION

Groundwater Ambient Monitoring & Assessment Program

State Water Resources Control Board

Telephone: 916-341-5577

The GAMA Program is Californias comprehensive groundwater quality monitoring program. GAMA collects data by testing the untreated, raw water in different types of wells for naturally-occurring and man-made chemicals. The GAMA data includes Domestic, Monitoring and Municipal well types from the following sources, Department of Water Resources, Department of Heath Services, EDF, Agricultural Lands, Lawrence Livermore National Laboratory, Department of Pesticide Regulation, United States Geological Survey, Groundwater Ambient Monitoring and Assessment Program and Local Groundwater Projects.

Water Well Database

Source: Department of Water Resources

Telephone: 916-651-9648

California Drinking Water Quality Database Source: Department of Public Health

Telephone: 916-324-2319

The database includes all drinking water compliance and special studies monitoring for the state of California since 1984. It consists of over 3,200,000 individual analyses along with well and water system information.

California Oil and Gas Well Locations

Source: Dept of Conservation, Geologic Energy Management Division

Telephone: 916-323-1779

Oil and Gas well locations in the state.

California Earthquake Fault Lines

Source: California Division of Mines and Geology

The fault lines displayed on EDR's Topographic map are digitized quaternary fault lines prepared in 1975 by the United State Geological Survey. Additional information (also from 1975) regarding activity at specific fault lines comes from California's Preliminary Fault Activity Map prepared by the California Division of Mines and Geology.

**RADON** 

State Database: CA Radon

Source: Department of Public Health

Telephone: 916-210-8558 Radon Database for California

#### PHYSICAL SETTING SOURCE RECORDS SEARCHED

Area Radon Information

Source: USGS

Telephone: 703-356-4020

The National Radon Database has been developed by the U.S. Environmental Protection Agency

(USEPA) and is a compilation of the EPA/State Residential Radon Survey and the National Residential Radon Survey. The study covers the years 1986 - 1992. Where necessary data has been supplemented by information collected at

private sources such as universities and research institutions.

EPA Radon Zones Source: EPA

Telephone: 703-356-4020

Sections 307 & 309 of IRAA directed EPA to list and identify areas of U.S. with the potential for elevated indoor

radon levels.

#### **OTHER**

Airport Landing Facilities: Private and public use landing facilities

Source: Federal Aviation Administration, 800-457-6656

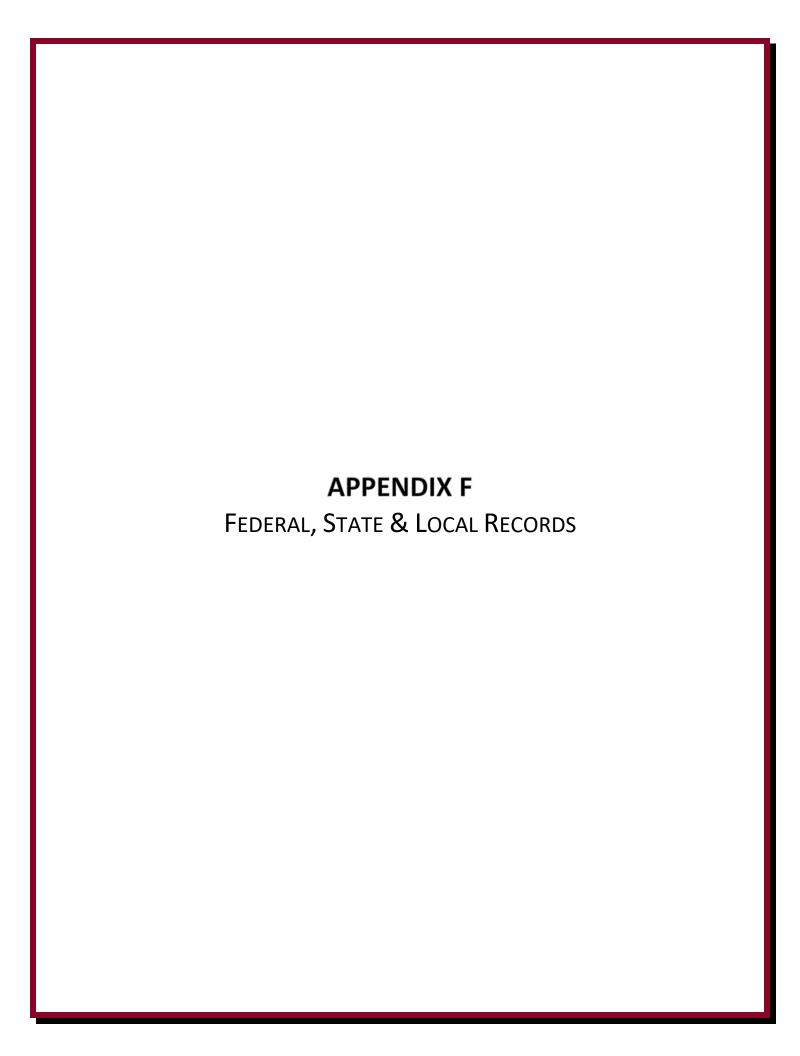
Epicenters: World earthquake epicenters, Richter 5 or greater


Source: Department of Commerce, National Oceanic and Atmospheric Administration

California Earthquake Fault Lines: The fault lines displayed on EDR's Topographic map are digitized quaternary fault lines, prepared in 1975 by the United State Geological Survey. Additional information (also from 1975) regarding activity at specific fault lines comes from California's Preliminary Fault Activity Map prepared by the California Division of Mines and Geology.

#### STREET AND ADDRESS INFORMATION

© 2015 TomTom North America, Inc. All rights reserved. This material is proprietary and the subject of copyright protection and other intellectual property rights owned by or licensed to Tele Atlas North America, Inc. The use of this material is subject to the terms of a license agreement. You will be held liable for any unauthorized copying or disclosure of this material.







December 4, 2020

California Environmental Protection Agency Environmental Hazard Assessment Attn: FOIA Officer 1021 North Grand Ave. East P.O. Box 19276 Springfield, IL 62794

Via email: OEHHA.PRAs@oehha.ca.gov

RE: Freedom of Information Act Request

IEPA Department Records 9.92 Acre Parcel

Lots # 29 (Burden), 30 (Harris), and 31 (Bansal)

Southwest of Bay Avenue and Day Street, Moreno Valley, Riverside County, California 92553

PINs	Address
263230025	N/A
263230004	21917 Bay Avenue, Moreno Valley, CA
263230003	21891 Bay Avenue, Moreno Valley, CA
263230001	21875 Bay Avenue, Moreno Valley, CA

#### Dear FOIA Officer:

Under the Freedom of Information Act, V3 Companies is requesting the earliest to current records for the following:

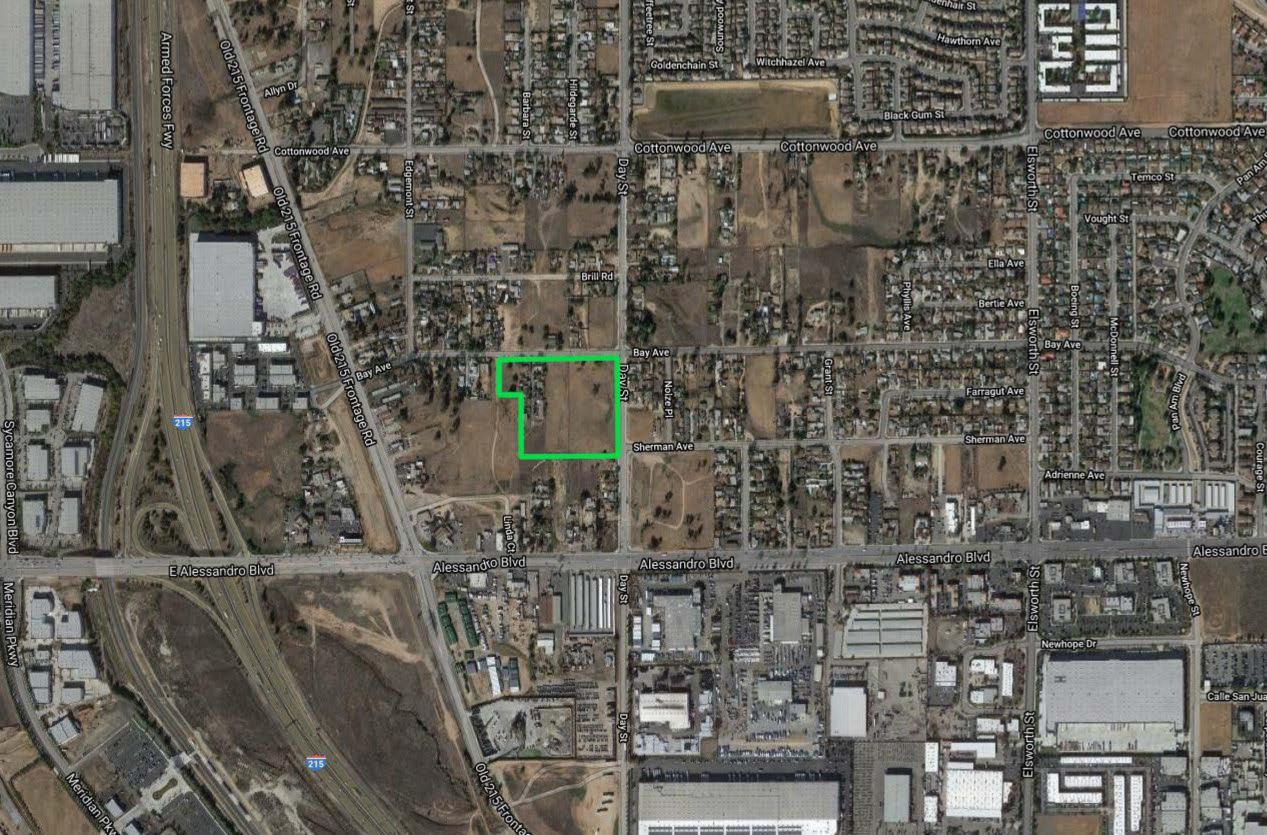
- Any information on past or current petroleum materials and hazardous chemical incidents (i.e., spills, leaks, releases) that the department is aware of at the subject site or on adjoining properties;
- Any records of the site compliance and any violations and status reports.

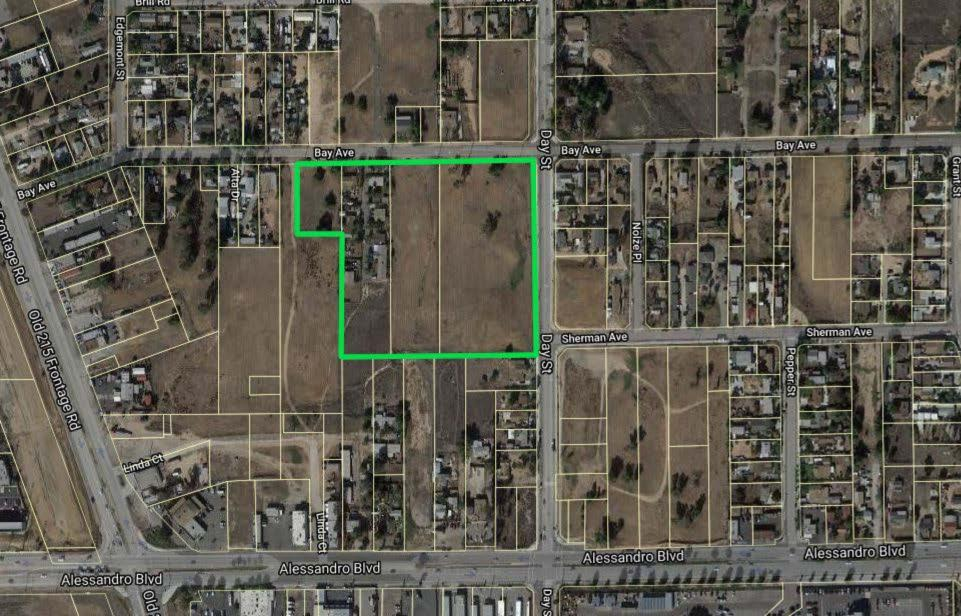
We appreciate your cooperation and response to this request. Please contact me at (630) 724-9200 ext. 6235 if you need additional information to complete your research of the property records.

Due to the urgent nature of this request, it is preferred that the records be sent to my attention via Email (aapostolopoulos@v3co.com) or Fax (630-724-9202).

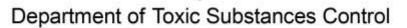
Sincerely, V3 COMPANIES

Ana Apostolopoulos Project Coordinator III











Jared Blumenfeld Secretary for Environmental Protection Meredith Williams, Ph.D. Director 5796 Corporate Avenue Cypress, California 90630

December 30, 2020

Ana Apostolopoulos V3 COMPANIES aapostolopoulos@v3co.com

PR4-122220-05 MARCH AFB, RIVERSIDE, CA

Dear Requestor:

On 12//22/20 the Department of Toxic Substances Control (DTSC) received your email of 12/22/20 requesting records under the Public Records Act. DTSC Cypress Office has identified site records responsive to your request and is in the process of gathering the requested records.

Please contact us to schedule an appointment to review these records. DTSC will notify you if any of the records will be withheld from disclosure under the Act. We recommend you bring a copier or arrange for a bonded copying service to make copies of the records.

A large number of our records are available on EnviroStor, an online database that provides non-confidential, public access to DTSCs data management system. It tracks our cleanup, permitting, enforcement, and investigation efforts at hazardous waste facilities and sites with known or suspected contamination issues. EnviroStor is available 24/7, 365 days a year. The data reflects the latest updates as they are entered in the system. Access it from your computer or smartphone, the local library – anywhere Internet access is available. Just go to <a href="www.envirostor.dtsc.ca.gov">www.envirostor.dtsc.ca.gov</a>. You'll find a step-by-step tour of EnviroStor under the "How to Use EnviroStor" menu on the website.

If you have any questions or would like further information regarding your request, please contact me at (714) 484-5337 or email at <a href="mailto:CypressFileRoom@dtsc.ca.gov">CypressFileRoom@dtsc.ca.gov</a>.

Sincerely,

Julie Johnson

Julie Johnson

Regional Records Coordinator



# UNITED STATES ENVIRONMENTAL PROTECTION AGENCY REGION IX 75 Hawthorne Street San Francisco, CA 94105

Ana Apostolopoulos V3 Companies 7325 Janes Avenue Woodridge, IL 60517

Re: Freedom of Information Act (FOIA) Request No. EPA-R9-2021-001604

Dear Ana Apostolopoulos:

Thank you for submitting the above-referenced FOIA request to the U.S. Environmental Protection Agency (EPA) which we received on December 22, 2020. You requested the following records:

The earliest to current records of site compliance and any violations and status reports, RCRA files, information relating to any generator on the subject site, and any records regarding Superfund for the March Air Force Base Superfund Site, 22 CSG/CC, Riverside, CA 92518, EPA ID# CA4570024527, Site ID# 902761.

EPA has reviewed your request and has found that it is overly broad. Due to the length of the time period from which records are sought, and the request that "any records regarding Superfund" be included, EPA is unable to construct a sufficiently narrowly tailored search.

EPA's FOIA regulation 40 C.F.R. § 2.102(c) explains:

Whenever possible, your request should include specific information about each record sought, such as the date, title or name, author, recipient, and subject matter. If known, you should include any file designations or descriptions for the records that you want. The more specific you are about the records or type of records that you want, the more likely EPA will be able to identify and locate records responsive to your request.

We would like to provide you the opportunity to discuss the request with us and clarify the records that you are seeking so that EPA can process your request. As indicated in 40 C.F.R. § 2.102(c), please include or be prepared to discuss any specific information about the records you seek, including time period, authors, or a more detailed description of the records' subject matter. The processing clock is stopped for your FOIA request until we receive your clarification or modification. Please respond to this request for clarification or modification within twenty (20) calendar days from the date of this letter.

Nonetheless, at this time an extension of time will be necessary for EPA to process your FOIA request pursuant to 40 C.F.R. § 2.104(e) due to the scope of your request and the unusual circumstances involved. The response to your request will require a significant amount of EPA's resources and time to search for, and appropriately examine the voluminous amount of records to complete this request.

Because of the circumstances described above, it is difficult to predict with certainty when EPA will be able to complete its response to the request once the clarification of scope matter is completed. However, at this time, the estimated date of completion for your request is March 29, 2021. If circumstances change, we will provide you with an update. Thank you for your patience. We have updated the due date for the final response to this request in FOIA online.

You may contact Stephanie Oehler at Oehler.Stephanie@epa.gov or at (415) 972-3928 with your response or if you have any further questions. Once the request is clarified we will continue processing your FOIA request, unless a written assurance of payment is required, and provide you with an estimated timeframe for completion.

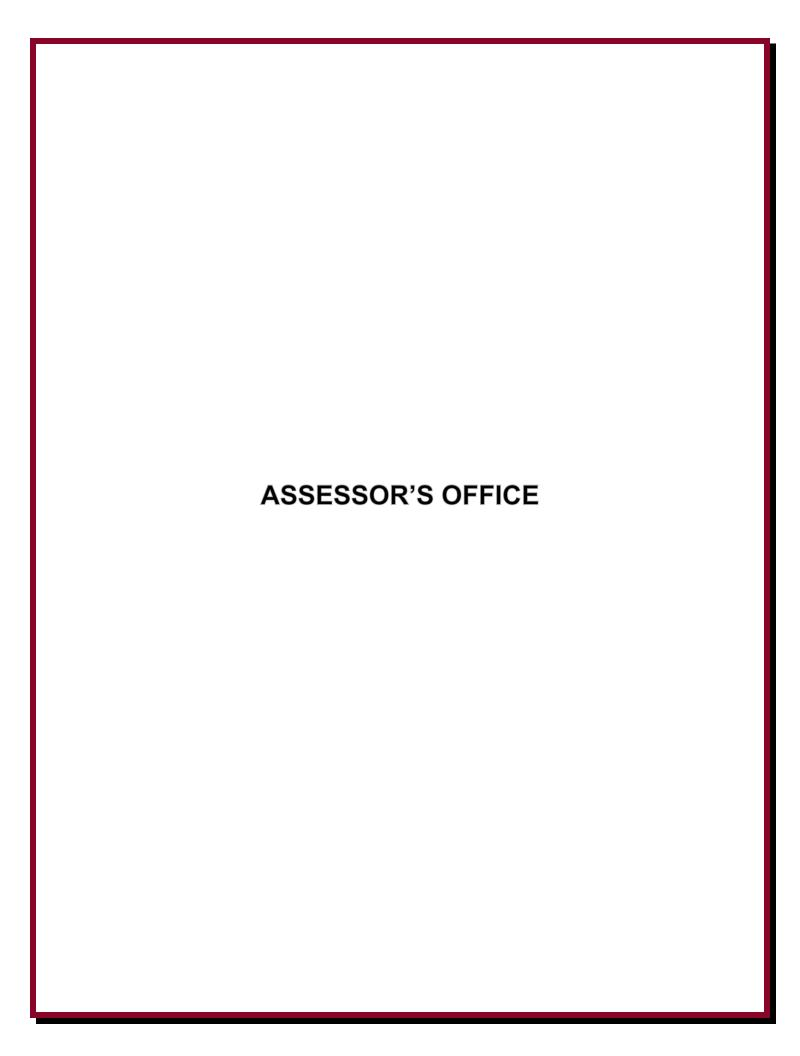
If we do not receive a response from you within twenty (20) calendar days from the date of this letter, and/or if no additional information is provided, EPA may issue a final determination closing the request.

You may seek assistance from EPA's FOIA Public Liaison at <a href="https://hq.foia@epa.gov">hq.foia@epa.gov</a> or (202) 566-1667. You may also seek assistance from the Office of Government Information Services (OGIS). You may contact OGIS in any of the following ways: by mail, Office of Government Information Services, National Archives and Records Administration, 8601 Adelphi Road, College Park, MD 20740-6001; email: <a href="https://ogis@nara.gov">ogis@nara.gov</a>; telephone: (202) 741-5770 or (877) 684-6448; or fax: (202) 741-5769. For all media inquiries, please contact <a href="mailto:press@epa.gov">press@epa.gov</a>.

Thank you for your assistance in this matter.

Sincerely,

Stephanie Oehler Attorney-Advisor





December 4, 2020

Riverside County Assessor's Office County Administrative Center Attn: FOIA Officer P.O. Box 751

Riverside, CA 62502

<u>VitalChekDesk@asrclkrec.com</u> / Fax: 951-486-7047

Via email: accrmail@asrclkrec.com

#### RE: Freedom of Information Act Request

Assessing Records 9.92 Acre Parcel

Lots # 29 (Burden), 30 (Harris), and 31 (Bansal)

Southwest of Bay Avenue and Day Street, Moreno Valley, Riverside County, California 92553

PINs	Address
263230025	N/A
263230004	21917 Bay Avenue, Moreno Valley, CA
263230003	21891 Bay Avenue, Moreno Valley, CA
263230001	21875 Bay Avenue, Moreno Valley, CA

#### Dear Assessor FOIA Officer:

Under the Freedom of Information Act, V3 Companies is requesting the earliest to current records for following:


• Current and historical property records for the proposed property.


We appreciate your cooperation and response to this request. Please contact me at (630) 724-9200 ext. 6235 if you need additional information to complete your research of the property records.

Due to the urgent nature of this request, it is preferred that the records be sent to my attention via E-mail (<a href="mailto:aapostolopoulos@v3co.com">aapostolopoulos@v3co.com</a>) or Fax (630-724-9202).

Sincerely, V3 COMPANIES

Ana Apostolopoulos Project Coordinator III





#### **Ana Apostolopoulos**

From: Faulkner, Billy <bfaulkne@asrclkrec.com>
Sent: Monday, December 7, 2020 9:42 AM

**To:** Ana Apostolopoulos

Cc: Assessor Mail; Reis-Trovillion, Carla; VitalChek Desk

Subject: RE: FOIA Request- Assessor's Office- Lots # 29 (Burden), 30 (Harris), and 31 (Bansal), Southwest of

Bay Avenue and Day Street, Moreno Valley, Riverside County, California 92553

**Follow Up Flag:** Follow up **Flag Status:** Flagged

CAUTION: This email originated from outside of V3. Do not click links or open attachments unless you trust the sender.

#### Good Morning,

Below is a link to a lot of information that is available online from various County departments. Although I'm not sure on the specifics of what you're looking for, there is a lot of public information available online at the links below.

#### **Assessor Public Access**

https://ca-riverside-acr.publicaccessnow.com/Search.aspx

#### **Map My County**

https://enterprisegis.rivcoca.org/Html5Viewer/?viewer=MMC (Full report for this parcel)

#### **Treasurer-Tax Collector**

https://www.countytreasurer.org/ContactUs.aspx

TTC Public Access: <a href="https://ca-riverside-ttc.publicaccessnow.com/Home.aspx">https://ca-riverside-ttc.publicaccessnow.com/Home.aspx</a>

Thank you,

E loo # dxonghu#

Senior Administrative Analyst

Riverside County / Assessor-County Clerk-Recorder

From: Ana Apostolopoulos <aapostolopoulos@v3co.com>

Sent: Friday, December 4, 2020 11:16 AM

To: VitalChek Desk < VitalChekDesk@asrclkrec.com>

Cc: Assessor Mail <accrmail@asrclkrec.com>

Subject: [EXTERNAL] FOIA Request- Assessor's Office- Lots # 29 (Burden), 30 (Harris), and 31 (Bansal), Southwest of Bay

Avenue and Day Street, Moreno Valley, Riverside County, California 92553

Hello FOIA Officer,

Please find attached a Freedom of Information Act request Riverside County Assessor for the following:

**Assessing Records** 

9.92 Acre Parcel

Lots # 29 (Burden), 30 (Harris), and 31 (Bansal)

Southwest of Bay Avenue and Day Street, Moreno Valley, Riverside County, California 92553

Address	PINS
Α\N	763230025
21917 Bay Avenue, Moreno Valley, CA	763230004
21891 Bay Avenue, Moreno Valley, CA	563230003
21875 Bay Avenue, Moreno Valley, CA	763230001

If you have any questions, please do not hesitate to contact me directly. Thank you

Ana Apostolopoulos | Project Coordinator III

V3 Companies | 7325 Janes Avenue | Woodridge, IL 60517

P 630.729.6235 | E <u>aapostolopoulos@v3co.com</u>



# Confidentiality Disclaimer

This email is confidential and intended solely for the use of the individual(s) to whom it is addressed. The information confidential and protected from disclosure. If you are not the author's intended recipient, be advised that you have received this email in error and that any use, dissemination, forwarding, printing, or copying of this email is strictly prohibited. If you have received this email in error please delete all copies, both electronic and printed, and contact the author immediately.

Assessor-County Clerk-Recorder, County of Riverside, California



# Assessor - County Clerk - Recorder Riverside County, CA

HOME

PROPERTY SEARCH

E-FORMS

CONTACT US

ACR HOME

BACK VIEW TAX INFO VIEW SIMILAR SALES VALUE HISTORY PROPERTY REPORT

#### General Information

Property Address	- No Situs -
Assessment No. (PIN)	263230025
APN (GeoCode)	263230025
Property Type	Vacant Commercial Land
TAG	021-006 MORENO VALLEY
Acreage	4.57
Doing Business As	

#### **Legal Description**

4.57 ACRES M/L IN POR LOT 35 MB 012/019 EDGEMONT 2 Lot 35 SubdivisionName EDGEMONT 2 Acres 004.57 M/L LotType Lot RecMapType Map Book MapPlatB 012 MapPlatP 019 PortionLot Portion

iii Valuation data as of: Monday, December 07, 2020

Valuation data updated weekly.

#### Transfer History

Date	Document #	Sale Price
4/13/2011	2011-0163197	\$0
1/1/2011	NAME00003626330	\$0
1/1/2009	NAME00003626329	\$0
11/5/2008	2008-0587817-S	\$0
1/1/2008	NAME00003626327	\$0
1/1/2007	NAME00003626326	\$0
5/19/2005	2005-9019157-UC	\$0
12/23/1986	1986-0329376	\$0
6/3/1976	1976-0078144	\$0
10/31/1975	1975-0135364	\$0
9/1/1971	1971-0108118	\$0

#### Buildings

Buildings does not exist for this account.

Features does not exist for this account.

#### Land

<b>Primary Use</b>	Land Type		Eff. Frontage	Eff. Depth
Commercial	LandLine 01 / 263230025 / Commercial	4.57	316.00	630.00

Land Use Detail does not exist for this account.





# **Assessor - County Clerk - Recorder**

Riverside County, CA

## **Property Detail**

Assessment No.

**APN** 263230025

Property Type Vacant Commercial Land

Neighborhood Land - Banning, Beaumont, Lake Elsinore, Perris,

Moreno Valley,

263230025

Acreage 4.57

## **Legal Description**

4.57 ACRES M/L IN POR LOT 35 MB 012/019 EDGEMONT 2 Lot 35 SubdivisionName EDGEMONT 2 Acres 004.57 M/L LotType Lot RecMapType Map Book MapPlatB 012 MapPlatP 019 PortionLot Portion

	Value History (Part 1)										
Year Reason Date Market Value Factor							Factored B	ase Year Value			
rear Reason Date	Land	Improvement	Living Improvement	Total	Land	Improvement	Living Improvement	Total			
2016	Other 01/01/2016					\$28,624			\$28,624		
2017	Other 01/01/2017					\$29,196			\$29,196		
2018	Other 01/01/2018					\$29,779			\$29,779		
2019	01/01/2019					\$30,374			\$30,374		
2020	01/01/2020					\$30,981			\$30,981		

	Value History (Part 2)										
Year	Assessed Value   Assessed Value   Penalty   Exemption							Net Taxable Value			
	Land Improvement Living Improvement Total Land Improvement Living Improvement Total					Total					
2016					\$28,624			\$28,624			\$28,624
2017					\$29,196			\$29,196			\$29,196
2018					\$29,779			\$29,779			\$29,779
2019					\$30,374			\$30,374			\$30,374
2020					\$30,981			\$30,981			\$30,981

Transfer History								
Doc #	Doc # Sales Price Date Vaca							
2011-0163197	\$0	4/13/2011	True					
NAME00003626330	\$0	1/1/2011	True					
NAME00003626329	\$0	1/1/2009	True					
2008-0587817-S	\$0	11/5/2008	True					
NAME00003626327	\$0	1/1/2008	True					
NAME00003626326	\$0	1/1/2007	True					
2005-9019157-UC	\$0	5/19/2005	True					
1986-0329376	\$0	12/23/1986	True					
1976-0078144	\$0	6/3/1976	True					
1975-0135364	\$0	10/31/1975	True					
1971-0108118	\$0	9/1/1971	True					

#### **Features**

Land Details						
Primary Use Land Type Acres Eff. Frontage Eff. Dept						
Commercial	LandLine 01 / 263230025 / Commercial	4.57	316.00	630.00		

Riverside County is not liable for erroneous or incomplete data. California Revenue and Taxation Code Sec. 408.3 (d)

Date Printed: 12/9/2020



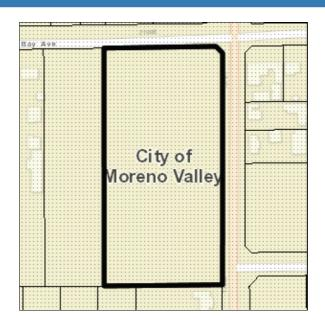
# Riverside County Parcel Report

APN(s):263230025

#### DISCLAIMER

Maps, permit information and data are to be used for reference purposes only. Map features are approximate, and are not necessarily accurate to surveying or engineering standards. The County of Riverside makes no warranty or guarantee as to the content (the source is often third party), accuracy, timeliness, or completeness of any of the data provided, and assumes no legal responsibility for the information contained on this map. Any use of this product with respect to accuracy and precision shall be the sole responsibility of the user.

#### MAPS/IMAGES

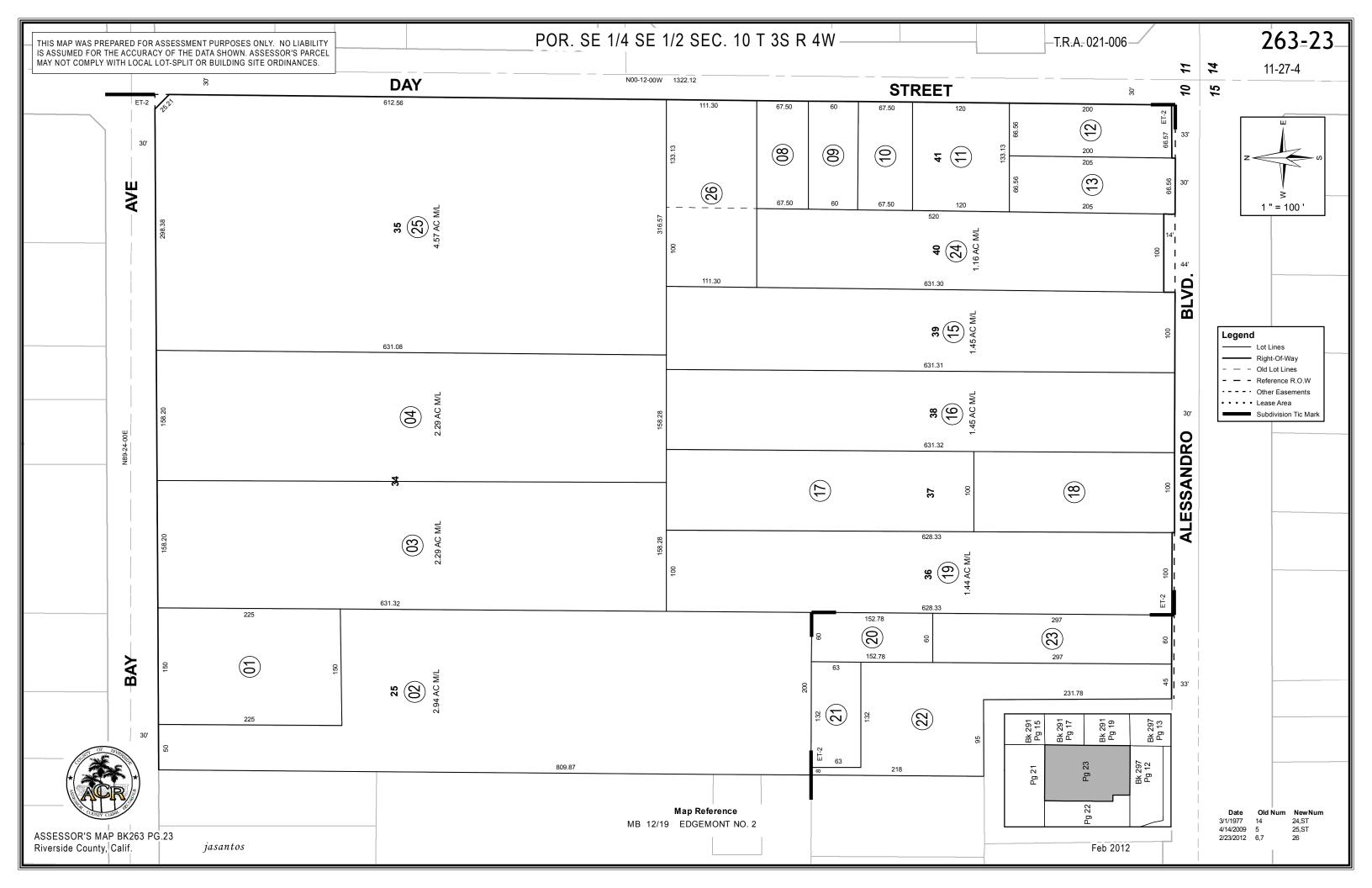


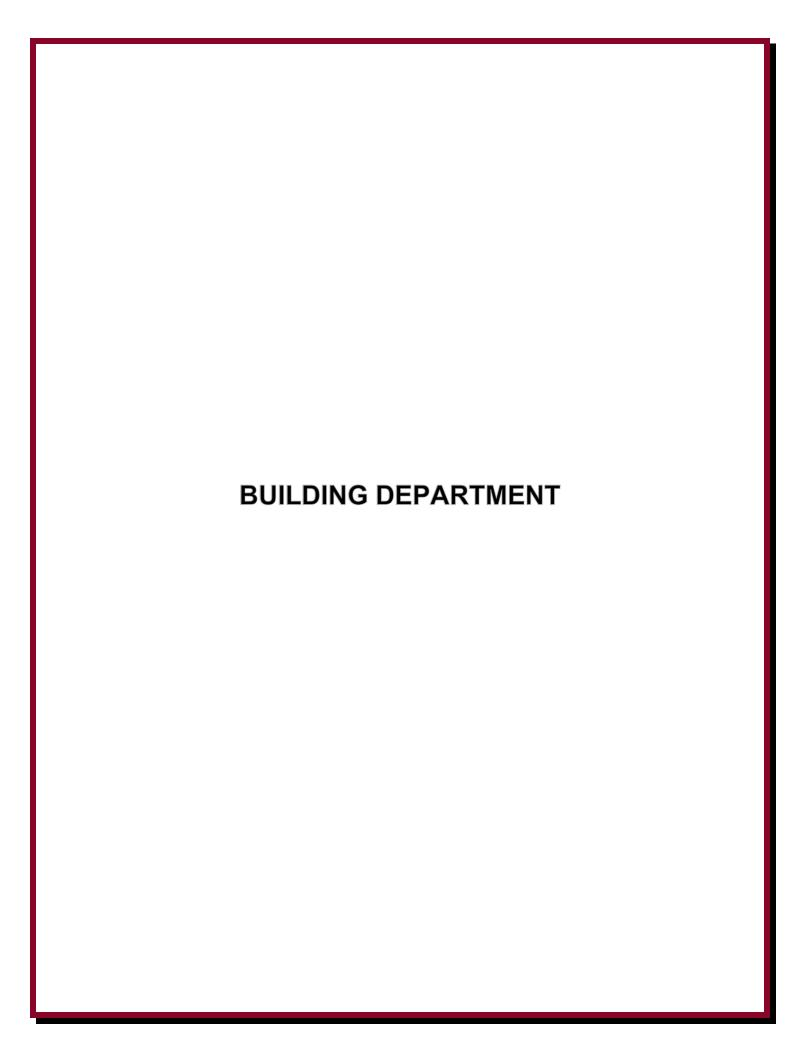
PARCEL			
APN	263-230-025-5	Supervisorial District	JEFF HEWITT, DISTRICT 5
Previous APN	263230025 263230005	Township/Range	T3SR4W SEC 10 SE
Owner Name	NOT AVAILABLE ONLINE	Elevation	1556 ft
Address		Thomas Bros. Map Page/Grid	PAGE: 717, GRID: A5
Mailing Address	263230025 2465 CAMPUS DR IRVINE CA 92612	Indian Tribal Land	NOT IN A TRIBAL LAND
Legal Description	263230025 Recorded Book/Page: MB 12/19 Subdivision Name: EDGEMONT 2 Lot/Parcel: 35 Block: Tract Number:	City Boundary	MORENO VALLEY
		City Spheres of influence	NOT IN A CITY SPHERE
Lot Size	263230025 Recorded lot size is 4.57 acres	March Joint Powers Authority	NOT IN THE JURISDICTION OF THE MARCH JOINT POWERS AUTHORITY

Property Characteristcs	Baths: Bedrooms: Construction Garage Type	or Constructed: ons: ons: ons: ons: ons: ons: ons: ons		unty Service Area	N	OT IN A COUNTY SERVIC	CE AREA		
Annexation Date	83-101-5		LAF	FCO Case	8	3-101-5			
Proposals	N/A								
PLANNING more									
Specific Plans		NOT IN A	SPECIFIC	PLAN	Historic F	Preservation Districts	NOT IN A HIS DISTRICT	TORIC PRESERVATION	
Land Use Designations	s	CITY			Agricultural Preserve		NOT IN AN AG PRESERVE	NOT IN AN AGRICULTRAL PRESERVE	
General Plan Policy O	verlays	N/A							
Area Plan (RCIP)		Reche Canyon / Badlands		Airport Influence Areas		MARCH AIR RESERVE BASE			
General Plan Policy Areas NOT IN A			GENERAL	PLAN POLICY	Airport C	Compatibility Zones MARCH AIR RESERVE		RESERVE BASE, ZONE	
Zoning Classifications (ORD. 348) CHECK V					Zoning Districts and Zoning Areas NOT IN A ZONING D		NING DISTRICT/AREA		
Zoning Overlays NOT IN A		ZONING OVERLAY (		Community Advisory Councils NOT IN A COMICOUNCIL		MMUNITY ADVISORY			
Residential Permit Stat	ts								
WA									
ENVIRONMENTAL more									
CVMSHCP (Coachella Valley Multi-Species Habitat Conservation Plan) Plan Area		NOT IN A COACHELLA VALLEY MSHCP FEE AREA			WRMSHCP (Western Riverside County Multi- Species Habitat Conservation Plan) Cell Group				
CVMSHCP (Coachella Valley Multi-Species Habitat Conservation Plan) Conservation Area		NOT COACHELLA VALLEY CONSERVATION AREA		WRMSHCP Cell Number		NOT IN A CELL NUMBER			
CVMSHCP Fluvial Sand Transport Special Provision Areas		NOT IN A FLUVIAL SAND TRANSPORT SPECIAL PROVISION AREA			HANS/ERP (Habitat Acquisition and Negotiation Strategy/Expedited Review Process)		ation NOT IN A HANS/ERP PROJECT		
WRMSHCP (Western Riverside County Multi- Species Habitat Conservation Plan) Plan Area		WESTERN RIVERSIDE COUNTY		JNTY \	Vegetation (2005)		URBAN INTERFACE MAPPING UNIT		
Fire									
Fire Hazard Classificat	ion (Ord. 787)	NOT	IN A FIRE I	HAZARD ZONE	Fire Re	esponsibility Area NO	T IN A FIRE RES	SPONSIBILITY AREA	
DEVELOPMENT FEES									
CVMSHCP (Coachella Conservation Plan) Fe			tat	NOT IN A COAC		RBBD (Road & Bridg EA District)		IOT IN A ROAD BRIDGE ENEFIT DISTRICT	
WRMSHCP (Western Riverside County Multi-Species Habitat Conservation Plan) Fee Area (Ord. 810)		WESTERN RIVERSIDE COUNTY		DIF (Development In Area Ord. 659)	DIF (Development Impact Fee Area Ord. 659)  RECHE CANYO AREA 4				
Western TUMF (Transportation Uniform Mitigation Fee page 2 of 4 12/9/2020 8:06:51 AM		IN OR PARTIALI	N OR PARTIALLY WITHIN A SKR Fee Area (Step		hen's IN OR PARTIALLY WITHIN				

Ord. 824)		TUMF F	FEE AREA	Kagaroo Rat Ord. 663.10)	THE SKR FEE AREA			
Eastern TUMF (Transportation Ord. 673)	_		THE EASTERN FEE AREA	DA (Development Agreements)	NOT IN A DEVELOPMENT AGREEMENT			
TRANSPORTATION more								
	RCULATION	Road Book Page	)	51				
Element Ultimate ELEMENT Right-of-Way		Transportation A	greements	NOT IN A TRANS AGREEMENT				
			CETAP (Commu Acceptability Pro	nity and Environmental Transportation cess) Corridors	NOT IN A CETAP CORRIDOR			
HYDROLOGY								
Flood Plan Review OUTSIDE FLOODPLAIN, F			AIN, REVIEW NOT REQUIRED Watershed SANTA ANA RIVER					
Water District	WESTERN MUNICIF	PAL WATER DIS	L WATER DISTRICT					
Flood Control District RIVERSIDE COUNTY FLOO			TROL DISTRICT					
GEOLOGIC								
Fault Zone NOT IN A FAULT ZONE	Sensitivity OC	CURRENCE OF	Y (HIGH B): SENSITIVITY EQUIVALENT TO HIGH A, BUT IS BASED ON THE OF FOSSILS AT A SPECIFIED DEPTH BELOW THE SURFACE. THE CATEGORY HIGH AT FOSSILS ARE LIKELY TO BE ENCOUNTERED AT OR BELOW FOUR FEET OF					
Faults NOT IN A FAULT LINE			ION ACTIVITIES.					
Liquefaction LOW Potential								
Subsidence SUSCEPTIBLE								
MISCELLANEOUS								
School District	MOREN	O VALLEY UNIF	IED					
Communities MORENO		DRENO VALLEY						
Lighting (Ord. 655)	NOT IN	OT IN A PALOMAR OBSERVATORY ZONE						
2010 Census Tract 425.05		5						
Farmland URBAN-		RBAN-BUILT UP LAND						
Special Notes	NO SPE	CIAL NOTES						
page 3 of 4 12/9/2020 8:06:51 AM	021006 021006	- CSA 152 - EDGEMONT C - FLOOD CONT - FLOOD CONT - GENERAL - GENERAL PUI - MORENO VAL - RIVERSIDE CI - RIVERSIDE CI - SAN JACINTO	COMMUNITY SERVICE COMMUNITY SERVICE COMMUNITY SERVICE CROL ADMIN CROL ZN 4  RPOSE LLEY CS LLEY CS LLEY CS ZN A LLEY CS ZN C LLEY CS ZN D LLEY CS ZN E LLEY FIRE LLEY UNIFIED SCHOOLLEY UNIFIED SCHOOLLEY	OOL OOL B&I OULEGE TION CONS				

Department of Enviromental Health Permits							
Septic Permits							
Record Id	Application Date	Plan Check Approved Date	Final Inspection Date	Approved Date			
N/A	N/A	NA	N/A	N/A			
Well Water Per	mits						
Record Id	PE	Permit Paid Date	Permit Approved Date	Well Finaled Date			
N/A	N/A	NA	N/A	N/A			
PLUS PERMITS & C	CASES						
Administrative Cases							
Case		Case Description		Status			
N/A	N/A			N/A			
Building and S	afety Cases						
Case		Case Description		Status			
023413	GRADING 1 LOT			FINAL			
Code Cases	Code Cases						
Case		Case Description		Status			
N/A	N/A			N/A			
Fire Cases							
Case		Case Description		Status			
N/A	N/A			N/A			
Planning Cases	S						
Case		Case Description		Status			
N/A	N/A			N/A			
Survey Cases							
Case		Case Description		Status			
N/A	N/A			N/A			
Transportation Cases							
Case		Case Description		Status			
N/A	N/A			NA			







December 4, 2020

Riverside County Planning Department Attn: FOIA Officer 4080 Lemon Street, 12<sup>th</sup> Floor P.O. Box 1409 Riverside, CA 92502

Via email: rvictoria@rivco.org

#### RE: Freedom of Information Act Request

Building Department Records 9.92 Acre Parcel Lots # 29 (Burden), 30 (Harris), and 31 (Bansal)

Southwest of Bay Avenue and Day Street, Moreno Valley, Riverside County, California 92553

PINs	Address
263230025	N/A
263230004	21917 Bay Avenue, Moreno Valley, CA
263230003	21891 Bay Avenue, Moreno Valley, CA
263230001	21875 Bay Avenue, Moreno Valley, CA

#### Dear FOIA Officer:

Under the Freedom of Information Act, V3 Companies is requesting the earliest to current records for following:


- Building Permits (current and historical) and zoning records;
- Records of building construction/renovations and building additions including dates;
- Property ownership and occupant records;
- Records and permits on past or current installation and removal of underground storage tanks (USTs) and above ground storage tank (AST) systems. Records on past or current petroleum and hazardous materials incidents (i.e., spills, leaks, releases);
- Records of Complaints and violations;
- Records of Open Dumping.


We appreciate your cooperation and response to this request. Please contact me at (630) 724-9200 ext. 6235 if you need additional information to complete your research of the property records.

Due to the urgent nature of this request, it is preferred that the records be sent to my attention via e-mail (aapostolopoulos@v3co.com) or Fax (630-724-9202).

Sincerely, V3 COMPANIES

Ana Apostolopoulos Project Coordinator III





#### **Ana Apostolopoulos**

From: Rogers, Daniel <DaRogers@rivco.org>
Sent: Monday, December 7, 2020 1:53 PM

To: Ana Apostolopoulos

**Subject:** FOIA Request

Follow Up Flag: Follow up Flag Status: Flagged

CAUTION: This email originated from outside of V3. Do not click links or open attachments unless you trust the sender.

Hello Ana,

We have completed our research of your requested parcels. This is what we have:

#### 263-230-025

No Records Found

#### 263-230-004

No Records Found

#### 263-230-003

BZ111106 ADD BED & BATH

BZ214151 4 TON AC

BZ214278 ELEC SERVICE FOR AC

#### 263-230-001

BZ289715 ELEC SERVICE CHANGE

Our records date back to 1963. All building permit records prior to 1963 have been destroyed.

If you would like to purchase copies of these records we can either call you and have you pay with one of our cashiers over the phone or you can pay online. I'll include the instructions below. The total will be \$17.00. If you choose to pay online, please be sure to reply back and let us know that you've created an account through our plus online website so that we can send you your invoice#. Once you've paid, we will send you the permit records by email.

#### How to open an account through Plus Online for invoice payment:

Go to www.rctlma.org

Click on the Plus Online icon

#### Click on the icon below to get started



Then click on "Login or Register"

If you are new to Plus Online, you may create an account by choosing "Register"

You will enter your email first. Be sure to verify your email by opening your email account, locating the registration email and choosing "confirm" at the end of your email.

Next, the system will try and match your email with any existing contact information. If it is correct, you may click "continue". If there is no match, click "Register".

Lastly, fill out your contact information making sure to complete all fields.

Once you have completed your account, call us so that we can invoice your account.

For more detailed instructions, click on this link: <a href="https://rctlma.org/Portals/8/How\_To\_Register.pdf?ver=2019-02-20-133121-273">https://rctlma.org/Portals/8/How\_To\_Register.pdf?ver=2019-02-20-133121-273</a>

Or you may call us if you have any questions at (951) 955-2017.

Thank you,

Dan
County of Riverside
Transportation and Land Management Agency
Records And Information Management
(951) 955-2017
records@rivco.org



#### How are we doing? Click the Link and tell us

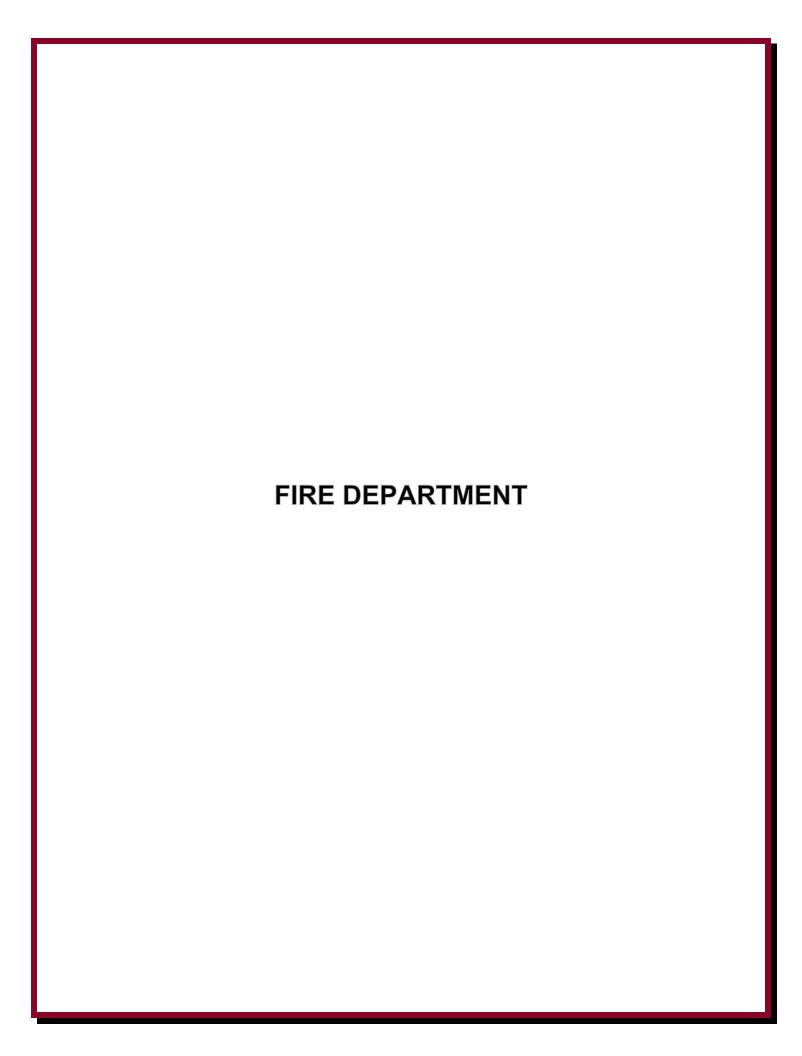
This email contains information which is confidential and is intended only for use of the recipient(s) named above. If you are not an intended recipient, you are hereby notified that any copying, distribution, disclosure, reliance upon or other use of the contents of this email is strictly prohibited. If you have received this email in error, please notify the sender and destroy your copy of this email. Thank you.

#### Confidentiality Disclaimer

This email is confidential and intended solely for the use of the individual(s) to whom it is addressed. The information contained in this message may be privileged and confidential and protected from disclosure.

If you are not the author's intended recipient, be advised that you have received this email in error and that any use, dissemination, forwarding, printing, or copying of this email is strictly prohibited. If you have received this email in error please delete all copies, both electronic and printed, and contact the author immediately.

#### **County of Riverside California**





December 4, 2020

County of Riverside Fire Department Attn: FOIA Officer 210 West San Jacinto Avenue Perris, CA 92570

Via email: <a href="mailto:RRURecords@fire.ca.gov">RRURecords@fire.ca.gov</a>
Via email: <a href="mailto:fire@riversideco.gov">fire@riversideco.gov</a>

RE: Freedom of Information Act Request

Fire Department Records
9.92 Acre Parcel
Lots # 29 (Burden), 30 (Harris), and 31 (Bansal)

Southwest of Bay Avenue and Day Street, Moreno Valley, Riverside County, California 92553

PINs	Address
263230025	N/A
263230004	21917 Bay Avenue, Moreno Valley, CA
263230003	21891 Bay Avenue, Moreno Valley, CA
263230001	21875 Bay Avenue, Moreno Valley, CA

#### Dear FOIA Officer:

Under the Freedom of Information Act, V3 Companies is requesting the earliest to current records for the following:


- Records and permits on past or current installation and removal of underground storage tank (USTs) and above ground storage tank (AST) systems.
- Records of past and current petroleum product and hazardous chemical incidents (i.e., spills, leaks, releases)
- Records of inspections, complaints and violations.


We appreciate your cooperation and response to this request. Please contact me at (630) 724-9200 ext. 6235 if you need additional information to complete your research of the property records.

Due to the urgent nature of this request, it is preferred that the records be sent to my attention via e-mail (<a href="mailto:aapostolopoulos@v3co.com">aapostolopoulos@v3co.com</a>) or Fax (630-724-9202).

Sincerely, V3 COMPANIES

Ana Apostolopoulos Project Coordinator III





#### City of Moreno Valley City Clerk's Office Public Records Request

#### For records in the possession of the City of Moreno Valley

Requesting Party Information
Name:Ana Apostolopoulos / V3 Companies
Mailing Address: 7325 Janes Avenue, Woodridge, IL 60517
Phone: 630-724-9200 Fax: 630-724-9202
E-Mail:aapostolopoulos@v3co.com
Records Requested
I wish to: Review public records specified in this request Obtain copies of public records without prior inspection
Requested Records (Please be as specific as possible; provide dates when applicable):
Please note that a fee for each page copied will be charged in accordance with the current Council approved Fee Resolution. Payments shall be made prior to release of records requested.
If applicable, you will be advised within 10 days of the availability of the documents and whether disclosure of any of the documents is exempt under the provisions of the Public Records Act.
This area for staff use only
Received by (name/department):  Date Request Received: Date Response Due:  (Respond by 10 calendar days)
Date Requested Document Provided; mailed; picked up; other  Copying fee:pages @ \$ <u>0</u> . /page = \$ +postage = Total  (if applicable)

Records may be requested by email: cityclerk@moval.org, fax 951.413.3009, phone 951.413.3001 or in person at 14177 Frederick St., City Clerk's Department (2<sup>nd</sup> floor)



December 14, 2020

Moreno Valley City Clerk's Office Attn: FOIA Officer 14177 Fredrick Street Moreno Valley, CA 92553

Via email: cityclerk@moval.org

RE: Freedom of Information Act Request

Fire Department Records
9.92 Acre Parcel
Lots # 29 (Burden), 30 (Harris), and 31 (Bansal)

Southwest of Bay Avenue and Day Street, Moreno Valley, Riverside County, California 92553

PINs	Address
263230025	N/A
263230004	21917 Bay Avenue, Moreno Valley, CA
263230003	21891 Bay Avenue, Moreno Valley, CA
263230001	21875 Bay Avenue, Moreno Valley, CA

#### Dear FOIA Officer:

Under the Freedom of Information Act, V3 Companies is requesting the earliest to current records for the following:


- Records and permits on past or current installation and removal of underground storage tank (USTs) and above ground storage tank (AST) systems.
- Records of past and current petroleum product and hazardous chemical incidents (i.e., spills, leaks, releases)
- Records of inspections, complaints and violations.


We appreciate your cooperation and response to this request. Please contact me at (630) 724-9200 ext. 6235 if you need additional information to complete your research of the property records.

Due to the urgent nature of this request, it is preferred that the records be sent to my attention via e-mail (<a href="mailto:aapostolopoulos@v3co.com">aapostolopoulos@v3co.com</a>) or Fax (630-724-9202).

Sincerely, V3 COMPANIES

Ana Apostolopoulos
Project Coordinator III







#### OFFICE OF THE CITY CLERK

December 17, 2020

Delivered via Email: aapostolopoulos@v3co.com

Ana Apostolopoulos 7325 Janes Ave. Woodridge, CA. 60517

Subject: California Public Records Act Request Received 12/14/2020

To Ms. Apostolopoulos:

This letter is in response to your request for public records received on December 14, 2020, by the City of Moreno Valley ("City") pursuant to the California Public Records Act, Government Code § 6250 *et seq.* ("the Act"). You asked for copies pertaining to the following address's 21917, 21891, 21875 Bay Avenue, APN: 263230025, 263230004, 263230003, and 263230003:

- 1. Records and permits on past or current installation and removal of underground storage tank (USTs) and above ground storage tank (AST) systems.
- 2. Records of past and current petroleum product and hazardous chemical incidents (i.e., spills, leaks, releases)
- 3. Records of inspections, complaints and violations. (Lots # 29 (Burden), 30 (Harris), and 31 (Bansal) Southwest of Bay Avenue and Day Street, Moreno Valley, Riverside County, California 92553)

#### Response to Request 1-3:

Fire has no record pertaining to this request. The County of Riverside - Department of Environmental Health is responsible for gathering information about hazardous chemicals that businesses in our jurisdiction use, store, or handle. The HazMat Office maintains current chemical inventory information and a limited amount of historical data (none prior to 1986). If you need assistance with hazardous materials specific information, please contact County of Riverside - Department of Environmental Health at 951-766-6524 or at <a href="www.rivcoeh.org">www.rivcoeh.org</a>.

The provision of this information completes your request. I am responsible for this determination concerning your records request in my capacity as the City Clerk in consultation with the City's legal counsel. Should you have any questions regarding this matter, please do not hesitate to contact my office at (951) 413-3001.

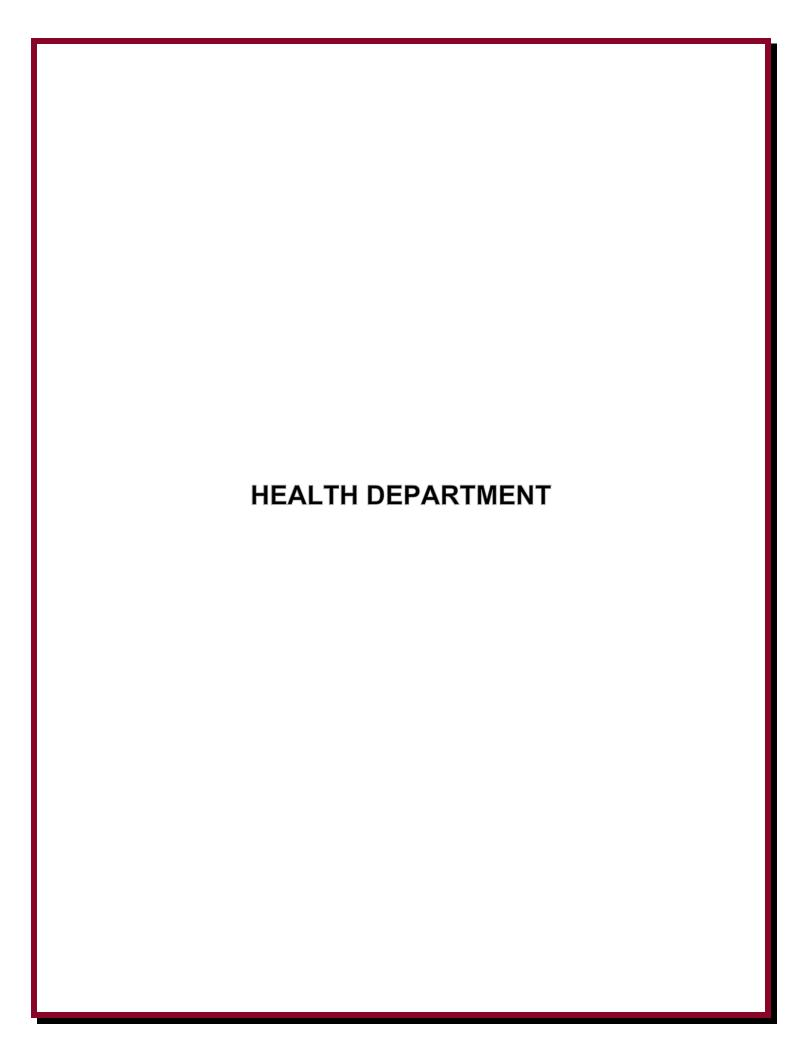
Very truly yours,

Pat Jacquez-Nares, CMC & CERA

Jacques / Jares

City Clerk

City of Moreno Valley



# COUNTY OF RIVERSON

# County of Riverside DEPARTMENT OF ENVIRONMENTAL HEALTH

www.rivcoeh.org

## **Environmental Protection & Oversight Division Hazardous Materials Management Branch**

#### **REQUEST FOR RECORDS**

Requests for review of records are processed on a first come, first serve basis and the processing time is approximately 2-4 weeks. As required by California Public Records Act Section 6250 et seq., a response will be given within ten (10) business days to confirm receipt of your request.

Pursuant to California Government Code, Section 6254 (f), records of pending investigations and informant's names, addresses, and telephone numbers, will not be released.

For access to electronic records available online, visit the Public Information section at <a href="www.rivcoeh.org">www.rivcoeh.org</a> for more details.

REQUESTOR INFORMATION		
NAME: Ana Apostolopoulos	DATE OF REQUEST:	2/4/2020
BUSINESS NAME (IF ANY): V3 Companies		
RETURN LEGAL MAILING ADDRESS: 7325 Janes Avenue		
CITY: Woodridge	STATE: IL	ZIP: 60517
PHONE: 630-724-9200		
	·	·

The following information is required. List each street address separately.

	SITE STREET ADDRESS (NO APNs)	CITY
1.	Please see the attached FOIA Request Letter	
2.		
3.		
4.		
5.		
6.		
7.		

Requests must be made in writing and submitted by mail, email, or in person to the following office:

4065 County Circle Drive, Room 104, Riverside, CA 92503

Phone: (951) 358-5055 Email: <u>DEHRecordsMgmt@rivco.org</u>

Mailing Address: P.O. Box 7909, Riverside, CA 92513-7909



Via email: www.rivcoch.org

December 4, 2020

Riverside County Health Department Attn: FOIA Officer

4065 County Circle Drive Riverside, CA 92503

Via email: DEHRecordsMgmt@rivco.org

RE: Freedom of Information Act Request

Health Department Records 9.92 Acre Parcel

Lots # 29 (Burden), 30 (Harris), and 31 (Bansal)

Southwest of Bay Avenue and Day Street, Moreno Valley, Riverside County, California 92553

ssərbbA	PINS
∀\N	763230025
Z1917 Bay Avenue, Moreno Valley, CA	763230004
21891 Bay Avenue, Moreno Valley, CA	763230003
21875 Bay Avenue, Moreno Valley, CA	763230001
21875 Bay Avenue, Moreno Valley, CA	700052897

Dear FOIA Officer:

Under the Freedom of Information Act, V3 Companies is requesting the earliest to current records for the following:

.0....


- Records, permits, complaints, and violations related to
- Oben Dumping;
- Open Burning;
- Landfilling;
- metay2 sitne2 •
- Septic Systems;
   Well Installation and Abandonment;
- Petroleum Product and Hazardous Chemical Spills and Releases


We appreciate your cooperation and response to this request. Please contact me at (630) 724-9200 ext. 6235 if you need additional information to complete your research of the property records.

Due to the urgent nature of this request, it is preferred that the records be sent to my attention via Email (aapostolopoulos@v3co.com) or Fax (630-724-9202).

Sincerely,

Ana Apostolopoulos Project Coordinator III





#### **Ana Apostolopoulos**

From: Vela, Monet@OEHHA <Monet.Vela@oehha.ca.gov>

Sent: Tuesday, December 15, 2020 5:58 PM

To: Ana Apostolopoulos

Subject: RE: FOIA Request- CAEPA-Lots # 29 (Burden), 30 (Harris), and 31 (Bansal)-Southwest of Bay Avenue

and Day Street, Moreno Valley, Riverside County, California 92553

Follow Up Flag: Follow up Flag Status: Completed

CAUTION: This email originated from outside of V3. Do not click links or open attachments unless you trust the sender.

The Office of Environmental Health Hazard Assessment does not have records.

From: Ana Apostolopoulos <aapostolopoulos@v3co.com>

**Sent:** Friday, December 4, 2020 11:22 AM **To:** Oehha PRAS <OEHHA.PRAs@oehha.ca.gov>

Subject: FOIA Request- CAEPA-Lots # 29 (Burden), 30 (Harris), and 31 (Bansal)-Southwest of Bay Avenue and Day Street,

Moreno Valley, Riverside County, California 92553

#### **EXTERNAL:**

Hello FOIA Officer,

Please find attached a Freedom of Information Act request California Environmental Protection Agency Environmental Hazard Assessment for the following:

**CAEPA Records** 

9.92 Acre Parcel

Lots # 29 (Burden), 30 (Harris), and 31 (Bansal)

Southwest of Bay Avenue and Day Street, Moreno Valley, Riverside County, California 92553

PINs	Address
263230025	N/A
263230004	21917 Bay Avenue, Moreno Valley, CA
263230003	21891 Bay Avenue, Moreno Valley, CA
263230001	21875 Bay Avenue, Moreno Valley, CA

If you have any questions, please do not hesitate to contact me directly. Thank you

Ana Apostolopoulos | Project Coordinator III

V3 Companies | 7325 Janes Avenue | Woodridge, IL 60517

P 630.729.6235 | E aapostolopoulos@v3co.com





# County of Riverside DEPARTMENT OF ENVIRONMENTAL HEALTH

#### **KEITH JONES, DIRECTOR**

#### December 21, 2020

Riverside County Hazardous Materials has reopened to limited in-person services. We will be implementing the best practices to serve our customers in person while preventing the transmission and spread of COVID-19.

Due to the ongoing COVID-19 national state of emergency, and Orders by the Riverside County Health Officer, the Riverside County Department of Environmental Health has continued to request that our employees work remotely to support you.

Records Request services will continue to be available but please be patient with us and understand that staff is limited.

Responses will be provided **temporarily via email** and will resume to respond via US Mail once the pandemic has rectified.

During this time records will be provided in five different ways after fees are paid.

- 1) In office appointments for viewing of larger files only
- 2) Email Only small files **no larger than ¼ inch qualify**
- 3) US Mail files that are appropriately sized for mailing will qualify **Additional Copy** and **Reproduction Fees will apply**
- 4) USPS / FedEx larger files that are unable to be mailed via US Mail will be shipped at the requestor's expense **Additional Copy and Reproduction Fees will apply**
- 5) Pick Up By appointment only Additional Copy and Reproduction Fees will apply

For questions please call (951) 358-5055 or visit our website for information www.rivcoeh.org

**Environmental Protection & Oversight Division** 

Hazardous Materials Management Branch

Attn: Records Management

P.O. Box 7909

Riverside, CA 92513-7909

Ph: (951) 358-5055

Fax (951) 358-5342\*additional fees may include costs for appt. cancellation/no show, time per service, scan/fax/mail of documents, cd/dvd



# County of Riverside DEPARTMENT OF ENVIRONMENTAL HEALTH

**KEITH JONES, DIRECTOR** 

#### RELEASE OF RECORDS RESPONSE

**December 21, 2020** 

Service Request No: 49624

V3 Companies 7325 Janes Ave. Woodridge, IL 60517 Attn: Ana Aposolopoulos

Your request concerning **Hazardous Materials Management Records** has been received and a file search has been conducted. The appropriate action has been taken.

Site Address	City	Records Found
21917 21891 21875 Bay Ave.	Moreno Valley	☐ YES 図 NO
THIS IS NOT AN INVOICE	<b>Estimated Cost</b>	\$0.00

If no records are found, no further action will be taken.

If records are found, please contact our office at (951) 358-5055 to schedule a file review appointment. Records will be available for 30 days from the date of this letter, after which a new Records Request will need to be submitted.

\*\* There is a clerical records research fee of \$.50 for the first page, plus \$.10 per additional page \*\*Records will not be made available until this fee is paid\*\*

Other fees may apply

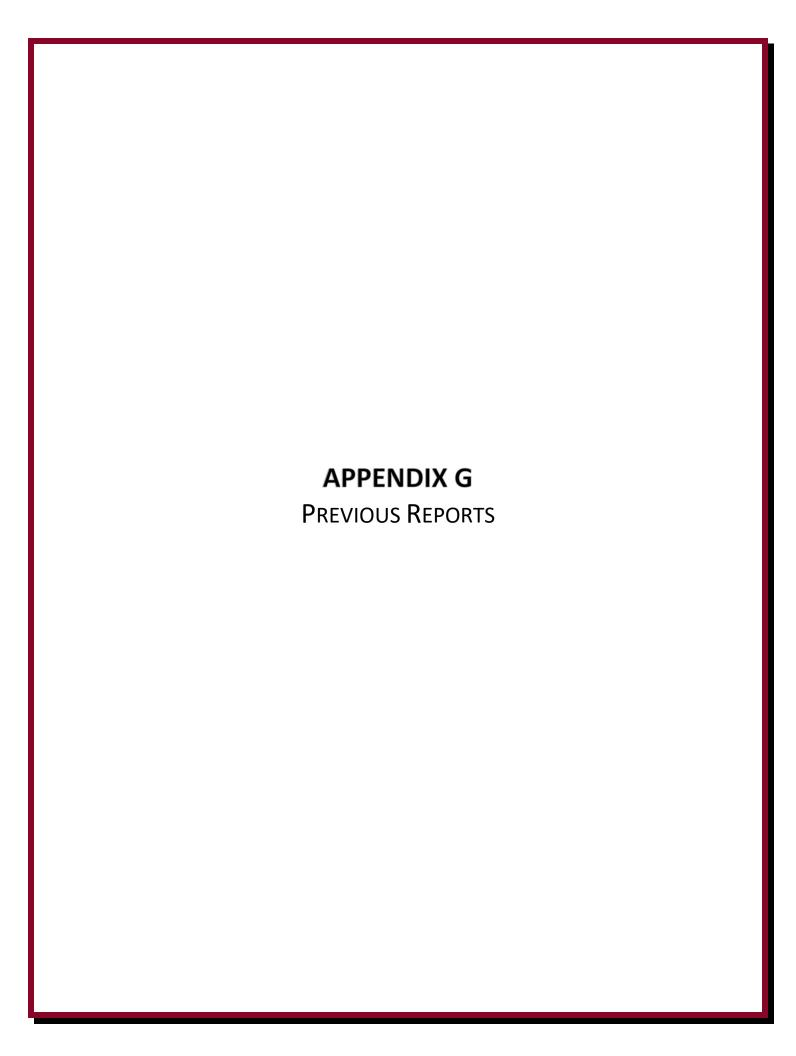
Note: Additional time for processing may be required

Appointments are scheduled in one (1) hour increments, not to exceed two (2) hours.

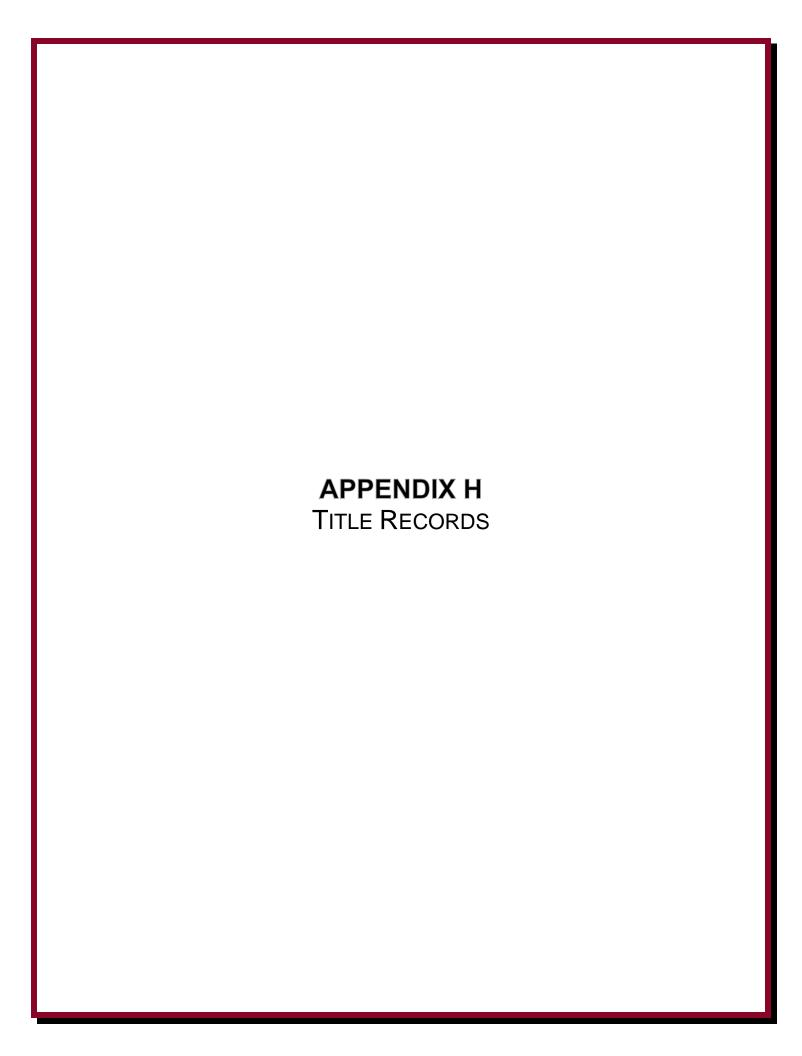
Environmental Protection & Oversight Division
Hazardous Materials Management Branch
Attn: Records Management
P.O. Box 7909
Riverside, CA 92513-7909

Ph: (951) 358-5055 Fax (951) 358-5342

\*additional fees may include costs for appt. cancellation/no show, time per service, scan/fax/mail of documents, cd/dvd



No previous reports were provided.



#### **ALTA Commitment for Title Insurance**

**ISSUED BY** 

#### **First American Title Insurance Company**

File No: NCS-1044471-ONT1

#### COMMITMENT FOR TITLE INSURANCE

#### **Issued By**

#### FIRST AMERICAN TITLE INSURANCE COMPANY

#### **NOTICE**

**IMPORTANT-READ CAREFULLY:** THIS COMMITMENT IS AN OFFER TO ISSUE ONE OR MORE TITLE INSURANCE POLICIES. ALL CLAIMS OR REMEDIES SOUGHT AGAINST THE COMPANY INVOLVING THE CONTENT OF THIS COMMITMENT OR THE POLICY MUST BE BASED SOLELY IN CONTRACT.

THIS COMMITMENT IS NOT AN ABSTRACT OF TITLE, REPORT OF THE CONDITION OF TITLE, LEGAL OPINION, OPINION OF TITLE, OR OTHER REPRESENTATION OF THE STATUS OF TITLE. THE PROCEDURES USED BY THE COMPANY TO DETERMINE INSURABILITY OF THE TITLE, INCLUDING ANY SEARCH AND EXAMINATION, ARE PROPRIETARY TO THE COMPANY, WERE PERFORMED SOLELY FOR THE BENEFIT OF THE COMPANY, AND CREATE NO EXTRACONTRACTUAL LIABILITY TO ANY PERSON, INCLUDING A PROPOSED INSURED.

THE COMPANY'S OBLIGATION UNDER THIS COMMITMENT IS TO ISSUE A POLICY TO A PROPOSED INSURED IDENTIFIED IN SCHEDULE A IN ACCORDANCE WITH THE TERMS AND PROVISIONS OF THIS COMMITMENT. THE COMPANY HAS NO LIABILITY OR OBLIGATION INVOLVING THE CONTENT OF THIS COMMITMENT TO ANY OTHER PERSON.

#### **COMMITMENT TO ISSUE POLICY**

Subject to the Notice; Schedule B, Part I-Requirements; Schedule B, Part II-Exceptions; and the Commitment Conditions, *First American Title Insurance Company*, a Nebraska Corporation (the "Company"), commits to issue the Policy according to the terms and provisions of this Commitment. This Commitment is effective as of the Commitment Date shown in Schedule A for each Policy described in Schedule A, only when the Company has entered in Schedule A both the specified dollar amount as the Proposed Policy Amount and the name of the Proposed Insured.

If all of the Schedule B, Part I-Requirements have not been met within six months after the Commitment Date, this Commitment terminates and the Company's liability and obligation end.

First American Title Insurance Company

Dennis J. Gilmore, President

Greg L. Smith, Secretary

Duy L Smuth

If this jacket was created electronically, it constitutes an original document.

This page is only a part of a 2016 ALTA® Commitment for Title Insurance issued by First American Title Insurance Company. This Commitment is not valid without the Notice; the Commitment to Issue Policy; the Commitment Conditions; Schedule A; Schedule B, Part I-Requirements; Schedule B, Part II-Exceptions.

Copyright 2006-2016 American Land Title Association. All rights reserved.

The use of this Form (or any derivative thereof) is restricted to ALTA licensees and ALTA members in good standing as of the date of use. All other uses are prohibited. Reprinted under license from the American Land Title Association.

Form 50003700 (8-23-18) Page 1 of 12 ALTA Commitment for Title Insurance (8-1-16)
California

#### **COMMITMENT CONDITIONS**

#### 1. DEFINITIONS

- (a) "Knowledge" or "Known": Actual or imputed knowledge, but not constructive notice imparted by the Public Records.
- (b) "Land": The land described in Schedule A and affixed improvements that by law constitute real property. The term "Land" does not include any property beyond the lines of the area described in Schedule A, nor any right, title, interest, estate, or easement in abutting streets, roads, avenues, alleys, lanes, ways, or waterways, but this does not modify or limit the extent that a right of access to and from the Land is to be insured by the Policy.
- (c) "Mortgage": A mortgage, deed of trust, or other security instrument, including one evidenced by electronic means authorized by law.
- (d) "Policy": Each contract of title insurance, in a form adopted by the American Land Title Association, issued or to be issued by the Company pursuant to this Commitment.
- (e) "Proposed Insured": Each person identified in Schedule A as the Proposed Insured of each Policy to be issued pursuant to this Commitment.
- (f) "Proposed Policy Amount": Each dollar amount specified in Schedule A as the Proposed Policy Amount of each Policy to be issued pursuant to this Commitment.
- (g) "Public Records": Records established under state statutes at the Commitment Date for the purpose of imparting constructive notice of matters relating to real property to purchasers for value and without Knowledge.
- (h) "Title": The estate or interest described in Schedule A.
- 2. If all of the Schedule B, Part I—Requirements have not been met within the time period specified in the Commitment to Issue Policy, this Commitment terminates and the Company's liability and obligation end.
- 3. The Company's liability and obligation is limited by and this Commitment is not valid without:
  - (a) the Notice;
  - (b) the Commitment to Issue Policy;
  - (c) the Commitment Conditions;
  - (d) Schedule A;
  - (e) Schedule B, Part I—Requirements; and
  - (f) Schedule B, Part II—Exceptions.

#### 4. COMPANY'S RIGHT TO AMEND

The Company may amend this Commitment at any time. If the Company amends this Commitment to add a defect, lien, encumbrance, adverse claim, or other matter recorded in the Public Records prior to the Commitment Date, any liability of the Company is limited by Commitment Condition 5. The Company shall not be liable for any other amendment to this Commitment.

#### 5. LIMITATIONS OF LIABILITY

- (a) The Company's liability under Commitment Condition 4 is limited to the Proposed Insured's actual expense incurred in the interval between the Company's delivery to the Proposed Insured of the Commitment and the delivery of the amended Commitment, resulting from the Proposed Insured's good faith reliance to:
  - (i) comply with the Schedule B, Part I—Requirements;
  - (ii) eliminate, with the Company's written consent, any Schedule B, Part II—Exceptions; or
  - (iii) acquire the Title or create the Mortgage covered by this Commitment.
- (b) The Company shall not be liable under Commitment Condition 5(a) if the Proposed Insured requested the amendment or had Knowledge of the matter and did not notify the Company about it in writing.
- (c) The Company will only have liability under Commitment Condition 4 if the Proposed Insured would not have incurred the expense had the Commitment included the added matter when the Commitment was first delivered to the Proposed Insured.
- (d) The Company's liability shall not exceed the lesser of the Proposed Insured's actual expense incurred in good faith and described in Commitment Conditions 5(a)(i) through 5(a)(iii) or the Proposed Policy Amount.
- (e) The Company shall not be liable for the content of the Transaction Identification Data, if any.
- (f) In no event shall the Company be obligated to issue the Policy referred to in this Commitment unless all of the Schedule B, Part I—Requirements have been met to the satisfaction of the Company.
- (g) In any event, the Company's liability is limited by the terms and provisions of the Policy.

This page is only a part of a 2016 ALTA® Commitment for Title Insurance issued by First American Title Insurance Company. This Commitment is not valid without the Notice; the Commitment to Issue Policy; the Commitment Conditions; Schedule B, Part I-Requirements; Schedule B, Part II-Exceptions.

#### Copyright 2006-2016 American Land Title Association. All rights reserved.

Form 50003700 (8-23-18)	Page 2 of 12	ALTA Commitment for Title Insurance (8-1-16)
		California

#### 6. LIABILITY OF THE COMPANY MUST BE BASED ON THIS COMMITMENT

- (a) Only a Proposed Insured identified in Schedule A, and no other person, may make a claim under this Commitment.
- (b) Any claim must be based in contract and must be restricted solely to the terms and provisions of this Commitment.
- (c) Until the Policy is issued, this Commitment, as last revised, is the exclusive and entire agreement between the parties with respect to the subject matter of this Commitment and supersedes all prior commitment negotiations, representations, and proposals of any kind, whether written or oral, express or implied, relating to the subject matter of this Commitment.
- (d) The deletion or modification of any Schedule B, Part II—Exception does not constitute an agreement or obligation to provide coverage beyond the terms and provisions of this Commitment or the Policy.
- (e) Any amendment or endorsement to this Commitment must be in writing and authenticated by a person authorized by the Company.
- (f) When the Policy is issued, all liability and obligation under this Commitment will end and the Company's only liability will be under the Policy.

#### 7. IF THIS COMMITMENT HAS BEEN ISSUED BY AN ISSUING AGENT

The issuing agent is the Company's agent only for the limited purpose of issuing title insurance commitments and policies. The issuing agent is not the Company's agent for the purpose of providing closing or settlement services.

#### 8. PRO-FORMA POLICY

The Company may provide, at the request of a Proposed Insured, a pro-forma policy illustrating the coverage that the Company may provide. A pro-forma policy neither reflects the status of Title at the time that the pro-forma policy is delivered to a Proposed Insured, nor is it a commitment to insure.

#### 9. ARBITRATION

Arbitration provision intentionally removed.

This page is only a part of a 2016 ALTA® Commitment for Title Insurance issued by First American Title Insurance Company. This Commitment is not valid without the Notice; the Commitment to Issue Policy; the Commitment Conditions; Schedule A; Schedule B, Part I-Requirements; Schedule B, Part II-Exceptions.

#### Copyright 2006-2016 American Land Title Association. All rights reserved.

Form 50003700 (8-23-18)	Page 3 of 12	ALTA Commitment for Title Insurance (8-1-16)
		California

### **Schedule A**

#### ALTA Commitment for Title Insurance

ISSUED BY

#### **First American Title Insurance Company**

File No: NCS-1044471-ONT1

#### Transaction Identification Data for reference only:

Issuing Agent: First American Title Insurance Company National Issuing Office: 3281 E Guasti Road, Suite 440, Ontario,

Commercial Services

Commitment No.: NCS-1044471-ONT1

Property Address: 21891 Bay Avenue, Moreno Valley, CA

Revision No.:

Issuing Office File No.: NCS-1044471-ONT1

Escrow Officer/Assistant: /

Phone: / Email: /

Title Officer/Assistant: Greg Franke/Erin West

Phone: (909)510-6200/(909)510-6215

Email: gfranke@firstam.com/ewest@firstam.com

#### **SCHEDULE A**

- Commitment Date: December 11, 2020 at 7:30 AM 1.
- 2. Policy to be issued:
  - (a) ≥ 2006 ALTA® Standard Owner Policy Proposed Insured: To Be Determined

Proposed Policy Amount: \$ To Be Determined

(b) □ ALTA® Policy Proposed Insured:

Proposed Policy Amount: \$

(c) □ 2006 ALTA® Policy Proposed Insured:

Proposed Policy Amount: \$

3. The estate or interest in the Land described or referred to in this Commitment is

Fee

4. The Title is, at the Commitment Date, vested in:

> Jagan N. Bansal and Madhu B. Bansal, or the Survivor of them, Trustees or Successor Trustees U/D/T March 11, 1998 FBO The Bansal Family

5. The Land is described as follows:

See Exhibit "A" attached hereto and made a part hereof

This page is only a part of a 2016 ALTA® Commitment for Title Insurance issued by First American Title Insurance Company. This Commitment is not valid without the Notice; the Commitment to Issue Policy; the Commitment Conditions; Schedule A; Schedule B, Part I-Requirements; Schedule B, Part II-Exceptions.

#### Copyright 2006-2016 American Land Title Association. All rights reserved.

The use of this Form (or any derivative thereof) is restricted to ALTA licensees and ALTA members in good standing as of the date of use. All other uses are prohibited. Reprinted under license from the American Land Title Association.

Form 50003700 (8-23-18) Page 4 of 12 ALTA Commitment for Title Insurance (8-1-16) California

#### **ALTA Commitment for Title Insurance**

ISSUED BY

#### **First American Title Insurance Company**

File No: NCS-1044471-ONT1

Commitment No.: NCS-1044471-ONT1

#### **SCHEDULE B, PART I**

#### Requirements

All of the following Requirements must be met:

- A. The Proposed Insured must notify the Company in writing of the name of any party not referred to in this Commitment who will obtain an interest in the Land or who will make a loan on the Land. The Company may then make additional Requirements or Exceptions.
- B. Pay the agreed amount for the estate or interest to be insured.
- C. Pay the premiums, fees, and charges for the Policy to the Company.
- D. Documents satisfactory to the Company that convey the Title or create the Mortgage to be insured, or both, must be properly authorized, executed, delivered, and recorded in the Public Records.
- E. Releases(s) or Reconveyance(s) of Item(s): 18 through 20
- F. Other: None
- G. You must give us the following information:
  - a. Any off record leases, surveys, etc.
  - b. Statement(s) of Identity, all parties.
  - c. Other:

With respect to the trust referred to in the vesting:

- a. A certification pursuant to Section 18100.5 of the California Probate Code in a form satisfactory to the Company.
- b. Copies of those excerpts from the original trust documents and amendments thereto which designate the trustee and confer upon the trustee the power to act in the pending transaction.
- c. Other requirements which the Company may impose following its review of the material required herein and other information which the Company may require.

The following additional requirements, as indicated by "X", must be met:

[X] H. Provide information regarding any off-record matters, which may include, but are not limited to: leases, recent works of improvement, or commitment statements in effect under the Environmental Responsibility Acceptance Act, Civil Code Section 850, et seq.

This page is only a part of a 2016 ALTA® Commitment for Title Insurance issued by First American Title Insurance Company. This Commitment is not valid without the Notice; the Commitment to Issue Policy; the Commitment Conditions; Schedule B, Part I-Requirements; Schedule B, Part II-Exceptions.

#### Copyright 2006-2016 American Land Title Association. All rights reserved.

The use of this Form (or any derivative thereof) is restricted to ALTA licensees and ALTA members in good standing as of the date of use. All other uses are prohibited. Reprinted under license from the American Land Title Association.

Form 50003700 (8-23-18) Page 5 of 12 ALTA Commitment for Title Insurance (8-1-16)
California

necessary. П I. An ALTA/NSPS survey of recent date, which complies with the current minimum standard detail requirements for ALTA/NSPS land title surveys, must be submitted to the Company for review. This Commitment will then be subject to such further exceptions and/or requirements as may be deemed necessary. The following LLC documentation is required from: П (i) a copy of the Articles of Organization (ii) a copy of the Operating Agreement, if applicable (iii) a Certificate of Good Standing and/or other evidence of current Authority to Conduct Business within the State (iv) express Company Consent to the current transaction []K. The following partnership documentation is required: (i) a copy of the partnership agreement, including all applicable amendments thereto (ii) a Certificate of Good Standing and/or other evidence of current Authority to Conduct Business within the State (iii) express Partnership Consent to the current transaction П L. The following corporation documentation is required: (i) a copy of the Articles of Incorporation (ii) a copy of the Bylaws, including all applicable Amendments thereto (iii) a Certificate of Good Standing and/or other evidence of current Authority to Conduct Business within the State (iv) express Corporate Resolution consenting to the current transaction П M. Based upon the Company's review of that certain partnership/operating agreement dated **Not disclosed** for the proposed insured herein, the following requirements must be met: Any further amendments to said agreement must be submitted to the Company, together with an affidavit from one of the general partners or members stating that it is a true copy, that said partnership or limited liability company is in full force and effect, and that there have been no further amendments to the agreement. This Commitment will then be subject to such further requirements as may be deemed necessary. П N. A copy of the complete lease, as referenced in Schedule A, #3 herein, together with any amendments and/or assignments thereto, must be submitted to the Company for review, along with an affidavit executed by the present lessee stating that it is a true copy, that the lease is in full force and effect, and that there have been no further amendments to the lease. This Commitment will then be subject to such further requirements as may be deemed necessary.

The Company's Owner's Affidavit form (as provided by the company) must be completed and submitted prior to close in order to satisfy this requirement. This Commitment will then be subject to such further exceptions and/or requirements as may be deemed

This page is only a part of a 2016 ALTA® Commitment for Title Insurance issued by First American Title Insurance Company. This Commitment is not valid without the Notice; the Commitment to Issue Policy; the Commitment Conditions; Schedule A; Schedule B, Part I-Requirements; Schedule B, Part II-Exceptions.

#### Copyright 2006-2016 American Land Title Association. All rights reserved.

[X]	0.	Approval from the Company's Underwriting Department must be obtained for issuance of the policy contemplated herein and any endorsements requested thereunder. This Commitment will then be subject to such further requirements as may be required to obtain such approval.
[]	P.	Potential additional requirements, if ALTA Extended coverage is contemplated hereunder, and work on the land has commenced prior to close, some or all of the following requirements, and any other requirements which may be deemed necessary, may need to be met:
[]	Q.	The Company's "Indemnity Agreement I" must be executed by the appropriate parties.
[]	R.	Financial statements from the appropriate parties must be submitted to the Company for review.
[]	S.	A copy of the construction contract must be submitted to the Company for review.
[]	T.	An inspection of the Land must be performed by the Company for verification of the phase of construction.
[]	U.	The Company's "Mechanic's Lien Risk Addendum" form must be completed by a Company employee, based upon information furnished by the appropriate parties involved.

This page is only a part of a 2016 ALTA® Commitment for Title Insurance issued by First American Title Insurance Company. This Commitment is not valid without the Notice; the Commitment to Issue Policy; the Commitment Conditions; Schedule A; Schedule B, Part I-Requirements; Schedule B, Part II-Exceptions.

#### Copyright 2006-2016 American Land Title Association. All rights reserved.

### Schedule BI & BII (Cont.)

**ALTA Commitment for Title Insurance** 

**ISSUED BY** 

#### **First American Title Insurance Company**

File No: NCS-1044471-ONT1

Commitment No.: NCS-1044471-ONT1

#### **SCHEDULE B, PART II**

#### **Exceptions**

THIS COMMITMENT DOES NOT REPUBLISH ANY COVENANT, CONDITION, RESTRICTION, OR LIMITATION CONTAINED IN ANY DOCUMENT REFERRED TO IN THIS COMMITMENT TO THE EXTENT THAT THE SPECIFIC COVENANT, CONDITION, RESTRICTION, OR LIMITATION VIOLATES STATE OR FEDERAL LAW BASED ON RACE, COLOR, RELIGION, SEX, SEXUAL ORIENTATION, GENDER IDENTITY, HANDICAP, FAMILIAL STATUS, OR NATIONAL ORIGIN.

The Policy will not insure against loss or damage resulting from the terms and provisions of any lease or easement identified in Schedule A, and will include the following Exceptions unless cleared to the satisfaction of the Company:

- 1. Any defect, lien, encumbrance, adverse claim, or other matter that appears for the first time in the Public Records or is created, attaches, or is disclosed between the Commitment Date and the date on which all of the Schedule B, Part I-Requirements are met.
- 2. (a) Taxes or assessments that are not shown as existing liens by the records of any taxing authority that levies taxes or assessments on real property or by the Public Records; (b) proceedings by a public agency that may result in taxes or assessments, or notices of such proceedings, whether or not shown by the records of such agency or by the Public Records.
- 3. Any facts, rights, interests, or claims that are not shown by the Public Records but that could be ascertained by an inspection of the Land or that may be asserted by persons in possession of the Land.
- 4. Easements, liens or encumbrances, or claims thereof, not shown by the Public Records.
- 5. Any encroachment, encumbrance, violation, variation, or adverse circumstance affecting the Title that would be disclosed by an accurate and complete land survey of the Land and not shown by the Public Records.
- 6. (a) Unpatented mining claims; (b) reservations or exceptions in patents or in Acts authorizing the issuance thereof; (c) water rights, claims or title to water, whether or not the matters excepted under (a), (b), or (c) are shown by the Public Records.

This page is only a part of a 2016 ALTA® Commitment for Title Insurance issued by First American Title Insurance Company. This Commitment is not valid without the Notice; the Commitment to Issue Policy; the Commitment Conditions; Schedule B, Part I-Requirements; Schedule B, Part II-Exceptions.

#### Copyright 2006-2016 American Land Title Association. All rights reserved.

Form 50003700 (8-23-18)	Page 8 of 12	ALTA Commitment for Title Insurance (8-1-16)
		California

7. General and special taxes and assessments for the fiscal year 2020-2021.

First Installment: \$5,027.31, DELINQUENT

Penalty: \$502.73

Second Installment: \$5,027.31, OPEN

Penalty: \$0.00 Tax Rate Area: 021-006 A. P. No.: 263-230-003

- 8. A notice of assessment recorded December 27, 1996 as Instrument No. <u>1996-486483</u> of Official Records, executed by Alicia Chavez, City Clerk.
- 9. The lien of supplemental taxes, if any, assessed pursuant to Chapter 3.5 commencing with Section 75 of the California Revenue and Taxation Code.
- 10. A right of way granted to the Southern Sierras Power Company to erect and maintain its poles or other supports with wires and fixtures thereon along, over, across and upon said property, as set out in an agreement recorded December 20, 1926 in Book 698, Page 298 of Deeds, a lease recorded December 20, 1926 in Book 11, Page 450 of Leases, a deed recorded December 21, 1926 in Book 698, Page 313 of Deeds of Riverside County, California, and a deed recorded December 4, 1931 in Book 69, Page 67 of Official Records of Riverside County, California, together with any other rights of way and easements referred to in said instruments and as shown on plats or maps attached to and made a part of said agreement and said deeds.
- 11. Rights of way, conditions, and restrictions, with reversion of title upon violation thereof, as set out in a deed from Edgemont Ranch Company, a Corporation, recorded May 27, 1927 in <a href="Book 716">Book 716</a>, <a href="Page">Page</a></a>
  541 of Deeds, records of Riverside County, California.
- 12. The terms and provisions contained in the document entitled "Declaration of Trust" recorded July 08, 1930 in Book 869 of Deeds, Page 42.
- 13. An easement for perpetual right of way, right to construct maintain and operate therein or thereon drainage pipes or conduits, necessary water and sewage and incidental purposes, recorded April 28, 1933 as Book 120, Page 490 of Official Records.

In Favor of: Box Springs Mutual Water Company, A Corporation, its successors and

assigns

Affects: as described therein

14. Covenants, conditions, restrictions and easements in the document recorded March 04, 1935 as Book 217, Page 546 of Official Records, which provide that a violation thereof shall not defeat or render invalid the lien of any first mortgage or deed of trust made in good faith and for value, but deleting any covenant, condition, or restriction, if any, indicating a preference, limitation, or discrimination based on race, color, religion, sex, gender, gender identity, gender expression, sexual orientation, familial status, marital status, disability, handicap, veteran or military status, genetic information, national origin, source of income as defined in subdivision (p) of Section 12955, or ancestry, to the extent that such covenants, conditions or restrictions violate applicable state or federal laws. Lawful restrictions under state and federal law on the age of occupants in senior housing or housing for older persons shall not be construed as restrictions based on familial status.

This page is only a part of a 2016 ALTA® Commitment for Title Insurance issued by First American Title Insurance Company. This Commitment is not valid without the Notice; the Commitment to Issue Policy; the Commitment Conditions; Schedule A; Schedule B, Part I-Requirements; Schedule B, Part II-Exceptions.

#### Copyright 2006-2016 American Land Title Association. All rights reserved.

Form 50003700 (8-23-18)	Page 9 of 12	ALTA Commitment for Title Insurance (8-1-16)
0111 30003700 (0 23 10)	age 5 of 12	ALTA Communication fractionalistic (6.1.16)
		California
		California

15. An easement for pipelines and incidental purposes, recorded August 22, 1963 as Instrument No. 88734 of Official Records.

In Favor of: Southern California Gas Company

Affects: as described therein

16. An easement for sewer pipeline and incidental purposes, recorded May 06, 1964 as Instrument No. 56196 of Official Records.

In Favor of: Edgemont Community Services District

Affects: as described therein

17. An easement for sewer pipeline and incidental purposes, recorded May 06, 1964 as Instrument No. 56197 of Official Records.

In Favor of: Edgemont Community Services District

Affects: as described therein

- 18. Any lien, assessment, and /or violation or enforcement of any law, ordinance, permit or governmental regulation arising from the document entitled Notice of Code Violation Non Compliance recorded July 29, 1996 as Instrument No. 1996-282331 of Official Records.
- 19. Any lien, assessment, and /or violation or enforcement of any law, ordinance, permit or governmental regulation arising from the document entitled Notice of Code Violation Non Compliance recorded August 15, 2003 as Instrument No. <a href="2003-624699">2003-624699</a> of Official Records.
- 20. Any lien, assessment, and /or violation or enforcement of any law, ordinance, permit or governmental regulation arising from the document entitled Notice of Code Violation Non Compliance recorded October 26, 2006 as Instrument No. 2006-788459 of Official Records.
- 21. Water rights, claims or title to water, whether or not shown by the Public Records.
- 22. We find no outstanding voluntary liens of record affecting subject property. An inquiry should be made concerning the existence of any unrecorded lien or other indebtedness which could give rise to any security interest in the subject property.
- 23. Rights of parties in possession.

This page is only a part of a 2016 ALTA® Commitment for Title Insurance issued by First American Title Insurance Company. This Commitment is not valid without the Notice; the Commitment to Issue Policy; the Commitment Conditions; Schedule A; Schedule B, Part I-Requirements; Schedule B, Part II-Exceptions.

#### Copyright 2006-2016 American Land Title Association. All rights reserved.

Form 50003700 (8-23-18)	Page 10 of 12	ALTA Commitment for Title Insurance (8-1-16)
ILO[[[[ 20002\00 (0-52-10]	Page 10 Of 12	
	- 3	
		California
		California

#### **INFORMATIONAL NOTES**

ALERT - CA Senate Bill 2 imposes an additional fee of \$75 up to \$225 at the time of recording on certain transactions effective January 1, 2018. Please contact your First American Title representative for more information on how this may affect your closing.

NOTE to proposed insured lender only: No Private transfer fee covenant, as defined in Federal Housing Finance Agency Final Rule 12 CFR Part 1228, that was created and first appears in the Public Records on or after February 8, 2011, encumbers the Title except as follows: None

- According to the latest available equalized assessment roll in the office of the county tax assessor, there is located on the land a(n) Multiple Family Residence known as 21891 Bay Avenue, Moreno Valley, CA.
- 2. According to the public records, there has been no conveyance of the land within a period of twenty-four months prior to the date of this report, except as follows:

None

3. This preliminary report/commitment was prepared based upon an application for a policy of title insurance that identified land by street address or assessor's parcel number only. It is the responsibility of the applicant to determine whether the land referred to herein is in fact the land that is to be described in the policy or policies to be issued.

The map attached, if any, may or may not be a survey of the land depicted thereon. First American Title Insurance Company expressly disclaims any liability for loss or damage which may result from reliance on this map except to the extent coverage for such loss or damage is expressly provided by the terms and provisions of this Commitment or the Policy, if any, to which the map is attached.

This page is only a part of a 2016 ALTA® Commitment for Title Insurance issued by First American Title Insurance Company. This Commitment is not valid without the Notice; the Commitment to Issue Policy; the Commitment Conditions; Schedule A; Schedule B, Part I-Requirements; Schedule B, Part II-Exceptions.

#### Copyright 2006-2016 American Land Title Association. All rights reserved.

The use of this Form (or any derivative thereof) is restricted to ALTA licensees and ALTA members in good standing as of the date of use. All other uses are prohibited. Reprinted under license from the American Land Title Association.

Form 50003700 (8-23-18)

Page 11 of 12



ISSUED BY

#### **First American Title Insurance Company**

File No: NCS-1044471-ONT1

File No.: NCS-1044471-ONT1

The Land referred to herein below is situated in the City of Moreno Valley, County of Riverside, State of California, and is described as follows:

THE WEST ONE-HALF OF LOT 34 OF EDGEMONT NO. 2, AS SHOWN BY MAP ON FILE IN <u>BOOK 12 PAGE 19</u> OF MAPS, RECORDS OF RIVERSIDE COUNTY, CALIFORNIA;

EXCEPTING THEREFROM THE SOUTHERLY 50 FEET THEREOF CONVEYED AND DEDICATED TO THE PUBLIC FOR ROAD PURPOSES IN DEED RECORDED JANUARY 24, 1964 IN BOOK 3592 PAGE 514 OF OFFICIAL RECORDS OF RIVERSIDE COUNTY CALIFORNIA.

For conveyancing purposes only: APN 263-230-003

This page is only a part of a 2016 ALTA® Commitment for Title Insurance issued by First American Title Insurance Company. This Commitment is not valid without the Notice; the Commitment to Issue Policy; the Commitment Conditions; Schedule B, Part I-Requirements; Schedule B, Part II-Exceptions.

#### Copyright 2006-2016 American Land Title Association. All rights reserved.

#### **ALTA Commitment for Title Insurance**

**ISSUED BY** 

#### **First American Title Insurance Company**

File No: NCS-1015359-ONT1

# COMMITMENT FOR TITLE INSURANCE Issued By

#### FIRST AMERICAN TITLE INSURANCE COMPANY

#### **NOTICE**

**IMPORTANT-READ CAREFULLY:** THIS COMMITMENT IS AN OFFER TO ISSUE ONE OR MORE TITLE INSURANCE POLICIES. ALL CLAIMS OR REMEDIES SOUGHT AGAINST THE COMPANY INVOLVING THE CONTENT OF THIS COMMITMENT OR THE POLICY MUST BE BASED SOLELY IN CONTRACT.

THIS COMMITMENT IS NOT AN ABSTRACT OF TITLE, REPORT OF THE CONDITION OF TITLE, LEGAL OPINION, OPINION OF TITLE, OR OTHER REPRESENTATION OF THE STATUS OF TITLE. THE PROCEDURES USED BY THE COMPANY TO DETERMINE INSURABILITY OF THE TITLE, INCLUDING ANY SEARCH AND EXAMINATION, ARE PROPRIETARY TO THE COMPANY, WERE PERFORMED SOLELY FOR THE BENEFIT OF THE COMPANY, AND CREATE NO EXTRACONTRACTUAL LIABILITY TO ANY PERSON, INCLUDING A PROPOSED INSURED.

THE COMPANY'S OBLIGATION UNDER THIS COMMITMENT IS TO ISSUE A POLICY TO A PROPOSED INSURED IDENTIFIED IN SCHEDULE A IN ACCORDANCE WITH THE TERMS AND PROVISIONS OF THIS COMMITMENT. THE COMPANY HAS NO LIABILITY OR OBLIGATION INVOLVING THE CONTENT OF THIS COMMITMENT TO ANY OTHER PERSON.

#### **COMMITMENT TO ISSUE POLICY**

Subject to the Notice; Schedule B, Part I-Requirements; Schedule B, Part II-Exceptions; and the Commitment Conditions, *First American Title Insurance Company*, a Nebraska Corporation (the "Company"), commits to issue the Policy according to the terms and provisions of this Commitment. This Commitment is effective as of the Commitment Date shown in Schedule A for each Policy described in Schedule A, only when the Company has entered in Schedule A both the specified dollar amount as the Proposed Policy Amount and the name of the Proposed Insured.

If all of the Schedule B, Part I-Requirements have not been met within six months after the Commitment Date, this Commitment terminates and the Company's liability and obligation end.

First American Title Insurance Company

Dennis J. Gilmore, President

Greg L. Smith, Secretary

Duy L Smuth

If this jacket was created electronically, it constitutes an original document.

This page is only a part of a 2016 ALTA® Commitment for Title Insurance issued by First American Title Insurance Company. This Commitment is not valid without the Notice; the Commitment to Issue Policy; the Commitment Conditions; Schedule A; Schedule B, Part I-Requirements; Schedule B, Part II-Exceptions.

Copyright 2006-2016 American Land Title Association. All rights reserved.

Form 50003700 (8-23-18)	Page 1 of 11	ALTA Commitment for Title Insurance (8-1-16)
		California

#### **COMMITMENT CONDITIONS**

#### 1. DEFINITIONS

- (a) "Knowledge" or "Known": Actual or imputed knowledge, but not constructive notice imparted by the Public Records.
- (b) "Land": The land described in Schedule A and affixed improvements that by law constitute real property. The term "Land" does not include any property beyond the lines of the area described in Schedule A, nor any right, title, interest, estate, or easement in abutting streets, roads, avenues, alleys, lanes, ways, or waterways, but this does not modify or limit the extent that a right of access to and from the Land is to be insured by the Policy.
- (c) "Mortgage": A mortgage, deed of trust, or other security instrument, including one evidenced by electronic means authorized by law.
- (d) "Policy": Each contract of title insurance, in a form adopted by the American Land Title Association, issued or to be issued by the Company pursuant to this Commitment.
- (e) "Proposed Insured": Each person identified in Schedule A as the Proposed Insured of each Policy to be issued pursuant to this Commitment.
- (f) "Proposed Policy Amount": Each dollar amount specified in Schedule A as the Proposed Policy Amount of each Policy to be issued pursuant to this Commitment.
- (g) "Public Records": Records established under state statutes at the Commitment Date for the purpose of imparting constructive notice of matters relating to real property to purchasers for value and without Knowledge.
- (h) "Title": The estate or interest described in Schedule A.
- 2. If all of the Schedule B, Part I—Requirements have not been met within the time period specified in the Commitment to Issue Policy, this Commitment terminates and the Company's liability and obligation end.
- 3. The Company's liability and obligation is limited by and this Commitment is not valid without:
  - (a) the Notice;
  - (b) the Commitment to Issue Policy;
  - (c) the Commitment Conditions;
  - (d) Schedule A;
  - (e) Schedule B, Part I—Requirements; and
  - (f) Schedule B, Part II—Exceptions.

#### 4. COMPANY'S RIGHT TO AMEND

The Company may amend this Commitment at any time. If the Company amends this Commitment to add a defect, lien, encumbrance, adverse claim, or other matter recorded in the Public Records prior to the Commitment Date, any liability of the Company is limited by Commitment Condition 5. The Company shall not be liable for any other amendment to this Commitment.

#### 5. LIMITATIONS OF LIABILITY

- (a) The Company's liability under Commitment Condition 4 is limited to the Proposed Insured's actual expense incurred in the interval between the Company's delivery to the Proposed Insured of the Commitment and the delivery of the amended Commitment, resulting from the Proposed Insured's good faith reliance to:
  - (i) comply with the Schedule B, Part I—Requirements;
  - (ii) eliminate, with the Company's written consent, any Schedule B, Part II—Exceptions; or
  - (iii) acquire the Title or create the Mortgage covered by this Commitment.
- (b) The Company shall not be liable under Commitment Condition 5(a) if the Proposed Insured requested the amendment or had Knowledge of the matter and did not notify the Company about it in writing.
- (c) The Company will only have liability under Commitment Condition 4 if the Proposed Insured would not have incurred the expense had the Commitment included the added matter when the Commitment was first delivered to the Proposed Insured.
- (d) The Company's liability shall not exceed the lesser of the Proposed Insured's actual expense incurred in good faith and described in Commitment Conditions 5(a)(i) through 5(a)(iii) or the Proposed Policy Amount.
- (e) The Company shall not be liable for the content of the Transaction Identification Data, if any.
- (f) In no event shall the Company be obligated to issue the Policy referred to in this Commitment unless all of the Schedule B, Part I—Requirements have been met to the satisfaction of the Company.
- (g) In any event, the Company's liability is limited by the terms and provisions of the Policy.

This page is only a part of a 2016 ALTA® Commitment for Title Insurance issued by First American Title Insurance Company. This Commitment is not valid without the Notice; the Commitment to Issue Policy; the Commitment Conditions; Schedule A; Schedule B, Part I-Requirements; Schedule B, Part II-Exceptions.

#### Copyright 2006-2016 American Land Title Association. All rights reserved.

F	orm 50003700 (8-23-18)	Page 2 of 11	ALTA Commitment for Title Insurance (8-1-16)
			California

#### 6. LIABILITY OF THE COMPANY MUST BE BASED ON THIS COMMITMENT

- (a) Only a Proposed Insured identified in Schedule A, and no other person, may make a claim under this Commitment.
- (b) Any claim must be based in contract and must be restricted solely to the terms and provisions of this Commitment.
- (c) Until the Policy is issued, this Commitment, as last revised, is the exclusive and entire agreement between the parties with respect to the subject matter of this Commitment and supersedes all prior commitment negotiations, representations, and proposals of any kind, whether written or oral, express or implied, relating to the subject matter of this Commitment.
- (d) The deletion or modification of any Schedule B, Part II—Exception does not constitute an agreement or obligation to provide coverage beyond the terms and provisions of this Commitment or the Policy.
- (e) Any amendment or endorsement to this Commitment must be in writing and authenticated by a person authorized by the Company.
- (f) When the Policy is issued, all liability and obligation under this Commitment will end and the Company's only liability will be under the Policy.

#### 7. IF THIS COMMITMENT HAS BEEN ISSUED BY AN ISSUING AGENT

The issuing agent is the Company's agent only for the limited purpose of issuing title insurance commitments and policies. The issuing agent is not the Company's agent for the purpose of providing closing or settlement services.

#### 8. PRO-FORMA POLICY

The Company may provide, at the request of a Proposed Insured, a pro-forma policy illustrating the coverage that the Company may provide. A pro-forma policy neither reflects the status of Title at the time that the pro-forma policy is delivered to a Proposed Insured, nor is it a commitment to insure.

#### 9. ARBITRATION

Arbitration provision intentionally removed.

This page is only a part of a 2016 ALTA® Commitment for Title Insurance issued by First American Title Insurance Company. This Commitment is not valid without the Notice; the Commitment to Issue Policy; the Commitment Conditions; Schedule B, Part I-Requirements; Schedule B, Part II-Exceptions.

#### Copyright 2006-2016 American Land Title Association. All rights reserved.

Form 50003700 (8-23-18)	Page 3 of 11	ALTA Commitment for Title Insurance (8-1-16)
		California

### **Schedule A**

#### **ALTA Commitment for Title Insurance**

ISSUED BY

#### **First American Title Insurance Company**

File No: NCS-1015359-ONT1

#### Transaction Identification Data for reference only:

Issuing Agent: First American Title Insurance Company National Issuing Office: 3281 E Guasti Road, Suite 440, Ontario,

**Commercial Services** 

Commitment No.: NCS-1015359-ONT1

Property Address: Vacant Land, Moreno Valley, CA

Revision No.: 01

^A 01761

CA 91761

Issuing Office File No.: NCS-1015359-ONT1

Escrow Officer/Assistant: Kelly Simoneau/Lori Allison

Phone: (909)510-6206/(909)510-6214

Email: ksimoneau@firstam.com/loallison@firstam.com

Title Officer/Assistant: Greg Franke/Erin West

Phone: (909)510-6200/(909)510-6215

Email: gfranke@firstam.com/ewest@firstam.com

#### **SCHEDULE A**

- 1. Commitment Date: October 01, 2020 at 8:00 AM
- 2. Policy to be issued:
  - (a) ⊠ 2006 ALTA® Standard Owner Policy Proposed Insured: To Be Determined Proposed Policy Amount: \$ 1,350,000.00
  - (b) ☐ 2006 ALTA® Policy Proposed Insured:

Proposed Policy Amount: \$

(c) ☐ 2006 ALTA® Policy Proposed Insured:

Proposed Policy Amount: \$

3. The estate or interest in the Land described or referred to in this Commitment is

Fee

4. The Title is, at the Commitment Date, vested in:

Kelly's Legacy LLC, a California limited liability company

5. The Land is described as follows:

See Exhibit "A" attached hereto and made a part hereof

This page is only a part of a 2016 ALTA® Commitment for Title Insurance issued by First American Title Insurance Company. This Commitment is not valid without the Notice; the Commitment to Issue Policy; the Commitment Conditions; Schedule B, Part I-Requirements; Schedule B, Part II-Exceptions.

#### Copyright 2006-2016 American Land Title Association. All rights reserved.

The use of this Form (or any derivative thereof) is restricted to ALTA licensees and ALTA members in good standing as of the date of use. All other uses are prohibited. Reprinted under license from the American Land Title Association.

Form 50003700 (8-23-18) Page 4 of 11 ALTA Commitment for Title Insurance (8-1-16)
California

#### **ALTA Commitment for Title Insurance**

ISSUED BY

#### **First American Title Insurance Company**

File No: NCS-1015359-ONT1

Commitment No.: NCS-1015359-ONT1

#### **SCHEDULE B, PART I**

#### Requirements

All of the following Requirements must be met:

- A. The Proposed Insured must notify the Company in writing of the name of any party not referred to in this Commitment who will obtain an interest in the Land or who will make a loan on the Land. The Company may then make additional Requirements or Exceptions.
- B. Pay the agreed amount for the estate or interest to be insured.
- C. Pay the premiums, fees, and charges for the Policy to the Company.
- D. Documents satisfactory to the Company that convey the Title or create the Mortgage to be insured, or both, must be properly authorized, executed, delivered, and recorded in the Public Records.
- E. Releases(s) or Reconveyance(s) of Item(s): None
- F. Other: None
- G. You must give us the following information:
  - a. Any off record leases, surveys, etc.
  - b. Statement(s) of Identity, all parties.
  - c. Other: None

The following additional requirements, as indicated by "X", must be met:

[X] H. Provide information regarding any off-record matters, which may include, but are not limited to: leases, recent works of improvement, or commitment statements in effect under the Environmental Responsibility Acceptance Act, Civil Code Section 850, et seq.

The Company's Owner's Affidavit form (as provided by the company) must be completed and submitted prior to close in order to satisfy this requirement. This Commitment will then be subject to such further exceptions and/or requirements as may be deemed necessary.

[] I. An ALTA/NSPS survey of recent date, which complies with the current minimum standard detail requirements for ALTA/NSPS land title surveys, must be submitted to the Company for review. This Commitment will then be subject to such further exceptions and/or requirements as may be deemed necessary.

This page is only a part of a 2016 ALTA® Commitment for Title Insurance issued by First American Title Insurance Company. This Commitment is not valid without the Notice; the Commitment to Issue Policy; the Commitment Conditions; Schedule B, Part I-Requirements; Schedule B, Part II-Exceptions.

#### Copyright 2006-2016 American Land Title Association. All rights reserved.

Form 50003700 (8-23-18)	Page 5 of 11	ALTA Commitment for Title Insurance (8-1-16)
		California

[^]	J.	The following LLC documentation is required from:
		<ul> <li>(i) a copy of the Articles of Organization</li> <li>(ii) a copy of the Operating Agreement, if applicable</li> <li>(iii) a Certificate of Good Standing and/or other evidence of current Authority to Conduct Business within the State</li> <li>(iv) express Company Consent to the current transaction</li> </ul>
[]	K.	The following partnership documentation is required:
		(i) a copy of the partnership agreement, including all applicable amendments thereto (ii) a Certificate of Good Standing and/or other evidence of current Authority to Conduct Business within the State (iii) express Partnership Consent to the current transaction
[]	L.	The following corporation documentation is required:
		<ul> <li>(i) a copy of the Articles of Incorporation</li> <li>(ii) a copy of the Bylaws, including all applicable Amendments thereto</li> <li>(iii) a Certificate of Good Standing and/or other evidence of current Authority to Conduct Business within the State</li> <li>(iv) express Corporate Resolution consenting to the current transaction</li> </ul>
[X]	M.	Based upon the Company's review of that certain partnership/operating agreement dated <b>Not disclosed</b> for the proposed insured herein, the following requirements must be met: Any further amendments to said agreement must be submitted to the Company, together with an affidavit from one of the general partners or members stating that it is a true copy, that said partnership or limited liability company is in full force and effect, and that there have been no further amendments to the agreement. This Commitment will then be subject to such further requirements as may be deemed necessary.
	N.	A copy of the complete lease, as referenced in Schedule A, #3 herein, together with any amendments and/or assignments thereto, must be submitted to the Company for review, along with an affidavit executed by the present lessee stating that it is a true copy, that the lease is in full force and effect, and that there have been no further amendments to the lease. This Commitment will then be subject to such further requirements as may be deemed necessary.
[X]	0.	Approval from the Company's Underwriting Department must be obtained for issuance of the policy contemplated herein and any endorsements requested thereunder. This Commitment will then be subject to such further requirements as may be required to obtain such approval.
[]	P.	Potential additional requirements, if ALTA Extended coverage is contemplated hereunder, and work on the land has commenced prior to close, some or all of the following requirements, and any other requirements which may be deemed necessary, may need to be met:
[]	Q.	The Company's "Indemnity Agreement I" must be executed by the appropriate parties.

This page is only a part of a 2016 ALTA® Commitment for Title Insurance issued by First American Title Insurance Company. This Commitment is not valid without the Notice; the Commitment to Issue Policy; the Commitment Conditions; Schedule A; Schedule B, Part I-Requirements; Schedule B, Part II-Exceptions.

#### Copyright 2006-2016 American Land Title Association. All rights reserved.

The use of this Form (or any derivative thereof) is restricted to ALTA licensees and ALTA members in good standing as of the date of use. All other uses are prohibited. Reprinted under license from the American Land Title Association.

Form 50003700 (8-23-18) Page 6 of 11 ALTA Commitment for Title Insurance (8-1-16)
California

	R.	Financial statements from the appropriate parties must be submitted to the Company for review.
[]	S.	A copy of the construction contract must be submitted to the Company for review.
[]	T.	An inspection of the Land must be performed by the Company for verification of the phase of construction.
[]	U.	The Company's "Mechanic's Lien Risk Addendum" form must be completed by a Company employee, based upon information furnished by the appropriate parties involved.

This page is only a part of a 2016 ALTA® Commitment for Title Insurance issued by First American Title Insurance Company. This Commitment is not valid without the Notice; the Commitment to Issue Policy; the Commitment Conditions; Schedule A; Schedule B, Part I-Requirements; Schedule B, Part II-Exceptions.

#### Copyright 2006-2016 American Land Title Association. All rights reserved.

Form 50003700 (8-23-18)	Page 7 of 11	ALTA Commitment for Title Insurance (8-1-16) California
		Californial

# Schedule BI & BII (Cont.)

ALTA Commitment for Title Insurance

**ISSUED BY** 

# **First American Title Insurance Company**

File No: NCS-1015359-ONT1

Commitment No.: NCS-1015359-ONT1

#### **SCHEDULE B, PART II**

#### **Exceptions**

THIS COMMITMENT DOES NOT REPUBLISH ANY COVENANT, CONDITION, RESTRICTION, OR LIMITATION CONTAINED IN ANY DOCUMENT REFERRED TO IN THIS COMMITMENT TO THE EXTENT THAT THE SPECIFIC COVENANT, CONDITION, RESTRICTION, OR LIMITATION VIOLATES STATE OR FEDERAL LAW BASED ON RACE, COLOR, RELIGION, SEX, SEXUAL ORIENTATION, GENDER IDENTITY, HANDICAP, FAMILIAL STATUS, OR NATIONAL ORIGIN.

The Policy will not insure against loss or damage resulting from the terms and provisions of any lease or easement identified in Schedule A, and will include the following Exceptions unless cleared to the satisfaction of the Company:

- 1. Any defect, lien, encumbrance, adverse claim, or other matter that appears for the first time in the Public Records or is created, attaches, or is disclosed between the Commitment Date and the date on which all of the Schedule B, Part I-Requirements are met.
- 2. (a) Taxes or assessments that are not shown as existing liens by the records of any taxing authority that levies taxes or assessments on real property or by the Public Records; (b) proceedings by a public agency that may result in taxes or assessments, or notices of such proceedings, whether or not shown by the records of such agency or by the Public Records.
- 3. Any facts, rights, interests, or claims that are not shown by the Public Records but that could be ascertained by an inspection of the Land or that may be asserted by persons in possession of the Land.
- 4. Easements, liens or encumbrances, or claims thereof, not shown by the Public Records.
- 5. Any encroachment, encumbrance, violation, variation, or adverse circumstance affecting the Title that would be disclosed by an accurate and complete land survey of the Land and not shown by the Public Records.
- 6. (a) Unpatented mining claims; (b) reservations or exceptions in patents or in Acts authorizing the issuance thereof; (c) water rights, claims or title to water, whether or not the matters excepted under (a), (b), or (c) are shown by the Public Records.
- 7. General and special taxes and assessments for the fiscal year 2020-2021, a lien not yet due or payable.
- 8. The lien of supplemental taxes, if any, assessed pursuant to Chapter 3.5 commencing with Section 75 of the California Revenue and Taxation Code.

This page is only a part of a 2016 ALTA® Commitment for Title Insurance issued by First American Title Insurance Company. This Commitment is not valid without the Notice; the Commitment to Issue Policy; the Commitment Conditions; Schedule A; Schedule B, Part I-Requirements; Schedule B, Part II-Exceptions.

#### Copyright 2006-2016 American Land Title Association. All rights reserved.

Form 50003700 (8-23-18)	Page 8 of 11	ALTA Commitment for Title Insurance (8-1-16)
		California

- 9. A right of way granted to The Southern Sierras Power Company, along, over, across and upon all the streets, alleys, highways and public places, and over, along and upon all division property lines of the property herein described (except those property lines which coincide with the boundary lines of the various streets and alleys) as particularly set out in Agreement recorded December 20, 1926 in Book 698 page 298 of Deeds, Lease recorded December 20, 1926 in Book 11 page 450 of Leases, Deed recorded December 21, 1926 in Book 698 page 313 of Deeds and Deed recorded December 4, 1931 in Book 59 page 67 of Official Records, and as shown on plats or maps attached to and made a part of said instruments.
- 10. An easement for perpetual and public highway and incidental purposes, recorded November 05, 2008 as Instrument No. 2008-0587817 of Official Records.

In Favor of: City of Moreno Valley, a municipal corporation

Affects: as described therein

11. An easement for drainage and incidental purposes, recorded November 05, 2008 as Instrument No. 2008-0587818 of Official Records.

In Favor of: City of Moreno Valley Affects: as described therein

12. An easement for ponding and incidental purposes, recorded November 05, 2008 as Instrument No. 2008-0587819 of Official Records.

In Favor of: City of Moreno Valley Affects: as described therein

- 13. We find no outstanding voluntary liens of record affecting subject property. An inquiry should be made concerning the existence of any unrecorded lien or other indebtedness which could give rise to any security interest in the subject property.
- 14. Water rights, claims or title to water, whether or not shown by the public records.
- 15. Rights of parties in possession.

This page is only a part of a 2016 ALTA® Commitment for Title Insurance issued by First American Title Insurance Company. This Commitment is not valid without the Notice; the Commitment to Issue Policy; the Commitment Conditions; Schedule A; Schedule B, Part I-Requirements; Schedule B, Part II-Exceptions.

#### Copyright 2006-2016 American Land Title Association. All rights reserved.

#### **INFORMATIONAL NOTES**

ALERT - CA Senate Bill 2 imposes an additional fee of \$75 up to \$225 at the time of recording on certain transactions effective January 1, 2018. Please contact your First American Title representative for more information on how this may affect your closing.

1. Taxes for proration purposes only for the fiscal year 2019-2020.

First Installment: \$234.63, PAID
Second Installment: \$234.63, PAID
Tax Rate Area: 021-006
APN: 263-230-025

- 2. The property covered by this report is vacant land.
- 3. According to the public records, there has been no conveyance of the land within a period of twenty-four months prior to the date of this report, except as follows:

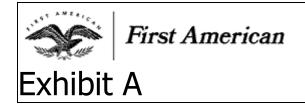
None

4. This preliminary report/commitment was prepared based upon an application for a policy of title insurance that identified land by street address or assessor's parcel number only. It is the responsibility of the applicant to determine whether the land referred to herein is in fact the land that is to be described in the policy or policies to be issued.

The map attached, if any, may or may not be a survey of the land depicted thereon. First American Title Insurance Company expressly disclaims any liability for loss or damage which may result from reliance on this map except to the extent coverage for such loss or damage is expressly provided by the terms and provisions of this Commitment or the Policy, if any, to which the map is attached.

This page is only a part of a 2016 ALTA® Commitment for Title Insurance issued by First American Title Insurance Company. This Commitment is not valid without the Notice; the Commitment to Issue Policy; the Commitment Conditions; Schedule A; Schedule B, Part I-Requirements; Schedule B, Part II-Exceptions.

#### Copyright 2006-2016 American Land Title Association. All rights reserved.



**ISSUED BY** 

# **First American Title Insurance Company**

File No: NCS-1015359-ONT1

File No.: NCS-1015359-ONT1

The Land referred to herein below is situated in the City of Moreno Valley, County of Riverside, State of California, and is described as follows:

LOT 35 OF EDGEMONT 2 AS SHOWN BY MAP ON FILE IN <u>BOOK 12, PAGE 19</u> OF MAPS, RECORDS OF RIVERSIDE COUNTY, CALIFORNIA.

For conveyancing purposes only: APN 263-230-025

This page is only a part of a 2016 ALTA® Commitment for Title Insurance issued by First American Title Insurance Company. This Commitment is not valid without the Notice; the Commitment to Issue Policy; the Commitment Conditions; Schedule B, Part I-Requirements; Schedule B, Part II-Exceptions.

#### Copyright 2006-2016 American Land Title Association. All rights reserved.

# **ALTA Commitment for Title Insurance**

**ISSUED BY** 

# **First American Title Insurance Company**

File No: NCS-1033339-ONT1

# COMMITMENT FOR TITLE INSURANCE Issued By

### FIRST AMERICAN TITLE INSURANCE COMPANY

#### **NOTICE**

**IMPORTANT-READ CAREFULLY:** THIS COMMITMENT IS AN OFFER TO ISSUE ONE OR MORE TITLE INSURANCE POLICIES. ALL CLAIMS OR REMEDIES SOUGHT AGAINST THE COMPANY INVOLVING THE CONTENT OF THIS COMMITMENT OR THE POLICY MUST BE BASED SOLELY IN CONTRACT.

THIS COMMITMENT IS NOT AN ABSTRACT OF TITLE, REPORT OF THE CONDITION OF TITLE, LEGAL OPINION, OPINION OF TITLE, OR OTHER REPRESENTATION OF THE STATUS OF TITLE. THE PROCEDURES USED BY THE COMPANY TO DETERMINE INSURABILITY OF THE TITLE, INCLUDING ANY SEARCH AND EXAMINATION, ARE PROPRIETARY TO THE COMPANY, WERE PERFORMED SOLELY FOR THE BENEFIT OF THE COMPANY, AND CREATE NO EXTRACONTRACTUAL LIABILITY TO ANY PERSON, INCLUDING A PROPOSED INSURED.

THE COMPANY'S OBLIGATION UNDER THIS COMMITMENT IS TO ISSUE A POLICY TO A PROPOSED INSURED IDENTIFIED IN SCHEDULE A IN ACCORDANCE WITH THE TERMS AND PROVISIONS OF THIS COMMITMENT. THE COMPANY HAS NO LIABILITY OR OBLIGATION INVOLVING THE CONTENT OF THIS COMMITMENT TO ANY OTHER PERSON.

#### **COMMITMENT TO ISSUE POLICY**

Subject to the Notice; Schedule B, Part I-Requirements; Schedule B, Part II-Exceptions; and the Commitment Conditions, *First American Title Insurance Company*, a Nebraska Corporation (the "Company"), commits to issue the Policy according to the terms and provisions of this Commitment. This Commitment is effective as of the Commitment Date shown in Schedule A for each Policy described in Schedule A, only when the Company has entered in Schedule A both the specified dollar amount as the Proposed Policy Amount and the name of the Proposed Insured.

If all of the Schedule B, Part I-Requirements have not been met within six months after the Commitment Date, this Commitment terminates and the Company's liability and obligation end.

First American Title Insurance Company

Dennis J. Gilmore, President

Greg L. Smith, Secretary

Duy L Smuth

If this jacket was created electronically, it constitutes an original document.

This page is only a part of a 2016 ALTA® Commitment for Title Insurance issued by First American Title Insurance Company. This Commitment is not valid without the Notice; the Commitment to Issue Policy; the Commitment Conditions; Schedule A; Schedule B, Part I-Requirements; Schedule B, Part II-Exceptions.

Copyright 2006-2016 American Land Title Association. All rights reserved.

The use of this Form (or any derivative thereof) is restricted to ALTA licensees and ALTA members in good standing as of the date of use. All other uses are prohibited. Reprinted under license from the American Land Title Association.

Form 50003700 (8-23-18) Page 1 of 12 ALTA Commitment for Title Insurance (8-1-16)
California

#### **COMMITMENT CONDITIONS**

#### 1. DEFINITIONS

- (a) "Knowledge" or "Known": Actual or imputed knowledge, but not constructive notice imparted by the Public Records.
- (b) "Land": The land described in Schedule A and affixed improvements that by law constitute real property. The term "Land" does not include any property beyond the lines of the area described in Schedule A, nor any right, title, interest, estate, or easement in abutting streets, roads, avenues, alleys, lanes, ways, or waterways, but this does not modify or limit the extent that a right of access to and from the Land is to be insured by the Policy.
- (c) "Mortgage": A mortgage, deed of trust, or other security instrument, including one evidenced by electronic means authorized by law.
- (d) "Policy": Each contract of title insurance, in a form adopted by the American Land Title Association, issued or to be issued by the Company pursuant to this Commitment.
- (e) "Proposed Insured": Each person identified in Schedule A as the Proposed Insured of each Policy to be issued pursuant to this Commitment.
- (f) "Proposed Policy Amount": Each dollar amount specified in Schedule A as the Proposed Policy Amount of each Policy to be issued pursuant to this Commitment.
- (g) "Public Records": Records established under state statutes at the Commitment Date for the purpose of imparting constructive notice of matters relating to real property to purchasers for value and without Knowledge.
- (h) "Title": The estate or interest described in Schedule A.
- 2. If all of the Schedule B, Part I—Requirements have not been met within the time period specified in the Commitment to Issue Policy, this Commitment terminates and the Company's liability and obligation end.
- 3. The Company's liability and obligation is limited by and this Commitment is not valid without:
  - (a) the Notice;
  - (b) the Commitment to Issue Policy;
  - (c) the Commitment Conditions;
  - (d) Schedule A;
  - (e) Schedule B, Part I—Requirements; and
  - (f) Schedule B, Part II—Exceptions.

#### 4. COMPANY'S RIGHT TO AMEND

The Company may amend this Commitment at any time. If the Company amends this Commitment to add a defect, lien, encumbrance, adverse claim, or other matter recorded in the Public Records prior to the Commitment Date, any liability of the Company is limited by Commitment Condition 5. The Company shall not be liable for any other amendment to this Commitment.

#### 5. LIMITATIONS OF LIABILITY

- (a) The Company's liability under Commitment Condition 4 is limited to the Proposed Insured's actual expense incurred in the interval between the Company's delivery to the Proposed Insured of the Commitment and the delivery of the amended Commitment, resulting from the Proposed Insured's good faith reliance to:
  - (i) comply with the Schedule B, Part I—Requirements;
  - (ii) eliminate, with the Company's written consent, any Schedule B, Part II—Exceptions; or
  - (iii) acquire the Title or create the Mortgage covered by this Commitment.
- (b) The Company shall not be liable under Commitment Condition 5(a) if the Proposed Insured requested the amendment or had Knowledge of the matter and did not notify the Company about it in writing.
- (c) The Company will only have liability under Commitment Condition 4 if the Proposed Insured would not have incurred the expense had the Commitment included the added matter when the Commitment was first delivered to the Proposed Insured.
- (d) The Company's liability shall not exceed the lesser of the Proposed Insured's actual expense incurred in good faith and described in Commitment Conditions 5(a)(i) through 5(a)(iii) or the Proposed Policy Amount.
- (e) The Company shall not be liable for the content of the Transaction Identification Data, if any.
- (f) In no event shall the Company be obligated to issue the Policy referred to in this Commitment unless all of the Schedule B, Part I—Requirements have been met to the satisfaction of the Company.
- (g) In any event, the Company's liability is limited by the terms and provisions of the Policy.

This page is only a part of a 2016 ALTA® Commitment for Title Insurance issued by First American Title Insurance Company. This Commitment is not valid without the Notice; the Commitment to Issue Policy; the Commitment Conditions; Schedule B, Part I-Requirements; Schedule B, Part II-Exceptions.

#### Copyright 2006-2016 American Land Title Association. All rights reserved.

Form 50003700 (8-23-18)	Page 2 of 12	ALTA Commitment for Title Insurance (8-1-16)
		California

#### 6. LIABILITY OF THE COMPANY MUST BE BASED ON THIS COMMITMENT

- (a) Only a Proposed Insured identified in Schedule A, and no other person, may make a claim under this Commitment.
- (b) Any claim must be based in contract and must be restricted solely to the terms and provisions of this Commitment.
- (c) Until the Policy is issued, this Commitment, as last revised, is the exclusive and entire agreement between the parties with respect to the subject matter of this Commitment and supersedes all prior commitment negotiations, representations, and proposals of any kind, whether written or oral, express or implied, relating to the subject matter of this Commitment.
- (d) The deletion or modification of any Schedule B, Part II—Exception does not constitute an agreement or obligation to provide coverage beyond the terms and provisions of this Commitment or the Policy.
- (e) Any amendment or endorsement to this Commitment must be in writing and authenticated by a person authorized by the Company.
- (f) When the Policy is issued, all liability and obligation under this Commitment will end and the Company's only liability will be under the Policy.

#### 7. IF THIS COMMITMENT HAS BEEN ISSUED BY AN ISSUING AGENT

The issuing agent is the Company's agent only for the limited purpose of issuing title insurance commitments and policies. The issuing agent is not the Company's agent for the purpose of providing closing or settlement services.

#### 8. PRO-FORMA POLICY

The Company may provide, at the request of a Proposed Insured, a pro-forma policy illustrating the coverage that the Company may provide. A pro-forma policy neither reflects the status of Title at the time that the pro-forma policy is delivered to a Proposed Insured, nor is it a commitment to insure.

#### 9. ARBITRATION

Arbitration provision intentionally removed.

This page is only a part of a 2016 ALTA® Commitment for Title Insurance issued by First American Title Insurance Company. This Commitment is not valid without the Notice; the Commitment to Issue Policy; the Commitment Conditions; Schedule A; Schedule B, Part I-Requirements; Schedule B, Part II-Exceptions.

#### Copyright 2006-2016 American Land Title Association. All rights reserved.

Form 50003700 (8-23-18)	Page 3 of 12	ALTA Commitment for Title Insurance (8-1-16)
		California

# **Schedule A**

### ALTA Commitment for Title Insurance

ISSUED BY

# **First American Title Insurance Company**

File No: NCS-1033339-ONT1

Transaction Identification Data for reference only:

Issuing Agent: First American Title Insurance Company National Issuing Office: 3281 E Guasti Road, Suite 440, Ontario,

Commercial Services CA 9

Commitment No.: NCS-1033339-ONT1 Issuing Office File No.: NCS-1033339-ONT1

Property Address: 21875 Bay Avenue and, 21917 Bay Avenue,

Moreno Valley, CA

Revision No.:

CA 91761

Escrow Officer/Assistant: Kelly Simoneau/Lori Allison

Phone: (909)510-6206/(909)510-6214

Email: ksimoneau@firstam.com/loallison@firstam.com

Title Officer/Assistant: Greg Franke/Erin West

Phone: (909)510-6200/(909)510-6215

Email: gfranke@firstam.com/ewest@firstam.com

#### **SCHEDULE A**

- 1. Commitment Date: October 01, 2020 at 7:30 AM
- 2. Policy to be issued:
  - (a) ≥ 2006 ALTA® Standard Owner Policy

Proposed Insured: Molto Properties LLC, a Delaware limited liability company

Proposed Policy Amount: \$ 1,265,000.00

(b) □ ALTA® Policy

Proposed Insured:

Proposed Policy Amount: \$

(c) □ 2006 ALTA® Policy

Proposed Insured:

Proposed Policy Amount: \$

3. The estate or interest in the Land described or referred to in this Commitment is

Fee

4. The Title is, at the Commitment Date, vested in:

David Sun and Diana Sun, as Co-Trustees of the Declaration of Trust of David Sun and Diana Sun dated February 26, 1986

5. The Land is described as follows:

See Exhibit "A" attached hereto and made a part hereof

This page is only a part of a 2016 ALTA® Commitment for Title Insurance issued by First American Title Insurance Company. This Commitment is not valid without the Notice; the Commitment to Issue Policy; the Commitment Conditions; Schedule B, Part I-Requirements; Schedule B, Part II-Exceptions.

#### Copyright 2006-2016 American Land Title Association. All rights reserved.

Form 50003700 (8-23-18)	Page 4 of 12	ALTA Commitment for Title Insurance (8-1-16)
		California

# **ALTA Commitment for Title Insurance**

ISSUED BY

# **First American Title Insurance Company**

File No: NCS-1033339-ONT1

Commitment No.: NCS-1033339-ONT1

#### **SCHEDULE B, PART I**

#### Requirements

All of the following Requirements must be met:

- A. The Proposed Insured must notify the Company in writing of the name of any party not referred to in this Commitment who will obtain an interest in the Land or who will make a loan on the Land. The Company may then make additional Requirements or Exceptions.
- B. Pay the agreed amount for the estate or interest to be insured.
- C. Pay the premiums, fees, and charges for the Policy to the Company.
- D. Documents satisfactory to the Company that convey the Title or create the Mortgage to be insured, or both, must be properly authorized, executed, delivered, and recorded in the Public Records.
- E. Releases(s) or Reconveyance(s) of Item(s): 17, 18 and 19
- F. Other: None
- G. You must give us the following information:
  - a. Any off record leases, surveys, etc.
  - b. Statement(s) of Identity, all parties.
  - c. Other:

With respect to the trust referred to in the vesting:

- a. A certification pursuant to Section 18100.5 of the California Probate Code in a form satisfactory to the Company.
- b. Copies of those excerpts from the original trust documents and amendments thereto which designate the trustee and confer upon the trustee the power to act in the pending transaction.
- c. Other requirements which the Company may impose following its review of the material required herein and other information which the Company may require.

The following additional requirements, as indicated by "X", must be met:

[X] H. Provide information regarding any off-record matters, which may include, but are not limited to: leases, recent works of improvement, or commitment statements in effect under the Environmental Responsibility Acceptance Act, Civil Code Section 850, et seq.

This page is only a part of a 2016 ALTA® Commitment for Title Insurance issued by First American Title Insurance Company. This Commitment is not valid without the Notice; the Commitment to Issue Policy; the Commitment Conditions; Schedule B, Part I-Requirements; Schedule B, Part II-Exceptions.

#### Copyright 2006-2016 American Land Title Association. All rights reserved.

The use of this Form (or any derivative thereof) is restricted to ALTA licensees and ALTA members in good standing as of the date of use. All other uses are prohibited. Reprinted under license from the American Land Title Association.

Form 50003700 (8-23-18) Page 5 of 12 ALTA Commitment for Title Insurance (8-1-16)
California

necessary. П I. An ALTA/NSPS survey of recent date, which complies with the current minimum standard detail requirements for ALTA/NSPS land title surveys, must be submitted to the Company for review. This Commitment will then be subject to such further exceptions and/or requirements as may be deemed necessary. The following LLC documentation is required from: П (i) a copy of the Articles of Organization (ii) a copy of the Operating Agreement, if applicable (iii) a Certificate of Good Standing and/or other evidence of current Authority to Conduct Business within the State (iv) express Company Consent to the current transaction []K. The following partnership documentation is required: (i) a copy of the partnership agreement, including all applicable amendments thereto (ii) a Certificate of Good Standing and/or other evidence of current Authority to Conduct Business within the State (iii) express Partnership Consent to the current transaction П L. The following corporation documentation is required: (i) a copy of the Articles of Incorporation (ii) a copy of the Bylaws, including all applicable Amendments thereto (iii) a Certificate of Good Standing and/or other evidence of current Authority to Conduct Business within the State (iv) express Corporate Resolution consenting to the current transaction П M. Based upon the Company's review of that certain partnership/operating agreement dated **Not disclosed** for the proposed insured herein, the following requirements must be met: Any further amendments to said agreement must be submitted to the Company, together with an affidavit from one of the general partners or members stating that it is a true copy, that said partnership or limited liability company is in full force and effect, and that there have been no further amendments to the agreement. This Commitment will then be subject to such further requirements as may be deemed necessary. П N. A copy of the complete lease, as referenced in Schedule A, #3 herein, together with any amendments and/or assignments thereto, must be submitted to the Company for review, along with an affidavit executed by the present lessee stating that it is a true copy, that the lease is in full force and effect, and that there have been no further amendments to the lease. This Commitment will then be subject to such further requirements as may be deemed necessary.

The Company's Owner's Affidavit form (as provided by the company) must be completed and submitted prior to close in order to satisfy this requirement. This Commitment will then be subject to such further exceptions and/or requirements as may be deemed

This page is only a part of a 2016 ALTA® Commitment for Title Insurance issued by First American Title Insurance Company. This Commitment is not valid without the Notice; the Commitment to Issue Policy; the Commitment Conditions; Schedule A; Schedule B, Part I-Requirements; Schedule B, Part II-Exceptions.

#### Copyright 2006-2016 American Land Title Association. All rights reserved.

[X]	0.	Approval from the Company's Underwriting Department must be obtained for issuance of the policy contemplated herein and any endorsements requested thereunder. This Commitment will then be subject to such further requirements as may be required to obtain such approval.
[]	P.	Potential additional requirements, if ALTA Extended coverage is contemplated hereunder, and work on the land has commenced prior to close, some or all of the following requirements, and any other requirements which may be deemed necessary, may need to be met:
[]	Q.	The Company's "Indemnity Agreement I" must be executed by the appropriate parties.
[]	R.	Financial statements from the appropriate parties must be submitted to the Company for review.
[]	S.	A copy of the construction contract must be submitted to the Company for review.
[]	т.	An inspection of the Land must be performed by the Company for verification of the phase of construction.
[]	U.	The Company's "Mechanic's Lien Risk Addendum" form must be completed by a Company employee, based upon information furnished by the appropriate parties involved.

This page is only a part of a 2016 ALTA® Commitment for Title Insurance issued by First American Title Insurance Company. This Commitment is not valid without the Notice; the Commitment to Issue Policy; the Commitment Conditions; Schedule A; Schedule B, Part I-Requirements; Schedule B, Part II-Exceptions.

#### Copyright 2006-2016 American Land Title Association. All rights reserved.

# Schedule BI & BII (Cont.)

**ALTA Commitment for Title Insurance** 

ISSUED BY

# **First American Title Insurance Company**

File No: NCS-1033339-ONT1

Commitment No.: NCS-1033339-ONT1

#### **SCHEDULE B, PART II**

#### **Exceptions**

THIS COMMITMENT DOES NOT REPUBLISH ANY COVENANT, CONDITION, RESTRICTION, OR LIMITATION CONTAINED IN ANY DOCUMENT REFERRED TO IN THIS COMMITMENT TO THE EXTENT THAT THE SPECIFIC COVENANT, CONDITION, RESTRICTION, OR LIMITATION VIOLATES STATE OR FEDERAL LAW BASED ON RACE, COLOR, RELIGION, SEX, SEXUAL ORIENTATION, GENDER IDENTITY, HANDICAP, FAMILIAL STATUS, OR NATIONAL ORIGIN.

The Policy will not insure against loss or damage resulting from the terms and provisions of any lease or easement identified in Schedule A, and will include the following Exceptions unless cleared to the satisfaction of the Company:

- 1. Any defect, lien, encumbrance, adverse claim, or other matter that appears for the first time in the Public Records or is created, attaches, or is disclosed between the Commitment Date and the date on which all of the Schedule B, Part I-Requirements are met.
- 2. (a) Taxes or assessments that are not shown as existing liens by the records of any taxing authority that levies taxes or assessments on real property or by the Public Records; (b) proceedings by a public agency that may result in taxes or assessments, or notices of such proceedings, whether or not shown by the records of such agency or by the Public Records.
- 3. Any facts, rights, interests, or claims that are not shown by the Public Records but that could be ascertained by an inspection of the Land or that may be asserted by persons in possession of the Land.
- 4. Easements, liens or encumbrances, or claims thereof, not shown by the Public Records.
- 5. Any encroachment, encumbrance, violation, variation, or adverse circumstance affecting the Title that would be disclosed by an accurate and complete land survey of the Land and not shown by the Public Records.
- 6. (a) Unpatented mining claims; (b) reservations or exceptions in patents or in Acts authorizing the issuance thereof; (c) water rights, claims or title to water, whether or not the matters excepted under (a), (b), or (c) are shown by the Public Records.
- 7. General and special taxes and assessments for the fiscal year 2020-2021, a lien not yet due or payable.
- 8. A notice of assessment recorded December 27, 1996 as Instrument No. <u>486484</u> of Official Records, executed by City of Moreno Valley.

This page is only a part of a 2016 ALTA® Commitment for Title Insurance issued by First American Title Insurance Company. This Commitment is not valid without the Notice; the Commitment to Issue Policy; the Commitment Conditions; Schedule A; Schedule B, Part I-Requirements; Schedule B, Part II-Exceptions.

#### Copyright 2006-2016 American Land Title Association. All rights reserved.

(Affects Parcel Two)

- 9. The lien of supplemental taxes, if any, assessed pursuant to Chapter 3.5 commencing with Section 75 of the California Revenue and Taxation Code.
- 10. An easement for pole lines, conduits and incidental purposes, recorded December 20, 1926 as Book 11, Page 450 of Leases; December 21, 1926 in Book 698, Page 298 and Book 698, Page 313, both of Deeds.

In Favor of: Southern Sierras Power Company Affects: Parcel One, as described therein

The location of the easement cannot be determined from record information.

11. An easement for erect and maintain its poles or other supports with wires and fixtures thereon along, over, across and upon and incidental purposes, recorded December 20, 1926 as <a href="Book 11">Book 11</a>, <a href="Page 450">Page 450</a> of Leases; December 21, 1926 in <a href="Book 698">Book 698</a>, <a href="Page 298">Page 313</a>; December 04, 1931 in <a href="Book 59">Book 59</a>, <a href="Page 67">Page 67</a>, all of Deeds.

In Favor of: Southern Sierras Power Company Affects: Parcel Two, as described therein

The location of the easement cannot be determined from record information.

12. An easement for either or both pole lines, conduits or underground facilities and incidental purposes, recorded February 09, 1927 as Book 703, Page 376 of Deeds.

In Favor of: Edgemont Ranch Company, a corporation

Affects: Parcel One, as described therein

The location of the easement cannot be determined from record information.

13. Conditions and Provisions as set out in Declaration of Trust executed by California Hotel Farm Company, a corporation, and Edgemont Ranch Company, a corporation, to Security-First National Bank of Los Angeles, a National Banking Association and First Trust and Savings Bank of Pasadena, a corporation, as payees and to First Trust and Savings Bank of Pasadena, a corporation, as trustee, and recorded July 8, 1930 in Book 869 Page 42 of Deeds, records of Riverside County, California.

(Affects Parcel Two)

14. An easement for right to construct, maintain and operate therein or thereon drainage pipes or conduits and other means of conveying to and from lots and incidental purposes, recorded April 28, 1933 as Book 120, Page 490 of Official Records.

In Favor of: Box Springs Mutual Water Company, a corporation

Affects: Parcel Two, as described therein

The location of the easement cannot be determined from record information.

This page is only a part of a 2016 ALTA® Commitment for Title Insurance issued by First American Title Insurance Company. This Commitment is not valid without the Notice; the Commitment to Issue Policy; the Commitment Conditions; Schedule A; Schedule B, Part I-Requirements; Schedule B, Part II-Exceptions.

#### Copyright 2006-2016 American Land Title Association. All rights reserved.

15. Covenants, conditions, restrictions and easements in the document recorded March 04, 1935 as Book 217, Page 546 of Official Records, which provide that a violation thereof shall not defeat or render invalid the lien of any first mortgage or deed of trust made in good faith and for value, but deleting any covenant, condition or restriction indicating a preference, limitation or discrimination based on race, color, religion, sex, handicap, familial status, national origin, sexual orientation, marital status, ancestry, source of income or disability, to the extent such covenants, conditions or restrictions violate Title 42, Section 3604(c), of the United States Codes or Section 12955 of the California Government Code. Lawful restrictions under state and federal law on the age of occupants in senior housing or housing for older persons shall not be construed as restrictions based on familial status.

(Affects Parcel Two)

16. An easement for sewer pipelines and incidental purposes, recorded May 06, 1964 as Instrument No. 56197 of Official Records.

In Favor of: Edgemont Community Services District Affects: Parcel Two, as described therein

17. Any lien, assessment, and /or violation or enforcement of any law, ordinance, permit or governmental regulation arising from the document entitled Notice of Code Violation Non Compliance recorded September 20, 1996 as Instrument No. 362095 of Official Records.

(Affects Parcel Two)

18. Any lien, assessment, and /or violation or enforcement of any law, ordinance, permit or governmental regulation arising from the document entitled Notice of Code Violation Non Compliance recorded September 18, 1998 as Instrument No. 397700 of Official Records.

(Affects Parcel Two)

19. Any lien, assessment, and /or violation or enforcement of any law, ordinance, permit or governmental regulation arising from the document entitled Notice of Code Violation Non Compliance recorded September 19, 2008 as Instrument No. 2008-0512415 of Official Records.

(Affects Parcel One)

- 20. Any defects, liens, encumbrances or other matters which name parties with the same or similar names as David Sun. The name search necessary to ascertain the existence of such matters has not been completed. In order to complete this preliminary report or commitment, we will require a statement of information.
- 21. We find no outstanding voluntary liens of record affecting subject property. An inquiry should be made concerning the existence of any unrecorded lien or other indebtedness which could give rise to any security interest in the subject property.
- 22. Water rights, claims or title to water, whether or not shown by the public records.
- 23. Rights of parties in possession.

This page is only a part of a 2016 ALTA® Commitment for Title Insurance issued by First American Title Insurance Company. This Commitment is not valid without the Notice; the Commitment to Issue Policy; the Commitment Conditions; Schedule B, Part I-Requirements; Schedule B, Part II-Exceptions.

#### Copyright 2006-2016 American Land Title Association. All rights reserved.

#### **INFORMATIONAL NOTES**

ALERT - CA Senate Bill 2 imposes an additional fee of \$75 up to \$225 at the time of recording on certain transactions effective January 1, 2018. Please contact your First American Title representative for more information on how this may affect your closing.

NOTE to proposed insured lender only: No Private transfer fee covenant, as defined in Federal Housing Finance Agency Final Rule 12 CFR Part 1228, that was created and first appears in the Public Records on or after February 8, 2011, encumbers the Title except as follows: None

1. Taxes for proration purposes only for the fiscal year 2019-2020.

First Installment: \$571.45, PAID Second Installment: \$571.45, PAID Tax Rate Area: 021-006 APN: 263-230-001

(Affects Parcel One)

2. Taxes for proration purposes only for the fiscal year 2019-2020.

First Installment: \$1,300.92, PAID Second Installment: \$1,300.92, PAID

Tax Rate Area: 021-006 APN: 263-230-004

(Affects Parcel Two)

- 3. The property covered by this report is vacant land.
- 4. According to the public records, there has been no conveyance of the land within a period of twenty-four months prior to the date of this report, except as follows:

None

5. This preliminary report/commitment was prepared based upon an application for a policy of title insurance that identified land by street address or assessor's parcel number only. It is the responsibility of the applicant to determine whether the land referred to herein is in fact the land that is to be described in the policy or policies to be issued.

The map attached, if any, may or may not be a survey of the land depicted thereon. First American Title Insurance Company expressly disclaims any liability for loss or damage which may result from reliance on this map except to the extent coverage for such loss or damage is expressly provided by the terms and provisions of this Commitment or the Policy, if any, to which the map is attached.

This page is only a part of a 2016 ALTA® Commitment for Title Insurance issued by First American Title Insurance Company. This Commitment is not valid without the Notice; the Commitment to Issue Policy; the Commitment Conditions; Schedule B, Part I-Requirements; Schedule B, Part II-Exceptions.

#### Copyright 2006-2016 American Land Title Association. All rights reserved.



ISSUED BY

### First American Title Insurance Company

File No: NCS-1033339-ONT1

File No.: NCS-1033339-ONT1

The Land referred to herein below is situated in the City of Moreno Valley, County of Riverside, State of California, and is described as follows:

#### PARCEL ONE:

THE NORTH 225 FEET OF THE EASTERLY 150 FEET OF LOT 25 OF EDGEMONT #2 AS PER MAP RECORDED IN BOOK 12, PAGE 19, OF MAPS, IN THE OFFICE OF THE COUNTY RECORDER OF RIVERSIDE COUNTY.

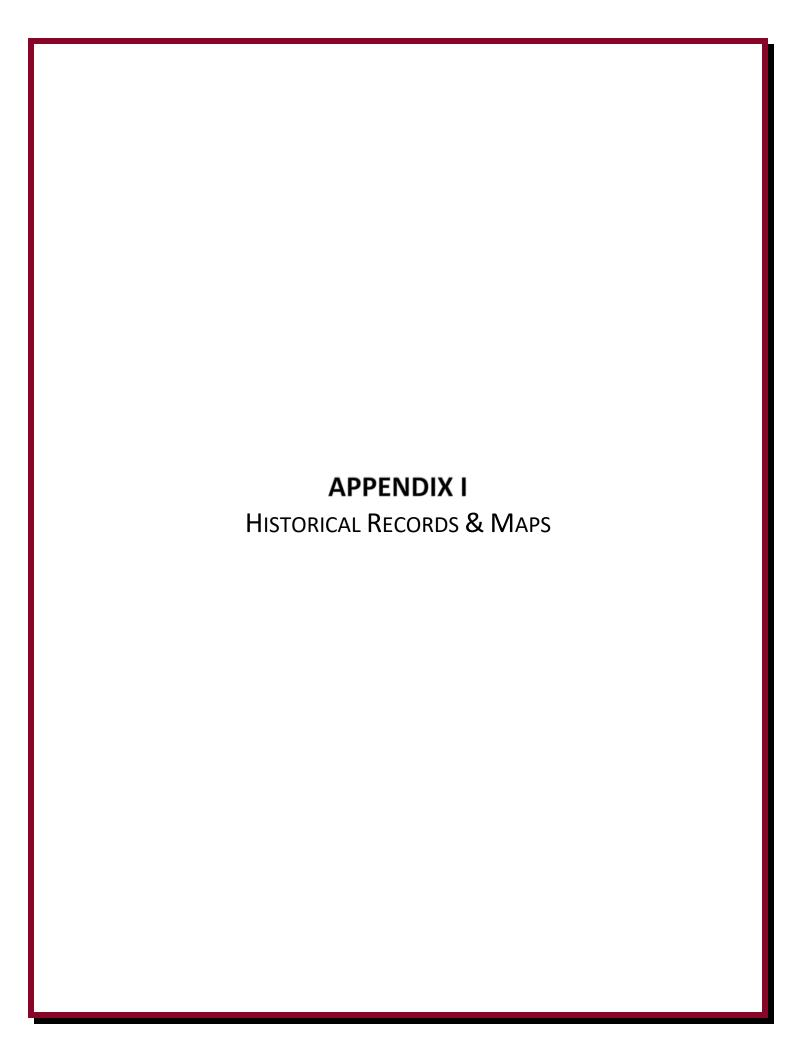
#### PARCEL TWO:

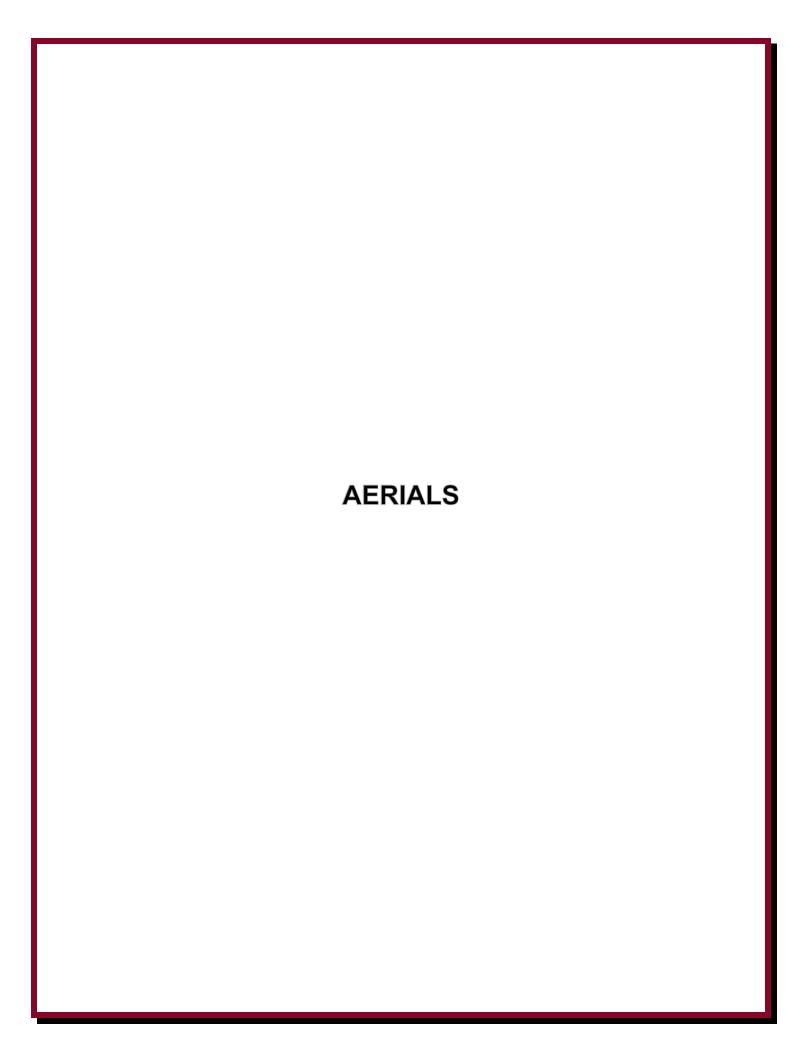
THE EAST ONE-HALF (1/2) OF LOT 34 OF EDGEMONT #2 AS PER MAP RECORDED IN <u>BOOK 12, PAGE 19</u>, OF MAPS, IN THE OFFICE OF THE COUNTY RECORDER OF RIVERSIDE COUNTY.

For conveyancing purposes only: APN 263-230-001 (Affects: Parcel One) and 263-230-0004 (Affects: Parcel Two)

This page is only a part of a 2016 ALTA® Commitment for Title Insurance issued by First American Title Insurance Company. This Commitment is not valid without the Notice; the Commitment to Issue Policy; the Commitment Conditions; Schedule A; Schedule B, Part I-Requirements; Schedule B, Part II-Exceptions.

#### Copyright 2006-2016 American Land Title Association. All rights reserved.





# Lots#29 Burden, 30 Harris and 31 Bansal

Southwest of Bay Avenue and Day Street Moreno Valley, CA 92553

Inquiry Number: 6289206.8

December 04, 2020

# The EDR Aerial Photo Decade Package



# **EDR Aerial Photo Decade Package**

12/04/20

Site Name: Client Name:

Lots#29 Burden, 30 Harris a Southwest of Bay Avenue and Moreno Valley, CA 92553 EDR Inquiry # 6289206.8

V3 Companies of IL, LTD 7325 Janes Avenue Woodridge, IL 60517 Contact: Ana Apostolopoulos



Environmental Data Resources, Inc. (EDR) Aerial Photo Decade Package is a screening tool designed to assist environmental professionals in evaluating potential liability on a target property resulting from past activities. EDR's professional researchers provide digitally reproduced historical aerial photographs, and when available, provide one photo per decade.

#### Search Results:

<u>Year</u>	<u>Scale</u>	<u>Details</u>	Source
2016	1"=500'	Flight Year: 2016	USDA/NAIP
2012	1"=500'	Flight Year: 2012	USDA/NAIP
2009	1"=500'	Flight Year: 2009	USDA/NAIP
2006	1"=500'	Flight Year: 2006	USDA/NAIP
2002	1"=500'	Acquisition Date: January 01, 2002	USGS/DOQQ
1994	1"=500'	Acquisition Date: June 01, 1994	USGS/DOQQ
1989	1"=500'	Flight Date: August 15, 1989	USDA
1985	1"=500'	Flight Date: July 28, 1985	USDA
1978	1"=500'	Flight Date: September 20, 1978	USDA
1967	1"=500'	Flight Date: May 15, 1967	USDA
1959	1"=500'	Flight Date: October 15, 1959	USDA
1953	1"=500'	Flight Date: September 22, 1953	USDA
1949	1"=500'	Flight Date: May 06, 1949	USDA
1938	1"=500'	Flight Date: June 14, 1938	USDA

When delivered electronically by EDR, the aerial photo images included with this report are for ONE TIME USE ONLY. Further reproduction of these aerial photo images is prohibited without permission from EDR. For more information contact your EDR Account Executive.

#### **Disclaimer - Copyright and Trademark Notice**

This Report contains certain information obtained from a variety of public and other sources reasonably available to Environmental Data Resources, Inc. It cannot be concluded from this Report that coverage information for the target and surrounding properties does not exist from other sources. NO WARRANTY EXPRESSED OR IMPLIED, IS MADE WHATSOEVER IN CONNECTION WITH THIS REPORT. ENVIRONMENTAL DATA RESOURCES, INC. SPECIFICALLY DISCLAIMS THE MAKING OF ANY SUCH WARRANTIES, INCLUDING WITHOUT LIMITATION, MERCHANTABILITY OR FITNESS FOR A PARTICULAR USE OR PURPOSE. ALL RISK IS ASSUMED BY THE USER. IN NO EVENT SHALL ENVIRONMENTAL DATA RESOURCES, INC. BE LIABLE TO ANYONE, WHETHER ARISING OUT OF ERRORS OR OMISSIONS, NEGLIGENCE, ACCIDENT OR ANY OTHER CAUSE, FOR ANY LOSS OF DAMAGE, INCLUDING, WITHOUT LIMITATION, SPECIAL, INCIDENTAL, CONSEQUENTIAL, OR EXEMPLARY DAMAGES. ANY LIABILITY ON THE PART OF ENVIRONMENTAL DATA RESOURCES, INC. IS STRICTLY LIMITED TO A REFUND OF THE AMOUNT PAID FOR THIS REPORT. Purchaser accepts this Report "AS IS". Any analyses, estimates, ratings, environmental risk levels or risk codes provided in this Report are provided for illustrative purposes only, and are not intended to provide, nor should they be interpreted as providing any facts regarding, or prediction or forecast of, any environmental risk for any property. Only a Phase I Environmental Site Assessment performed by an environmental professional can provide information regarding the environmental risk for any property. Additionally, the information provided in this Report is not to be construed as legal advice.

Copyright 2020 by Environmental Data Resources, Inc. All rights reserved. Reproduction in any media or format, in whole or in part, of any report or map of Environmental Data Resources, Inc., or its affiliates, is prohibited without prior written permission.

EDR and its logos (including Sanborn and Sanborn Map) are trademarks of Environmental Data Resources, Inc. or its affiliates. All other trademarks used herein are the property of their respective owners.










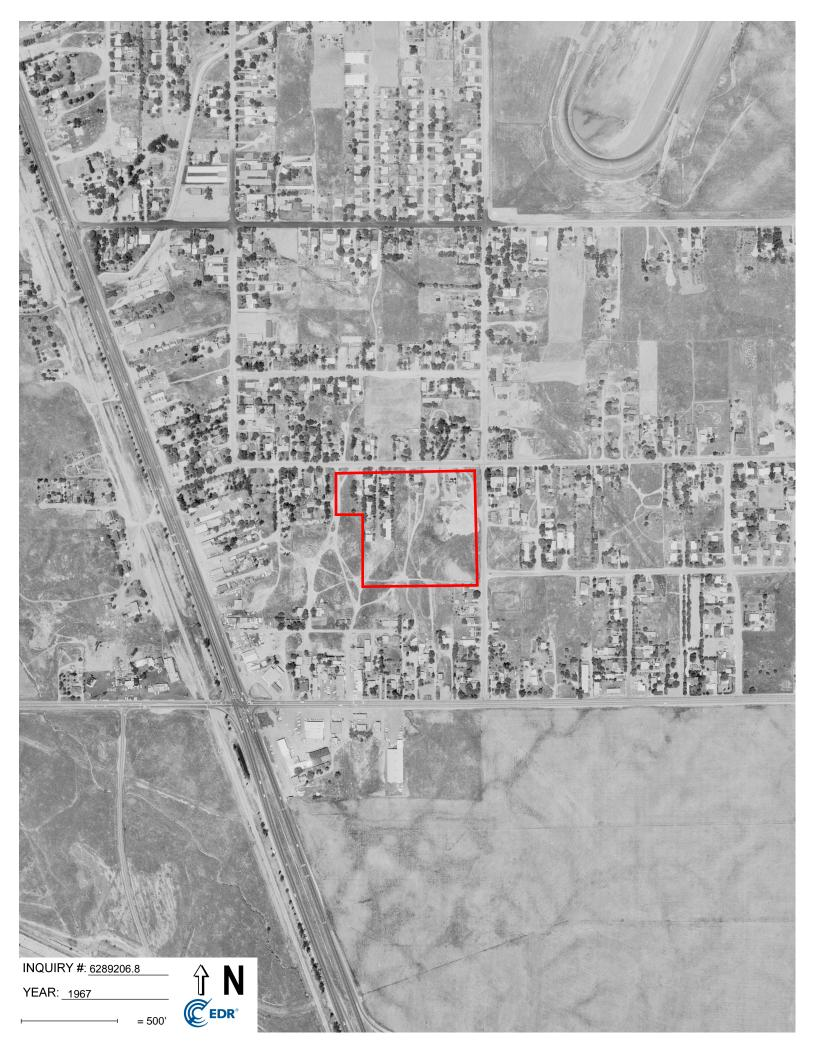










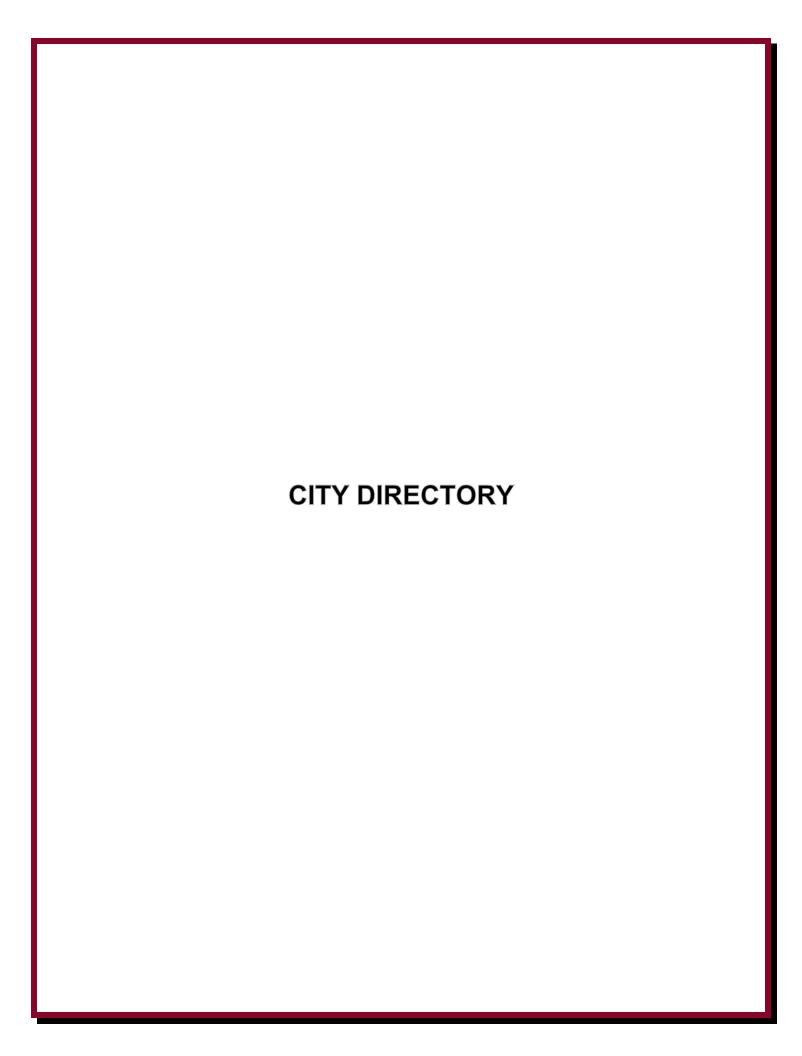












Lots#29 Burden, 30 Harris and 31 Bansal

Southwest of Bay Avenue and Day Street Moreno Valley, CA 92553

Inquiry Number: 6289206.5

December 28, 2020

# The EDR-City Directory Image Report



### **TABLE OF CONTENTS**

### **SECTION**

**Executive Summary** 

**Findings** 

**City Directory Images** 

**Thank you for your business.**Please contact EDR at 1-800-352-0050 with any questions or comments.

#### **Disclaimer - Copyright and Trademark Notice**

This Report contains certain information obtained from a variety of public and other sources reasonably available to Environmental Data Resources, Inc. It cannot be concluded from this Report that coverage information for the target and surrounding properties does not exist from other sources. NO WARRANTY EXPRESSED OR IMPLIED, IS MADE WHATSOEVER IN CONNECTION WITH THIS REPORT. ENVIRONMENTAL DATA RESOURCES, INC. SPECIFICALLY DISCLAIMS THE MAKING OF ANY SUCH WARRANTIES, INCLUDING WITHOUT LIMITATION, MERCHANTABILITY OR FITNESS FOR A PARTICULAR USE OR PURPOSE. ALL RISK IS ASSUMED BY THE USER. IN NO EVENT SHALL ENVIRONMENTAL DATA RESOURCES, INC. BE LIABLE TO ANYONE, WHETHER ARISING OUT OF ERRORS OR OMISSIONS, NEGLIGENCE, ACCIDENT OR ANY OTHER CAUSE, FOR ANY LOSS OR DAMAGE, INCLUDING. WITHOUT LIMITATION, SPECIAL, INCIDENTAL, CONSEQUENTIAL, OR EXEMPLARY DAMAGES. ANY LIABILITY ON THE PART OF ENVIRONMENTAL DATA RESOURCES, INC. IS STRICTLY LIMITED TO A REFUND OF THE AMOUNT PAID FOR THIS REPORT. Purchaser accepts this Report "AS IS". Any analyses, estimates, ratings, environmental risk levels or risk codes provided in this Report are provided for illustrative purposes only, and are not intended to provide, nor should they be interpreted as providing any facts regarding, or prediction orforecast of, any environmental risk for any property. Only a Phase I Environmental Site Assessment performed by an environmental professional can provide information regarding the environmental risk for any property. Additionally, the information provided in this Report is not to be construed as legal advice.

Copyright 2020 by Environmental Data Resources, Inc. All rights reserved. Reproduction in any media or format, in whole or in part, of any report or map of Environmental Data Resources, Inc. or its affiliates is prohibited without prior written permission.

EDR and its logos (including Sanborn and Sanborn Map) are trademarks of Environmental Data Resources, Inc. or its affiliates. All other trademarks used herein are the property of their respective owners.

### **EXECUTIVE SUMMARY**

### **DESCRIPTION**

Environmental Data Resources, Inc.'s (EDR) City Directory Report is a screening tool designed to assist environmental professionals in evaluating potential liability on a target property resulting from past activities. EDR's City Directory Report includes a search of available city directory data at 5 year intervals.

#### **RECORD SOURCES**

EDR's Digital Archive combines historical directory listings from sources such as Cole Information and Dun & Bradstreet. These standard sources of property information complement and enhance each other to provide a more comprehensive report.

EDR is licensed to reproduce certain City Directory works by the copyright holders of those works. The purchaser of this EDR City Directory Report may include it in report(s) delivered to a customer. Reproduction of City Directories without permission of the publisher or licensed vendor may be a violation of copyright.



### **RESEARCH SUMMARY**

The following research sources were consulted in the preparation of this report. A check mark indicates where information was identified in the source and provided in this report.

<u>Year</u>	Target Street	Cross Street	<u>Source</u>
2017	$\overline{\checkmark}$		EDR Digital Archive
2014	$\overline{\checkmark}$		EDR Digital Archive
2010	$\overline{\checkmark}$		EDR Digital Archive
2005	$\overline{\checkmark}$		EDR Digital Archive
2000	$\overline{\checkmark}$		EDR Digital Archive
1995	$\overline{\checkmark}$		EDR Digital Archive
1992	$\overline{\checkmark}$		EDR Digital Archive
1990	$\overline{\checkmark}$		Haines Criss-Cross Directory
1985	$\overline{\checkmark}$		Haines Criss-Cross Directory
1980	$\overline{\checkmark}$		Haines Criss-Cross Directory
1976	$\overline{\checkmark}$		Haines Criss-Cross Directory
1973		$\overline{\square}$	Haines Criss-Cross Directory

### **FINDINGS**

### TARGET PROPERTY STREET

Southwest of Bay Avenue and Day Street Moreno Valley, CA 92553

<b>W</b>	25.	•
<u>Year</u>	<u>CD Image</u>	<u>Source</u>
BAY AVE		
2017	pg A1	EDR Digital Archive
2014	pg A10	EDR Digital Archive
2010	pg A19	EDR Digital Archive
2005	pg A27	EDR Digital Archive
2000	pg A30	EDR Digital Archive
1995	pg A32	EDR Digital Archive
1992	pg A34	EDR Digital Archive
1990	pg A36	Haines Criss-Cross Directory
1990	pg A37	Haines Criss-Cross Directory
1985	pg A39	Haines Criss-Cross Directory
1980	pg A41	Haines Criss-Cross Directory
1976	pg A44	Haines Criss-Cross Directory
1973	pg A46	Haines Criss-Cross Directory
1973	pg A47	Haines Criss-Cross Directory

6289206-5 Page 2

### **FINDINGS**

### **CROSS STREETS**

<u>Year</u>	<u>CD Image</u>	<u>Source</u>
DAY ST		
2017	pg. A2	EDR Digital Archive
2014	pg. A11	EDR Digital Archive
2010	pg. A20	EDR Digital Archive
2005	pg. A28	EDR Digital Archive
2000	pg. A31	EDR Digital Archive
1995	pg. A33	EDR Digital Archive
1992	pg. A35	EDR Digital Archive
1990	pg. A38	Haines Criss-Cross Directory
1985	pg. A40	Haines Criss-Cross Directory
1980	pg. A42	Haines Criss-Cross Directory
1980	pg. A43	Haines Criss-Cross Directory
1976	pg. A45	Haines Criss-Cross Directory
1973	pg. A48	Haines Criss-Cross Directory
1973	pg. A49	Haines Criss-Cross Directory

6289206-5 Page 3



Target Street Cross Street Source

→ EDR Digital Archive

# **BAY AVE 2017**

21762	SAM, JACK R
21768	ORTUNO, EMILIO O
21769	CLINE, DAN J
21775	ALLEN, LAKIESHIA M
21784	GAMBOA, SUHEY
21817	JAUREGUI, JOSE J
21818	NAVARRO, GABINO
21819	JAVEREGUI, JOSE
21823	JAUREGUI, JOSE
21830	OROZCO, ERIBERTO
21842	GARCIA, ROMAN S
21850	VITELA, DEMETRIO
21852	ALCALAZ, JOSE C
21884	SHIN, GILBERT
21891	LOPEZ, MIGUEL
21893	•
	LISARDO, ALICE
	PEREA, ANTHONY
	SANCHEZ, REYNA
21895	•
21905	SOLIS, ANDRES
21907	VASQUEZ, JOSE A
21909	JIMENZ, JAVIER
21911	LE, STEVEN P
21913	PEREZ, DEBORAH V
21918	CRUZ, PEDRO J
21948	MARTINEZ, CONRADO Z
22007	MCDERMOTT, JOHN P
22020	GOHLKE, ROBERT O
22029	KHALID, JAY
22045	JONES, PHILLIP
22063	PESQUEDA, JUAN
22085	RESENDEZ, JOSE
22103	•
22117	MONTEROSAS, RIGOBERTO

Target Street Cross Street Source
- Source EDR Digital Archive

# **DAY ST 2017**

	DAY 51 2017
	LOWES
	WENDYS
12420	BRIGHT NOW DENTAL
	MORENO VALLEY YOGURT
	STARBUCKS COFFEE
12430	JAMBA JUICE
	STARBUCKS
	STARBUCKS COFFEE
	THE BOWL
	BUFFALO WILD WINGS GRILL & BAR
	SPORTS AUTHORITY
12510	AHI MAHI EMTERPRISE LLC
	PIE12PIZZA LLC
	SUPERCUTS
	TMOBILE
12530	99 CENTS ONLY STORES
	CUCCIR NAIL SPA
	MIMIS CAFE
12590	MIMIS CAFE
12600	APPLEBEES
	APPLEBEES NEIGHBORHOOD GRILL & BAR
	PANDA EXPRESS
12630	ALDI
	ALDI
12700	COSTCO WHOLESALE
	DIRECT SAT TV
	FLATBED TOWING
	VERIZON WIRELESS
	BAKERS DRIVE THRU
12840	PORTILLOS
12860	MIGUELS
12880	WINCO FOODS
13024	AMBRIZ, PERLA J
	ATALLAH, ABDULLAH
	BELL, MONICA D
	CORONA, MARCO
	FERGUSON, MOYNIKA
	GOMEZ, MARISOL
	HESSELTINE, LANCE
	JOHNSON, MARLON
	KHAITAN, HARSH
	KINGSLEY, ANNIE
	LACSAMANA, OMAR Y
	MCMURRAY, GREGORY
	MCNEELY, MARTHA
	MELCHOR, ANA
	MILLER, ASIA
	MORRIS, BRITTANY
	MURILLO, PABLO R
	NASIHA, NOONY

DAY ST 2017 (Cont'd)

13024 RUIZ, GUSTAVO

SALMAN, AMIERA SMITH, ALICIA A VARGAS, ANDRES

VILLANUEVA, VICTOR H

VILLAS AT TOWNGATE

ZUNIGA, ENRIQUE

13048 ANDERSON, TADRICKA

AYALA, SERGIO G

BELLING, DON

CORCORAN, MARY E

COWTHRAN, CHANEY

CRAWFORD, LILLIAN Y

EDWARDS, HOPIE

FLEWELLEN, DENICE

KHALED, ALI

KINCAID, JENNIFER B

LODJOU, BLANCHE S

MEECH, MADISON

MENDEZ, JESUS J

NASH, LANCE

OLAYA, JUAN C

OLIVAREZ, ROGELIO

OLSON, SEAN

ORTIZ, ERIKA

PEARSON, RODNEY

PERKINS, CHANDRA H

QUINTANA, SALLY

SHAMOUN, CASSANDRA M

THOMAS, TRACY T

TOLLIVER, MONA

VASQUEZ, RICARDO

VO, HONG

YAIY, CONNIE T

13072 ABDULLA, ALAA

ATKINSON, AMANDA J

BURTECH, SAMUEL

CAMPBELL, K

CIANCIARUSA, NICOLAS

DESSASURE, SHIRLEY

DUKE, RONALD C

FERNANDEZ, RODRIGO

HOLMES, CARLISHA D

HUNTER, DANTE

JAMEMEN, A

JONES, HAROLD R

JONES, YVETTE

LANDON, ANITA D

LEWIS, PAUL P

MACKEAND, KIM

DAY ST 2017 (Cont'd)

13072 MANNING, JENNIFER

MARSHALL, ROGER L

MARTINEZ, ANGELA I

MATHEWS, NAPOLEON

MCPIKE, MICHELLE L

MEG, MAGNOLE

MITCHELL, JEREMIAH

MONTES, ALFREDO

NAVARRO, ADAM G

PORTER, CAREY C

RICHARDSON, PAUL R

RIESGO, ANTON

RUBIL, FLORESTELE

THOMAS, SYLVESTER

TURNER, D

VILLARREAL, FABIOLA

13096 ABRAMOWICZ, MARK

ALCANTAR, REBECCA E

ANTHONY, MESA

ASCENCIO, NICOLE V

BUNSOLD, BARBARA R

CASILLAS, DAISY

CORONA, RICK

DELANGEL, JOZI K

GARCIA, ABRAHAM

GARCIA, LILLY L

GONZALEZ, RONY

GUZMAN, MARGARITA

HERRERA, JONATAN

HINZ, LAURA

JACKSON, GABRIEL

JEWELL, JERAMIE

LASANE, DOMINICK M

LEBEAU, JOSEPH V

LOPEZ, CUNTHIA

MARTHA, GISSEL

MONTGOMERY, JENNIFER

NAVARRETE, LUPE

ORTIZ, LILIANA L

OSBOURNE, SHENEKAH M

OWENS, CHANEL

PETE, NELLY M

PRIESTLEY, STACEY N

SALDANA, ELISA

SAUCEDA, BRENDA

STEWART, BRIAN E

STEWART, DANIELLE M

STOUR, ZOUHAIR

TURNER, SHENELLE

VALDEZ, MARIA A

6289206.5 Page: A4

DAY ST 2017 (Cont'd)

13096 WETZEL, MICHAEL

13120 THE VILLAS AT TOWNGATE

13134 AROWOLO, D

BECERRA, ELENA

BENITEZ, TERESA M

BREWER, DEREK T

BROOKS, IVAN

CAMACHO, ALBERTO

CASILLAS, MALLORY

ECHOLS, JACQUELINE

GRIFFIN, ODETTE K

JENKINS, BANEICIA

JIMENEZ, SUSANA

JOHNSON, MARVIN

KING, KAMILAH

KINGSLEY, BETTY

LOMAS, BRANDIE

MEYER, WAYNE M

MITCHELL, TYSON

MORRIS, IESHA

OLIVER, THEODORE

PENLAND, DONNA M

POWELL, CATHERINE M

PRATER, DONALD

PRATER, RAQUEL

SCOTT, FREDERICK

SHACKELFORD, SCOTT D

WU, CLAUDIA

13148 BALL, ANDREW J

CHAVEZ, ADAM

COPELAND, ROBERT

CORTEZ, AILEEN

CRAIG, RACHAEL

CREWS, MARQUES L

CROSS, MICHELLE

FLORES, DAVID

FURLONG, NATALIE

JONES, LAWANDA L

KENNEDY, TERRELL

LUGO, RYAN

MERCED, RAFAEL

MOORE, LINDA E

PATRICK, LARRY K

POLSTON, KIM

REID, KRISTINA

RODGERS, DOMINIQUE

RODRIGUEZ, GILBERT M

SANDIDGE, STEVE W

USTATION, ERIC D

WILLIAMS, ANITA

DAY ST 2017 (Cont'd)

13148 WILLIAMS, LYNNESHIA R

WOO, MASUP

13162 ARREOLA, BRENDA

BABKOW, NICOLE C

CASTILLO, DIANE

CRUMPLER, FREDERIC

ELLIS, CHRIS

ESCALERA, MARTIN

GAMMEL, SARAH K

GIDEON, ALEXANDRA

GRADILLAS, GEORGETTE A

**GUTIERREZ, PATRICIA** 

HARRISON, DARNELL

JANUARY, ADAM

JAVIER, VICTOR R

KELLY, NATALIE

LINERS, KELLY

MACIAS, JOSEPH A

MARINEAU, DENISE S

MCWILLIAMS, DEANNA M

MEDECK, BRUCE

MEDNICK, BRUCE

MITCHELL, AMANDA J

MOORE, DAVID

MORENO, ANITA

PEREZ, BERTHA

PEREZ, LETICIA

SAM, NICHOLAS

SANCHEZ, S

SCOTT, EUQUONDA D

VILLAS AT TOWNGATE

13176 ALCANTAR, PAMELA

ANDREWS, JACQUELINE R

BROADY, DAISY P

BUSS, JORDAN

CASTANEDA, AURELIO

COVARRUBIA, MARIANO

FAEED, NOMAN

GIDEON, ROCHELLE G

HARPER, TIMBERLY

HOLTZ, SUMANGURA

LIDDY, ROBERT

MAGANA, GUADALUPE

MCKINNEY, TAYLOR

MEJIA-GONZALEZ, JOSE

MELENDEZ, DANIEL

MUHAMMAD, NATHAN W

PALMA, JOANNA

REYES, EDMUNDO

SALAZAR, RODOLFO I

DAY ST 2017 (Cont'd)

13176 SMITH, RASHAN

SMITH, SHANNON

STEPPES, CONSOWHEELER S

SUPREME COOLING HEATING & AIR COND

TORRES, SANDRA

WASHINGTON, KEVIN D

WASHINGTON, SECONDA R

WHITEHEAD, TONI

WICKS, HATINA

WILLIAMS, FAYE

YOUNG, WHITNEY B

13190 CLARK, TAYLOR

CORREA, PAUL

DAVIS, ANTHONY

DIAZ, VANNESSA

DORADO, REYNALDO

FORD, MARGO

GUEVARA, ALICIA

HAMPTON, RODNEY

HENSON, STANLEY

HOGUE, KIMBERLY

HURN, SAMANTHA

MANANSALA, RENATO D

MARTINEZ, LUIS

MATLOCK, AARON

MCLENDON, ASHLEY N

MEAD, RICHARD G

MONTIEL, JESUS E

PINGEL, HEATHER R

SANCHEZ, MIGUEL A

SMITH, FARROLL

VILLAS AT TOWNGATE

13204 ALHADHA, OMAR

BARRETT, NASEVE

BLOOM, ROBERT

DEESPINOZA, MARIA A

DEVOE, DWANE

ESPERAS, BRANDON

EVANS, EDDIE

JACKSON, KALEESHA

KIMBALL, MICHAEL

NASH, GERALD

NAVARRETE, MELITON

OSUNA, TATIANA

PATTON, TALIA

QUAMINA, DOMINIQUE

SAMANIEGO, JASMIN

STEPHEN, JOSEPH T

THOMPSON, BRITTNEY

VILLAS AT TOWNGATE

DAY ST 2017 (Cont'd)

13218 ALI, NAWAJID

APARICIO, HENRY

BENNETT, LAUREN

COLEY, MICHELLE

EBERHARD, TRAVIS R

ELKHARWILY, ALAA

FULLER, HONEY

GARCIA, JAIME

GIPSON, TAKIMYA S

HALL, VICTOR

HESSELTINE, LANCE

HIGGINS, CASSANDRA M

KINNEY, RYAN S

KNOX, DAEJANAI

LAURA, MARIA

LOPEZ, RAMONA

MIARA, MOHAMMED

PRATT, A

REN, DONGNI

SANCHEZ, MICHALENE L

SIMPSON, NICHOLE

SMITH, DANIEL

STEPHENS, ZENA

SWEET, HERVEY

TAGOE, SAMANTHA N

YOUNG, DARREN

13221 SOSA, MARIA G

13232 ABAD, ZALDY

ALNANDA, R

AVERY, M

COOKS, TROY

COSTLOW, GARRETT

DAILEY, ETHEL

GRIMES, CONNIE

HERMIDA, KELLY S

HIRIAMS, KYNA

HOUGH, STEVEN

JUAREZ, BERENICE M

KENDRICK, URAINEA

MIGUEL, ROMER S

MOORE, MARIE

MOREK, SYRENA

NAVARRO, MARK

NUNEZ, HILDA E

PHOENIX WHOLESALE INC

PORTER, KEITH A

RAMIREZ, EDIMAEL

RAMIREZ, ELIUD

RENEAU, TIERRA

SEAMSTER, SHANNY

Target Street Cross Street Source
- Source EDR Digital Archive

DAY ST 2017 (Cont'd)

13232	SMETHURST, TAISHA
10202	SOLIS, SAUL
	SORIA, JESSE A
	SPENCER, JAN P
	VALLE, BERNADETTE
	VALLE, VALERIE M
	VELASQUEZ, GILBERT
	WALLACE, CANDICE L
13347	GUZMAN, FRANCISCO J
13361	CABANAS, ROSALBA
13415	GARCIA, LUIS A
13417	GONZALEZ, RICARDO V
13431	MARTINEZ, BERTHA
13445	MONTANA, RENE
13447	LECHUGA, ROSA
13451	HERNENDEZ, SUSANA
13477	CROSE, BARBARA J
13550	PUGH, MICHAEL D
13562	ARCHER, MARQUIS C
13572	AUSTIN, ANTHONY
13580	DELGADO, MAURO
13617	LAMAS, GONZALO
13620	CHAMRUANGRAM, SUNNY
13020	MENDOZA, MARIA
	TIPPER, CRYSTAL
13624	URISTA, CYNTHIA
13631	PERAZA, MIGUEL A
13638	LEYVA, NANCY
13640	CASTILLO, FLORENTINA
13643	SPRAGUE, SCHANDRA
13647	LOPEZ, ELIAS
13654	OJEDA, ANGEL H
13660	GOTTSCHALK, BRUCE T
13680	CASTRO, JOSE
13682	MENDIVIL, ANEL C
13690	MENDIVIL, ABIGAIL
13790	PULVER, JERI S
13804	RUELES, JOSEFINA
13887	ALCALA, DENISE
13909	JOHNSON, DANIELLE
13915	VARGAS, GILDARDO
13927	DAVIS, JESSE P
13949	BEDOY, EVA
	CORDOVA, MARY
	GIBBS, DARIAN
14050	BAS RECYCLING INC

Target Street Cross Street Source

→ EDR Digital Archive

# **BAY AVE 2014**

21762	SAM, JACK R	
21768	YANG, PAO	
21769	CLINE, DAN J	
21775	ALLEN, LAKIESHIA M	
21784	OCCUPANT UNKNOWN,	
21798	QUIROZ, ROJAS	
21817	JAUREGUI, JOSE J	
21818	LOPEZ, CARLOS	
	NAVARRO, GABINO	
21823	PRECIADO, TANYHA H	
21827	ALONSO, ROSY	
21830	LOPEZ, HUGO	
	OCCUPANT UNKNOWN,	
21842	GARCIA, ROMAN S	
21850	ZAVALA, JUAN	
21852	ALCALAZ, JOSE C	
21875	OCCUPANT UNKNOWN,	
21884	SHIN, GILBERT	
21891	LOPEZ, MIGUEL	
21893	LE, THO	
	LISARDO, ALICE	
	MOLENA, ALICE	
21895	VILLANUEVA, VERONICA	
21905	SOLIS, ANDRES	
21907	OCCUPANT UNKNOWN,	
21909	ALMARAZ, ANGEL	
21911	LE, STEVEN P	
21913	PEREZ, DEBORAH	
21917	OCCUPANT UNKNOWN,	
21918	CRUZ, PEDRO J	
21948	MARTINEZ, CONRADO Z	
22007	MCDERMOTT, JOHN P	
22015	BEHRENS, STEVE C	
22020	GOHLKE, ROBERT O	
22045	OATON, PRISILA	
22063	PESQUEDA, JUAN	
22103	SUAREZ, ANA M	
22117	GARCIA, PEDRO	

# **DAY ST 2014**

12400	LOWES
12400	LOWES LOWES HOME IMPROVEMENT
12410	WENDYS
12420	BRIGHT NOW DENTAL
	MORENO VALLEY YOGURT
12430	JAMBA JUICE
	JS JUICE MASTERS
	NUTRITION ZONE MORENO VALLEY
	STARBUCKS COFFEE
40450	THE BOWL
	BUFFALO WILD WINGS GRILL & BAR SPORTS AUTHORITY
	PANERA BREAD
12010	QDOBA MEXICAN GRILL
	SUPERCUTS
	TMOBILE
	TMOBILE MORENO VALLEY
12530	99 CENT STORE
	CUCCIR NAIL SPA
12580	MIMIS CAFE
40000	MIMIS CAFE 102 FAX
	APPLEBEES NEIGHBORHOOD GRILL & BAR
	PANDA EXPRESS COSTCO WHOLESALE
12700	DIRECT SAT TV
	DRUMMOND RITA DR
12820	BAKERS DRIVE THRU
	PORTILLOS
12860	MIGUELS RESTAURANT
12880	WINCO FOODS
13024	AMBRIZ, PERLA
	ATALLAH, ABDULLAH
	BARDOS, STEPHANIE A
	BELL, MONICA D
	CARD, DIANDRA
	CARROLL, CASEY D CASTANO, GRETCHEN S
	ESPARZA, ANTONIO
	FLYINGCLOUD, ALPHONZO H
	GRAVES, SALLY
	JOHNSON, MARLON
	KAMBOJ, DAVINDER
	MILLER, ASIA
	MOORE, JENNIFER
	MURILLO, PABLO R
	OHIGASHI, KUMIKO
	OLIVA, ESTEBAN R
	SMITH, JEANETTE SPRY, DENNIS
	VALENCIA, VICTOR
	,,,,,,,,,,,,,,,,,,,,,,,,,,,,,,,,,,,,,,

DAY ST 2014 (Cont'd)

13024 VARGAS, ANDRES

VILLANUEVA, VICTOR H

WINA, KEYLA WOODS, BLAIR YEPEZ, MIRIAM

YOUNGBLOOD, YOLANDA M

ZUNIGA, ENRIQUE

13048 BENITEZ, JOSE

BRYSON, TIFFANY

CANADA, DARRYAL M

CARTER, CALVIN

COOPER, ELICIA J

CORTEZ, AILEEN E

COWTHRAN, CHANEY

ELIAS, CHRISTINA

ERMSHAR, CHRIS

FERNANDEZ, ROSELINA

GARCIA, SAMUEL

HARRIS, AMBER

JOLLY, LAURA K

JONES, LUCY

KINCAID, JENNIFER B

MELGOZA, STEPHANIE M

MIRZA, SAMINA

RUBIO, STEVE G

SALAS, ANGEL

SOWELL, RENEE

TOLLIVER, MONA

VARGAS, JUAN

WILLIAMS, ROBERT J

WRIST IT CELLULAR

YAIY, CONNIE T

ZAIDI, SYED

13072 ABDULLA, ALAA

ATKINSON, AMANDA J

BUTLER, EARL

COTA, MARIA

DESSASURE-PRINGLE, SHIRLEY

DUKE, JOSEPH M

GILBERT, KRISTINA

INNISS, ANDRE

JONES, HAROLD R

KEELER, CHRISTOPHER

KRYSTLE, BONEFONT

LIANG, JUNYUE

MACKEAND, KIM

MANNING, JENNIFER

MARSHALL, ROGER L

MARTINEZ, ANGELA I

MATHEWS, NAPOLEON

DAY ST 2014 (Cont'd)

13072 RAMEREZ, ADRIANA

RIOS, DANIEL SAFARA, JORDAN SANCHEZ, PATRICIA TAYLOR, ARDETHA N TORRES, ADRIANA

WATSON, SHINECCA

13096 ANDERSON, TORRANCE

 ${\sf BAISEY}, {\sf STEPHENER} \; {\sf M}$ 

BLOUNT, NIKESHIA

CASILLAS, M

CINTRON, DANIELLA

CLINE, CHANDRA

CORNELIUS, NAKIA

ESCALERA, DON J

FESTA, SAMANTHA L

HERNANDEZ, ROSA

KURKOWSKI, DEREK K

LOPEZ, CUNTHIA

MORRIS, FELTON L

MOYA, RAYMOND

OSBOURNE, SHENEKAH M

OWENS, SHANELLE

PRADO, SERGIO

REYNOLDS, NATHAN

SAUCEDA, BRENDA

TRUDNICH, DANIEL E

TURNER, SHENELLE

VALDEZ, MARIA A

VALENZUELA, ALAN A

YANSANE, SEKOU

YUAN, YE E

ZAMARRIPA, VALERIE

13120 VILLAS AT TOWNGATE THE

13134 ARREOALA, MALLORY

BARON, RAMON C

BROWN, LORRAINE H

CASILLAS, MALLORY

CASTANEDA, ISRAEL J

CLAYTON, MACHARA

CREEL, CONRAD

DIEFFENBACH, KARMEDIA

DRECHNEY, CASIMIR

EEDDIC CHAMALE

FERRIS, SHAWN E

FORD, PHYLLIS C

GARCIA, MONICA G

JOHNSON, KATRINA

LOVATOINSWORTH, JANESA L

MACHARA, CLAYTON

MARTENS, KATHLEEN

DAY ST 2014 (Cont'd)

13134 MCLINTON, KIMBERLY J

 $\mathsf{MEYER}, \mathsf{WAYNE} \; \mathsf{M}$ 

PEREZ, EDGAR

RAMIREZ, MARIA

RANGEL, CYNTHIA

SABIR, OHUD

SAUCER, TYLYN

SAUCER, ITLIN

SCHENCK, CHRISTIANA

SCOTT, CHANTELL Y

SHACKELFORD, SCOTT D

VALLE, VICKY

WILLIAMS, FURLEY

WU, CLAUDIA

13148 BRIGHT, LATISHA

BURNETT, BRANDI N

CARROLL, CHARLES

CRAIG, RACHAEL

CREWS, MARQUES L

DAWSON, BRITTANY

DEMERS, MELISSA N

DOE, JOHN

FRYMIRE, BRIAN

HOUSER, BARBARA M

LUGO, RYAN

MERCED, RAFAEL

MOORE, LASHAUNDRA T

NICKLEBERRY, JEREMIAH

PATRICK, LARRY K

RAMESHJAN, FARDIN

RODRIGUEZ, GILBERT M

RUBIO, TIMOTHY

SCOTT, EBONY

SELGADO, ELVIRA

SOSA, EDUARDO

VINES, TIMOTHY

WILLIAMS, ANITA

13162 AIDOO, GLORIA E

AKILKOKOU, KOKOU P

ALJAZAERI, KHALID

ARREOLA, BRENDA

BALLARD, DARIUS J

BROWNLEE, MELVIN J

COOPER, MONIECE E

CORTEZ, EDWIN

ESCALERA, MARTIN

GONZALEA, AUSMILA

HERNANDEZ, MIRNA

HUNT, CLIFFORD W

LEE, ALLEAN D

MANGAL, PAJENAPH A

DAY ST 2014 (Cont'd)

13162 MARTINEZ, RUBY J

MCWILLIAMS, DEANNA M

MITCHELL, RISFF

MOORE, LAQUESHA

MORGAN, BRITTANY

NOLLETTE, BRITTANY E

PEREZ, BERTHA

RANGE, RAMONA

REBOLLO, MORAIMA

REECE, ALICE

RICHARDS, JUSTIN

SALINAS, JESUS

SCHARFFE, RAMONA

VILDOSOLA, JIMMIE M

13176 ALCANTAR, PAMELA

ARTHUR, JERONICA

BOGAR, SHANNON

BRANCH, ERNEST

CARRILLO-WILLIAMS, CHERINA

CHRISTOPHER, ALICIA

**EVANS, TYWON T** 

GIDEON, ROCHELLE G

GONZALES, SERGIO

GOOLSBY, DONNA L

GRAY, BRANDI

GREEN, ROCHELLE

GUTIERREZ, GEOVANY

HOLTZ, SUMANGURA

MARQUEZ, JACQUELINE F

NGUYEN, JOHN

OKWUMO, UZOMA A

OROZCO, GLENDA

ORTEGA, ANA

REVELES, MARIBEL

RUIZ, NORENE

STEPPES, THEODORE R

TORRES, SANDRA

VANCE, DORMAIN

WHITEHEAD, TONI

YANG, JIUEAN

13190 BLACK, DENISE L

CAZAREZ, JAVIER

CHUBBS, MYKESHA F

CORREA, PAUL

DAVIS, ANTHONY

HULST, JACKIE M

ISMAIL, FATEMAH

MARTIN, DEIDRE

MARTINEZ, ALANNA C

MCCALL, DIANE

**Target Street Cross Street Source EDR Digital Archive** 

> **DAY ST** 2014 (Cont'd)

13190 MEAD, RICHARD G

MIKHAEL, ANDREW

MONTIEL, JESUS E

MOORE, MICHELE

NEAL, TYRONDA K

ORTIZ, ILIA M

REYES, DIANE

RICE, SEARCY C

ROMERO, SARA

TENNEY, CHASMINE

TURNER, MICHAEL S

WASHINGTON, KEVIN D

WURM, GINA

13204 CHOI, ROSA

ESTRADA, WILLIAM

EVANS, EDDIE

GARCIA, CHRISTOPHER V

GINN, BRANDI

KELLY, KALAYAH

KHAN, TEHMINA

LINDSEY, AMBER N

MONTOYA, YESENIA

MOORE, DUSTINE R

PEREZ, JULIO

QUAMINA, DOMINIQUE

SAMANIEGO, JASMIN

SCHILLING, ROBERT E

TATE, DANA S

THAI, DANNY

THOMPSON, BRITTNEY

UNGER, DION

13218 BARBA, ANDY

**BOVINO, MICHELLE** 

BUFFORD, KIMBERLY M

BUNKLEY, MARJSHETTE

BYRD, PATRICE

CALCOTE, SHERRI

COLEY, MICHELLE

DAVIS, OMOR

EDWARDS, LAKEE D

FELIX, ROBERT

FILIPPONE, GIUSEPPE A

GOMEZ, MARIA

HARPER, EDDIE

HENDERSON, MYNETTE

HERRERA, KEVIN

HESSELTINE, LANCE

JAMES, KRISTEN

JONES, TERREL

JULES, APRIL

DAY ST 2014 (Cont'd)

13218 13221 13232	MARQUEZ, MAYRA MENDOZA, LESLIE MILLER, LARISSA OLVERA, MELISSA PLATO, DANIELLE PORTIS, KATHLEEN QURAISHI, SIRAJ M SAKHI, HOMAIRA SMITH, DANIEL STEPHENS, ZENA VANDERLINDEN, LAURA VELASQUEZ, JUAN SOSA, MARIA G AARON, JOHN H ALMANZA, ROBERT G
	ASHLEY, BESSIE CABRERA, JOSE L ESTERA, ROMUALDO B ESTRELLA, MARY A FELIPE, SOLIS GRIMES, CONNIE HIRIAMS, KYNA
	HUNTER, KERWINN L JIRON, ALFONSO J MOORE, MARIE PERAZA, CELESTE L PHOENIX WHOLESALE INC PORTILLO, JAMES R
	ROSS, AHMBRIA ROUSE, NICOLE SANMIGUEL, ROMER E SELLES, BARBARA SHILLEH, RAYAH SPENCER, JAN P
13335 13347 13361 13415	STARK, BRUCE G THOMAS, PATRICIA A TORRES, LAURA HUDSON, DAVONDRA GUZMAN, FRANCISCO J PACHECO, KARINA NAKU, WAITY
13417 13431 13433 13447 13449 13451 13477 13550 13562	GONZALEZ, GEOVANNI MARTINEZ, BERTHA OCCUPANT UNKNOWN, GUTIERREZ, LUIS I VALLE, CARLOS HERNENDEZ, SUSANA HEMPHILL, DAVID GARCIA, VERONICA NEGRETE, LUCILA
	•

Target Street Cross Street Source
- Source EDR Digital Archive

DAY ST 2014 (Cont'd)

13570	,
13572	
13580	
13617	•
13620	JAYS MOBILE AUTO BODY REPAIR & DENT
	SIRITHONGDY, SOMBATH
40000	TIPPER, CRYSTAL
13622	TA, HAO H
13624	DEMUNOZ, MARIA
13631	GODOY, ANTONIO
13633	TELLEZ, GABRIELA
13638	LEYBA, NANCY
13640	CASTILLO, FLORENTINA
13643	SPRAGUE, SCHANDRA
13645	OCCUPANT UNKNOWN,
13647	LOPEZ, ELIAS
13654	OCHOA, MICHAEL F
13660	
13661	, -
13680 13682	CASTRO, JOSE MENDIVIL, ANEL C
13688	CAMBON, LORENZA
13690	MENDIVIL, ABIGAIL
13790	PULVER, JERI S
13792	OCCUPANT UNKNOWN.
13804	MCMILLAN, MRAGARET
13806	PARKER, SHANAZA
13808	RAMIREZ, ROD
13810	OCCUPANT UNKNOWN,
13887	OCCUPANT UNKNOWN,
13895	RUDLEY, T
13909	JOHNSON, DANIELLE
13915	VARGAS, GILDARDO
13927	DAVIS, JESSE P
13949	HERNANDEZ, AUDREY
	MARIN, CRISTINA
	PAEZ, MELISSA
14050	BAS RECYCLING INC

Target Street Cross Street Source

→ EDR Digital Archive

# **BAY AVE 2010**

21762	SAM, JACK R
21768	YANG, CHAKOU T
21769	CLINE, DAN J
21775	OCCUPANT UNKNOWN,
21784	OROZCO, DEBORAH A
21798	MACKLIN, TERRY
21817	GONZALEZ, JUAN
21818	LOPEZ, CARLOS
	NAVARRO, GABINO
21819	VARELA, MARIA
21823	PRECIADO, INES Y
21827	MONTOYA, ROSI
21830	MARTINEZ, VICTOR
21842	GARCIA, ROMAN S
21850	ZAVALA, JUAN
21852	ALCALAZ, JOSE C
21891	BANSAL, MADHU
21893	MOLENA, ALICE
21895	FLORES, JOSIE
21905	SOLIS, ANDRES
21907	OCCUPANT UNKNOWN,
21909	RAMSEY, JAKEIM
21911	LE, STEVEN
21913	PEREZ, DEBORAH
21918	CRUZ, PEDRO J
21948	MARTINEZ, CONRADO Z
22007	MCDERMOTT, JOHN P
22011	JERMEAY, ANDREW
22015	BEHRENS, STEVE C
22020	GOHLKE, ROBERT O
22045	OATON, PRISILA
22063	PESQUEDA, JUAN
22085	CHENG, YUNFENG
22103	PEREZ, NORBERTO
22117	MAGANA, FELICIA

**DAY ST 2010** 

12400 LOWES 12410 **WENDYS** 12420 MORENO VALLEY DENTAL MORENO VALLEY YOGURT 12430 JAMBA JUICE NUTRITION ZONE MORENO VALLEY **SPRINT STARBUCKS** 12500 SPORTS AUTHORITY 12510 COLOMA, BEVERLY **QDOBA MEXICAN GRILL** RUSSELL, JAMISHA L **TMOBILE** 12580 MIMIS CAFE 12600 APPLEBEES NEIGHBORHOOD GRILL 12610 PANDA EXPRESS 12700 COSTCO DRUMMOND RITA OD 12840 PORTILLOS HOT DOGS 13024 CARROLL, JENNY DAVIS, CHRIS EASTLAND, JASMIN EDWARDS, ALAN L FORD, TAMARA A GIBBS, YONTE L MCKINNEY, ANTOINETTE MURPHY, DANIELLE NASIHA, RENEE NEWMAN, GLORIA OCANA, GERARDO OLIVA, ESTEBAN R SOTO, COREY VALENCIA, VICTOR WHITLEY, JUANITA WOODS, BLAIR 13048 ARELLANO, ALEJO AYALA, ERIC BARRAZA, GABRIEL BONDS, KEAIRA CALDERA, ARACELI CASTRO, THRIZA CHILDS, RANDALL R COOPER, ELICIA J CORCORAN, ANNE K FORD, HALEEMA GORDON, DESMOND GRIMM, CHRISTINE HELMY, MELAD LYON, BEVERLY

MIRZA, SAMINA

DAY ST 2010 (Cont'd)

13048 MORALES, DIANA

MORIN, JOSHUA PEARSON, RODNEY PHIPPS, PATRICK REYES, ARACELLI

RICHARDSON, STEPHANIE

SCOTT, MARQUISHA

SHAW, DEBRIA

SHEA, JONATHAN W

STEFFANI, HEATHER

SUAREZ, VICENTE

TOMASELLI, RALPH V

WALTER, R

WILLIAMS, CYNTHIA

YAIY, PALLA

13072 ATKINSON, AMANDA J

AVALOS, ARTURO A

CARTER, J

CHARLTON, CHARLES D

COOPER, KELLY

COTA, MARIA

CUMMINGS, DESHAUN

DUKE, RONALD C

FERNANDEZ, RODRIGO

GALICIA, MARIA

KHAMCHANTHAVISOUK, SENGPHET P

LYMON, VINCENT

MARTINEZ, ANGELA I

NOWDEN, RASSAAL

PALLEY, NADINE P

PAZ, ADRIANA

RAMEREZ, ADRIANA

SANCHEZ, PATRICIA

SMITH, MEGAN A

SOLOMON, SHAUN W

STOKES, SARA A

THOMAS, PHYLLIS

WASHINGTON, DUWAINE S

13096 ADDISON, FLORICA

ALBERT, BRYAN

CANCIO, EDWARD

CARROLL, CASEY

CERVANTES, KRISTEN

CLINE, CHANDRA

COLLINS, JESSICA C

CRAMER, AMANDA

ESCALERA, DON J

FAELDAN, HARRY F

FESTA, SAMANTHA L

FRIAS, CAROL L

6289206.5 Page: A21

DAY ST 2010 (Cont'd)

13096 GALAVIZ, ALEX

HANEGAN, STEVEN

HANKACHE, CHEDID

HARRISON, STEVEN D

JIMENEZ, ALFREDO

LEON, MARC A

MARTINEZ, JOHN

MORRIS, KAWASKI D

MORRIS, MANUEL

MORSE, JILL

OLIVER, M

PADUA, EMERSON

SPINELA, GARY J

SWETT, CHRISTINA

SYKES, SHENTELL

TIGHE, JONATHAN

VERA, APRIL

13120 VILLAS AT TOWNGATE

13134 BRUINS, RENISHA

DARBY, MELITA

DRECHNEY, CASIMIR

FORD, PHYLLIS C

GACHIENGO, JAMES

GALICIA, MARIA

GIMENEZ, BRENDA E

HOALIM, JONATHAN

JONES, DAVID

LAND, ELIZABETH

LIGONS, DAVID E

MARTENS, KATHLEEN

NICOL, ANGELA M

RANGEL, BEATRIZ

RODRIGUEZ, JASON

SCOTT, CHANTELL Y

STAGER, SAMUEL R

13148 ADAMSON, GERRY

ALVAREZ, IRENE

AMERSON, MELONDY

BREGETH, YAMIN

BROWN, SADE

GIBSON, LATAWNYA

GORMAZ, MAURICIO A

HAMILTON, RICHARD R

JOHNSON, CEDRICC

LESLIE, ANGELA

MAY, SHANNON

MCDOWELL, JESSIE

PEREZ, JAVIER

PILLOW, KRISTIE B

RAMESHJAN, FARDIN

DAY ST 2010 (Cont'd)

13148 RODGERS, DOMINIQUE

ROWE, ROBERT A

RUIZ, ASHLEY

SHOMOE, BRITTANY

THOMAS, BOBBY

VINES, DAWN

13162 AMADOR, JESSICA

BELL, ERIC A

COLLINS, BRENTON

DELEON, VINCENT C

DEMERITTE, DOLORES

GODFREY, LARRY

GUTIERREZ, GREY V

HARRIS, LAVAREZ

HIBA, SHILLEH

JABBAAR, AHMAD

JOHNSON, SHERLEY A

JOHNSTON, KENNETH G

LARES, ALFONSO

LEWIS, LATOYA

MANGAL, PAJENAPH

MARSHALL, K

RANDOLPH, ANGELA

REBOLLO, MORAIMA

SANDERS, SARAH

SOSA, EDUARDO

THOMPSON, DAETESHIA R

VANCE, DONOVAN

VARA, J

VILLATORO, SARAH D

WILLIS, CARLENE J

WILSON, STEVEN

WORSHAM, ANGELA M

13176 AMESCUA, VICKY

BLUNTSON, TRITEES M

BOGAR, SHANNON

CANDIA, RAUL A

COLLAZO, SANDRA

**CUNNINGHAM, TIM** 

DIXON, CHRISTIAN

ENCINIAS, MACARIO

FATTARUSO, JESSICA

GARNICA, ROSARIO

GIDEON, ROCHELLE G

GONZALES, DAVID

GREEN, PAMELA

GUTIERREZ, PEDRO

JOHNSON, VANCE

MAIORANO, CARLO P

NAVA, AUDRIE

DAY ST 2010 (Cont'd)

13176 NYGARD, GREG

RICHARD, MELVIN

RODGERS, VERONICA R SADDLER, NORVELL L SANCHEZ, FERNANDO A

SUPREME COOLING HEATING & AIR

THOMPSON, STACEY L WHITEHEAD, TONI WILLIAMS, KERYUS

13190 ANDERSON, ROSE

BLANDINO, SYLVIA BUTLER, DERAY CALDERA, RAMIRO A DORADO, LORRAINE

GARDNER, AMY
GIBSON, FLOYD
GUESS, DONNIE E

HERNANDEZ, BRENDA HODGE, ANTOINETTE

HULST, JACKIE M KIM, NAN Y

MATA, JUSTIN

RAMIREZ, SALENA M THOMAS, PAYTON WILLIAMS, RICHARD

WURM, GINA

13204 BENTON, PHILIP L

DEADMON, SHATAIL

EVANS, EDDIE

FORSYTH, LINDA M

GARCIA, CHRISTOPHER V

GAYTON, SALENNA GOODALL, KRYSTINA

HSU, KAREN

JACKSON, KALEESHA

MARTIN, GARY PERVEZ, SAMIA

QUAMINA, DOMINIQUE STEPHEN, JOSEPH T

A/ATOON KEVING

WATSON, KEVIN E

13218 ADOLFO, S

BELL, QUINTIN BROOKS, IVAN C

BUFFORD, KIMBERLY M

CHEN, ZHIHUI COLEY, MICHELLE CORONA, ANALILIA FOSCI, SIMONETTA HIGGINS, CASSANDRA M

LOPEZ, MARIA A

Target Street	Cross Street	<u>Source</u>
-	✓	<b>EDR Digital Archive</b>

DAY ST 2010 (Cont'd)

		(	
13218	MARQUEZ, MAYRA		
	MCINTOSH, GAIL A		
	QURAISHI, SIRAJ M		
	RIDER, ROSE		
	RIVERA, DIEGO		
	RODGERS, JARRETT M		
	SANDOVAL, MARIA		
	SEA BREEZE MORTGAGE INC		
	SHEPPARD, OLIVIA		
	STEPHENS, QUINELL B		
	TATE, JAMAR		
	THOMASON, TOWANA		
	TURNER, THERON		
40004	WILSON, J		
13221	CORONA, PEDRO		
13232	ACEVEDO, MICHAEL		
	CASTILLO LETICIA		
	CASTILLO, LETICIA CAYSON, AUDREY J		
	CHISM, IRMA L		
	CHOE, RON H		
	CYSTRUNK, JULIA		
	ESTERA, ROMUALDO		
	FLOYD, KEICIAN		
	FLUKER, MONIQUE		
	FORTIER, JENNA		
	GARCIA, JAVIER P		
	GONZALEZ, OMAR		
	GRIFFIN, TEDDI A		
	HOLT, MYISHA N		
	MARQUEZ, ROBERTO C		
	MOORE, ROSE M		
	OLIVER, MARCELLAS		
	PERAZA, CELESTE		
	PHOENIX WHOLESALE INC		
	RELEFORD, LATOYA		
	RODRIGUEZ, ANGEL		
	WALKER, DONTAE		
	WASHINGTON, KRYSTAL		
13297	MARTINEZ, MARIA		
13335	PENA, AURELIO		
13347	AVALOS, YULMA I		
13361	SANCHEZ, MONICA		
13415	ALVAREZ, PEARLIE M		
13417	OCCUPANT UNKNOWN,		
13433	RIVERA, ERIKA		
13447	GUZMAN, OMAR A		
13449	VALLE, CARLOS		
13451	HERNANDEZ, SUSANA		
13477	HEMPHILL, DAN		

Target Street Cross Street Source
- Source EDR Digital Archive

DAY ST 2010 (Cont'd)

	WILLIAMS, CAROL L
	ARCHER, MARQUIS C
13570	
13572	- , -
13580	
13617	-,
13620	OCCUPANT UNKNOWN,
	TORRES, FIDEL
	OCCUPANT UNKNOWN,
	GODOY, ANTONIO
	PILKINGTON, NANCY
13638	•
13640	- , -
13643	
13647	,
13654	,
13660	,
13661	RODRIGUEZ, LAURA
13682	MENDIVIL, ANEL C
	CREDIT, CAROLINA
13690	MARTIN, JEAN M
13790	OCCUPANT UNKNOWN,
13792	MARINO, STEPHANIE
13804	,
13806	PARKER, SHANAZA
13808	THEUS, ASHLEY
13810	OCCUPANT UNKNOWN,
13812	,
13889	,
13895	RUDLEY, T
13909	JOHNSON, DANIELLE
13915	ADAMS, GARY R
13920	OCCUPANT UNKNOWN,
13927	DAVIS, JESSE P
13949	MARIN, CRISTINA
	SANCHEZ, MAGDALENA A
	TAMARIZ, BERNABE
14050	BAS RECYCLING INC
	ENVIRONMENTAL MOLDING CONCEPTS

THOR CALIFORNIA MIRAGE DIV

6289206.5 Page: A26

Target Street Cross Street Source

→ EDR Digital Archive

# **BAY AVE 2005**

21762	PINEDA, ARMANDE
21768	YANG, PAO
21769	CLINE, DAN J
21775	WILLIAMS, RODNEY K
21784	CAMARENA, ALBERTO
21798	MACKLIN, TERRY
21809	KOTERWAS, EDMUND A
21817	GONZALES, JUAN
21818	NAVARRO, GABINO
21819	JAVEREGUI, JOSE
21823	PRECIADO, INES S
21827	ALONZO, ROSIE
21830	WISE, BRUCE A
21850	ZAVALA, JUAN
21852	ALCALAZ, JOSE C
21891	VILLAVERDE, LORI B
21893	SOLIS, FELICIANO
21895	FLORES, JOSEFINA
21905	SOLIS, ANDRES
21907	ALCALA, PEDRO
21911	PEREZ, JOSE M
21913	PEREZ, DEBORAH
21918	CRUZ, PEDRO
21948	MARTINEZ, CONRADO Z
22007	MCDERMOTT, JOHN P
22011	JPM UNLIMITED
	OCCUPANT UNKNOWN,
22020	OCCUPANT UNKNOWN,
22029	ARMSTRONG, CYRIL J
22063	PESQUEDA, MARIBEL
22103	PEREZ, NORBERTO
22117	FISHER, PATRICK J

# **DAY ST 2005**

40400	LOWES HOME IMPROVEMENT
	LOWES HOME IMPROVEMENT
12410	WENDYS
12420	WENDYS CONSOLIDATED RESTAURANTS
12420	BRIGHT NOW DENTAL
	MORENO VALLEY DENTAL
10100	STARBUCKS CORP
12430	NEXTEL RETAIL STORE 2622
12530	CIRCUIT CITY
12700	COSTCO MUCI ESALE
12221	COSTCO WHOLESALE
13221	MONDRAGON, JULIA
13277	OCCUPANT UNKNOWN,
13319	SPRAGUE, JAMES C
13335	PENA, AURELIO
13347	AVALOS, YULMA
13361	CABANAS, ROSALBA
13415	ROMERO, CARLOS D HERRERA, MAGA
13431	•
13433	OCCUPANT UNKNOWN,
13445 13447	CALLOWAY, ROBERT AMIAL, RAUL
13451	FLORES, GONZALO
13477	CASTLE, ANA V
13550	WILLIAMS, CAROL L
13562	ARCHER, MARQUIS C
13570	MCGLOTHEN, FREDERICK
13580	NUNEZ, JOSE N
13617	LAMAS, GONZALO
13620	OCCUPANT UNKNOWN,
13622	OCCUPANT UNKNOWN,
13631	DUARTE, ARACELY
13633	OCCUPANT UNKNOWN,
13638	LITTLE, ROMA
13640	ORTIZ, LETICIA
13643	RAMIREZ, RAQUEL
13647	OCCUPANT UNKNOWN,
13654	OCCUPANT UNKNOWN,
13660	GOTTSCHALK, ETHAN O
13661	RODRIGUEZ, LAURA
13680	MIRANDA, ODILIA
13682	EXPO A / C & HEATING
	EXPO A/C & HEATING
13688	CASTRO, SUSANA N
13690	OCCUPANT UNKNOWN,
13790	OCCUPANT UNKNOWN,
13792	PULVER, JERI S
13806	OCCUPANT UNKNOWN,
13808	ANGUIANO, MARIA
13810	OCCUPANT UNKNOWN,
13812	OCCUPANT UNKNOWN,

Target Street Cross Street Source
- ► EDR Digital Archive

DAY ST 2005 (Cont'd)

13889 SMITH, RYAN
13909 KILLIEN, SHAUNI L
13915 AVALOS, CESAR E
13920 HEREDIA, ARMANDO
13927 DAVIS, JESSE P
13942 OMALLEY, MICHAEL D
13949 MARIN, CRISTINA
PERES, LEATHA
REVALCABA, JOSE
SANCHEZ, MAGDALENA A

Target Street Cross Street Source

→ EDR Digital Archive

21768	FAJARDO, ISRAEL
21769	CLINE, DAN J
21784	OROZCO, MANUEL
21798	MACKLIN, TERRY
21818	NAVARRO, GAVINO
21819	JAVEREGUI, JOSE
21823	OCCUPANT UNKNOWN,
21827	ALONZO, ROSIE
21830	WISE, ROBERT A
21842	LOPEZ, AMALIA
21850	OCCUPANT UNKNOWN,
21852	OCCUPANT UNKNOWN,
21884	OCCUPANT UNKNOWN,
21893	SOLIS, F
21895	YEPES, ROBERTO R
21905	OCCUPANT UNKNOWN,
21911	PEREZ, JOSE M
21918	OCCUPANT UNKNOWN,
21948	ESPARZA, DANIEL P
22007	DOTY, ROBERT E
22011	OCCUPANT UNKNOWN,
22015	OCCUPANT UNKNOWN,
22020	GOHLKE, ROBERT
22029	OCCUPANT UNKNOWN,
22063	OCCUPANT UNKNOWN,
22085	VIZTHUM, HELEN M
22103	SUAREZ, ANA M
22117	OCCUPANT UNKNOWN,

12700	PRICE COSTCO
12700	TRAN, JANET
13221	HERRERA, JESSE
13277	GRIFFIN, WILLIS
13319	SPRAGUE, JAMES E
13335	WILLIAMS, STEVE
13347	OCCUPANT UNKNOWN,
13361	MIGUEL, ROBERT S
13387	OCCUPANT UNKNOWN,
13415	OCCUPANT UNKNOWN,
13417	•
13431	,
13445	ESQUEDA, GINA
13447	MENDOZA, E
13449	CALLOWAY, CAROLE
13451	LYNCH, DARRYL
13477	OCCUPANT UNKNOWN,
13550	WILLIAMS, LYNN
13562	•
13570	OCCUPANT UNKNOWN,
13572	OCCUPANT UNKNOWN,
13580	OCCUPANT UNKNOWN,
13617	OCCUPANT UNKNOWN,
13620	OCCUPANT UNKNOWN,
13622	OCCUPANT UNKNOWN,
13631	OCCUPANT UNKNOWN,
13638	OCCUPANT UNKNOWN,
13643	FRASER, ANGELA M
13645	OCCUPANT UNKNOWN,
13647	OCCUPANT UNKNOWN,
13660	OCCUPANT UNKNOWN,
13680	FIELDS, MICHAEL D
13690	OCCUPANT UNKNOWN,
13790	PULVER, ELEANOR L
13804	PEREZ, DAVID
13808	OCCUPANT UNKNOWN,
13887	OCCUPANT UNKNOWN,
13915	OCCUPANT UNKNOWN,
13920	TATE, LEETTA B
13927	DAVIS, JESSE
13942	OCCUPANT UNKNOWN,
13944	OCCUPANT UNKNOWN,
13949	PERES, LEATHA
	SANCHEZ, M A
14050	MAESTRO PRODUCTS INCORPORATED

Target Street Cross Street Source

→ EDR Digital Archive

21762	_ ,
21768	
21775	HANSON, TORD S
21784	OCCUPANT UNKNOWNN
21798	MACKLIN, TERRY
21809	KOTERWAS, EDMUND A
21817	JAUREGUI, JOSE J
21819	JAVEREGUI, JOSE
	SANTIAGO, LASARO
21823	VENEGAS, K
21825	BARRON, HARMONY
21827	OCCUPANT UNKNOWNN
21829	OCCUPANT UNKNOWNN
21830	WISE, ROBERT A
21842	WEAVER, CORA
21850	RUIZ, MICHAEL
21852	
21884	COTTRILL, JAMES
21891	GREERWHATLEY, SHERISE L
21893	KLEIN, JOSEPH R
21895	CORDOVA, BRENDA
21905	SOLIS, ANDRES
21907	LOWTON, LORETTA
21909	OCCUPANT UNKNOWNN
21948	HELLEM, VERLA
22011	MCDERMOTT, JOHN
22015	OCCUPANT UNKNOWNN
22020	,
22029	
22045	
22057	OCCUPANT UNKNOWNN
22063	CUEVAS, VIRY
22085	OCCUPANT UNKNOWNN
22103	OCCUPANT UNKNOWNN
22117	OCCUPANT UNKNOWNN

Target Street

Cross Street

### <u>Source</u>

EDR Digital Archive

# **DAY ST** 1995

12490	PERMA CONCRETE
13221	GIBERT, MANDI
13277	KELLEY, JOSEPH
13319	DUNLOP, JAMES A
13347	OCCUPANT UNKNOWNN
13361	SANMIGUEL, ROBERT
13415	OCCUPANT UNKNOWNN
13433	MERAZ, LOUIS
13445	OCCUPANT UNKNOWNN
13447	OCCUPANT UNKNOWNN
13449	OCCUPANT UNKNOWNN
13477	OCCUPANT UNKNOWNN
13562	OCCUPANT UNKNOWNN
13570	HAGEMAN, VICKIE
13572	OCCUPANT UNKNOWNN
13580	OCCUPANT UNKNOWNN
13581	OCCUPANT UNKNOWNN
13617	OCCUPANT UNKNOWNN
13620	PRASAVATH, S
13622	NUTTER, DAVID
13624	OCCUPANT UNKNOWNN
13640	OCCUPANT UNKNOWNN
13645	VOLBERGS, SHERRI
13647	MENDOZA, ARCADIO M
13654	OCCUPANT UNKNOWNN
13680	AYALA, SYLVIA
13682	JACKSON, SHIRLEY
13688	WELCH, J T
13690	PESCE, J
13790	PULVER, ELEANOR
13804	GARCIA, JANET
13887	HOLMBERG, HOWARD E
13909	NUNN, C
13915	OCCUPANT UNKNOWNN
13920	OCCUPANT UNKNOWNN
13927	DAVIS, JESSE
13946	OCCUPANT UNKNOWNN
13949	BAEZA, EMMA
	GARCIARANGEL, ROSA
	MACIAS, ALFONSO

VELAZQUEZ, MARGARI

6289206.5 Page: A33

Target Street Cross Street Source

→ EDR Digital Archive

21701	ALLEN, JOE R
21718	GOTTSCHALK, BRIAN
21730	HANSON, NELS
21775	HANSON, TORD S
21798	MACKLIN, TERRY
	THOMPSON, R J
21809	KOTERWAS, EDMUND A
21819	JAVEREGUI, JOSE
	SANTIAGO, LASARO
21884	COTTRILL, JAMES
21893	KLEIN, JOSEPH R
21948	MUNIZ, GARY
22007	DOTY, ROBERT E
22020	GOHLKE, O W
22125	PEREZ, JORGE L
22226	MORENO VLY GUEST HM
22266	JACOBS, MARY
22277	DIAZ, PAUL
22290	GLASPIE, JACK
22433	WILSON, C W
22465	ADKINS, E
22474	ZARANDIN, JESUS M
22488	JENTS, NORMAN
22511	HARRIS, DAVID M SR
22541	TERRELL, ROBERT
22575	SHILLING, DOUGLAS
22650	MORRISON, ALVIN
22800	LEE, HENRY S
22801	DUNNINGTON, DANIEL
22812	AVILA, C
22813	WALLACE, RUBY
22827	HERNANDEZ, VICTOR M
	ZARAGOZA, MARIA D
22828	PICOU, R
22839	RAMIREZ, SERGIO
22851	GONZALES, F
22870	FALLIN, BARBARA M
22920	KINCHEN, ANTHONY
22940	SHARPE, PAUL L JR
23007	PLANETA, ADOLPH

Target Street Cross Street Source
- Source EDR Digital Archive

12490	PERMA CONCRETE
12920	TARAH RFNG PRODUCTS
13277	KELLEY, JOSEPH
13347	DORFF, EILEEN
13445	BRANCH, MICHAEL
13550	TONGA, SLOSIFA
13601	SPIZER, DAVID
13620	PRASAVATH, S
13643	MANIXAI, SENKEO
13682	JACKSON, SHIRLEY
13790	LABEAU, NATHAN
13804	AGUILAR, CAROL
13808	FOUTS, DOUG
13915	CHONG, SANGKI
13927	DAVIS, JESSE
13949	MACIAS, ALFONSO

### **BAY AVE** 1990

	AV 92508 ERSIDE		
1117	EDGEMONT AREA		
21701	ALLEN Dennis GOTTSCHALK Brian	653-4512 653-4035	
21730	HANSON Nels	653-3927	
21740	CROUSE Chas C	653-3814	
21753 21762	XXXX	00	
21769	XXXX	00	
21784	XXXX MACKLIN Terry	00 653-1572	
21819	JAVEREGUI Jose	653-6544	
21823 21827	PRECIADO Peter XXXX	00	
21829	XXXX	00	
21830	XXXX	00	
21850 21884	COTTRILL Jas	00 653-0268	
21891	XXXX	00	
21895	XXXX	00	
21913	XXXX	00	
21948	MUNIZ Billy XXXX	656-5488 00	
22007	DOTY Robt E	653-3208	
22011	MCDRMOTT Nazan	656-5604	
22015	MOORE Richard A GOHLKE O W	00 653-3864	
22045	XXXX	00	
22063 22085	XXXX	00	
22103	MCLEAN Allen	653-4960	
22116	XXXX	00	
22117 22118	HOBSON Eunice	00 653-2772	
22120	SCHUCHARDT Anna	653-7830	
22124	XXXX	00	
22143	RODRIGUEZ Irma H	00	9
22156	XXXX	00	
22158 22160	XXXX	00	
22162	XXXX	00	
22265	WILCOX Robert V	00	3
22277	DIAZ Paul	656-1844	į
22289	PARKS Michael C	00	1
22290 22307	GRAVES Ron G	00	
22320	CARSON Harol B Rev	656-7147	,
22321	WILLIAMS Linda B HALLMAN Vera	00	
22343	SECHANG Phath	656-2939	ľ
22355	SECHANG Siene XXXX	00	1
22362	XXXX	00	
22367	XXXX	00	
22376	MCDANIEL Richard E	00	4
22402	PILECKI Cecil	656-1129	
22414	PILECKI Shirley	656-1129	
22414	XXXX	00	
22433	WILSON Caroline W	653-7532	
22438 22450	XXXX SISLER Eva	00 656-2250	
	SISLER Jas	656-2250 656-2250 653-2531	
22453 22462	HALPAN I XXXX	653-2531	-
22465	KURTZ Hardin M	00	*
22474	ZARANDIN F E	653-5254	
22481	ZARANDIN Jesus M	653-5254 00	
22488	JENTS Norman	653-4314	
22511		653-3061	-
22520	TUNSON Oksun TERRELL Robt	00 653-0086	į
	TERRELL Sonya	653-0086	
22551 22560	XXXX BUDGE J S	00 656-3225	6
22000	BUDGE Janice S	00	-
22575	SHILLING Douglas	656-7351	-
22610	ORONA Michael L TOLMAN Thomas E	00	6
22628	DAVIS Dean A	00	7
22650 22676	MORRISON Alvin C COPELAND Catherine	00 656-6800	1
22690	THANH Van P	00	100
22730	XXXX	00	
22750	JACKSON Kathleen L XXXX	00 +	-
22760	WALTER Gerald J	00	-
22780	XXXX LEE Henry	00 656-2170	
22801	KAY M K	653-7039	
	NAGLE Patrick	00	į

6289206.5 Page: A36

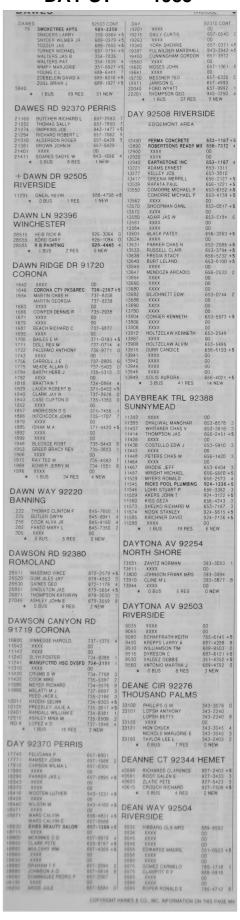
#### **BAY AVE** 1990

	AV 92388	
MOR	ENO VALLEY	
21740	OHARA Edward R	00 +1
21753		00
21762		00 +0
21768 21769	ACDIOSTATUCS I D	00 +0
21798	VIKING FENCE CO	653-9663+1
21809	KOTEHWAS Edmund A	656-3840 +1
21817	TADIA Guillarmo	00
21818	LEGG Kenneth	656-5211
21819	JAUREGUI Edna PRECIADO Ines	00 656-1627 00 +1
21827	SHAFFER David N	00 +1
21830		00
21842	BARTLETT James A	00
218421/2	THOMPSON IIa WEAVER Cora	
21850	ENCINAS Jesus	653-0373
2,000	RUBAL Juana A	00
21891	MELVIN Bobby E	00
21893	RUBAL Juana A MELVIN Bobby E KLEIN Joseph R BAUSLAUGH Robt	00
21905%	STUBBLEFIELD S	656-2481 + 00
21907	XXXX	00
21909	HILL CACILA	
22029	ARMSTRONG Cyril J GALLARDO Mario CREWS Cynthia L	00
22045	GALLARDO Mario	653-1469 +
22117	CREWS Cynthia L GEARHART Geneva O	00 +
22120	QUALLS Lawrence A	00
22125	ALANIZ Mark M	00
00.55	MARTINEZ Jesus E	00 +
22156	BERTAUX Jas	656-1747 +
22158	XXXX MILLER Jim	00 +
22162	EASLEY Bernard	00 +
22170	XXXX	00
22203	NICHOALDS James D	00 +
22210	EVANS Annie Mae	653-1327 + 653-9910
22220	REYES Ramon	653-8952 +
	ZARAGOZA Alberta	00
22266	BROTHERS Michael A	00 +
22289	BILLINGSLEY L R	00 656-1168
22290 22307	GLASPIE Jack GRAVES Ron G	656-1168 00
22355	XXXX	00
22362	JONES Harold	653-6403 +
22367	ALVAREZ Hector H	00
22376 22388	WALDRON Jerry L ROLAND Axie L	00
22395	ISAAC Dixie	656-6317 +
22424	PLASTER Tim	656-4612 +
22433	STANLEY Dan L	00 +
22438		00
22462 22481	JOCKS Joseph GRIFFIN Joyce	00
22487	KERZIC Theresa M	00
22520	TUNSON Oksun	00 +
22551	LEBER J	656-1420 +
22610	TOLMAN Thomas E	00
22650	MORRISON Alvin MORRISON Victoria	656-4159
22690	PHAN Thanh V	00
	THANH Van P	00 +
22730	CLEVEN Dwight J	656-0311 +
22750 22751	JACKSON Clifton B BROYLES Cindy	00 +
22101	GRINDLE L	653-6302 +
	MOUNIQUE	000 1011
22780	NEASE Lonnie M	00
22801	ASHLEY Trudie FIELDS Mary L	653-4208 + 00
	ASHLEY Trudie FIELDS Mary L JOHNSON Raymond E NAGLE Patrick DILLON Michael D	00 +
	NAGLE Patrick	00 +
22813	DILLON Michael D	00 +
	MILLS Michele D NORMAN Michael	()() +
	VIII AVICENCIO Inca	653-6754
	VILLAVICENCIO Jose WALLACE Ruby	00 +
	WASSON W Tom	656-3624
22827	ESQUIVEL Olga	00 +
22222	HASHED Shareelah N	00 +
22828 22839	WALLACE Ruby WASSON W Tom ESQUIVEL Olga RASHED Shareefah N PICOU R GONZALES Denise SCOTTO Dominique DAVIDSON J CERDA Richard	656-2041
22003	SCOTTO Dominique	656-4834 +
22851	DAVIDSON J	00 +
22863	CERDA Richard	653-1538 +
00070	CERDA Silke G	653-1538 +
22870	WOODWARD Frice A	00 +
22880	CARTER G	656-1240 +
22930	PIOTROWICZ Steven W	653-0758 +
22950	ATLAS A	653-2304 +
23007	DAVIS Rosina B	00
	MALINEY Michael	653-2319
	PLANETA Adolph Sat	656-1208
	ROBINSON Peggy N	00
	TYLER Darron	653-2129 +
23015	BURDETTE Teresa	653-0433
	HEHHEHA Huben P	653-0581 +
	DAVIDSON J CERDA RICHARD CERDA SIIKE G KIMMAN Brian A WOODWARD Erica A CARTER G PIOTROWICZ Steven W ATLAS A DAVIS ROSINA B HILLS George MAUNEY Michael PLANETA Adolph Sgt ROBINSON Peggy N TYLER Darron BURDETTE Teresa HERRERA Ruben P LOFOUIST Randy REEVES Virginia K	00 +
	LOFQUIST Randy REEVES Virginia K SIMS Brenda SIMS Edmond	653-6105
	SIMS Edmond	653-6105

6289206.5 Page: A37

		7117.64	noibe -			-
1	DAWS	ON CNYN RD	91719 CONT	DAY		92370 CONT
	11143	XXXX KISSINGER Lynn	00 +0	19260 19280	XXXX GIORDANO Joseph R	00
0	11227	FETZER Robert F	00 +0	19320 19340 19400	BERRY David W XXXX	00
7	11241 11310	*MANUFCTRD HSG DVSFD *BLACKBURN NURSERY	735-9599 9	19400	CUNNINGHAM Gordon PLANT David *VALLEY PROP MANGMNT	657-3972 00 +
	11385 11420	CARRILLO Joanne COMPTON Donald W Jr	00 7 00 8	19560	XXXX	943-8783 + 00
	11425 11580	XXXX	00	19576 19620	WOODS Birk MOSES John	657-3046 + 657-1361
4	11985	FOX Ray L MELATTI M J	00 +0 737-6697 3	19641	SANDERS Anthony L GARCIA Jesus	00 943-7221
0	12011	BOTELLO N A LEHMAN Casey	737-1386 9 735-9632 8	19730 19871	MESSNER Ted *DOCS CONCRETE FLOOR	
5	12125	LAUGHLIN Lee A MILLIGAN Glenn	00 7 371-5076	19971 20040	JOHNSON Neysa R DOUGLAS David Jr FORD Wyat1	00
6 7 9	12126	MILLIGAN Lee	371-5076 00	*	2 BUS 55 RES	00 13 NEW
9	12401	RANDALL William E ASHLEY K C	734-8381 1	DAY	92507 RIVERS	IDE
3	NO #	ASHLEY K C LOPEZ A D 5 BUS 22 RES	272-1719 +0 737-1048 4 6 NEW		EDGEMONT AREA	
1	041					
		92387 RENO VALLEY		11961	TRAINOR Paul V KOESTER Michael R	369-8856 787-0753
	12125			11981	MCCULLOUGH Lee TRESSELLE Leo A 0 BUS 4 RES	781-9456 00
	72.120	*BANNER BEDDING *BLINDS PLUS	682-1423+0 275-0332+0	*	0 BUS 4 RES	0 NEW
5		*CA GLLRY HME FRNSHG *CANDY SALOON THE	686-3653+0 682-6422+0	+DA	YBREAK (90)	92343
6		*CANYON SPRGS CNMA 1	782-0800 9 788-3989+0	HEM	IET	
1		*CARD ATTACK *CARPET HOUSE *CINNAMON SWAN THE	784-2005+0 369-3377+0	2474 2482	PAUGH E R SMITH Paul	658-8106 + 929-7582 + 658-5400 +
1		*COPPER KITCHEN	784-6555+0 788-6002+0	2498	LEAVENWORTH Cecile LEAVENWORTH R J	658-5400 +
		*DECOR FURNISHINGS	684-9116+0 787-0502+0	*	0 BUS 4 RES	4 NEW
		*DECOR FURNISHINGS *FABRIC CITY *GREAT WSTRN CANDY *GREEN ONION RSTRNT	682-6422+0	DAY	BREAK TRL (8	3)
4			683-3363+0 787-0701+0	9238	7 MORENO VA	ALLEY
5		*KRAUSES SOFA FCTRY *LAVEY CRAFT BOAT CO	684-3900 9 682-8163+0	11383	XXXX XXXX	00
۱		*NATL LUMBER *NOAHS ARK CHRSTN BK *ORTHO MATTRESS&FURN	784-7450+0 275-9004+0	11395	XXXX XXXX	00
۱		*PATIO FACTORY THE	781-0503+0	11414	WEDDLE Ray	924-0850 +
9		*PHILAJIMS TV&APPLNC *PHOTO UNLIMITED	682-7770 9 686-7140+0	11431	XXXX COSTELLO Edw J	00 653-5910
7		*R J VALLEY FRNTR *S&W PLASTIC STORES *S&W STORES	781-8815 9 781-1090+0	11443	COSTELLO Ethel	242-5910 00
4		*SAW STORES *SOUP EXCHANGE *SPAR NAILS	369-0111 9 787-1990+0	11448	XXXX	00 242-6424
3		*TASCOR CONSTRUCTION	686-0682+0 787-6770+0	11479	BRODIE Jeff BRODIE Yvonne XXXX	242-6424
	12125	*VIDEO WIZ THE	683-6161+0	11516	XXXX MYERS Ronald	00 242-2573
3	12890	*PERMA CONCRETE *ROBERTSONS READY MX	653-1187 5 656-7372 4	11530	XXXX *RICKS POOL PLUMBING	00 924-1336
2	12920 13221	*K O R CAR WASH SPLY	656-3427 6 653-1311	11546	RYNDA John J LINDEKE P K	924-7091 247-2492
	13277	ADAMS Ernest KELLEY Jos DUNLOP James A	653-3810 00 4	11560	KISS Geza XXXX	242-4243
0 00 00 5	13361	DURIVAGE Cheryl A	00 5 00 +0	11573 11574 11585	NOSIK Stanley RAFFERTY Timothy	924-5615 924-0964
5	13433	FLORES Sammy BROYLES Steve LYNCH Timothy J	656-1264 +0 653-8313 6	11586	RAFFERTY Victoria XXXX	924-0964
	13451	ELLIS Lauren E	656-4712 +0	11598	XXXX 1 BUS 26 RES	00 1 NEW
6		ROSE Allison M TEMPLE Edward R	00 4			
0	13562	STULL Arthur J STULL Rita N HATLEY Sillas A	653-0039 +0 653-0039 +0		TONA AV 9225	4
9 5	13581 13601	SPIZER P M	00 4 653-7702 +0		TH SHORE	
6 7	13617 13622	CROCKER G W PURVIS Boyce	00 5 653-3036 +0	73581	ZAVITZ Norman ZAVITZ Pearl	393-3053 393-3053
7	13624	YOUNG Jerome YOUNG Patricia	653-0414 +0 653-0414 +0	73611 73621	XXXX HAMNER Poleta	00 393-3766
7	13631	MEDINA Ramon J TORRES Jimmy H CORREA Florentin	00 5	73687	THOMPSON David THOMPSON Nadine	393-1354 + 393-1354 +
7	13633 13640	LEONARD Michael D	00 5 00 +0	73800 73910	JOHNSON Frank Mrs CLINE M L	393-3884 393-3877
4	13643 13645	MANIXAI Senkeo PRESTON Robert A	656-1944 9 00 4	73944	XXXX 0 BUS 9 RES	00 2 NEW
5	13647 13654	MENDOZA Arcadio VELAZQUEZ Juan GOTTSCHALK Madona M	656-2533 2 00 5	DAY	TONA AV 9250	3
6	13660 13682	GOTTSCHALK Madona M DEJOHNETTE Alvin	00 4 656-4305 +0		RSIDE	
	13688 13690	WELCH Jonathan T PESCE Janet M	00 4 00 +0	9035	XXXX	00
7		YANDELL Mark YANDELL Pamela	653-2725 +0 653-2725 +0	9040 9055	DENBY Audie M JAMES Kenneth	00 354-7850
1	13790	GERMANY L PULVER Jeri L	653-3809 7 00 5	9060	SIMON Leroy L NGUYEN Kiet	00 +
6	13804	DURAN Heriberto BAKER Joan	00 5 00 +0	9065 9080	XXXX SCHAFFRATH Grace	00 785-6145
0	13806	DAVILA Jose	653-4719 +0 653-2549	9090	SCHAFFRATH Keith	785-6145 00
4	13887	HOLTZCLAW Kenneth WRIGHT Randy S	00 +0 653-5495	9450 9510	KREPPS Larry A ROSS Chris	687-4298 689-5935
4	13909	MCGINTY Alvis	656-6304 6	9515	ROSS Jo Ann DYRESON C	689-5935 687-6121
0	13927	DAVIS Jesse KEOGH Lloyd L	656-6002 6 00 4	9530	VANHOOSER Hans S	687-6121
	13944	NOVIESA Jose D SANDOVAL Amado T	00 5	9545 9560	XXXX ANTONIO Martha	00
	13946 13949	NORIEGA Manuel VILLALOBOS Jose	656-1892 +0 00 5	9575	FIELDS Thomas A 0 BUS 18 RES	00 2 NEW
	*	33 BUS 47 RES	43 NEW	DEA		
7	DAY	92370 PERRIS	3		N LN (87) 9233 E ELSINORE	0
1	17745	XXXX DAMSEY John	00 657-1988 2	34395	CALVIN R	674-4608
4	17771	RAMSEY John CARSON Wilma L	657-6305	34396	AUSTIN Tamara L	00 674-7057
5	18040	CARTER James R OLSON Henry	00 +0 943-2093 +0	34415	REYNOLDS Jack BARBEE C L	674-4671
	18088	STOKES Thomas W SCOTT Alfred A DUCKETT David J	00 +0	34416		674-2952 674-2952
ال	18290	DUCKETT David J HILL Mildred	00 8	34436 34459	KILGORE Rosemarie KILGORE Wm SCHUETZ M KLOTZ Jas	674-5581
	18343	HILL Mildred PARKER Jas L THOMAS Luther	657-2895 5 943-6294 9	34478	KLOTZ Jas KLOTZ Lori DUNCAN David DUNCAN Linda	674-5944 + 674-5944 + 674-7954
0	18370 18391	COOK Gatha B TEDESCO John A RAMIREZ Rodolfo	00 6	34479	WHISLER Debra	674-7954 245-1315 +
0	18416 18426	HAYSL	657-8857 +0 657-3080 +0	*	0 BUS 13 RES	4 NEW
	18440	ROBBINS Angel V SAMPLES James H	00 5	DEA	NE CIR 92276	
	18441	BROWN Nicole J	943-0136 9		USAND PALM	S
	18486 18550	MARROW Clyde Jr	00 4 943-1495 6	33100	PHILLIPS G M LOPSH Anthony	343-3076
1	18571	CAMPBELL Sandra	943-5528 +0 657-5568	33101	LOPSH Betty RASMUSSEN Betty	343-2240 343-2240 343-2899
3	18630 18775	EYER Debbie	00 4	33120	HON Chuck	343-2899
3	18800	MCKINNIS O D CLARK Pete	657-0978 4 653-8767 5		NICHOLS Marjorie E	343-3045
3	18850 18852	XXXX	00		LOECHNER Jean K	343-2924
	18920 18930		00 9	33141	KEGEL Wm E	343-3332
ال	18960 18980	JOHNSON A O	657-2894 2 657-4816	33150	TAYLOR Lee L	343-2570 343-2403
	18996 19050	DOMINGUET Padro P	00 657-2307	*		
9	19119 19139	HOWE Kathleen TERLAAN Harry	943-1047 +0	DEA	NNE CT (83) 92	2344
αH	19171	KAOO Vera ARDIS Jule	943-2333 +0 657-5584			***
4		XXXX	00	43588	RICHARDS Clarence CLUM David	927-2403
4 4 0	19201	DAILY Curlis	657-0546 2	43591	CLUM David	927-3904 +

DAU	TISTA CANYON	RD	BAY AV	* ****	92360 CONT.
	6 ANZA	.,,,	28573 28581	JONES JENNIFER	00 656-6853 +
16851	xxxx	00	28597	XXXX	00
6856	MESA DANL R	763-5305 +5	28771	HARTIN LOYD W JR BRICENO INDALECIO WARE CLIFTON	653-0302 653-2379
6907	MARCHANT GARRY K	00 763-4248 9	28780 28791	WARE CLIFTON	653-5431
6990	MARCHANT TONY K	763-4432 3	28820		653-0730 653-5988
7020	EMERY B HAGEN MILO N	763-4714 +5 763-4888 +5	28821 28855	KING KEITH CASH GLENN E	924-4306 +
7155	LANDIS JOHN BREWER LARRY	763-4211 +5	28860	XXXX	00
7310	SLAGLE HAROLD J	763-4091 2 763-4027 2	28910 28930	COURTNEY DAVID	924-4377 +
	WARGO JOHN	763-4087 2	29045	ETHRIDGE BARBARA ETHRIDGE EUGENE L	653-2424 653-2424
7460 7660	XXXX ELMORES WELDING&SAW	763-4746 6	29095	KELLOGG BILL	924-4223 +
7777	XXXX	00	29219 29249	XXXX	00 924-4337 +
7815 7975	XXXX	00	29249	MORRA LOUIS A 0 BUS 20 RES	924-4337 + 5 NEW
8181	XXXX	00			
8545 9290	SANDLIN DELBERT	763-4938 3 00	BAY	AV 92508 RIVE	ERSIDE
9390	MCKEAN HARRY	763-4297 3		EDGEMONT AREA	
9541	OSBORN EMMETT	763-4506			
9561	XXXX	00	21701	ALLEN DENNIS	653-4512
9651 9553	RAMSAY LUCINDA QUIONES MANUEL	763-4687 +5 763-4225 1	21718 21730	GOTTSCHALK BRIAN	653-4035 653-3927 +
9800	XXXX	00	21730	HANSON NELS CROUSE CHAS C	653-3927 + 653-3814
4300 4430	CAMPOBASSO CAROLYN EASLEY GREGORY	763-4137 +5 763-4812 +5	21762	HANUSOVSKI TOM	653-3684
		763-5172 +5	21768	MACKLIN TERRY XXXX	653-1572 + 00
1470	STALMAN HERBERT L	763-4722 7 763-4896 1	21798	RUVI ALICIA	656-6931 +
4550	PARIS WM STALMAN HERBERT L ANZA VLY PROP RLTRS DONALD REGAL RLTRS	763-5255+5	21818 21819	JAVEREGUI JOSE	00 653-6544
5500		763-5255+5 763-4810 3	21823	PRECIADO PETER	653-4156 +
4685	CRUZ SONJA	763-5374 +5	21875 21884	CROCI TIM COTTRILL JAS	653-8549 + 653-0268 +
# 0V	CRAIG DOYLE C FRITTS HOG RANCH	763-4598 7 763-4777 6	21891	XXXX	00
40#	STONE C L 4 BUS 34 RES	763-4770 7	21913 21917	KRACHEY RANDY WHITE G	656-3029 + 656-3159
*	4 BUS 34 RES	11 NEW	21918	XXXX	00
ALI		DD	21948	XXXX HELLEM VELA	00 653-2470
	TISTA CANYON	חח	22007	DOTY ROBT E MCDRMOTT JOHN	653-3208
234	4 HEMET		22011	MCDRMOTT JOHN	656-5604 653-3505 +
	RURAL ROUTE 2		22020	VERSCH DEIDRA GOHLKE O W	653-3864
			22045	VELAZQUEZ JESUS	653-2926
510	FRIEND ROBT	927-6704 +5		XXXX	00
100	WASHBURN DENNIS WASHBURN RANCH	927-4452 1	22103	MCLEAN ALLEN FRETWELL ERIC	653-4960 656-4743 +
211	XXXX	00	22117		653-8525 +
1213	BRADLEY JOHN O	927-3205 0	22120	MACOMBER ROBT	656-7358 +
682	XXXX	00	22133 22156	BORGES JOY	00 656-6405 +
1689	PEREZ JOSE KELLEY RICHARD C	927-1461 +5 927-3409	22160	HARNED VERNA	653-4923 +
000	XEROX CORPORATION	927-5334+5	22170	XXXX	00
5200	XEROX CORPORATION SHINKLE&SONS GRNHSE YBANEZ ALONZO JR	927-1331 8 927-7450 +5	22190	XXXX	00
010	NEELY TOM	927-4220 3	22203 22210	BECKETT CARL WILLIAMS W V	656-7043 + 653-6507
030	NEELY JOHN NEELY TOM	927-4219 9	22215 22224	XXXX	00
*	3 BUS 12 RES	927-4002 3 5 NEW	22224	MCFARLANE BOARD HM	00 653-9910
	THE RESERVE			MCFARLANE BOARD HM MCFARLANE WYCLIFFE	653-8952
AUT	TISTA CANYON	WAY	22265	XXXX	00
	O PALM DESER		22277	DIAZ PAUL	656-1844 +
505	GRAHAM MARLENE M	340-9439 +5	22290 22307	XXXX	00
3525	BALISKI STEPHEN	346-5979 7	22320	SEDGWICK JOHN CARSON HAROL B REV	653-9132 + 656-7147
3545 3548	KOUTONEN EELIX	346-3161 0 568-5838 4	22320 22321	WILLIAMS LINDA	656-7147 656-5949 +
3568	VANGORDER STANLEY J SEAWARD LARRY	568-1229 8	22343 22355	ROBINSON S D XXXX	653-1744 + 00
3588	RICKUS GUS	568-2512 9	22362	JACKSON DARYL D	653-7867 +
3605	GRIMSLEY E H HAMEL IVY E	568-6936 3 568-6936 3	22367 22376	XXXX	00
8608	RICKUS STANLEY MOE STANLEY WALTHALL HARRY	568-2556 9	22383	XXXX	00
3625 3628	MOE STANLEY WALTHALL HARRY	568-2913 9	22388	PARADA PALIL M	00 653-4127
8648	PEALE JOAN SUTTON MABEL	346-8587 9	22401	PARADA PAUL M MCDANIEL RICHARD PHILLIPS NAOMI	653-0524 + 656-7680
8665	SAMARIN PETER P	346-8587 9 346-6256 7	22402 22414	PHILLIPS NAOMI SAIN CHAS	656-7680 653-4098
3685	XXXX	00	22424	RHINEY MARY RHINEY PAUL	653-8853 +
8688 8705	STIDHAM MITCHELL C SOTEROPLOS NICK	346-1761 +5 346-4776 +5	22433	RHINEY PAUL WILSON ED	653-8853 + 653-7532
1708	HUSTON WM R	568-0957 2	22438	XXXX	00
3725 1728	HANDY ROBT J NEWMAN CHARLES ROWAN TURNER	340-0359 +5 568-6262 1	22450 22453	XXXX HALPAN I	00 653-2531
745	ROWAN TURNER	346-3388 2	22462	XXXX	00
1748	TRIPP ALLECE WAGNER GENE	346-3388 1 340-2400 2	22465 22474	XXXX ZARANDIN JESUS M	00 653-5254
3765	FINCHER DON	346-3723 +5	22481	XXXX	00
768 785	TANSLEY LORNE H BELL JOHN L	346-5070 8	22488 22511	JENTS NORMAN HARRIS DAVID M SR	653-4314
3788	JOHNSON DON P	568-6798 1	22520	XXXX	653-3061 +
805	XXXX	00	22541	HYSMITH MONIQUE V	653-1379 +
1808	HURLBURT HARVEY	00 346-0934 4	22551 22560	XXXX BUDGE B N	656-2607
*	0 BUS 30 RES	5 NEW	22575	SHILLING DOUGLAS	656-7351 +
			22650 22676	MORRISON ALVIN COPELAND ROBT PHAN THANH	656-4159 653-8865
AX1	TER 92370 PER	RIS	22690		656-3985
	RURAL ROUTE 2		22730 22751	XXXX DIAZ DAVID	00 656-2857 +
				MONROE MARK	656-6487 +
261	W L J LVSTCK&PROD	657-4456 4	22760	XXXX	00
290	XXXX	00	22780 22800	LEE HENRY KAY M K	00 656-2170
310 357	TRUSSELL JAS M	00 657-2016	22801	KAY M K	656-2170 653-7039
450	XXXX	00	22812	SNYDER LELAND XXXX	656-6019 +
586 610	XXXX WILSON ROSIE O	00 657-0484 2	22813	XXXX	00
700	WILSON ROSIE O STEVENS MINNIE P 1 BUS 7 RES	657-4341	22827 22828	MCCARTHY DANL XXXX	653-3743
*	1 BUS 7 RES	0 NEW	22851	MUNOZ CARMEN	656-7794 +
A 3/7	ED OOGO MILL	20140	22860	TORRES MARIO	656-2118
AXI	TER 92395 WILI	JUMAR	22863	HALBERT G ORIE	656-5516 +
212	RICHARDSON MARETA P	674-1016		HESS MARY LOUISE JORDAN ROBT	656-4936 656-5947 4
350	BARNES BILL	674-1016 0 678-3156 9	22870	BENNETT RODNEY	653-0815 +
375	FRANCISCO JERRY LEDAY ARTHUR	678-4571 +5	22880 22920	XXXX	00
400	ANDERSON PAUL C	678-2228 +5 678-2786 7	22020	DOWERS DRUCE	00 653-4224 4
445	KILDARE E L	678-3288 8	22940	SHARPE PAUL L JR GABALDON JOE	653-1275
475 580	KILDARE E L HELM HARRY KATHRINER J SMITH M R	678-2017 9 678-2605	22950	GABALDON JOE 1 BUS 103 RES	653-1370 33 NEW
045	SMITH M R	678-2755			00.1511
080	XXXX	00	BAY	AV 92388	
250 441	BAB PUMP SERVICE KISSELOFF V	678-3167 7		NYMEAD	
551	KISSELOFF V SKENFIELD R E	678-2821 9			
585	ECKERT DENNIS 1 BUS 14 RES	678-1882 O 2 NEW	23226	HUMPHREYS R FARMER THOS	653-0558 4 656-5675 4
	14 1123		23255	BAUER KIRK	656-2497 +
AXT	ER WAY 92504	1	23261 23269	DUBOIS MARC BROWN NATHANIEL	656-6570 4 653-4401 4
	RSIDE	1000	23298	CLARK GUY	656-8181 +
			23309 23316	MIDDLERY EDIC	656-2184
IVE	KEITH MORGAN H KINNIER K S	359-1238 1 359-1238	23325	MOLINA LILIA LAUDERMILL THERON MCGRAW BRUCE THORNTON JOHN E	656-2661 4 656-7542 4
	XXXX	00	23346	MCGRAW BRUCE	656-5203
310 311	BRANHAM RODNEY	785-5654 +5	23380 23396		
310 311 320	BRANHAM ROUNET	351-0510 4	23430	MCNALLY EDWARD	656-6141 4
310 311 320	JONES MICHAEL W	1 NEW		OL CAME DOWN	AND DESCRIPTION
310 311 320	JONES MICHAEL W 0 BUS 5 RES	1 NEW	23470	GLENN HON	000-2007
310 311 320 321 *	O BUS 5 RES	1 NEW	23470 23484 23511	ZOLTZ FRED IN C O HOMES	656-5888
310 311 320 321 *	JONES MICHAEL W 0 BUS 5 RES AV 92360 MOR	ENO	23484	ZOLTZ FRED IN CO HOMES CONARD S	656-5888 4 653-2166 4 653-4488 4
310 311 320 321 * AY	JONES MICHAEL W 0 BUS 5 RES AV 92360 MOR	ENO	23484 23511	ZOLTZ FRED IN C O HOMES CONARD S RANDALL DAVID	656-5888 + 653-2166 +



		DAI	AVL		1900	
-		TISTA CANYON		BAY A	V XXXX	92508 CONT 00
0		60 PALM DESER		22063 22085	XXXX KRAUS H M	00 653-7984 9
3	38505 38525 38545	SOTEROPLOS NICK BALISKI STEPHEN KOUTONEN FELIX	346-4776 9 346-5979 7 346-3161+0	22103	MCLEAN ALLEN XXXX	653-4960 00
3	38568 38588	SEAWARD LARRY RICKUS GUS	568-1229 8 568-2512 9	22117 22118	SPENCE STEPHEN LOPEZ EBANGELINA	653-2721+0 653-2029+0
000	38608 38625	RICKUS STANLEY MOE STANLEY	568-2556 9 568-2913 9	22120 22122	XXXX BURGESS DONN	00 653-0641+0
0	38648	PEALE JOAN SUTTON MABEL	346-8587 9 346-8587 9	22125 22133	OROSCO ALFREDO RAMIREZ JOSE LUIS	653-6562 7 653-0247 +0
	38665	SAMARIN PETER P SCHLICHT WALTER	346-6256 7 568-1209 9	22143 22158	XXXX	653-3231+0 00
00	38685 38705 38708	THOMPSON T DARYL	00 346-9572 8 346-6324 +0	22162 22170	PURVIS REED B BARTLETT BOB R	653-7073 6 653-5097 9 653-5097 9
9	38725 38765	SAUSER WM T HANDY ROBT J TRIPP ALLECE	568-4566 +0 346-3388 +0	22188 22190	BARTLETT CAREN XXXX PETTERSEN C	00 653-0507 9
5	38768 38805	TANSLEY LORNE H BIORNEN JON	346-5070 8 346-0992 6	22203	XXXX WILLIAMS W V	00 653-2813
	38808 38815	GROH CHARLES HURLBURT HARVEY	346-7965 7 346-0934+0	22215	COSTELLO K L	653-3621+0 00
	ten li	HURLBURT LESLIE HURLBURT MARCUS	346-6660 +0 346-6660 +0	22226*	CHURCHWELL BD&CARE NEWMAN MARIE W	653-3911 4
		1 BUS 22 RES	568-5886+0 8 NEW	22265 22266	XXXX HUSSEY HARVEY	00 653-3985 + <b>0</b>
2	BAX	TER 92370 PER	RIS	22277 22289		653-5784 +0 00
0		RURAL ROUTE 2		22290	CARSON H B CARSON HAROLD B REV	653-8070 8 653-1256 653-8070 8
				22307	CARSON MICHAEL  EDGEMONT ASMBLY GO  DEAL JAS	
0 50	24261 24290	HOLBROOK V G BLAHUTA RAY	657-3085 8 657-2794 6	22320	TUCKER GLENN REV	653-6855 00
1	24310 24357	VANDEUSEN WALTER W TRUSSELL JAS M	657-2016 5	22343 22362	MCDANIEL RICHARD BLAIR DENNIS	653-0524 +0 653-2665 +0
	24586 24700	CARTER FLORETTA STEVENS MINNIE P 0 BUS 6 RES	657-4184 657-4341	22367 22376	BROWN DAVID A	653-2819 +0 00
1				22383 22388	CORWIN ROBT ARTHUR LORAINE A	653-1257 +0 653-4973 6
)	22212	TER 92395 WILL RICHARDSON MARETA P		22395	HICKS HARRY D PARADA PAUL M	653-4973 6 653-4127 9
1	22350	RICHARDSON THOS BARNES BILL	674-1016+0 678-3156 9	22401	PILECKI PATRICK	00 653-0990 + <b>0</b>
)	22375	EDNEY KAREN GROVES JON ROSS	678-1039+0 678-3993 9	22414 22424 22433	SAIN CHAS XXXX WILSON ED	653-4098 00 653-7532
1	22425 22445	ANDERSON PAUL C KILDARE E L HELM HARRY	678-2786 7 678-3288 8	22433 22438 22450	SWARTZLANDER J KENT WAYNE	653-7441+0 653-4821+0
	22475 22580 23045	KATHRINER J SMITH MARIAN R	678-2017 9 678-2605 678-2755	22462 22465	XXXX	00
)	23080 ± 23441	RON WIRTHS MBL HOME	674-2305+0 678-3167 7	22474 22481	ZARANDIN JESUS M XXXX	653-5254 8 00
-	23551	SKENFIELD R E ECKERT DENNIS	678-2821 9 678-1882+0	22488 22511	JENTS NORMAN POOL WARREN ROSS DONALD	653-4314 653-3061
	*	1 BUS 13 RES	5 NEW	22551 22560	ROSS DONALD XXXX	653-6808 6 00
		TER WAY 92504	Control of	22575 22801	XXXX ANDERSON LINDA	00 653-7028 + <b>0</b>
	HIVE 8311	RSIDE	00	22813	KAY M K DEVILLE GREG	653-7039 6 653-1702+0
ł	8321	DAVIES AUDIE EVERETT CODY	359-0140+0 359-0140+0		PERRY GOLAN B PERRY GOLAN B PERRY IVORY L	653-1785 8 653-3495+0 653-1785 8
1	*	0 BUS 3 RES	2 NEW	22827	WROBEL K J MCCARTHY DANL	653-1785 8 653-3508 +0 653-3743 9
P		TER WAY N 917	86	22839	REISING CARL WARNER GLYNIS	653-7902 +0 653-0001 +0
	UPLA 1868	MERRIAM WM R	985-4748	22851	QUINN OWEN L WEATHERED HERMAN	653-4576 9 653-3041 9
1	1875 1876	KAATZ RICHARD R DOUGHTY HUBERT G	982-7134 8 985-5371 5		WEATHERED TERESA WILLIAMS CLIFFORD	653-3041 9 653-0338+0
l	1880 1881	XXXX	00	22863	WILLIAMS STANFORD MCNORTON PHILLIP	653-0109 +0 653-0309 +0
l	1882	BOUCHER A FORD 0 BUS 6 RES	982-8269 +0 1 NEW	*	SWICK J 2 BUS 109 RES	653-3860 +0 31 NEW
ŀ	BAY	AV 92360 MOR	ENO	BAY	AV 92388	
ı	28171 28435	BARNES JAS E LONG WM D	653-6106 8 653-2917+0		NYMEAD	
ŀ	28573	XXXX DIAZ L	00 653-4441 8	24240 24250*	WELLS ELWIN MAJ SUNNYRAY ESTATES	653-4593+0 653-7440 9
ľ	28611 28771	NEVAREZ EFREN XXXX	653-3701+0 00	24282 24306	BROWN WM SEAMANS MORRIS	653-6189 +0 653-6698 +0
	28780 28791	BRICENO INDALECIO WARE CLIFTON	653-2379 9 653-5431 6	24320 24348	ZAAYER DOLPH WM DEMERS DAVID C	653-9129 +0 653-6250 +0
-	28820 28821	WARREN DON KING KEITH	653-0730+0 653-5988 8	24356* 24362		653-8552+0 653-9369+0
	28860 29045	STARR HOWARD ETHRIDGE BARBARA	653-3242+0 653-2424 9 653-2424 9	24378 24771	HIMELHOCH JAS R BOWEN CLARENCE C	656-1108+0 653-3454
	29075 29095	GROVE LARRY KELLOGG BILL	653-2267 9 653-2273 5	24777 24851*		00 653-3128+0
	29219 29249	XXXX MORRA LOUIS A	00 653-1567 8	25093 25127	HERRING DENNIS XXXX MITCHELL R L	653-1670 +0 00 653-2939 9
	*	0 BUS 17 RES	4 NEW	*	3 BUS 13 RES	10 NEW
	BAY	AV 92508 RIVE	RSIDE	DAV	DR 92254 NOR	
		EDGEMONT AREA		SHOP		
	2636	ANDREN DANA N	653-5446 5	99020	WILCOX B M	393-3084 5 393-3803 +0
	2648	SMITH PHILLIP F ALLEN DENNIS	653-5446 5 653-8743+0 653-4512	99155 99200 99220	PRATT JAS A BASSETT HARLAND L EBDING HARRY J RATAICZAK RORT I	393-3841+0 393-3977 8
	21718	GOTTSCHALK BRIAN CROUSE CHAS C	653-4035 9 653-3814	99231	XXXX	00
	21768	HANUSOVSKI TOM XXXX	00		ROBERTSON GENE MAJ SHUTLER NORMAN	393-3049 393-3048 +0
	21798	FOWLER RONALD	653-8250+0 653-3831 9 653-7534 5	*	0 BUS 8 RES	4 NEW
	21817	ADAMS MARGARET	653-3325 9 653-3325 9		BERRY 91750	
	21818	FINNELL RICHARD A	653-1310		ERNE	
	21842 21850	JOHNSON DELBERT N	653-8570+0	2976 2988	MCCAUSLAND MARVIN	00 593-0333 9 00
	21874		00	2989 2993	HAMEL JOHN L MANN RAYMOND	593-3278 6 593-5249 7
	21875	BUTLER LILLIE MAE	00 653-1278	*	1 BUS 4 RES	0 NEW
	21893	STANDFEST RICHARD CASTILLO RAMON M	653-1780 +0	BAYE	BERRY AV 9250	)4
	21006	POSEY FAYE COUNTRYMAN R A MORENO ALFRED	653-9271 9 653-2065 5 656-1316+0	RIVE	RSIDE	
	21905 21907 21909	BALDWIN JEFFREY J	653-3770 9	7712 7720	KARLEN FRED W CPA TAKENO ROY	687-4860
	21911	XXXX DYER MARY	00 653-3939 8	7721 7731	DUFFIELD MERRILL W	00 689-0189 7
	21918	XXXX	653-2842		DUFFIELD MERRILL W VANBLARCOM DONALD JIMENEZ LUIS	
	21966 22007	HELLEM VELA	653-2470	7751 7752	GIELISH GEORGE SPATZ RONALD	688-8360 9 688-7894 8
	22011	ALMAGUER LUIS GOHLKE O W	653-7932+0	7760	POTTER FRANKLIN R 0 BUS 9 RES	689-7414 +0 1 NEW
)A	MATION	ON THIS PAGE MAY NOT BE				

Target Street Cross Street S

<u>Source</u> Haines Criss-Cross Directory

DAY	92360 MORENC	)
	NO LICTINGS	
	NO LISTINGS	
DAY	92370 PERRIS	
17745		657-6801 4
17771	XXXX	00
	CARSON WILMA L	657-6305
17995	BURDETT LOLA	00 657-4841 7
	XXXX	00
18290		657-5555 6
	THOMAS ALZADIA DAVIS EDW	657-6614+0
18416		
18426		00
18440		657-8374+0 00
18550		
18571		657-5568
18852		00 657-2443+0
18860	DICENSO SHEILA	657-5880+0
	GRAHAM T F	
19050	JOHNSON A O DOMINGUEZ PEDRO P	657-2307
19200	ARDIS JULE	657-5584+0
	ORTIZ BEN P	00 657-5796 8
	ORTIZ MARY CUNNINGHAM GORDON	657-5796 8
19400	CUNNINGHAM GORDON	657-3972
19560	HARRIS PEARLIA MOSES JOHN	657-4905 9 657-1361 8
10/30	MESSNED TED	657-6330+0
19971		657-4990 657-1609+0
20040	0 BUS 31 RES	8 NEW
DAY	92508 RIVERSII	DE
DAY	92508 RIVERSII	DE
DAY		DE
12490	EDGEMONT AREA ROBERTSON ALLEN G	653-8232 7
12490 12890	ROBERTSON ALLEN G	653-8232 7 780-0610+0
12490 12890	ROBERTSON ALLEN G ASTRO REDIMIX CNCRT ASTRO REDIMIX CNCRT	653-8232 7 780-0610+0 653-8447+0
12490 12890	EDGEMONT AREA  ROBERTSON ALLEN G ASTRO REDIMIX CNCRT	653-8232 7 780-0610+0
12490 12890 13221 13277 13319	ROBERTSON ALLEN G ASTRO REDIMIX CNCRT ASTRO REDIMIX CNCTRT ADAMS ERNEST KELLEY JOS XXXX	653-8232 7 780-0610+0 653-8447+0 653-1311 653-3810 00
12490 12890 ± 13221 13277	ROBERTSON ALLEN G ASTRO REDIMIX CNCTRT ASTRO REDIMX CNCTRT ADAMS ERNEST KELLEY JOS	653-8232 7 780-0610+0 653-8447+0 653-1311 653-3810 00
12490 12890 13221 13277 13319 13335 13347 13361	ROBERTSON ALLEN G ASTRO REDIMIX CNCRT ASTRO REDIMIX CNCTRT ADAMS ERNEST KELLEY JOS XXXX XXXX NGUYEN BAO GETLIN LOUIS	653-8232 7 780-0610+0 653-8447+0 653-1311 653-3810 00 00 653-0519+0 653-7176 5
12490 12890 13221 13277 13319 13335 13347 13361 13415	ROBERTSON ALLEN G ASTRO REDIMIX CNCTRT ASTRO REDIMX CNCTRT ADAMS ERNEST KELLEY JOS XXXX XXXX NGUYEN BAO GETLIN LOUIS XXXX	653-8232 7 780-0610+0 653-8447+0 653-1311 653-3810 00 00 653-0519+0 653-7176 5
12490 12890 13221 13277 13319 13335 13347 13361	ROBERTSON ALLEN G A ASTRO REDIMIX CNCTRT ASTRO REDIMIX CNCTRT ADAMS ERNEST KELLEY JOS XXXX XXXX NGUYEN BAO GETLIN LOUIS XXXX XXXX XXXX	653-8232 7 780-0610+0 653-8447+0 653-3810 00 00 653-0519+0 653-7176 5 00 00
12490 12890 13221 13221 13277 13319 13335 13347 13415 13415 13415 13431	ROBERTSON ALLEN G A ASTRO REDIMIX CNCRT ASTRO REDIMIX CNCRT ADAMS ERNEST KELLEY JOS XXXX XXXX NGUYEN BAO GETLIN LOUIS XXXX XXXX HASLINGER THOS JR XXXX	653-8232 7 780-0610+0 653-8447+0 653-1311 653-3810 00 00 653-0519+0 653-7176 5 00 00 653-0879+0 00
12490 12890 13291 13221 1327 13319 13335 13347 13361 13415 13417 13433 13443	ROBERTSON ALLEN G A ASTRO REDIMIX CNCRT ASTRO REDIMIX CNCRT ADAMS ERNEST KELLEY JOS XXXX XXXX NGUYEN BAO GETLIN LOUIS XXXX XXXX HASLINGER THOS JR XXXX XXXX	653-8232 7 780-0610+0 653-8447+0 653-3810 00 00 653-0519+0 653-7176 5 00 00 653-0879+0 00 00
12490 12890 13291 13221 13277 13319 13335 13347 13415 13415 13415 13413	ROBERTSON ALLEN G A ASTRO REDIMIX CNCRT ASTRO REDIMIX CNCRT ADAMS ERNEST KELLEY JOS XXXX XXXX NGUYEN BAO GETLIN LOUIS XXXX XXXX HASLINGER THOS JR XXXX XXXX	653-8232 7 780-0610+0 653-8447+0 653-1311 653-3810 00 00 653-0519+0 653-7176 5 00 00 653-0879+0 00 00
12490 12890 \$ 13221 13277 13319 13335 13347 13361 13415 13417 13431 13433 13445 13447 13449	ROBERTSON ALLEN G ASTRO REDIMIX CNCRT ASTRO REDIMIX CNCRT ASTRO REDIMIX CNCTRT ADAMS ERNEST KELLEY JOS XXXX XXXX NGUYEN BAO GETLIN LOUIS XXXX XXXX HASLINGER THOS JR XXXX LYLE DANIEL B XXXX GRISHAM PAUL	653-8232 7 780-0610+0 653-8447+0 653-3810 00 00 653-0519+0 653-7176 5 00 00 653-0879+0 00 053-6324 9 00-653-3640 5
12490 12890 1 13221 13277 13319 13335 13347 13461 13415 13433 13445 13447 13447 13451	ROBERTSON ALLEN G ASTRO REDIMIX CNCTRT ASTRO REDIMIX CNCTRT ADAMS ERNEST KELLEY JOS XXXX XXXX NGUYEN BAO GETLIN LOUIS XXXX XXXX HASLINGER THOS JR XXXX XXXX LYLE DANIEL B XXXX GRISHAM PAUL BESSER JEFF	653-8232 7 780-0610+0 653-8447+0 653-8447+0 653-3810 00 00 653-0519+0 653-7176 5 00 00 653-0879+0 00 653-6324 9 00 653-3640 5 653-6637+0
12490 12890 13221 13221 13277 13319 13335 13347 13415 13415 13443 13443 13445 13447 13449 13451 13477 13538	ROBERTSON ALLEN G A ASTRO REDIMIX CNCRT ASTRO REDIMIX CNCRT ADAMS ERNEST KELLEY JOS XXXX XXXX NGUYEN BAO GETLIN LOUIS XXXX HASLINGER THOS JR XXXX LYLE DANIEL B XXXX GRISHAM PAUL BESSER JEFF HAGA EVELYN	653-8232 7 780-0610+0 653-8447+0 653-3810 00 00 653-0519+0 653-7176 5 00 00 653-0879+0 00 053-6324 9 00-653-3640 5
12490 12890 \$\frac{1}{2}\$ 13221 13227 13319 13335 13347 13461 13443 13445 13447 13447 13447	ROBERTSON ALLEN G ASTRO REDIMIX CNCTRT ASTRO REDIMIX CNCTRT ADAMS ERNEST KELLEY JOS XXXX XXXX NGUYEN BAO GETLIN LOUIS XXXX AXXX HASLINGER THOS JR XXXX LYLE DANIEL B XXXX GRISHAM PAUL BESSER JEFF HAGA EVELYN XXXX XXXX	653-8232 7 780-0610+0 653-8447+0 653-3810 00 0653-0519+0 653-7176 5 00 00 653-0879+0 00 653-6324 9 00 653-6637+0 653-4994 00 00 00
12490 12890 \$\frac{1}{2}\$ 13221 13277 13319 13335 13347 13361 13415 13417 13433 13445 13447 13449 13451 13477 1358 13550 13562 13570	ROBERTSON ALLEN G ASTRO REDIMIX CNCTRT ASTRO REDIMIX CNCTRT ADAMS ERNEST KELLEY JOS XXXX XXXX NGUYEN BAO GETLIN LOUIS XXXX XXXX HASLINGER THOS JR XXXX LYLE DANIEL B XXXX GRISHAM PAUL BESSER JEFF HAGA EVELYN XXXX XXXX CARTER W L	653-8232 7 780-0610+0 653-8447+0 653-8447+0 653-3810 00 00 653-0519+0 653-7176 5 00 00 653-0879+0 00 00 653-6324 9 00 653-637+0 653-4994 00 00 653-4829
12490 12890 \$\frac{1}{2}\$ 13221 13277 13319 13335 13347 13341 13415 13431 13433 13445 13451 13477 13538 13550 13562 13570 13572	ROBERTSON ALLEN G ASTRO REDIMIX CNCRT ASTRO REDIMIX CNCRT ASTRO REDIMIX CNCTRT ADAMS ERNEST KELLEY JOS XXXX XXXX NGUYEN BAO GETLIN LOUIS XXXX HASLINGER THOS JR XXXX LYLE DANIEL B XXXX GRISHAM PAUL BESSER JEFF HAGA EVELYN XXXX CARTER W L XXXX	653-8232 7 780-0610+0 653-8447+0 653-8447+0 653-1311 653-3810 00 00 653-0519+0 653-7176 5 00 00 653-0879+0 00 653-6324 9 00 653-6324 9 00 653-3640 5 653-6637+0 653-4994 00 00 653-4829 00
12490 12890 \$\frac{1}{3}\$ 13221 13277 13319 13335 13347 13361 13415 13417 13433 13445 13447 13449 13451 13477 1358 13550 13562 13570	ROBERTSON ALLEN G A ASTRO REDIMIX CNCRT ASTRO REDIMIX CNCRT ADAMS ERNEST KELLEY JOS XXXX XXXX NGUYEN BAO GETLIN LOUIS XXXX HASLINGER THOS JR XXXX LYLE DANIEL B XXXX CRISHAM PAUL BESSER JEFF HAGA EVELYN XXXX XXXX CARTER W L XXXX ADAIR JAS W XXXX	653-8232 7 780-0610+0 653-8447+0 653-3810 00 00 653-0519+0 653-0519+0 00 653-0879+0 00 00 653-6324 9 00 653-6324 9 00 653-637+0 653-4829 00 653-4829 00 653-5194 6
12490 12890 1 13221 13277 13319 13335 13347 13415 13417 13431 13433 13445 13447 13449 13451 13477 13538 13562 13570 13572 13584 13601	ROBERTSON ALLEN G ASTRO REDIMIX CNCTRT ASTRO REDIMX CNCTRT ADAMS ERNEST KELLEY JOS XXXX NGUYEN BAO GETLIN LOUIS XXXX HASLINGER THOS JR XXXX LYLE DANIEL B XXXX GRISHAM PAUL BESSER JEFF HAGA EVELYN XXXX XXXX CARTER W L XXXX ADAIR JAS W XXXX JARRETT ALLEN G	653-8232 7 780-0610+0 653-8447+0 653-8447+0 653-3810 00 00 653-0519+0 653-7176 5 00 00 653-0879+0 00 653-6324 9 00 653-6637+0 653-4829 00 653-4829 00 653-4829 00 653-4829
12490 12890 13291 13221 13277 13319 13335 13347 13461 13413 13443 13445 13447 13449 1345 13477 13538 13550 13562 13570 13572 13580 13584	ROBERTSON ALLEN G A ASTRO REDIMIX CNCRT ASTRO REDIMIX CNCRT ADAMS ERNEST KELLEY JOS XXXX XXXX NGUYEN BAO GETLIN LOUIS XXXX HASLINGER THOS JR XXXX LYLE DANIEL B XXXX CRISHAM PAUL BESSER JEFF HAGA EVELYN XXXX XXXX CARTER W L XXXX ADAIR JAS W XXXX	653-8232 7 780-0610+0 653-8447+0 653-3810 00 00 653-0519+0 653-0519+0 00 653-0879+0 00 00 653-6324 9 00 653-6324 9 00 653-637+0 653-4829 00 653-4829 00 653-5194 6

		A
DAY		92508 CONT
13640	SIEFKEN DONALD	653-2052+0
13643	XXXX	00
13645	DANNER DERYL	653-0181+0
13654	XXXX	00
13660	GOTTSCHALK ETHAN	653-4511
13680	BOOTH HENRY	653-8914 9
13682	XXXX	00
13688	XXXX	00
13790	XXXX	00
13804	SMILEY PAUL M	653-0810+0
	WILSON TERRI L	653-0810+0
13806	ALVAREZ DAVID	653-5443+0
13808	XXXX	00
13812	HOLTZCLAW KENNETH	653-2549
13887	HOLMBERG H E	653-7197 9
13909	HOLTZCLAW ALVIN	653-5495
13915	ASHLEY A J	653-4540
13920	BOST VERA	653-1429 7
13927	FLORES RUEBEN	653-0171+0
13941	XXXX	00
13942	EDWARDS C	653-3275+0
13944	XXXX	00
*	2 BUS 49 RES	15 NEW

Target Street Cross Street Source

→ Haines Criss-Cross Directory

	) A I	ΗV		1970
1	~ 0	DU2	1 KES	T MCM
BAY	AV 92	2360	MORENO	
10.500				
28171	SCHLA	ICH E	L	653-6193 5
28771	LINEE	R LIN	DA	653-7665+6
				653-5431+6
29075	FAULK	NER G	ARY	653-8574+6 653-1783+6
29095	KELLO	GG WM	E	653-1783+6 653-2273 5 4 NEW
	* 0	BUS	6 RES	4 NEW
DAV	AV. 00	1500	DIVEDOI	י די
BAY	AV 92	2508	RIVERSI	I DE
	EDGEM	ONT A	IREA	
2636	ANDRE	N DAN	IA N	653-5446 5
				00 653-4512
	XXXX		113	00
				653-3814
	HANUS		F	653-3684
			CHAEL B	653-5641+6
21798	FOWLE	R KLE	IN	653-1315
21809	CAMPBI	WAS A	LIENE	653-7534 5 653-6064 4
21818	FINNE	LL RI	CHARD A	653-1310
11000	TINEY	JOHN	Н	653-7909 5
	MCRAE			653-6014+6 653-6724 5
21830	ZOBEL	DAVI	D	653-8352+6
21842	BERRY	SAML	Н	653-8352+6 653-4323+6
				653-6605+6
21874	XXXX			00
21875	LONGO	RIAL		00 653-4840 4
21004	DUILE	, LIL	LIE MAE	653-1278 653-2570 4
				653-7656+6
21895	COUNTR	RYMAN	RA	653-2065 5
21905	COLE	RD SA	ML T	653-5944+6 653-6735+6
21909	MARCO	TTE C	HASA	653-5048 4
21911	HANCO	CK CH	AS N	653-7625 4
21913	LECLA	RE D	ONALD	653-1776+6 653-2974 5
21948	CHILDE	ERS O	PAL	653-2842
21966	HELLE	1 JAC	K	653-2470 653-3208
22007	DOTY	ROBT	E PORT I	653-3208
22020	GOHLKE	OW	KOD1 J	653-7768+6 653-3864
22063	AGUIRA	RE AD	ALBERTO	653-1283+6
22103	NOF IF	NNY	EN	653-4960 653-6449+6
22117	VALENZ	UELA		653-2574+6
22120	XXXX			00
22122	XXXX XXXX AGUIRF	RE EN	RIQUE	00 653-7475+6
22158	XXXX			00
				653-7073+6 653-4435 5
22190	XXXX			00
22203	BASS F	AY A		653-2715+6
22210	RUSSEL	IMS W	V	653-2813 653-1828+6
			7 112 111	
				653-1483 5
				653-3911 4 653-2774+6
22266	LEHR .	ION G		653-2886+6
22277	HANLEY	RC	ALDK	653-2520 653-6351 4
				V653-1256
1	EDGEMO	NT A	SMBLY GO	10653-1256
				653-2836
22321	XXXX			653-6855
22343	MILLER	GEO	D	653-5781 4
				653-5702+6 653-7232 5
2227	- John Ch	, 04		20

				131		
-	DAWES 92	503 CONT 689-8115 5	DAY	92508	RIVERSIDE	A DESCRIPTION
	DAWES 92: 28 WHITE WALTER W WILKERSON ELMER WILSON JOY D 3940.	689-1578+6 688-7395+6		EDGEMON		
	3940* 1 BUS 82 RES	52 NEW	13221	ADAMS E	RNEST	653-1311 653-3810
,	DAWN DR 92314 BIG BE  105 STAHL ALFRED L 205 KARALIS MITCHELL * 0 BUS 2 RES	AR CITY	13319 13335 13347	DUNLOP MCGAHA BENNETT	JAS ROBT M I	653-6381 653-6143+6 653-3629+6
	105 STAHL ALFRED L 205 KARALIS MITCHELL * 0 BUS 2 RES	585-3167 585-2968	13361	GETLIN	LOUIS ON PATRICK	653-7176 5 653-6267+6
	* O BUS 2 RES	O NEW			WALT	022 0251.0
	DAWN DR 92330 LAKE E	LSINORE	13449	2000		00 00 653-3640 5
	NO LISTINGS		13477 13538 13550	WATTS V HAGA EV XXXX	PAUL A ELYN	653-3829 653-4994 00
į	DAWN RIDGE DR 91720 (  1642 OTT LARRY R 1654 MARTIN CHAS H MARTIN GEORGIA 1663 SUTION KENNETH RAY 1666 COWPER DENNIS R 1672 OLAFSEN MELROY H 1679 XXXX 1687 BEAGCH RICHARD C 1695 BELANGER GERARD J 1708 SHOOLL R 1722 CANADA MARK 1743 CARPENTER MIKE 1756 CARROLL J 1764 WIERSMA HOWARD 1792 COLLINS THOS R 1829 MEAD GARY A 1840 POTTER E H 1852 WALTER DONALD L 1865 KAVECKIS S 1948 BLEDSEE ROBT 1953 PAULUS WH F 1966*CEMLAND DEVELPMT CC 1972 XXXX 1989 DENER JERRY M * 1 BUS 24 RES	TO PON A	13562	HAMMOND CARTER	S JERRY P	653-5195 5 653-4829
	DAMI KIDOL DK 31/20 K	CONONA	13572 13580 13584	ADAIR J	AS W ESS W	00 653-5194+6 653-2841
	1642 OTT LARRY R 1654 MARTIN CHAS H MARTIN GEORGIA	737-8687 737-8238 737-8238	13601	TIEDEN	PATRICIA A LEON	653-7180+6 653-3212
	1663 SUTTON KENNETH RAY 1666 COWPER DENNIS R	735-0062 735-2938	13638	HEDDEN SLAY SY	LARRY LVESTER	653-7684+6 653-3437+6
	1679 XXXX 1687 BEACH RICHARD C	00 737-6877 4	13654	GALLAGH GOTTSCH.	ER JAS L ALK ETHAN ESTOR	653-2871 653-4511 653-4653+6
	1695 BELANGER GERARD J 1708 SHOOLL R E 1722 CANADA MARK	735-0050 735-3571+6 735-8635+6	13682 13688	JANKOWS ENGBART	KI JOHN P H JOHN L JR	653-3570 653-2722+6
	1743 CARPENTER MIKE 1756 CARROLL J E	735-2462+6 737-2805+6	13790	DIAMOND	S S	653-7579+6
	1792 COLLINS THOS R 1829 MEAD GARY A	735-8627+6 737-0222+6 737-9991+6	13808	HOLTZCL	ING AUGUST	653-2675 4 653-2549
	1840 POTTER E H 1852 WALTER DONALD L	737-5013+6 735-8762+6	13909	HOLMBER	G M E AW ALVIN	653-5302+6 653-5495
	1899 KENDALL THOS 1948 BLEDSEE ROBT	737-7142+6 735-9448+6	13915 13920 13927	RITTER XXXX	A J THELMA B	653-4540 653-2839 00
ì	1953 PAULLUS WM F 1966*CEMLAND DEVELPMT CO 1972 XXXX	737-2830+6 0737-2570 5	13941	XXXX WALKER	PAUL	00 653-4691+6
Į	1972 XXXX 1989 BOWER JERRY M * 1 BUS 24 RES	734-1551+6 14 NEW	13949	SUBER GI	LORIA	653-7649+6 653-8549+6
ı	DAWN VIEW WAY 91767					
	3042 VANDERNAT JOHN	593-1068+6	DAY	DR 922	54 NORTH SI	HURE
	3042 VANDERNAT JOHN 3054 COLBORN JAS 3078 TAYLOR JAS E 3090 ISPAS ABE L	593-1053 2 593-6996 593-6317			O LISTINGS	
	3106 SCOULLAR DOUGLAS S 3113 SOSNOVSKY SHERWIN	593-9857 3 593-6220	DAYT	ON 923	11 BARSTOW	
	3118 WHITE ELMER C 3121 DICKERSON C L	593-2028 593-5000+6	25434	HEWLETT	JAMES R	253-7730+6
1	3129 SECCOMBE WM L JR 3130 REASBECK EUGENE 3134 PAVEY JAS C	593-6983 593-7227 593-6390	25439	STALNAKI	ER ZANE T	00 253-7238 4
1	3138 BIRKS DANL H CAPT 3166 NANCHY LOUIS MRS	593-2982+6 593-2779	25458 25459	MENIE RI HOWARD	EYNOLDS L THAD J	253-7245 253-2652
	3182 RAPP BERT R 3237 TERRY ENA	593-6750 593-0173 5	25463	HALL DA DICKERSI KINSON I	ON CLIFTON HAROLD	253-7254 253-2380 256-5112
	3250 BIEWENER ROBT T 3261 HUBER DENNIS D	593-7805 3 593-6900 593-5760	25479	FERRIN .	CHARLES STEVE	253-7749+6 253-3374+6
1	3262 BRIDGES B G 3274 GINGRICH JOHN	593-6630 593-6807 3	25495 25498	TALLY S BRUNNER	B EARL C	253-3326 4 253-2534
	3285 LOCKARD JERRY K * 0 BUS 24 RES	593-7869 3 NEW	25505 25506 25511	CARSON I HENRY D. LEVARIO	AVID J LUIS A	253-3494 253-5549+6 253-2238
	3090 15PAS ABE L 3106 SCOULLAR DUUGLAS S 3113 SOSNOVSKY SHERWIN 3114 LUCIDO SAL J 3118 HHITE ELMER C 3121 DICKERSON C L 3129 SECCOMBE HM L J 3130 REASBECK EUGENE 3134 PAVEY JAS C 3138 BIRKS DANL H CAPT 3166 NANCHY LOUIS MRS 3181 GREINER GEO P 3182 RAPP BERT R 3237 TERRY ENA 3249 KOCH LOWELL D 3250 BIEBENER ROBT T 3261 HUBER DENNIS D 3262 BRIDGES B G 3274 GINGRICH JOHN 3280 GERMAN ROBT S 3285 LOCKARD JERRY K 5 0 BUS 24 RES		25514 25519 25524	BLACKMOI FULBRIG	N RUSS HT GLEN D	253-2646+6 253-5332+6 253-2631 4
ı			25532	MARTINS	ON RAY M	253-7292
١	NO LISTING	SS	25535 25540 25543	PARKER WILLIAM	ARON L S LARRY	253-5594 253-5371
١	DAY 92370 PERRIS		*	0 80	S 25 RES	6 NEW
	17745 FELICIANA P	657-6801 4			92345 HESPE	
	17771 XXXX 17915 CARSON WILMA L 17995 WILLIAMS J W 18235 KEANE RICHARD 18290 PARKER JAS L 18343 THOMAS ALVADIA	00 657-6305 657-5470+6	7485	WATTERS	ON ROBT L S 1 RES	244-3597 5 0 NEW
	18235 KEANE RICHARD 18290 PARKER JAS L 18343 THOMAS ALZADIA	657-2563+6 657-5555+6 657-2884 4	DAYT	ON AV	91766 POMON	NA
	TOSTS IIIONAS ALEADIA	071-2004 4	1			
	18571 WARD CALVIN C 18850 XXXX 18852 XXXX	657-5568 00 00	982	HEARN THEARN THE	GREEN NNA C HOS H M LORENCE TON ELRO ALLEN S 7 RES	629-3511 629-3511 629-3976+4
	18860 FERGUSON WM J 18930 GASTON JOHN 18960 GRAHAM T F	657-6170 657-3261 5 657-2894	998	IRONS F	LORENCE TON ELRO	623-3868 5 629-8142+6
	18960 GRAHAM T F 18980 JOHNSON A O 19050 DOMINGUEZ PEDRO P	657-4766 657-2307	1030	0 BU	ALLEN S 7 RES	2 NEW
	19050 DOMINGUEZ PEDRO P 19260 PORTER AMBRETTA 19387 FERNANDEZ JESSE 19400 CUNNINGHAM GORDON	657-2313+6 657-3972	DAYT	ON CT W	91786 UPI	AND
-	19400 CONTINGHAM GORDON 19620 XXXX 19971 JAMISON G 20040 YOUNG ELIZABETH * 0 BUS 23 RES	00 657-4990 657-5056+6	120		RAYMOND P	
	* 0 BUS 23 RES	6 NEW		NIELSEN	N RICHARD ENRY ARTHUR P JE	1985-5434
			212	MARKLE	T RICHARD	985-9595 3
-	Annya Lan makes and		272	PALMISA 1 BU	WOODARD COS NO JOS S 7 RES	982-6162 0 NEW
		Sans				

Target Street

**Cross Street** 

<u>Source</u>

Haines Criss-Cross Directory

1	AV 92508 RIVERSII	
1000	EDGEMONT AREA	
21701	ALLEN DENNIS	653-4512
21718	SANDOVAL RUBEN A	653-2245
21740	CROUSE CHAS C	653-3814
21762	HANUSOVSKI F	653-3684
21768	POWELL THOS E	653-5842
21775	THOMAS E J	653-7144
	TRUJILLO ISMAEL	653-7144
21798	FOWLER KLEIN	653-1315
21817	GAGNON SIEGFRIED	653-1972
21818	FINNELL RICHARD A	653-1310

<u>Target Street</u> <u>Cross Street</u> <u>Source</u>

✓ - Haines Criss-Cross Directory

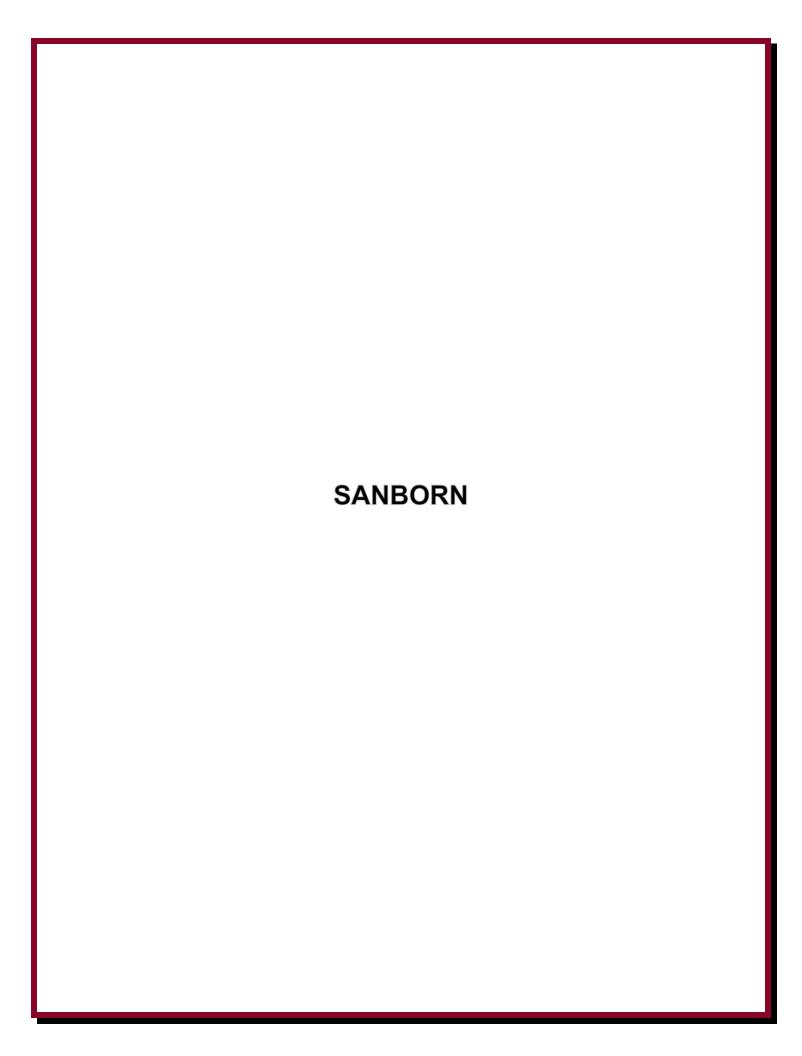
# **BAY AVE** 1973

-	AND THE RESERVE	
BAY		2508 CONT.
21827	HEFLIN JAS L	653-6643
21830	PREIDIS LORETTA	653-8171
21842	GRISETTI JOS A	653-3203
21850	GRISETTI JOS A MARTIN MARY N	653-6605
21884	BUTLER LILLIE MAE	653-1278
	FORREST EMIL	653-2548
	MARCOTTE CHAS A	653-5048
	SWEENEY JAS J	653-1626
	PRIEBE EDW E	
21901	FORD TERRY L	653-7283
21911	HENRICKSON EUGENE NARRON WM R	653-6879
21913	NARRON WM R	653-1895
21948	CHILDERS OPAL	073-2842
21966	HELLEM JACK DOTY ROBT E	653-2470
22007	DOTY ROBT E	653-3208
22011	CROCKETT MARK A	653-5533
22020	GOHLKE O W	653-3864
	GOHLKE O W GOHLKE ROBT	653-6324
22103	MCLEAN ALLEN	653-4960
22117	CALTOM SHIRLEY	653-5978
22122	WICK PATRICIA	653-6119
22125	ARROYO HENRY V	653-7476
22133	GILES M E	
22158	DUTY CHARLIE	653-4022
	OHMANN WM A	
	ORDONEZ GEO W	
	STOKKE ROBT	
	CLAYTON CHAS	
	COLE BRUCE	653 3000
2221	PETERSON SUZANNE	653-1905
22210	WILLIAMS W V DESNEY ELMER F	653-2813
22224	DESNEY ELMER F	653-7144
22265	CAUDILL HUBERT W	653-4121
	ANTRIM TERRANCE	
	CARRILLO ROBERTO	653-2693
	WOLFE JON HANLEY R C	653-2693
22277	HANLEY R C	653-2520
22289	GRESHAM VERNON O	653-8122
22290	CARSON HAROLD B R	EV653-1256
	EDGEMONT ASMBLY G	
	KNECHT J S	653-2836
22320	TUCKER GLENN REV	
	SOTAK DANL D	
	BATES TOYOKO	
	RACICOT DANL	
22376	MARSHALL DIANA	653-7708
22310	PARKS MIKE	653-4860
	BILLINGSLEY JOHN	
	RICHARDS JOHN	
	SAIN CHAS THERIOT CHAS F	653-4098 653-7307
22424	WILSON ED	453-75307
	CAUDEL WILFRIDA L	
22450	EIGHMEY DUANE HALPAN IRENE	653-2932
	HALPAN IRENE	653-2531
	BLUCK MART C DR	023-5311
	MARTINEZ CHAS	023-3455
	HENDERSON E T	653-4838
	JENTS NORMAN	653-4314
	POOL WARREN	653-3061
22560	BRICKEY WESLEY	653-6286
	GENEST RONALD	653-2509
22801	ALVORD MIKE	653-3076
1 127	BULLARD DANL A	653-6427
	CROUCH CINDY C	653-7533
	KAY MARGARET	
22813	GOTTMAN GEORGIA	
	RAMAKER JACK G	
22827	KAY DAVID	653-7696
22021		
	SISCO JAS E	653-5068
22020	WALSH WM	653-3014
22839	CARLING WM	653-4875
	LEVEL JAS L	653-7904
	PALMER TERRY	653-2076
	SEVENER L E SSGT	653-7979
22851	ABBUHL THOS	653-4370
	DIAMOND NICK	
	KOELLING RONALD R	653-2972
	TIMBERLAKE EDW	
	MERGEL CONNIE	
	MERGEL JOHN	653-3017
	MILLER CHAS S	653-3450
	MICOLAR OFFICE	
		653-7130
	POTTER MARY E	653-7932
2404	WOLFF MEL SGT	653-1279
1 60 M 60 L	WOODWORTH RICHARD	653-7708
	THE STREET OF THE STREET	
	HAMNER R B	653-2952

6289206.5 Page: A47

400 000	THE RESERVE OF THE PERSON NAMED IN	
		Al III
DAY	92360 MORENO	
וחע	32300 MORENO	
	NO LISTINGS	
DAY	92370 PERRIS	
		657-4543
	CARSON WILMA L	
	WILLIAMS J W	
		657-4832
18343	HADSELL FRED	
	HADSELL RACHAEL K	
	OWENS ROBT L	
	CARR TALMAGE	
	WARD CALVIN C	657-5568
		657-6170
	GRAHAM T F	657-2894
18980		657-4766
	DOMINGUEZ PEDRO P	
	CUNNINGHAM GORDON	
	PORTER AMBRETTA	
19971	JAMISON G	657-4990
	O BUS 16 RES	
DAY	92508 RIVERSIDE	
DNI	JEJOO KIVEKSIDE	
	EDGEMONT AREA	
12221	ADAMS CONFEE	/52 1211
	ADAMS ERNEST	653-1311
		653-3810
		653-6381
		653-2508
	JOHNSON GEO W	
		653-4856
13415	PAIZ RONALD A WATTS V A	653-2781
12/22		

DAY	925	508 CONT
13538	HAGA EVELYN	653-4994
13550	RICHARD FREDDIE JR	653-3955
13562	GRIFFITTS FRANCIS	653-5481
13570	CARTER W L	653-4829
13572	ADAIR JAS W	653-5194
13584	ADAIR JESS W	653-2841
13631	BURNEY LEON	653-3212
13633	THOMAS MOSES L	653-5026
13643	UECKERT EDW	653-8145
13654	GALLAGHER JAS L	653-2871
13660	GOTTSCHALK ETHAN	653-4511
13682	JANKOWSKI JOHN P	653-3570
13688	HOY ARTHUR E	653-1863
13690		653-4087
13790		653-5568
13804	LAWSKI HENRY R	653-4479
13806	CHACON DAVID G	653-7252
13808	COLLINS SPENCER L	653-6453
13812	HOLTZCLAW KENNETH	653-2549
13887		653-1264
13909		653-5495
	ASHLEY A J	653-4540
13920	HARKINS MELVIN A	653-1778
	RITTER THELMA B	653-2839
	KULAK JOHN	653-7788
	JARICK LYNNE	653-5468
	SAVEDRA ELICIO	653-3559
	SANQUIRICO LUIS	653-6579
13946		653-1506
13949	CHESEBRO KENNETH R	
	EARSING THOS	653-5057
	KIMBALL GARY	653-7677
	KLINGLER RODNEY S  * O BUS 41 RES	653-2532



Lots#29 Burden , 30 Harris and 31 Bansal Southwest of Bay Avenue and Day Street Moreno Valley, CA 92553

Inquiry Number: 6289206.3

December 04, 2020

# **Certified Sanborn® Map Report**



6 Armstrong Road, 4th floor Shelton, CT 06484 Toll Free: 800.352.0050 www.edrnet.com

### **Certified Sanborn® Map Report**

12/04/20

Site Name:

Client Name:

Lots#29 Burden, 30 Harris a Southwest of Bay Avenue and Moreno Valley, CA 92553 EDR Inquiry # 6289206.3 V3 Companies of IL, LTD 7325 Janes Avenue Woodridge, IL 60517

Contact: Ana Apostolopoulos



The Sanborn Library has been searched by EDR and maps covering the target property location as provided by V3 Companies of IL, LTD were identified for the years listed below. The Sanborn Library is the largest, most complete collection of fire insurance maps. The collection includes maps from Sanborn, Bromley, Perris & Browne, Hopkins, Barlow, and others. Only Environmental Data Resources Inc. (EDR) is authorized to grant rights for commercial reproduction of maps by the Sanborn Library LLC, the copyright holder for the collection. Results can be authenticated by visiting www.edrnet.com/sanborn.

The Sanborn Library is continually enhanced with newly identified map archives. This report accesses all maps in the collection as of the day this report was generated.

#### Certified Sanborn Results:

**Certification #** 80D2-411C-9234 **PO #** Lots#29, #30, #31

Project 20758

#### **UNMAPPED PROPERTY**

This report certifies that the complete holdings of the Sanborn Library, LLC collection have been searched based on client supplied target property information, and fire insurance maps covering the target property were not found.



Sanborn® Library search results

Certification #: 80D2-411C-9234

The Sanborn Library includes more than 1.2 million fire insurance maps from Sanborn, Bromley, Perris & Browne, Hopkins, Barlow and others which track historical property usage in approximately 12,000 American cities and towns. Collections searched:

✓ Library of Congress

University Publications of America

▼ EDR Private Collection

The Sanborn Library LLC Since 1866™

#### **Limited Permission To Make Copies**

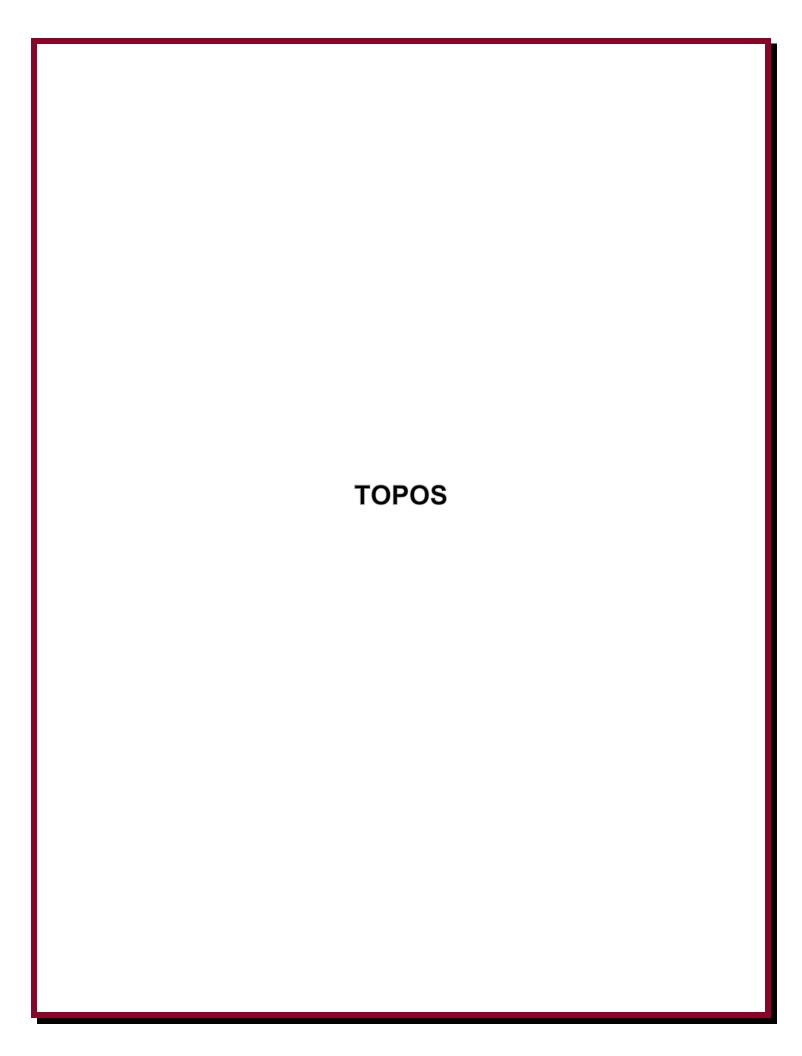
V3 Companies of IL, LTD (the client) is permitted to make up to FIVE photocopies of this Sanborn Map transmittal and each fire insurance map accompanying this report solely for the limited use of its customer. No one other than the client is authorized to make copies. Upon request made directly to an EDR Account Executive, the client may be permitted to make a limited number of additional photocopies. This permission is conditioned upon compliance by the client, its customer and their agents with EDR's copyright policy; a copy of which is available upon request.

#### **Disclaimer - Copyright and Trademark Notice**

This Report contains certain information obtained from a variety of public and other sources reasonably available to Environmental Data Resources, Inc. It cannot be concluded from this Report that coverage information for the target and surrounding properties does not exist from other sources. NO WARRANTY EXPRESSED OR IMPLIED, IS MADE WHATSOEVER IN CONNECTION WITH THIS REPORT. ENVIRONMENTAL DATA RESOURCES, INC. SPECIFICALLY DISCLAIMS THE MAKING OF ANY SUCH WARRANTIES, INCLUDING WITHOUT LIMITATION, MERCHANTABILITY OR FITNESS FOR A PARTICULAR USE OR PURPOSE. ALL RISK IS ASSUMED BY THE USER. IN NO EVENT SHALL ENVIRONMENTAL DATA RESOURCES, INC. BE LIABLE TO ANYONE, WHETHER ARISING OUT OF ERRORS OR OMISSIONS, NEGLIGENCE, ACCIDENT OR ANY OTHER CAUSE, FOR ANY LOSS OF DAMAGE, INCLUDING, WITHOUT LIMITATION, SPECIAL, INCIDENTAL, CONSEQUENTIAL, OR EXEMPLARY DAMAGES. ANY LIABILITY ON THE PART OF ENVIRONMENTAL DATA RESOURCES, INC. IS STRICTLY LIMITED TO A REFUND OF THE AMOUNT PAID FOR THIS REPORT. Purchaser accepts this Report "AS IS". Any analyses, estimates, ratings, environmental risk levels or risk codes provided in this Report are provided for illustrative purposes only, and are not intended to provide, nor should they be interpreted as providing any facts regarding, or prediction or forecast of, any environmental risk for any property. Only a Phase I Environmental Site Assessment performed by an environmental professional can provide information regarding the environmental risk for any property. Additionally, the information provided in this Report is not to be construed as legal advice.

Copyright 2020 by Environmental Data Resources, Inc. All rights reserved. Reproduction in any media or format, in whole or in part, of any report or map of Environmental Data Resources, Inc., or its affiliates, is prohibited without prior written permission.

EDR and its logos (including Sanborn and Sanborn Map) are trademarks of Environmental Data Resources, Inc. or its affiliates. All other trademarks used herein are the property of their respective owners.



Lots#29 Burden , 30 Harris and 31 Bansal Southwest of Bay Avenue and Day Street Moreno Valley, CA 92553

Inquiry Number: 6289206.4

December 04, 2020

# **EDR Historical Topo Map Report**

with QuadMatch™



### **EDR Historical Topo Map Report**

12/04/20

Site Name:

Client Name:

Lots#29 Burden, 30 Harris a Southwest of Bay Avenue and Moreno Valley, CA 92553 EDR Inquiry # 6289206.4 V3 Companies of IL, LTD 7325 Janes Avenue Woodridge, IL 60517

Contact: Ana Apostolopoulos



EDR Topographic Map Library has been searched by EDR and maps covering the target property location as provided by V3 Companies of IL, LTD were identified for the years listed below. EDR's Historical Topo Map Report is designed to assist professionals in evaluating potential liability on a target property resulting from past activities. EDRs Historical Topo Map Report includes a search of a collection of public and private color historical topographic maps, dating back to the late 1800s.

Search Results:		Coordinates:	Coordinates:		
P.O.#	Lots#29, #30, #31	Latitude:	33.919664 33° 55' 11" North		
Project:	20758	Longitude:	-117.280012 -117° 16' 48" West		
-		UTM Zone:	Zone 11 North		
		<b>UTM X Meters:</b>	474117.14		
		<b>UTM Y Meters:</b>	3753283.83		
		Elevation:	1552.00' above sea level		

#### **Maps Provided:**

2012

1980

1967

1953

1947

1942

1901

#### **Disclaimer - Copyright and Trademark Notice**

This Report contains certain information obtained from a variety of public and other sources reasonably available to Environmental Data Resources, Inc. It cannot be concluded from this Report that coverage information for the target and surrounding properties does not exist from other sources. NO WARRANTY EXPRESSED OR IMPLIED, IS MADE WHATSOEVER IN CONNECTION WITH THIS REPORT. ENVIRONMENTAL DATA RESOURCES, INC. SPECIFICALLY DISCLAIMS THE MAKING OF ANY SUCH WARRANTIES, INCLUDING WITHOUT LIMITATION, MERCHANTABILITY OR FITNESS FOR A PARTICULAR USE OR PURPOSE. ALL RISK IS ASSUMED BY THE USER. IN NO EVENT SHALL ENVIRONMENTAL DATA RESOURCES, INC. BE LIABLE TO ANYONE, WHETHER ARISING OUT OF ERRORS OR OMISSIONS, NEGLIGENCE, ACCIDENT OR ANY OTHER CAUSE, FOR ANY LOSS OF DAMAGE, INCLUDING, WITHOUT LIMITATION, SPECIAL, INCIDENTAL, CONSEQUENTIAL, OR EXEMPLARY DAMAGES. ANY LIABILITY ON THE PART OF ENVIRONMENTAL DATA RESOURCES, INC. IS STRICTLY LIMITED TO A REFUND OF THE AMOUNT PAID FOR THIS REPORT. Purchaser accepts this Report "AS IS". Any analyses, estimates, ratings, environmental risk levels or risk codes provided in this Report are provided for illustrative purposes only, and are not intended to provide, nor should they be interpreted as providing any facts regarding, or prediction or forecast of, any environmental risk for any property. Only a Phase I Environmental Site Assessment performed by an environmental professional can provide information regarding the environmental risk for any property. Additionally, the information provided in this Report is not to be construed as legal advice.

Copyright 2020 by Environmental Data Resources, Inc. All rights reserved. Reproduction in any media or format, in whole or in part, of any report or map of Environmental Data Resources, Inc., or its affiliates, is prohibited without prior written permission.

EDR and its logos (including Sanborn and Sanborn Map) are trademarks of Environmental Data Resources, Inc. or its affiliates. All other trademarks used herein are the property of their respective owners.

### **Topo Sheet Key**

This EDR Topo Map Report is based upon the following USGS topographic map sheets.

### 2012 Source Sheets



Riverside East 2012 7.5-minute, 24000

### 1980 Source Sheets



Riverside East 1980 7.5-minute, 24000 Aerial Photo Revised 1978

### 1967 Source Sheets



Riverside East 1967 7.5-minute, 24000 Aerial Photo Revised 1966

#### 1953 Source Sheets



Riverside East 1953 7.5-minute, 24000 Aerial Photo Revised 1951

### **Topo Sheet Key**

This EDR Topo Map Report is based upon the following USGS topographic map sheets.

### 1947 Source Sheets



RIVERSIDE 1947 15-minute, 50000

### 1942 Source Sheets

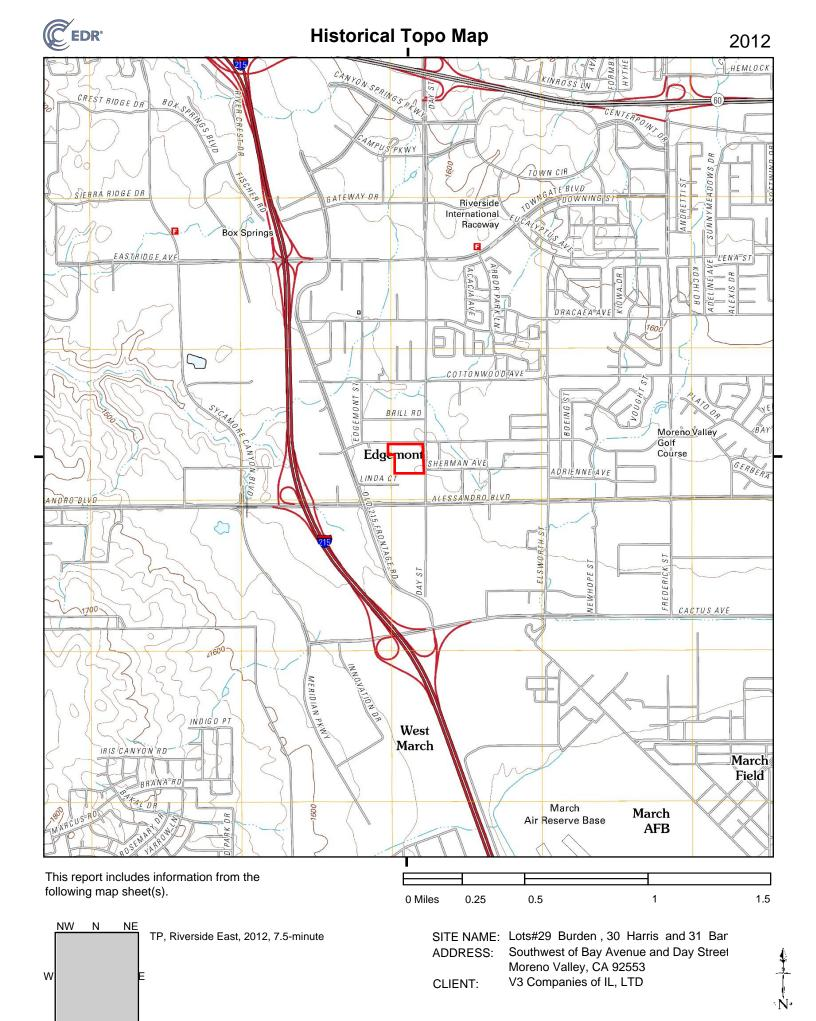


Riverside 1942 15-minute, 62500 Aerial Photo Revised 1939

### 1901 Source Sheets



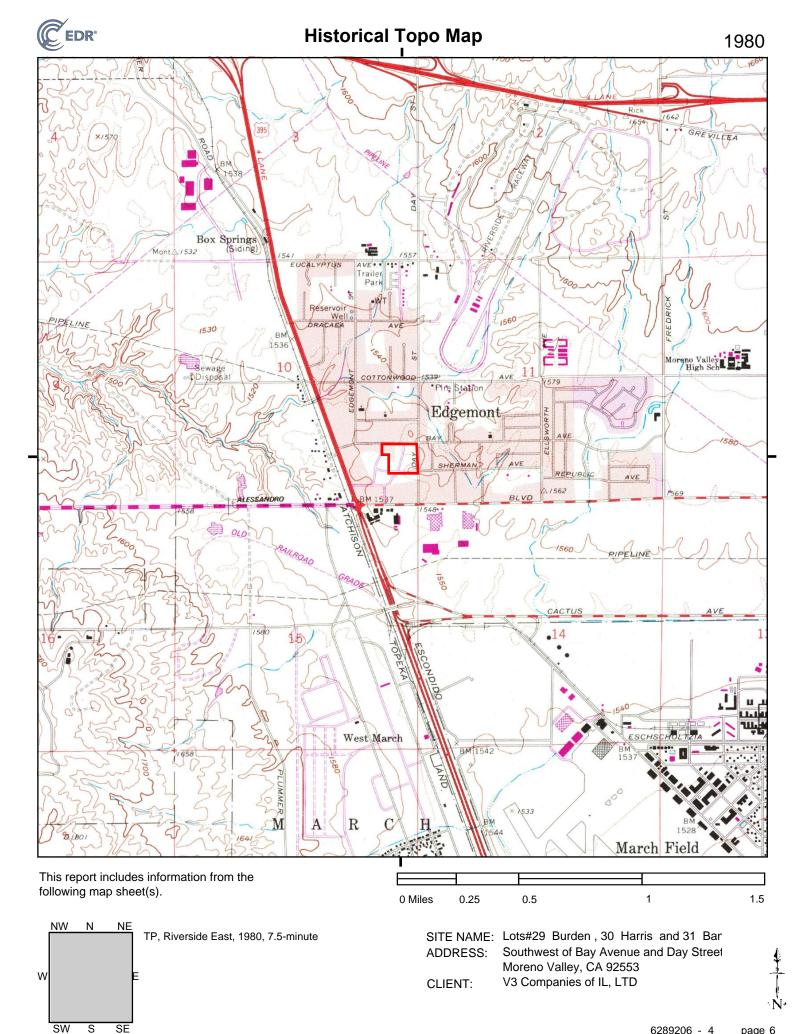
Riverside 1901 15-minute, 62500

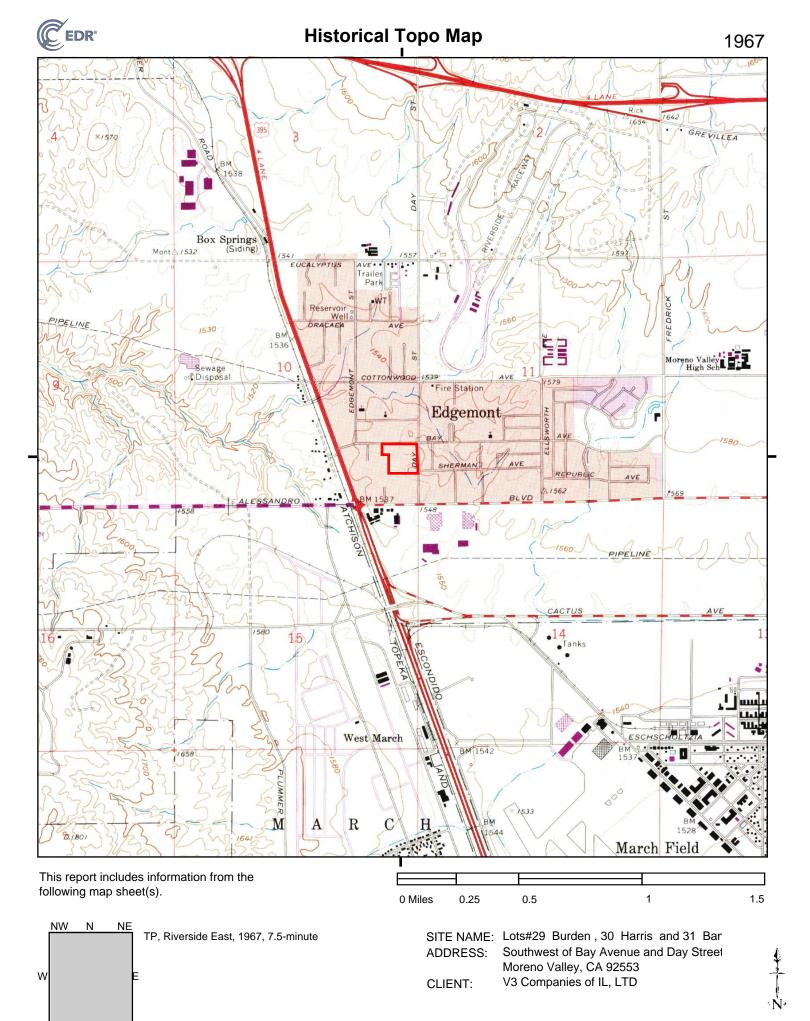


SW

S

SE

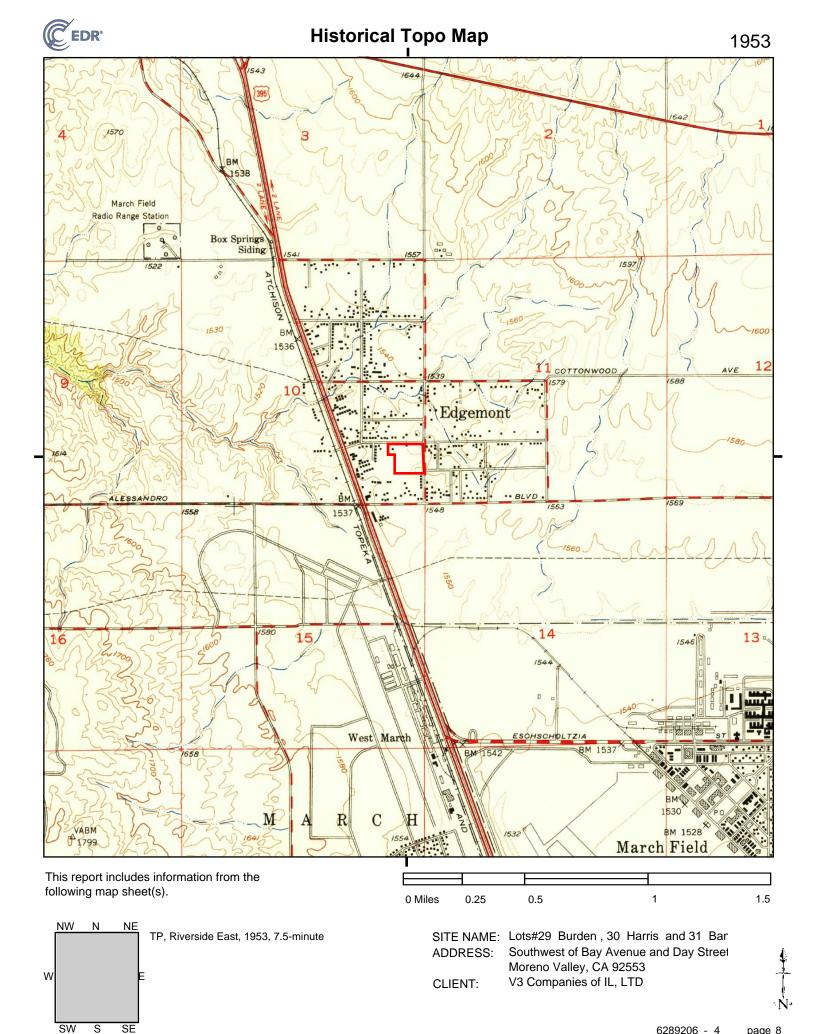


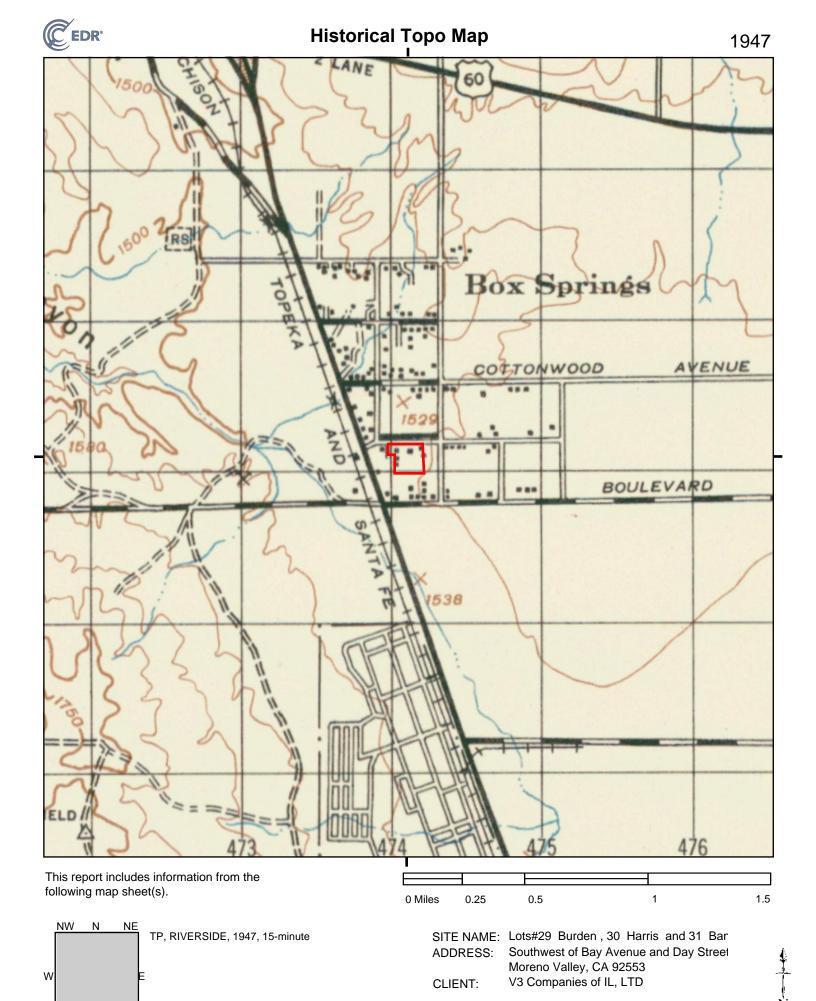


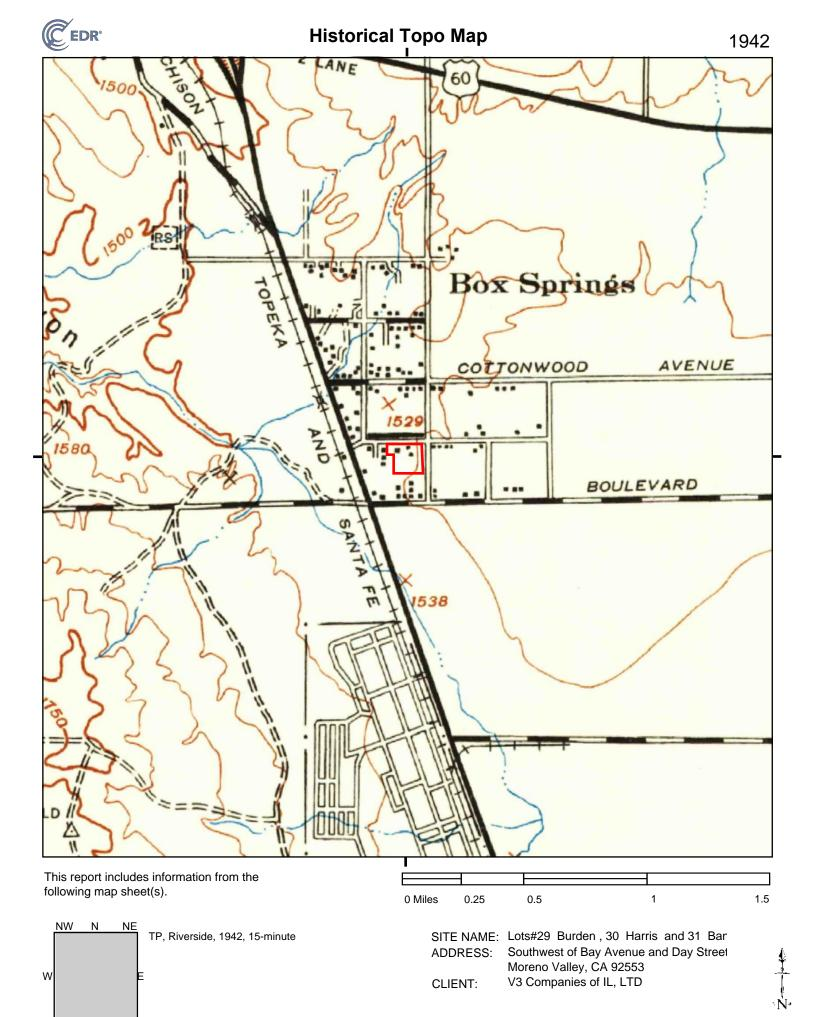
SW

S

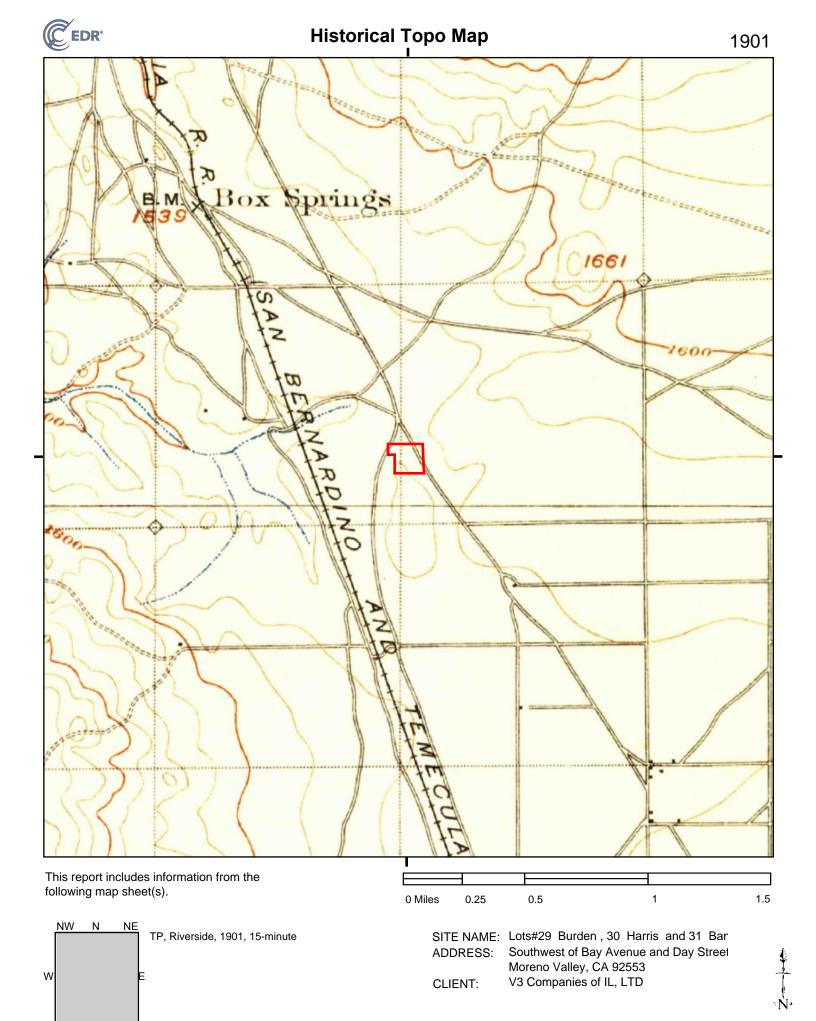
SE

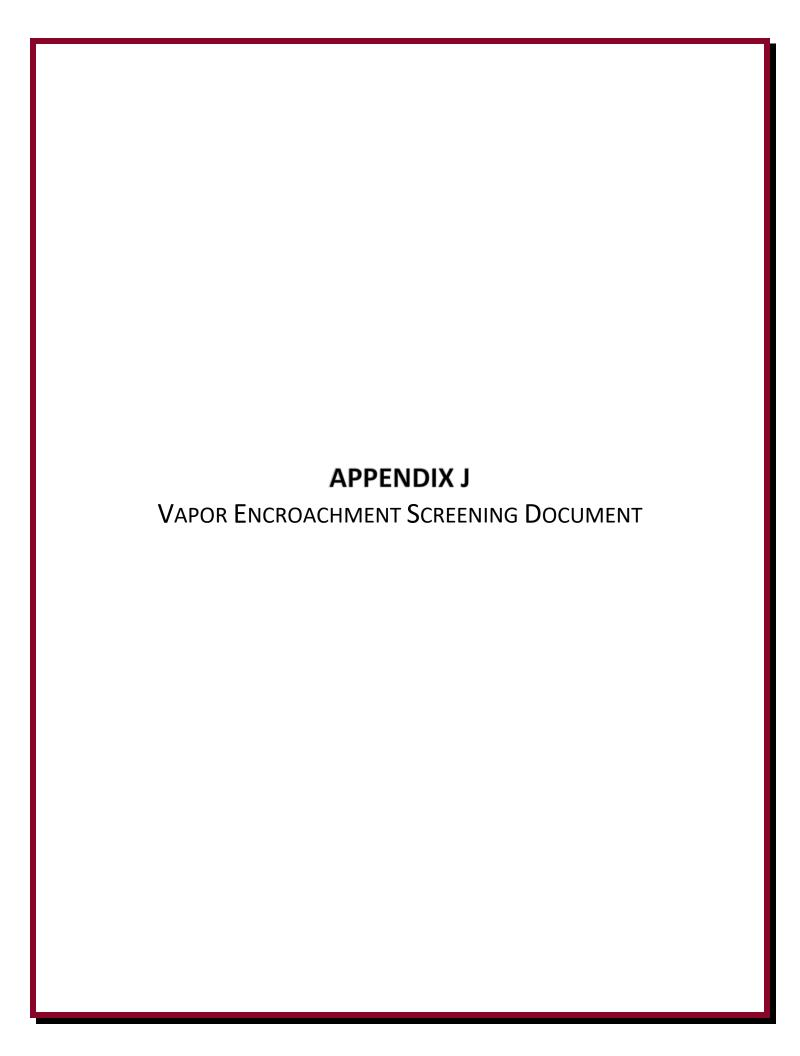






SW





Lots#29 Burden, 30 Harris and 31 Bansal

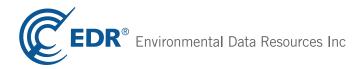
Southwest of Bay Avenue and Day Street Moreno Valley, CA 92553

Inquiry Number: 6289206.2s

December 10, 2020

# **EDR Vapor Encroachment Screen**

**Prepared using EDR's Vapor Encroachment Worksheet** 



#### **TABLE OF CONTENTS**

SECTION	PAGE
Executive Summary	ES1
Primary Map	2
Secondary Map	3
Map Findings	4
Record Sources and Currency	GR-1

# **Thank you for your business.** Please contact EDR at 1-800-352-0050 with any questions or comments.

#### **Disclaimer - Copyright and Trademark Notice**

The EDR Vapor Encroachment Worksheet enables EDR's customers to make certain online modifications that effects maps, text and calculations contained in this Report. As a result, maps, text and calculations contained in this Report may have been so modified. EDR has not taken any action to verify any such modifications, and this report and the findings set forth herein must be read in light of this fact. Environmental Data Resources shall not be responsible for any customer's decision to include or not include in any final report any records determined to be within the relevant minimum search distances.

This report contains information obtained from a variety of public and other sources reasonably available to Environmental Data Resources, Inc. It cannot be concluded from this Report that coverage information for the target and surrounding properties does not exist from other sources. NO WARRANTY EXPRESSED OR IMPLIED, IS MADE WHATSOEVER IN CONNECTION WITH THIS REPORT. ENVIRONMENTAL DATA RESOURCES, INC. SPECIFICALLY DISCLAIMS THE MAKING OF ANYSUCH WARRANTIES, INCLUDING WITHOUT LIMITATION, MERCHANTABILITY OR FITNESS FOR A PARTICULAR USE OR PURPOSE. ALL RISK IS ASSUMED BY THE USER. IN NO EVENT SHALL ENVIRONMENTAL DATA RESOURCES, INC. BE LIABLE TO ANYONE, WHETHER ARISING OUT OF ERRORS OR OMISSIONS, NEGLIGENCE, ACCIDENT OR ANY OTHER CAUSE, FOR ANY LOSS OR DAMAGE, INCLUDING, WITHOUT LIMITATION, SPECIAL, INCIDENTAL, CONSEQUENTIAL, OR EXEMPLARY DAMAGES.ANY LIABILITY ON THE PART OF ENVIRONMENTAL DATA RESOURCES, INC. IS STRICTLY LIMITED TO A REFUND OF THE AMOUNT PAID FOR THIS REPORT. Purchaser accepts this report "AS IS". Any analyses, estimates, ratings, or risk codes provided in this report are provided for illustrative purposes only, and are not intended to provide, nor should they be interpreted as providing any facts regarding, or rediction or forecast of, any environmental risk for any property. Only a Phase I Environmental Site Assessment performed by an environmental professional can produce information regarding the environmental risk for any property. Additionally, the

Copyright 2020 by Environmental Data Resources, Inc. All rights reserved. Reproduction in any media or format, in whole or in part, of any report or map of Environmental Data Resources, Inc., or its affiliates, is prohibited without prior written permission.

information provided in this Report is not to be construed as legal advice.

EDR and its logos (including Sanborn and Sanborn Map) are trademarks of Environmental Data Resources, Inc. or its affiliates. All other trademarks used herein are the property of their respective owners.

A search of available environmental records was conducted by EDR. The report was designed to assist parties seeking to meet the search requirements of the ASTM Standard Practice for Assessment of Vapor Encroachment into Structures on Property Involved in Real Estate Transactions (E 2600).

STANDARD ENVIRONMENTAL RECORDS	Default Area of Concern (Miles)*	property	1/10	> 1/10
Federal NPL site list	1.0	0	0	1
Federal Delisted NPL site list	1.0	0	0	0
Federal CERCLIS list	0.5	0	0	1
Federal CERCLIS NFRAP site list	0.5	0	0	0
Federal RCRA CORRACTS facilities list	1.0	0	0	0
Federal RCRA non-CORRACTS TSD facilities list	0.5	0	0	0
Federal RCRA generators list	0.25	0	0	1
Federal institutional controls / engineering controls registries	0.5	0	0	1
Federal ERNS list	0.001	0	0	-
State- and tribal - equivalent NPL	1.0	0	0	0
State- and tribal - equivalent CERCLIS	1.0	0	0	0
State and tribal landfill and/or solid waste disposal site lists	0.5	0	0	0
State and tribal leaking storage tank lists	0.5	0	0	3
State and tribal registered storage tank lists	0.25	0	0	0
State and tribal institutional control / engineering control registries	not searched	-	-	-
State and tribal voluntary cleanup sites	0.5	0	0	0
State and tribal Brownfields sites	0.5	0	0	0

#### ADDITIONAL ENVIRONMENTAL RECORDS

Local Brownfield lists	0.5	0	0	0
Local Lists of Landfill / Solid Waste Disposal Sites	0.5	0	0	0
Local Lists of Hazardous waste / Contaminated Sites	1.0	0	0	0
Local Lists of Registered Storage Tanks	0.25	0	0	0
Local Land Records	0.5	0	0	0
Records of Emergency Release Reports	0.5	0	0	0
Other Ascertainable Records	1.0	0	1	2
	I	i .		1

#### **EDR HIGH RISK HISTORICAL RECORDS**

EDIT THOS THIS TOTAL RESORDS					
EDR Exclusive Records	1.0	0	0	0	
Exclusive Recovered Govt. Archives	0.001	0	0	-	

#### **EDR RECOVERED GOVERNMENT ARCHIVES**

EDR Exclusive Records	1.0	0	0	0	
Exclusive Recovered Govt. Archives	0.001	0	0	-	

<sup>\*</sup>The Default Area of Concern may be adjusted by the environmental professional using experience and professional judgement. Each category may include several databases, and each database may have a different distance. A list of individual databases is provided at the back of this report.

#### TARGET PROPERTY INFORMATION

#### **ADDRESS**

LOTS#29 BURDEN, 30 HARRIS AND 31 BANSAL SOUTHWEST OF BAY AVENUE AND DAY STREET MORENO VALLEY, CA 92553

#### **COORDINATES**

Latitude (North): 33.919664 - 33° 55′ 10.784912″ Longitude (West): 117.280012 - 117° 16′ 48.050537″

Elevation: 1552 ft. above sea level

## SEARCH RESULTS

Unmappable (orphan) sites are not considered in the foregoing analysis.

## STANDARD ENVIRONMENTAL RECORDS

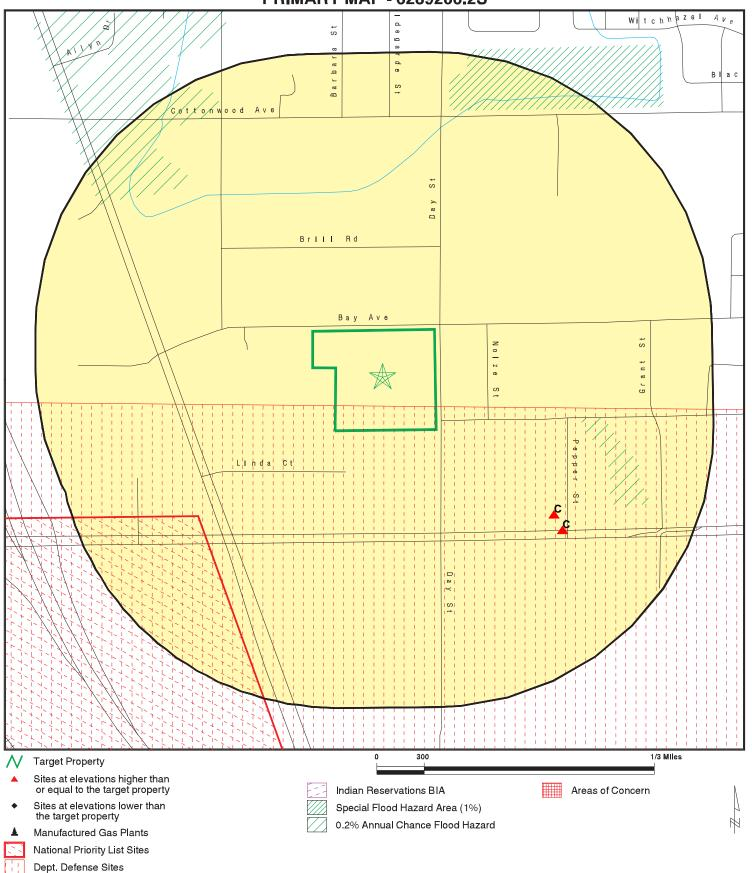
EDR RECOVERED GOVERNMENT ARCHIVES

Name	Address	Dist/Dir	Map ID	Page
MARCH AIR FORCE BASE  US ENG CONTROLS: US ENG CONTROLS SEMS: SEMS RCRA-LQG: RCRA-LQG US INST CONTROLS: US INST CONTROLS PRP: PRP NPL: NPL ROD: ROD	22 CSG/CC	1/10 - 1/3 WSW	Region	9
GAS 4 LESS	22144 ALESSANDRO BLVD	1/10 - 1/3 SE	▲ C1	9
LUST: LUST				
GAS 4 LESS	22144 ALESSANDRO BLVD	1/10 - 1/3 SE	▲ C2	10
HIST CORTESE: HIST CORTESE CERS: CERS LUST: LUST Cortese: CORTESE				
GAS 4 LESS/FLITE CHIEF FACILITY LUST: LUST	22144 ALESSANDRO BLVD	1/10 - 1/3 SE	▲ C3	10
ADDITIONAL ENVIRONMENTAL RECORDS				
Name	Address	Dist/Dir	Map ID	Page
				<u>. ugo</u>
MARCH AIR FORCE BASE  US ENG CONTROLS: US ENG CONTROLS SEMS: SEMS RCRA-LQG: RCRA-LQG US INST CONTROLS: US INST CONTROLS PRP: PRP NPL: NPL ROD: ROD	22 CSG/CC	1/10 - 1/3 WSW	Region	
MARCH AIR FORCE BASE (CLOSED) DOD: DOD	Not Reported	<1/10 N	Region	9
GAS 4 LESS  HIST CORTESE: HIST CORTESE CERS: CERS LUST: LUST Cortese: CORTESE	22144 ALESSANDRO BLVD	1/10 - 1/3 SE	▲ C2	10
EDR HIGH RISK HISTORICAL RECORDS				
Name	Address	Dist/Dir	Map ID	Page
Not Reported				

<u>Name</u> <u>Address</u> <u>Dist/Dir</u> <u>Map ID</u> <u>Page</u>

Not Reported

### **PRIMARY MAP - 6289206.2S**



This report includes Interactive Map Layers to display and/or hide map information. The legend includes only those icons for the default map view.

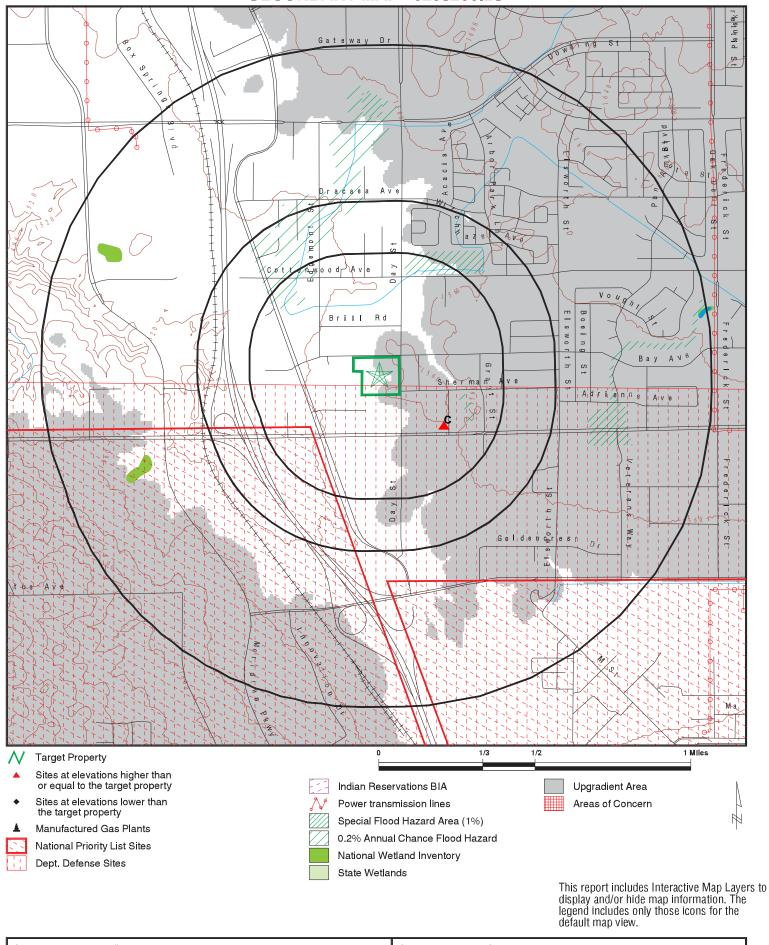
SITE NAME: Lots#29 Burden, 30 Harris and 31 Bansal ADDRESS: Southwest of Bay Avenue and Day Street

Moreno Valley CA 92553 LAT/LONG: 33.919664 / 117.280012 CLIENT: V3 Companies of IL, LTD CONTACT: Ana Apostolopoulos

INQUIRY #: 6289206.2s

DATE: December 04, 2020 8:39 am

#### **SECONDARY MAP - 6289206.2S**



SITE NAME: Lots#29 Burden, 30 Harris and 31 Bansal ADDRESS: Southwest of Bay Avenue and Day Street

Moreno Valley CA 92553 LAT/LONG: 33.919664 / 117.280012 CLIENT: V3 Companies of IL, LTD CONTACT: Ana Apostolopoulos

INQUIRY #: 6289206.2s DATE: December 04, 20

DATE: December 04, 2020 8:38 am

Copyright © 2020 EDR, Inc. © 2015 TomTom Rel. 2015.

#### MAP FINDINGS

#### **LEGEND**

◆ MAP ID#    Direction distance Range   (Distance reet / miles)   database searched has been assigned to one or categories. For detailed information about categories.	r more					
Worksheet:	◆ MAP ID#  Relative Elevation  Relative Elevation  Relative Elevation  Feet Above Sea Level  Relative Elevation  Adatabase searched has been assigned to one or more categories. For detailed information about categorization, see the section of the report Records Searched and					

DATABASE ACRONYM: Applicable categories (A hoverbox with database description).

MARCH AIR FORC 22 CSG/CC, RIVER			1000169261
Region	WSW 1/10 - 1/3	(1026 ft. / 0.194 mi.)	Federal NPL site list Federal CERCLIS list Federal RCRA generators list Federal institutional controls / engineering controls registries Other Ascertainable Records

#### Worksheet:

MARCH AIR FORC Not Reported, , CA	E BASE (CLOSED)		CUSA143538
Danier	N <1/10	(0 ft. / 0 mi.)	Other Ascertainable Records
Region			

### Worksheet:

GAS 4 LESS 22144 ALESSANDI	RO BLVD, MORENO VALL	EY, CA, 92553	S104165895
. 04	SE 1/10 - 1/3	(927 ft. / 0.175 mi.)	State and tribal leaking storage tank lists
▲ C1	7 ft. Higher Elevation	1559 ft. Above Sea Level	

#### Worksheet:

Impact on Target Property: VEC does not exist

Comments: The source is not within the area of concern, based on its distance, and suspected chemical of concern.

Conditions:

Petroleum Hydrocarbon Chemicals of Concern: YES

**Groundwater Flow Gradient:** 

Upgradient or Indeterminate: YES

#### MAP FINDINGS

Topographically: YES AQUIFLOW: YES

GAS 4 LESS 22144 ALESSAND	RO BLVD, MORENO VALL	EY, CA, 92553	\$103965661
. 00	SE 1/10 - 1/3	(927 ft. / 0.175 mi.)	State and tribal leaking storage tank lists  Other Ascertainable Records
▲ C2	7 ft. Higher Elevation	1559 ft. Above Sea Level	Carlot Accordantable Accorde

#### Worksheet:

Impact on Target Property: VEC does not exist

Comments: The source is not within the area of concern, based on its distance, and suspected chemical of concern.

Conditions:

Petroleum Hydrocarbon Chemicals of Concern: YES

**Groundwater Flow Gradient:** 

Upgradient or Indeterminate: YES

Topographically: YES AQUIFLOW: YES

GAS 4 LESS/FLITE 22144 ALESSAND	CHIEF FACILITY RO BLVD, RIVERSIDE,	CA, 92504	S106387407
. 00	SE 1/10 - 1/3	(1030 ft. / 0.195 mi.)	State and tribal leaking storage tank lists
▲ C3	7 ft. Higher Elevation	1559 ft. Above Sea Level	

#### Worksheet:

Impact on Target Property: VEC does not exist

Comments: The source is not within the area of concern, based on its distance and suspected chemical of concern.

Conditions:

Petroleum Hydrocarbon Chemicals of Concern: YES

**Groundwater Flow Gradient:** 

Upgradient or Indeterminate: YES

Topographically: YES AQUIFLOW: YES

St Acronym	Full Name	Government Agency	Gov Date	Arvl. Date	Active Date
ENVIRONMENTAL RECORDS					
Federal NPL site list US NPL US Proposed NPL US NPL LIENS	National Priority List Proposed National Priority List Sites Federal Superfund Liens	EPA EPA EPA	10/28/2020 10/28/2020 10/15/1991	11/05/2020 11/05/2020 02/02/1994	11/25/2020 11/25/2020 03/30/1994
Federal CERCLIS list US SEMS	Superfund Enterprise Management System	EPA	10/28/2020	11/05/2020	11/25/2020
Federal RCRA CORRACTS facilities In US CORRACTS	ist Corrective Action Report	EPA	06/15/2020	06/22/2020	09/17/2020
Federal RCRA TSD facilities list US RCRA-TSDF	RCRA - Treatment, Storage and Disposal	Environmental Protection Agency	06/15/2020	06/22/2020	09/18/2020
Federal RCRA generators list US RCRA-LQG US RCRA-SQG US RCRA-VSQG	RCRA - Large Quantity Generators RCRA - Small Quantity Generators RCRA - Very Small Quantity Generators (Formerly Conditionall	Environmental Protection Agency Environmental Protection Agency Environmental Protection Agency	06/15/2020 06/15/2020 06/15/2020	06/22/2020 06/22/2020 06/22/2020	09/18/2020 09/18/2020 09/18/2020
Federal institutional controls / engine US LUCIS US US ENG CONTROLS US US INST CONTROLS	Land Use Control Information System Engineering Controls Sites List Institutional Controls Sites List	Department of the Navy Environmental Protection Agency Environmental Protection Agency	08/06/2020 10/28/2020 10/28/2020	08/21/2020 11/05/2020 11/05/2020	11/11/2020 11/18/2020 11/18/2020
Federal ERNS list US ERNS	Emergency Response Notification System	National Response Center, United States Coast	06/15/2020	06/22/2020	09/17/2020
State and tribal - equivalent NPL CA RESPONSE	State Response Sites	Department of Toxic Substances Control	07/27/2020	07/27/2020	10/08/2020
State and tribal - equivalent CERCLIS CA ENVIROSTOR	EnviroStor Database	Department of Toxic Substances Control	07/27/2020	07/27/2020	10/08/2020
State and tribal landfill / solid waste of CA SWF/LF (SWIS)	lisposal Solid Waste Information System	Department of Resources Recycling and Recover	05/11/2020	05/12/2020	07/27/2020
State and tribal leaking storage tank II CA LUST REG 6V CA LUST REG 5 CA LUST REG 4 CA LUST REG 3 CA LUST REG 2 CA LUST CA LUST REG 1	Leaking Underground Storage Tank Case Listing Leaking Underground Storage Tank Database Underground Storage Tank Leak List Leaking Underground Storage Tank Database Fuel Leak List Leaking Underground Fuel Tank Report (GEOTRACKER) Active Toxic Site Investigation	California Regional Water Quality Control Boa California Regional Water Quality Control Boa State Water Resources Control Board California Regional Water Quality Control Boa	06/07/2005 07/01/2008 09/07/2004 05/19/2003 09/30/2004 09/08/2020 02/01/2001	06/07/2005 07/22/2008 09/07/2004 05/19/2003 10/20/2004 09/08/2020 02/28/2001	06/29/2005 07/31/2008 10/12/2004 06/02/2003 11/19/2004 11/30/2020 03/29/2001

St	Acronym	Full Name	Government Agency	Gov Date	Arvl. Date	Active Date
CA	LUST REG 8	Leaking Underground Storage Tanks	California Regional Water Quality Control Boa	02/14/2005	02/15/2005	03/28/2005
CA	LUST REG 9	Leaking Underground Storage Tank Report	California Regional Water Quality Control Boa	03/01/2001	04/23/2001	05/21/2001
CA	LUST REG 6L	Leaking Underground Storage Tank Case Listing	California Regional Water Quality Control Boa	09/09/2003	09/10/2003	10/07/2003
CA	LUST REG 7	Leaking Underground Storage Tank Case Listing	California Regional Water Quality Control Boa	02/26/2004	02/26/2004	03/24/2004
US	INDIAN LUST R10	Leaking Underground Storage Tanks on Indian Land	EPA Region 10	04/14/2020	05/20/2020	08/12/2020
US	INDIAN LUST R1	Leaking Underground Storage Tanks on Indian Land	EPA Region 1	04/29/2020	05/20/2020	08/12/2020
US	INDIAN LUST R4	Leaking Underground Storage Tanks on Indian Land	EPA Region 4	04/14/2020	05/26/2020	08/12/2020
US	INDIAN LUST R5	Leaking Underground Storage Tanks on Indian Land	EPA, Region 5	04/14/2020	05/20/2020	08/12/2020
US	INDIAN LUST R9	Leaking Underground Storage Tanks on Indian Land	Environmental Protection Agency	04/08/2020	05/20/2020	08/12/2020
US	INDIAN LUST R8	Leaking Underground Storage Tanks on Indian Land	EPA Region 8	04/14/2020	05/20/2020	08/12/2020
US	INDIAN LUST R7	Leaking Underground Storage Tanks on Indian Land	EPA Region 7	04/15/2020	05/20/2020	08/12/2020
US	INDIAN LUST R6	Leaking Underground Storage Tanks on Indian Land	EPA Region 6	04/08/2020	05/20/2020	08/12/2020
CA	CPS-SLIC	Statewide SLIC Cases (GEOTRACKER)	State Water Resources Control Board	09/08/2020	09/08/2020	11/30/2020
CA	SLIC REG 1	Active Toxic Site Investigations	California Regional Water Quality Control Boa	04/03/2003	04/07/2003	04/25/2003
CA	SLIC REG 2	Spills, Leaks, Investigation & Cleanup Cost Recovery Listing	Regional Water Quality Control Board San Fran	09/30/2004	10/20/2004	11/19/2004
CA	SLIC REG 3	Spills, Leaks, Investigation & Cleanup Cost Recovery Listing	California Regional Water Quality Control Boa	05/18/2006	05/18/2006	06/15/2006
CA	SLIC REG 4	Spills, Leaks, Investigation & Cleanup Cost Recovery Listing	Region Water Quality Control Board Los Angele	11/17/2004	11/18/2004	01/04/2005
CA	SLIC REG 5	Spills, Leaks, Investigation & Cleanup Cost Recovery Listing	Regional Water Quality Control Board Central	04/01/2005	04/05/2005	04/21/2005
CA	SLIC REG 6V	Spills, Leaks, Investigation & Cleanup Cost Recovery Listing	Regional Water Quality Control Board, Victorv	05/24/2005	05/25/2005	06/16/2005
CA	SLIC REG 6L	SLIC Sites	California Regional Water Quality Control Boa	09/07/2004	09/07/2004	10/12/2004
CA	SLIC REG 7	SLIC List	California Regional Quality Control Board, Co	11/24/2004	11/29/2004	01/04/2005
CA	SLIC REG 8	Spills, Leaks, Investigation & Cleanup Cost Recovery Listing	California Region Water Quality Control Board	04/03/2008	04/03/2008	04/14/2008
CA	SLIC REG 9	Spills, Leaks, Investigation & Cleanup Cost Recovery Listing	California Regional Water Quality Control Boa	09/10/2007	09/11/2007	09/28/2007
Sta	e and tribal registered storage tan	nk lists				
CA	UST	Active UST Facilities	SWRCB	09/08/2020	09/08/2020	11/30/2020
CA	UST CLOSURE	Proposed Closure of Underground Storage Tank (UST) Cases	State Water Resources Control Board	09/03/2020	09/08/2020	12/03/2020
CA	MILITARY UST SITES	Military UST Sites (GEOTRACKER)	State Water Resources Control Board	09/08/2020	09/08/2020	11/30/2020
CA	UST MENDOCINO	Mendocino County UST Database	Department of Public Health	05/20/2020	05/20/2020	08/06/2020
CA	AST	Aboveground Petroleum Storage Tank Facilities	California Environmental Protection Agency	07/06/2016	07/12/2016	09/19/2016
US	INDIAN UST R8	Underground Storage Tanks on Indian Land	EPA Region 8	04/14/2020	05/20/2020	08/13/2020
US	INDIAN UST R1	Underground Storage Tanks on Indian Land	EPA, Region 1	04/29/2020	05/20/2020	08/12/2020
US	INDIAN UST R6	Underground Storage Tanks on Indian Land	EPA Region 6	04/08/2020	05/20/2020	08/12/2020
US	INDIAN UST R7	Underground Storage Tanks on Indian Land	EPA Region 7	04/03/2020	05/20/2020	08/12/2020
US	INDIAN UST R9	Underground Storage Tanks on Indian Land	EPA Region 9	04/08/2020	05/20/2020	08/12/2020
US	INDIAN UST R4	Underground Storage Tanks on Indian Land	EPA Region 4	04/14/2020	05/26/2020	08/12/2020
US	INDIAN UST R5	Underground Storage Tanks on Indian Land	EPA Region 5	04/14/2020	05/20/2020	08/12/2020
US	INDIAN UST R10	Underground Storage Tanks on Indian Land	EPA Region 10	04/14/2020	05/20/2020	08/12/2020
US	FEMA UST	Underground Storage Tank Listing	FEMA	07/21/2020	09/03/2020	11/25/2020

St	Acronym	Full Name	Government Agency	Gov Date	Arvl. Date	Active Date		
Sta	State and tribal voluntary cleanup sites							
US	INDIAN VCP R1	Voluntary Cleanup Priority Listing	EPA, Region 1	07/27/2015	09/29/2015	02/18/2016		
US	INDIAN VCP R7	Voluntary Cleanup Priority Lisitng	EPA, Region 7	03/20/2008	04/22/2008	05/19/2008		
CA	VCP	Voluntary Cleanup Program Properties	Department of Toxic Substances Control	07/27/2020	07/27/2020	10/08/2020		
Sta	te and tribal Brownfields sites							
	BROWNFIELDS	Considered Brownfieds Sites Listing	State Water Resources Control Board	06/22/2020	06/22/2020	09/04/2020		
CA	BROWNFIELDS	Considered brownieds Sites Listing	State Water Resources Control Board	06/22/2020	00/22/2020	09/04/2020		
	er Records							
US	CONSENT	Superfund (CERCLA) Consent Decrees	Department of Justice, Consent Decree Library	06/30/2020	07/15/2020	07/21/2020		
US	ROD	Records Of Decision	EPA	10/28/2020	11/05/2020	11/25/2020		
US	LIENS 2	CERCLA Lien Information	Environmental Protection Agency	10/28/2020	11/05/2020	11/25/2020		
CA	HIST CAL-SITES	Calsites Database	Department of Toxic Substance Control	08/08/2005	08/03/2006	08/24/2006		
US	DEBRIS REGION 9	Torres Martinez Reservation Illegal Dump Site Locations	EPA, Region 9	01/12/2009	05/07/2009	09/21/2009		
CA	SWRCY	Recycler Database	Department of Conservation	09/08/2020	09/08/2020	11/30/2020		
CA	CA FID UST	Facility Inventory Database	California Environmental Protection Agency	10/31/1994	09/05/1995	09/29/1995		
CA	HIST UST	Hazardous Substance Storage Container Database	State Water Resources Control Board	10/15/1990	01/25/1991	02/12/1991		
CA	SAN FRANCISCO AST	Aboveground Storage Tank Site Listing	San Francisco County Department of Public Hea	08/03/2020	08/05/2020	10/22/2020		
CA	SWEEPS UST	SWEEPS UST Listing	State Water Resources Control Board	06/01/1994	07/07/2005	08/11/2005		
US	COAL ASH DOE	Steam-Electric Plant Operation Data	Department of Energy	12/31/2018	12/04/2019	01/15/2020		
US	2020 COR ACTION	2020 Corrective Action Program List	Environmental Protection Agency	09/30/2017	05/08/2018	07/20/2018		
US	LEAD SMELTER 2	Lead Smelter Sites	American Journal of Public Health	04/05/2001	10/27/2010	12/02/2010		
US	LEAD SMELTER 1	Lead Smelter Sites	Environmental Protection Agency	10/28/2020	11/05/2020	11/25/2020		
US	PCB TRANSFORMER	PCB Transformer Registration Database	Environmental Protection Agency	09/13/2019	11/06/2019	02/10/2020		
US	COAL ASH EPA	Coal Combustion Residues Surface Impoundments List	Environmental Protection Agency	01/12/2017	03/05/2019	11/11/2019		
US	SCRD DRYCLEANERS	State Coalition for Remediation of Drycleaners Listing	Environmental Protection Agency	01/01/2017	02/03/2017	04/07/2017		
US	US AIRS (AFS)	Aerometric Information Retrieval System Facility Subsystem (	EPA	10/12/2016	10/26/2016	02/03/2017		
US	US AIRS MINÓR	Air Facility System Data	EPA	10/12/2016	10/26/2016	02/03/2017		
US	US FIN ASSUR	Financial Assurance Information	Environmental Protection Agency	06/15/2020	06/22/2020	09/10/2020		
US	EPA WATCH LIST	EPA WATCH LIST	Environmental Protection Agency	08/30/2013	03/21/2014	06/17/2014		
US	FUSRAP	Formerly Utilized Sites Remedial Action Program	Department of Energy	08/08/2017	09/11/2018	09/14/2018		
US	US HIST CDL	National Clandestine Laboratory Register	Drug Enforcement Administration	03/18/2020	03/19/2020	06/09/2020		
US	Delisted NPL	National Priority List Deletions	EPA	10/28/2020	11/05/2020	11/25/2020		
US	SEMS-ARCHIVE	Superfund Enterprise Management System Archive	EPA	10/28/2020	11/05/2020	11/25/2020		
US	RCRA NonGen / NLR	RCRA - Non Generators / No Longer Regulated	Environmental Protection Agency	06/15/2020	06/22/2020	09/18/2020		
US	HMIRS	Hazardous Materials Information Reporting System	U.S. Department of Transportation	06/22/2020	06/23/2020	09/17/2020		
US	DOT OPS	Incident and Accident Data	Department of Transporation, Office of Pipeli	01/02/2020	01/28/2020	04/17/2020		
US	US CDL	Clandestine Drug Labs	Drug Enforcement Administration	03/18/2020	03/19/2020	06/09/2020		
US	US BROWNFIELDS	A Listing of Brownfields Sites	Environmental Protection Agency	06/01/2020	06/02/2020	06/09/2020		
US	DOD	Department of Defense Sites	USGS	12/31/2005	11/10/2006	01/11/2007		
US	FEDLAND	Federal and Indian Lands	U.S. Geological Survey	04/02/2018	04/11/2018	11/06/2019		
US	FUDS	Formerly Used Defense Sites	U.S. Army Corps of Engineers	08/05/2020	08/13/2020	10/21/2020		
US	UMTRA	Uranium Mill Tailings Sites	Department of Energy	08/30/2020	11/15/2019	01/28/2020		
US	ODI		Environmental Protection Agency		08/09/2004	09/17/2004		
US	MINES VIOLATIONS	Open Dump Inventory MSHA Violation Assessment Data		06/30/1985 09/10/2020	08/09/2004	11/20/2020		
			DOL, Mine Safety & Health Admi			11/20/2020		
US	US MINES	Mines Master Index File	Department of Labor, Mine Safety and Health A	08/04/2020	08/25/2020	11/18/2020		

St	Acronym	Full Name	Government Agency	Gov Date	Arvl. Date	Active Date
US	US MINES 2	Ferrous and Nonferrous Metal Mines Database Listing	USGS	05/06/2020	05/27/2020	08/13/2020
US	US MINES 3	Active Mines & Mineral Plants Database Listing	USGS	04/14/2011	06/08/2011	09/13/2011
US	PRP	Potentially Responsible Parties	EPA	04/27/2020	05/06/2020	06/09/2020
US	TRIS	Toxic Chemical Release Inventory System	EPA	12/31/2018	08/14/2020	11/04/2020
US	TSCA	Toxic Substances Control Act	EPA	12/31/2016	06/17/2020	09/10/2020
US	FTTS	FIFRA/ TSCA Tracking System - FIFRA (Federal Insecticide, Fu	EPA/Office of Prevention, Pesticides and Toxi	04/09/2009	04/16/2009	05/11/2009
US	FTTS INSP	FIFRA/ TSCA Tracking System - FIFRA (Federal Insecticide, Fu	EPA	04/09/2009	04/16/2009	05/11/2009
US	HIST FTTS	FIFRA/TSCA Tracking System Administrative Case Listing	Environmental Protection Agency	10/19/2006	03/01/2007	04/10/2007
US	HIST FTTS INSP	FIFRA/TSCA Tracking System Inspection & Enforcement Case Lis	Environmental Protection Agency	10/19/2006	03/01/2007	04/10/2007
US	SSTS	Section 7 Tracking Systems	EPA	07/20/2020	07/21/2020	10/08/2020
US	ICIS	Integrated Compliance Information System	Environmental Protection Agency	11/18/2016	11/23/2016	02/10/2017
US	PADS	PCB Activity Database System	EPA	10/09/2019	10/11/2019	12/20/2019
US	MLTS	Material Licensing Tracking System	Nuclear Regulatory Commission	08/05/2020	08/10/2020	10/08/2020
US	RADINFO	Radiation Information Database	Environmental Protection Agency	07/01/2019	07/01/2019	09/23/2019
US	FINDS	Facility Index System/Facility Registry System	EPA	09/04/2020	09/15/2020	11/20/2020
US	RAATS	RCRA Administrative Action Tracking System	EPA	04/17/1995	07/03/1995	08/07/1995
US	RMP	Risk Management Plans	Environmental Protection Agency	07/24/2020	08/03/2020	10/21/2020
US	BRS	Biennial Reporting System	EPA/NTIS	12/31/2017	06/22/2020	11/20/2020
US	PWS	Public Water System Data	EPA	12/17/2013	01/09/2014	10/15/2014
US	INDIAN RESERV	Indian Reservations	USGS	12/31/2014	07/14/2015	01/10/2017
US	INDIAN ODI	Report on the Status of Open Dumps on Indian Lands	Environmental Protection Agency	12/31/1998	12/03/2007	01/24/2008
US	IHS OPEN DUMPS	Open Dumps on Indian Land	Department of Health & Human Serivces, Indian	04/01/2014	08/06/2014	01/29/2015
US	ABANDONED MINES	Abandoned Mines	Department of Interior	06/22/2020	06/22/2020	09/10/2020
CA	CA BOND EXP. PLAN	Bond Expenditure Plan	Department of Health Services	01/01/1989	07/27/1994	08/02/1994
CA	CDL	Clandestine Drug Labs	Department of Toxic Substances Control	06/30/2019	05/28/2020	08/12/2020
CA	CHMIRS	California Hazardous Material Incident Report System	Office of Emergency Services	06/30/2020	07/21/2020	10/07/2020
CA	CORTESE	"Cortese" Hazardous Waste & Substances Sites List	CAL EPA/Office of Emergency Information	06/22/2020	06/22/2020	09/04/2020
CA	CUPA LIVERMORE-PLEASANTON		Livermore-Pleasanton Fire Department	05/01/2019	05/14/2019	07/17/2019
CA	DEED	Deed Restriction Listing	DTSC and SWRCB	08/31/2020	08/31/2020	11/20/2020
CA	DRYCLEAN SOUTH COAST	South Coast Air Quality Management District Drycleaner Listi	South Coast Air Quality Management District	08/19/2020	08/21/2020	09/04/2020
CA	DRYCLEANERS	Cleaner Facilities	Department of Toxic Substance Control	08/06/2020	08/28/2020	11/17/2020
CA	DRYCLEAN AVAQMD	Antelope Valley Air Quality Management District Drycleaner L	Antelope Valley Air Quality Management Distri	08/25/2020	08/26/2020	11/13/2020
CA	EMI	Emissions Inventory Data	California Air Resources Board	12/31/2018	06/16/2020	08/28/2020
CA	ENF	Enforcement Action Listing	State Water Resoruces Control Board	07/20/2020	07/21/2020	10/07/2020
CA	Financial Assurance 1	Financial Assurance Information Listing	Department of Toxic Substances Control	07/13/2020	07/16/2020	09/29/2020
CA	Financial Assurance 2	Financial Assurance Information Listing	California Integrated Waste Management Board	08/05/2020	08/05/2020	10/23/2020
CA	HAULERS	Registered Waste Tire Haulers Listing	Integrated Waste Management Board	05/28/2020	05/29/2020	08/12/2020
CA	HAZNET	Facility and Manifest Data	California Environmental Protection Agency	12/31/2019	04/15/2020	07/02/2020
CA	HIST CORTESE	Hazardous Waste & Substance Site List	Department of Toxic Substances Control	04/01/2001	01/22/2009	04/08/2009
CA	HWP	EnviroStor Permitted Facilities Listing	Department of Toxic Substances Control	08/17/2020	08/17/2020	11/05/2020
CA	HWT	Registered Hazardous Waste Transporter Database	Department of Toxic Substances Control	07/06/2020	07/07/2020	09/17/2020
CA	ICE	ICE	Department of Toxic Substances Control	08/17/2020	08/17/2020	11/05/2020
CA	LDS	Land Disposal Sites Listing (GEOTRACKER)	State Water Quality Control Board	09/08/2020	09/08/2020	11/30/2020
CA	LIENS	Environmental Liens Listing	Department of Toxic Substances Control	08/26/2020	08/28/2020	11/17/2020
CA	MCS	Military Cleanup Sites Listing (GEOTRACKER)	State Water Resources Control Board	09/08/2020	09/08/2020	11/30/2020
CA	MINES	Mines Site Location Listing	Department of Conservation	09/08/2020	09/08/2020	11/30/2020
	MWMP	Medical Waste Management Program Listing	Department of Public Health	08/31/2020	08/31/2020	
CA	IVIVVIVII	INICUICAL VVASIE IVIALIAGEMENT I TOGIAM LISTING	Department of Fubility realth	00/31/2020	00/31/2020	11/20/2020

St	Acronym	Full Name	Government Agency	Gov Date	Arvl. Date	Active Date
CA	NPDES	NPDES Permits Listing	State Water Resources Control Board	08/10/2020	08/10/2020	10/29/2020
CA	PEST LIC	Pesticide Regulation Licenses Listing	Department of Pesticide Regulation	08/31/2020	08/31/2020	11/20/2020
CA	PROC	Certified Processors Database	Department of Conservation	09/08/2020	09/08/2020	12/01/2020
CA	NOTIFY 65	Proposition 65 Records	State Water Resources Control Board	08/21/2020	08/21/2020	08/27/2020
CA	SCH	School Property Evaluation Program	Department of Toxic Substances Control	07/27/2020	07/27/2020	10/08/2020
CA	SPILLS 90	SPILLS90 data from FirstSearch	FirstSearch	06/06/2012	01/03/2013	02/22/2013
CA	TOXIC PITS	Toxic Pits Cleanup Act Sites	State Water Resources Control Board	07/01/1995	08/30/1995	09/26/1995
CA	UIC	UIC Listing	Deaprtment of Conservation	09/08/2020	09/08/2020	12/01/2020
CA	WASTEWATER PITS	Oil Wastewater Pits Listing	RWQCB, Central Valley Region	11/19/2019	01/07/2020	03/09/2020
CA	WDS	Waste Discharge System	State Water Resources Control Board	06/19/2007	06/20/2007	06/29/2007
CA	WIP	Well Investigation Program Case List	Los Angeles Water Quality Control Board	07/03/2009	07/21/2009	08/03/2009
CA	WMUDS/SWAT	Waste Management Unit Database	State Water Resources Control Board	04/01/2000	04/10/2000	05/10/2000
CA	CERS	CalEPA Regulated Site Portal Data	California Environmental Protection Agency	07/20/2020	07/21/2020	10/07/2020
US	DOCKET HWC	Hazardous Waste Compliance Docket Listing	Environmental Protection Agency	05/31/2018	07/26/2018	10/05/2018
CA	HWTS	Hazardous Waste Tracking System	Department of Toxic Substances Control	10/13/2020	10/14/2020	11/03/2020
CA	PROJECT	Project Sites (GEOTRACKER)	State Water Resources Control Board	09/08/2020	09/08/2020	11/30/2020
CA	SAMPLING POINT	Sampling Point ? Public Sites (GEOTRACKER)	State Water Resources Control Board	09/08/2020	09/08/2020	11/30/2020
CA	MILITARY PRIV SITES	Military Privatized Sites (GEOTRACKER)	State Water Resources Control Board	09/08/2020	09/08/2020	11/30/2020
CA	NON-CASE INFO	Non-Case Information Sites (GEOTRACKER)	State Water Resources Control Board	09/08/2020	09/08/2020	11/30/2020
CA	OTHER OIL GAS	Other Oil & Gas Projects Sites (GEOTRACKER)	State Water Resources Control Board	09/08/2020	09/08/2020	11/30/2020
CA	PROD WATER PONDS	Produced Water Ponds Sites (GEOTRACKER)	State Water Resources Control Board	09/08/2020	09/08/2020	11/30/2020
CA	UIC GEO	Underground Injection Control Sites (GEOTRACKER)	State Water Resource Control Board	09/08/2020	09/08/2020	11/30/2020
CA	WELL STIM PROJ	Well Stimulation Project (GEOTRACKER)	State Water Resources Control Board	09/08/2020	09/08/2020	11/30/2020
US	ECHO	Enforcement & Compliance History Information	Environmental Protection Agency	06/27/2020	07/02/2020	09/28/2020
CA	PFAS	PFAS Contamination Site Location Listing	State Water Resources Control Board	09/08/2020	09/08/2020	12/01/2020
US	FUELS PROGRAM	EPA Fuels Program Registered Listing	EPA	08/17/2020	08/17/2020	10/21/2020
CA	CERS HAZ WASTE	CERS HAZ WASTE	CalEPA	07/20/2020	07/21/2020	10/07/2020
CA	CIWQS	California Integrated Water Quality System	State Water Resources Control Board	08/31/2020	08/31/2020	11/20/2020
CA	CERS TANKS	California Environmental Reporting System (CERS) Tanks	California Environmental Protection Agency	07/20/2020	07/21/2020	10/07/2020
CA	WDR	Waste Discharge Requirements Listing	State Water Resources Control Board	09/08/2020	09/08/2020	12/01/2020
US	UXO	Unexploded Ordnance Sites	Department of Defense	12/31/2018	07/02/2020	09/17/2020
US	MINES MRDS	Mineral Resources Data System	USGS	04/06/2018	10/21/2019	10/24/2019
HIS	TORICAL USE RECORDS					
US	EDR MGP	EDR Proprietary Manufactured Gas Plants	EDR, Inc.			
US	EDR Hist Auto	EDR Exclusive Historical Auto Stations	EDR, Inc.			
US	EDR Hist Cleaner	EDR Exclusive Historical Cleaners	EDR, Inc.			
CA	RGA LF	Recovered Government Archive Solid Waste Facilities List	Department of Resources Recycling and Recover		07/01/2013	01/13/2014
-	RGA LUST	Recovered Government Archive Leaking Underground Storage Tan	State Water Resources Control Board		07/01/2013	
O/A	1.0/( 2001	1.000 voice Severiment Alonive Leaking onderground Storage Tail	State Water Resources Control Board		01/01/2013	12/00/2010

St	Acronym	Full Name	Government Agency	Gov Date	Arvl. Date	Active Date		
COUNTY RECORDS								
	CS ALAMEDA	Contaminated Sites	Alameda County Environmental Health Services	01/09/2019	01/11/2019	03/05/2019		
CA	UST ALAMEDA	Underground Tanks	Alameda County Environmental Health Services	06/30/2020	07/01/2020	07/17/2020		
CA	CUPA AMADOR	CUPA Facility List	Amador County Environmental Health	05/18/2020	05/19/2020	06/01/2020		
CA	CUPA BUTTE	CUPA Facility Listing	Public Health Department	04/21/2017	04/25/2017	08/09/2017		
_	CUPA CALVERAS	CUPA Facility Listing	Calveras County Environmental Health	06/17/2020	06/18/2020	09/02/2020		
CA	CUPA COLUSA	CUPA Facility List	Health & Human Services	04/06/2020	04/23/2020	07/10/2020		
CA	SL CONTRA COSTA	Site List	Contra Costa Health Services Department	07/16/2020	07/22/2020	10/08/2020		
CA	CUPA DEL NORTE	CUPA Facility List	Del Norte County Environmental Health Divisio	06/08/2020	08/13/2020	10/22/2020		
CA	CUPA EL DORADO	CUPA Facility List	El Dorado County Environmental Management Dep	08/13/2020	08/13/2020	10/22/2020		
CA	CUPA FRESNO	CUPA Resources List	Dept. of Community Health	06/30/2020	07/01/2020	09/17/2020		
CA	CUPA GLENN	CUPA Facility List	Glenn County Air Pollution Control District	01/22/2018	01/24/2018	03/14/2018		
CA	CUPA HUMBOLDT	CUPA Facility List	Humboldt County Environmental Health	08/13/2020	08/17/2020	11/05/2020		
CA	CUPA IMPERIAL	CUPA Facility List	San Diego Border Field Office	07/14/2020	07/16/2020	09/29/2020		
CA	CUPA INYO	CUPA Facility List	Inyo County Environmental Health Services	04/02/2018	04/03/2018	06/14/2018		
CA	CUPA KERN	CUPA Facility List	Kern County Public Health	07/28/2020	07/30/2020	10/13/2020		
CA	UST KERN	Underground Storage Tank Sites & Tank Listing	Kern County Environment Health Services Depar	07/28/2020	07/30/2020	10/14/2020		
CA	CUPA KINGS	CUPA Facility List	Kings County Department of Public Health	05/11/2020	05/12/2020	07/27/2020		
CA	CUPA LAKE	CUPA Facility List	Lake County Environmental Health	08/13/2020	08/13/2020	10/23/2020		
CA	CUPA LASSEN	CUPA Facility List	Lassen County Environmental Health	07/31/2020	08/21/2020	11/09/2020		
CA	AOCONCERN	Key Areas of Concerns in Los Angeles County		03/30/2009	03/31/2009	10/23/2009		
CA	HMS LOS ANGELES	HMS: Street Number List	Department of Public Works	07/06/2020	07/10/2020	09/28/2020		
CA	LF LOS ANGELES	List of Solid Waste Facilities	La County Department of Public Works	07/13/2020	07/13/2020	09/29/2020		
CA	LF LOS ANGELES CITY	City of Los Angeles Landfills	Engineering & Construction Division	12/31/2019	08/17/2020	11/05/2020		
CA	LOS ANGELES AST	Active & Inactive AST Inventory	Los Angeles Fire Department	06/01/2019	06/25/2019	08/22/2019		
CA	LOS ANGELES CO LF METHANE	Methane Producing Landfills	Los Angeles County Department of Public Works	04/30/2012	04/17/2019	05/29/2019		
CA	LOS ANGELES HM	Active & Inactive Hazardous Materials Inventory	Los Angeles Fire Department	06/01/2019	06/25/2019	08/22/2019		
CA	LOS ANGELES UST	Active & Inactive UST Inventory	Los Angeles Fire Department	06/01/2019	06/25/2019	08/22/2019		
CA	SITE MIT LOS ANGELES	Site Mitigation List	Community Health Services	03/25/2020	04/14/2020	07/01/2020		
CA	UST EL SEGUNDO	City of El Segundo Underground Storage Tank	City of El Segundo Fire Department	01/21/2017	04/19/2017	05/10/2017		
CA	UST LONG BEACH	City of Long Beach Underground Storage Tank	City of Long Beach Fire Department	04/22/2019	04/23/2019	06/27/2019		
CA	UST TORRANCE	City of Torrance Underground Storage Tank	City of Torrance Fire Department	06/27/2019	07/30/2019	10/02/2019		
CA	CUPA MADERA	CUPA Facility List	Madera County Environmental Health	08/10/2020	08/12/2020	10/23/2020		
CA	UST MARIN	Underground Storage Tank Sites	Public Works Department Waste Management	09/26/2018	10/04/2018	11/02/2018		
CA	CUPA MERCED	CUPA Facility List	Merced County Environmental Health	07/28/2020	07/30/2020	07/31/2020		
CA	CUPA MONO	CUPA Facility List	Mono County Health Department	08/20/2020	08/24/2020	11/09/2020		
CA	CUPA MONTEREY	CUPA Facility Listing	Monterey County Health Department	07/13/2020	07/15/2020	07/31/2020		
CA		Sites With Reported Contamination	Napa County Department of Environmental Manag	01/09/2017	01/11/2017	03/02/2017		
CA	UST NAPA	Closed and Operating Underground Storage Tank Sites	Napa County Department of Environmental Manag	09/05/2019	09/09/2019	10/31/2019		
	CUPA NEVADA	CUPA Facility List	Community Development Agency	07/29/2020	07/30/2020	10/13/2020		
CA	IND_SITE ORANGE	List of Industrial Site Cleanups	Health Care Agency	06/10/2020	08/03/2020	10/19/2020		
	LUST ORANGE	List of Underground Storage Tank Cleanups	Health Care Agency	07/02/2020	08/05/2020	10/23/2020		
CA	UST ORANGE	List of Underground Storage Tank Facilities	Health Care Agency	07/01/2020	08/03/2020	10/19/2020		
_	MS PLACER	Master List of Facilities	Placer County Health and Human Services	11/24/2020	11/24/2020	11/25/2020		
CA	CUPA PLUMAS	CUPA Facility List	Plumas County Environmental Health	03/31/2019	04/23/2019	06/26/2019		
CA	LUST RIVERSIDE	Listing of Underground Tank Cleanup Sites	Department of Environmental Health	10/06/2020	10/07/2020	11/03/2020		

St	Acronym	Full Name	Government Agency	Gov Date	Arvl. Date	Active Date
CA	UST RIVERSIDE	Underground Storage Tank Tank List	Department of Environmental Health	10/06/2020	10/07/2020	11/03/2020
CA	CS SACRAMENTO	Toxic Site Clean-Up List	Sacramento County Environmental Management	02/18/2020	03/31/2020	06/15/2020
CA	ML SACRAMENTO	Master Hazardous Materials Facility List	Sacramento County Environmental Management	02/24/2020	03/31/2020	06/17/2020
CA	CUPA SAN BENITO	CUPA Facility List	San Benito County Environmental Health	08/04/2020	08/05/2020	10/22/2020
CA	PERMITS SAN BERNARDINO	Hazardous Material Permits	San Bernardino County Fire Department Hazardo	08/04/2020	08/05/2020	10/26/2020
CA	HMMD SAN DIEGO	Hazardous Materials Management Division Database	Hazardous Materials Management Division	08/31/2020	08/31/2020	11/23/2020
CA	LF SAN DIEGO	Solid Waste Facilities	Department of Health Services	04/18/2018	04/24/2018	06/19/2018
CA	SAN DIEGO CO LOP	Local Oversight Program Listing	Department of Environmental Health	07/14/2020	07/16/2020	09/29/2020
CA	SAN DIEGO CO SAM	Environmental Case Listing	San Diego County Department of Environmental	03/23/2010	06/15/2010	07/09/2010
CA	CUPA SAN FRANCISCO CO	CUPA Facility Listing	San Francisco County Department of Environmen	08/03/2020	08/05/2020	10/22/2020
CA	LUST SAN FRANCISCO	Local Oversite Facilities	Department Of Public Health San Francisco Cou	09/19/2008	09/19/2008	09/29/2008
CA	UST SAN FRANCISCO	Underground Storage Tank Information	Department of Public Health	08/03/2020	08/05/2020	10/26/2020
CA	UST SAN JOAQUIN	San Joaquin Co. UST	Environmental Health Department	06/22/2018	06/26/2018	07/11/2018
CA	CUPA SAN LUIS OBISPO	CUPA Facility List	San Luis Obispo County Public Health Departme	07/27/2020	08/12/2020	10/26/2020
CA	BI SAN MATEO	Business Inventory	San Mateo County Environmental Health Service	02/20/2020	02/20/2020	04/24/2020
CA	LUST SAN MATEO	Fuel Leak List	San Mateo County Environmental Health Service	03/29/2019	03/29/2019	05/29/2019
CA	CUPA SANTA BARBARA	CUPA Facility Listing	Santa Barbara County Public Health Department	09/08/2011	09/09/2011	10/07/2011
CA	CUPA SANTA CLARA	Cupa Facility List	Department of Environmental Health	08/20/2020	08/20/2020	11/09/2020
CA	HIST LUST SANTA CLARA	HIST LUST - Fuel Leak Site Activity Report	Santa Clara Valley Water District	03/29/2005	03/30/2005	04/21/2005
CA	LUST SANTA CLARA	LOP Listing	Department of Environmental Health	03/03/2014	03/05/2014	03/18/2014
CA	SAN JOSE HAZMAT	Hazardous Material Facilities	City of San Jose Fire Department	07/30/2020	07/31/2020	10/16/2020
CA	CUPA SANTA CRUZ	CUPA Facility List	Santa Cruz County Environmental Health	01/21/2017	02/22/2017	05/23/2017
CA	CUPA SHASTA	CUPA Facility List	Shasta County Department of Resource Manageme	06/15/2017	06/19/2017	08/09/2017
CA	LUST SOLANO	Leaking Underground Storage Tanks	Solano County Department of Environmental Man	06/04/2019	06/06/2019	08/13/2019
CA	UST SOLANO	Underground Storage Tanks	Solano County Department of Environmental Man	08/25/2020	08/26/2020	09/16/2020
CA	CUPA SONOMA	Cupa Facility List	County of Sonoma Fire & Emergency Services De	07/07/2020	07/08/2020	09/25/2020
CA	LUST SONOMA	Leaking Underground Storage Tank Sites	Department of Health Services	07/01/2020	07/02/2020	09/17/2020
CA	CUPA STANISLAUS	CUPA Facility List	Stanislaus County Department of Ennvironmenta	02/04/2020	02/05/2020	04/15/2020
CA	UST SUTTER	Underground Storage Tanks	Sutter County Environmental Health Services	08/25/2020	08/26/2020	11/17/2020
CA	CUPA TEHAMA	CUPA Facility List	Tehama County Department of Environmental Hea	08/11/2020	08/12/2020	10/26/2020
CA	CUPA TRINITY	CUPA Facility List	Department of Toxic Substances Control	07/14/2020	07/16/2020	09/29/2020
CA	CUPA TULARE	CUPA Facility List	Tulare County Environmental Health Services D	08/06/2020	08/06/2020	10/26/2020
CA	CUPA TUOLUMNE	CUPA Facility List	Divison of Environmental Health	04/23/2018	04/25/2018	06/25/2018
CA	BWT VENTURA	Business Plan, Hazardous Waste Producers, and Operating Unde	Ventura County Environmental Health Division	07/10/2020	07/22/2020	10/08/2020
CA	LF VENTURA	Inventory of Illegal Abandoned and Inactive Sites	Environmental Health Division	12/01/2011	12/01/2011	01/19/2012
_	LUST VENTURA	Listing of Underground Tank Cleanup Sites	Environmental Health Division	05/29/2008	06/24/2008	07/31/2008
CA	MED WASTE VENTURA	Medical Waste Program List	Ventura County Resource Management Agency	07/10/2020	07/22/2020	10/07/2020
CA	UST VENTURA	Underground Tank Closed Sites List	Environmental Health Division	08/26/2020	09/08/2020	12/01/2020
CA	UST YOLO	Underground Storage Tank Comprehensive Facility Report	Yolo County Department of Health	06/23/2020	06/29/2020	09/15/2020
CA	CUPA YUBA	CUPA Facility List	Yuba County Environmental Health Department	08/06/2020	08/07/2020	10/26/2020

St Acronym Full Name Government Agency Gov Date Arvl. Date Active Date

#### STREET AND ADDRESS INFORMATION

© 2015 TomTom North America, Inc. All rights reserved. This material is proprietary and the subject of copyright protection and other intellectual property rights owned by or licensed to Tele Atlas North America, Inc. The use of this material is subject to the terms of a license agreement. You will be held liable for any unauthorized copying or disclosure of this material.






PHOTO 1

Date: 01/11/2021

View of Kelly's Legacy lot from the southeast corner, facing northwest.



PHOTO 2

Date: 01/11/2021

View of Kelly's Legacy lot from the northeast corner, facing southwest.



PHOTO 3

Date: 01/11/2021

View of Sun lot from the southwest corner, facing

northeast.



PHOTO 4

Date: 01/11/2021

View of the Sun lot, facing

south.



PHOTO 5

Date: 01/11/2021

View of Bansal lot, facing west. Foreground is Bay

Avenue.

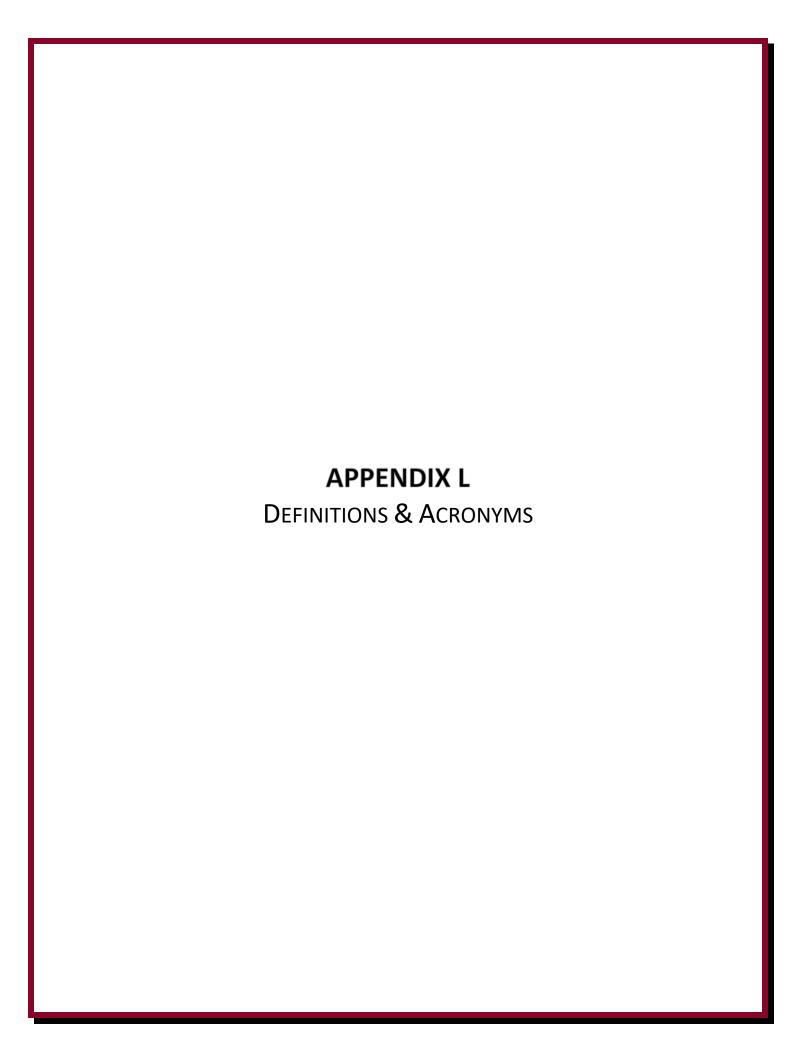


РНОТО 6

Date: 01/11/2021

View of pole-mounted transformers along Bay

Avenue.



#### **Definitions, Descriptions of Terms, and List of Acronyms**

**abandoned property**—property that can be presumed to be deserted, or an intent to relinquish possession or control can be inferred from the general disrepair or lack of activity thereon such that a reasonable person could believe that there was an intent on the part of the current *owner* to surrender rights to the *property*.

activity and use limitations—legal or physical restrictions or limitations on the use of, or access to, a site or facility: (1) to reduce or eliminate potential exposure to hazardous substances or petroleum products in the soil or ground water on the property, or (2) to prevent activities that could interfere with the effectiveness of a response action, in order to ensure maintenance of a condition of no significant risk to public health or the environment. These legal or physical restrictions, which may include institutional and/or engineering controls, are intended to prevent adverse impacts to individuals or populations that may be exposed to hazardous substances and petroleum products in the soil or ground water on the property.

**actual knowledge**—the knowledge actually possessed by an individual who is a real person, rather than an entity. *Actual* knowledge is to be distinguished from constructive knowledge that is knowledge imputed to an individual or entity.

**adjoining properties**—any real *property* or properties the border of which is contiguous or partially contiguous with that of the *property*, or that would be contiguous or partially contiguous with that of the *property* but for a street, mad, or other public thoroughfare separating them.

**aerial photographs**—photographs taken from an aerial platform with sufficient resolution to allow identification of development and activities of areas encompassing the properly. *Aerial photographs* are often available from government agencies or private collections unique to a local area. See 8.3.4.1 of this practice.

all appropriate inquiry—that inquiry constituting all appropriate inquiry into the previous ownership and uses of the properly consistent with good commercial or customary practice" as defined in CERCLA, 42 U.S.0 §9601(35)(B), that will qualify a party to a commercial mat estate transaction for one of threshold criteria for satisfying the LLPs to CERCLA liability (42 U.S.0 §9601(35)(A) & (B), §9607(b)(3), §9607(q); and §9607(r)), assuming compliance with other elements of the defense. See Appendix XI.

approximate minimum search distance—the area for which records must be obtained and reviewed pursuant to Section 8 subject to the limitations provided in that section. This may include areas outside the property and shall be measured from the nearest property boundary. This term is used in lieu of radius to include irregularly shaped properties.

Asbestos Containing Material (ACM)—Regulatory agencies define ACM as a material containing greater than one (1) percent asbestos, however some states (e.g. California) define ACM as materials having 0.1% asbestos. In order to define a homogenous material as non-ACM, a minimum number of samples must be collected from the material dependant upon its type and quantity. Homogenous materials defined as non-ACM must either have 1) no asbestos identified in all of its samples or 2) an identified asbestos concentration below the appropriate regulatory

threshold. Asbestos concentrations are generally determined using polarized light microscopy or transmission electron microscopy. Point counting is an analytical method to statistically quantify the percentage of asbestos in a sample. The asbestos component of ACM may either be friable or non-friable. Friable materials, when dry, can be crumbled, pulverized, or reduced to powder by hand pressure and have a higher potential for a fiber release than non-friable ACM. Non-friable ACM are materials that are firmly bound in a matrix by plastic, cement, etc. and, if handled carefully, will not become friable. Federal and state regulations require that either all suspect building materials be presumed ACM or that an asbestos survey be performed prior to renovation, dismantling, demolition, or other activities that may disturb potential ACM. Notifications are required prior to demolition and/or renovation activities that may impact the condition of ACM in a building. ACM removal may be required if the ACM becomes damaged or is likely to be disturbed or damaged during demolition or renovation. Abatement of friable or potentially friable ACM must be performed by a licensed abatement contractor in accordance with state rules and NESHAP. Additionally. OSHA regulations for work classification, worker training and worker protection will apply.

Above Ground Storage Tanks (AST)—ASTs are generally described as storage tanks less than 10% of which are below ground (i.e., buried). Tanks located in a basement, but not buried, are also considered ASTs. Whether, and the extent to which, an AST is regulated, is determined on a case-by-case basis and depends upon tank size, its contents and the jurisdiction of its location.

Benzene, Toluene, Ethylbenzene, and Xylenes (BTEX)—BTEX are VOC components found in gasoline and commonly used as analytical indicators of a petroleum hydrocarbon release.

bona fide prospective purchaser liability protection—(42 U.S.C. §9607(r))—a person may qualify as a bona fide prospective purchaser if, among other requirements, such person made "all appropriate inquiries into the previous ownership and uses of the facility in accordance with generally accepted good commercial and customary standards and practices." Knowledge of contamination resulting from all appropriate inquiry would not generally preclude this liability protection. A person must make all appropriate inquiry on or before the date of purchase. The facility must have been purchased after January 11, 2002. See Appendix XI for the other necessary requirements that are beyond the scope of this practice.

**Brownfields Amendments**—amendments to CERCLA pursuant to the Small Business Liability Relief and Brownfields Revitalization Act, Pub. L. No. 107-118 (2002), 42 U.S.C. §§9601 *et seq.* 

**building department records**—those records of the local government in which the *proper*ty is located indicating permission of the local government to contract, alter, or demolish improvements on the *property*. Often *building department* records are located in the building department of a municipality or county. See 8.3.4.7.

business environmental risk—a risk which can have a material environmental or environmentally-driven impact on the business associated with the current or planned use of a parcel of commercial real estate, not necessarily limited to

those environmental issues required to be investigated in this practice. Consideration of business environmental risk issues may involve addressing one or more non-scope considerations, some of which are identified in Section 13.

commercial real estate—any real property except a dwelling or property with no more than four dwelling units exclusively for residential use (except that a dwelling or property with no more than four dwelling units exclusively for residential use is included in this term when it has a commercial function, as in the building of such dwellings for profit). This term includes but is not limited to undeveloped real property and real property used for industrial, retail, office, agricultural, other commercial, medical, or educational purposes; property used for residential purposes that has more than four residential dwelling units; and property with no more than four dwelling units for residential use when it has a commercial function, as in the building of such dwellings for profit.

commercial real estate transaction—a transfer of title to or possession of real property or receipt of a security interest in real property, except that it does not include transfer of title to or possession of real property or the receipt of a security interest in real property with respect to an individual dwelling or building containing fewer than five dwelling units, nor does it include the purchase of a lot or lots to construct a dwelling for occupancy by a purchaser, but a commercial real estate transaction does include real property purchased or leased by persons or entities in the business of building or developing dwelling units.

Comprehensive Environmental Response, Compensation, and Liability Act (CERCLA)—(a.k.a. Superfund). CERCLA is the federal act that regulates abandoned or uncontrolled hazardous waste sites. Under this Act, joint and several liability may be imposed on potentiality responsible parties for cleanup-related costs.

Comprehensive Environmental Response, Compensation, and Liability Information System (CERCLIS)—the list of sites compiled by EPA that EPA has investigated or is currently investigating for potential hazardous substance contamination for possible inclusion on the National Priorities List.

**construction debris**—concrete, brick, asphalt, and other such building materials discarded in the construction of a building or other improvement to property.

contaminated public wells—public wells used for drinking water that have been designated by a government entity as contaminated by hazardous substances (for example, chlorinated solvents), or as having water unsafe to drink without treatment.

contiguous property owner liability protection—(42 U.S.C. §9607(q))—a person may qualify for the contiguous property owner liability protection if, among other requirements, such person owns real property that is contiguous to, and that is or may be contaminated by hazardous substances from other real property that is not owned by that person. Furthermore, such person conducted all appropriate inquiry at the time of acquisition of the property and did not know or have reason to know that the property was or could be contaminated by a release or threatened release from the contiguous property. The all appropriate inquiry must not result in knowledge of contamination. If it does, then such person did "know" or "had reason to know" of contamination and would not be eligible for the contiguous property owner liability

protection. See Appendix XI for the other necessary requirements that are beyond the scope of this practice.

CORRACTS list—a list maintained by EPA of hazardous waste treatment, storage, or disposal facilities and other RCRA-regulated facilities (due to past interim status or storage of hazardous waste beyond 90 days) that have been notified by the U.S. Environmental Protection Agency to undertake corrective action under RCRA. The CORRACTS list is a subset of the EPA database that manages RCRA data.

**data failure**—a failure to achieve the historical re-search objectives in 8.3.1 through 8.3.2.2 even after reviewing the standard historical sources in 8.3.4.1 through 8.3.4.8 that are reasonably ascertainable and likely to be useful. Data failure is one type of data gap. See 8.3.2.3.

data gap—a lack of or inability to obtain information required by this practice despite good faith efforts by the environmental professional to gather such information. Data gaps may result from incompleteness in any of the activities required by this practice, including, but not limited to site reconnaissance (for example, an inability to conduct the site visit), and interviews (for example, an inability to interview the key site manager, regulatory officials, etc.). See 12.7.

**demolition debris**—concrete, brick, asphalt, and other such building materials discarded in the demolition of a building or other improvement to *property*.

**drum**—a container (typically, but not necessarily, holding 55 gal (208 L) of liquid) that may be used to store *hazardous* substances *or petroleum products*.

dry wells—underground areas where soil has been removed and replaced with pea gravel, coarse sand, or large rocks. Dry wells are used for drainage, to control storm runoff, for the collection of spilled liquids (intentional and non-intentional) and wastewater disposal (often illegal).

due diligence—the process of inquiring into the environmental characteristics of a parcel of commercial real estate or other 'conditions, usually in connection with a commercial real estate transaction. The degree and kind of due diligence vary for different properties and differing purposes. See Appendix XI.

**dwelling**—structure or portion thereof used for residential habitation.

engineering controls (EC)—physical modifications to a site or facility (for example, capping, slurry walls, or point of use water treatment) to reduce or eliminate the potential for exposure to hazardous substances or petroleum products in the soil or ground water on the property. Engineering controls are a type of activity and use limitation (AUL).

environmental compliance audit—the investigative process to determine if the operations of an existing facility are in compliance with applicable environmental laws and regulations. This term should not be used to describe this practice, although an environmental compliance audit may include an environmental site assessment or, if prior audits are available, may be part of an environmental site assessment.

environmental lien—a charge, security, or encumbrance upon title to a property to secure the payment of a cost,

damage, debt, obligation, or duty arising out of response actions, cleanup, or other remediation of hazardous substances or *petroleum products* upon *a property,* including (but not limited to) liens imposed pursuant to CERCLA 42 U.S.C. §§9607(1) & 9607(r) and similar state or local laws.

**environmental professional**—a person meeting the education, training, and experience requ<sup>i</sup>rements as set forth in 40 CFR §312.10(b). See Appendix X2. The person may be an independent contractor or an employee of the user.

environmental site assessment (ESA)—the process by which a person or entity seeks to determine if a particular parcel of real property (including improvements) is subject to recognized environmental conditions. At the option of the user, an environmental site assessment may include more inquiry than that constituting all appropriate inquiry or, if the user is not concerned about qualifying for the LLPs, less inquiry than that constituting all appropriate inquiry. An environmental site assessment is both different from and less rigorous than an environmental compliance audit.

**ERNS list**—EPA's emergency response notification system list of reported CERCLA *hazardous* substance releases or spills in quantities greater than the reportable quantity, as maintained at the National Response Center. Notification requirements for such releases or spills are codified in 40 CFR Parts 302 and 355.

Federal Register (FR)—publication of the United States government published daily (except for federal holidays and weekends) containing all proposed and final regulations and some other activities of the federal government. When regulations become final, they are included in the Code of Federal Regulations (CFR), as well as published in the Federal Register.

*fill din*—dirt, soil, sand, or other earth, that is obtained offsite, that is used to fill holes or depressions, create mounds, or otherwise artificially change the grade or elevation of real property. It does not include material that is used in limited quantities for normal landscaping activities.

**fire insurance maps**—maps produced for private fire insurance map companies that indicate uses of properties at specified dates and that encompass the *property*. These maps are often available at local libraries, historical societies, private resellers, or from the map companies who produced them.

**good faith**—the absence of any intention to seek an unfair advantage or to defraud another party; an honest and sincere intention to fulfill one's obligations in the conduct or transaction concerned.

hazardous substance—a substance defined as a hazardous substance pursuant to CERCLA 42 U.S.C.89601(14), as interpreted by EPA regulations and the courts:" (A) any substance designated pursuant to section 1321(b)(2)(A) of Tide 33, (E) any element, compound, mixture, solution, or substance designated pursuant to section 9602 of this title, (C) any hazardous waste having the characteristics identified under or listed pursuant to section 3001 of the Resource Conservation and Recovery Act of 1976 (RCRA), as amended, (42 U.S.C. §6921) (but not including any waste the regulation of which under RCRA (42 U.S.C.§§6901 et seq.) has been suspended by Act of Congress), (D) any toxic pollutant listed under section 1317(a) of Title 33, (E) any hazardous air pollutant listed under section 112 of the Clean Air Act (42 U.S.C. §7412), and (F) any imminently hazardous chemical substance or mixture with

respect to which the Administrator (of EPA) has taken action pursuant to section 2606 of Title 15. The term does not include petroleum, including crude oil or any fraction thereof which is not otherwise specifically listed or designated as *a hamrdons substance* under subparagraphs (A) through (F) of this paragraph, and the term does not include natural gas, natural gas liquids, liquefied natural gas, or synthetic gas usable for fuel (or mixtures of natural gas and such synthetic gas)." (See Appendix XI.)

hazardous waste—any hazardous waste having the characteristics identified under or listed pursuant to section 3001 of RCRA, as amended, (42 U.S.C. §6921) (but not including any waste the regulation of which under RCRA (42 U.S.C. §6901.6992k) has been suspended by Act of Congress). RCRA is sometimes also identified as the Solid Waste Disposal Act. RCRA defines a hazardous waste. at 42 U.S.C. §6903, as: "a solid waste, or combination of solid wastes, which because of its quantity, concentration, or physical, chemical, or infectious characteristics may-{A} cause, or significantly contribute to an increase in mortality or an increase in serious irreversible, or incapacitating reversible, illness; or (B) pose a substantial present or potential hazard to human health or the environment when improperly treated, stored, transported, or disposed of, or otherwise managed."

hazardous wastelcontaminated sites—sites on which a release has occurred, or is suspected to have occurred, of any hazardous substance, hazardous waste, or petroleum products, and that release or suspected release has been reported to a government entity.

HREC (historical recognized environmental condition)an environmental condition which in the past would have been considered a recognized environmental condition, but which may or may not be considered a recognized environmental condition currently. The final decision rests with the environmental professional and will be influenced by the current impact of the historical recognized environmental condition on the property. If a past release of any hazardous substances or petroleum products has occurred in connection with the property and has been remediated, with such remediation accepted by the responsible regulatory agency (for example, as evidenced by the issuance of a no further action letter or equivalent), this condition shall be considered an historical recognized environmental condition and included in the findings section of the Phase / Environmental Site Assessment report. The environmental professional shall provide an opinion of the current impact on the property of this historical recognized environmental condition in the opinion section of the report. If this historical recognized environmental condition is determined to be a recognized environmental condition at the time the Phase I Environmental Site Assessment is conducted, the condition shall be identified as such and listed in the conclusions section of the report.

*IC/EC registries*—databases of institutional *controls* or engineering *controls* that may be maintained by a federal, state or local environmental agency for purposes of tracking sites that may contain residual contamination and AULs. The names for these may vary from program to program and state to state, and include terms such as Declaration of Environmental Use Restriction database (Arizona), list of "deed restrictions" (California), environmental real covenants list (Colorado), brownfields site list (Indiana, Missouri, Pennsylvania).

9607(b)(3))—a person may qualify as one of three types of innocent landowners: (i) a person who "did not know and had no reason to know" that contamination existed on the properly at the time the purchaser acquired the property; (ii) a government entity which acquired the property by escheat, or through any other involuntary transfer or acquisition, or through the exercise of eminent domain authority by purchase or condemnation; and (iii) a person who "acquired the facility by inheritance or beguest" To qualify for the first type of innocent landowner LLP, such person must have made all appropriate inquiry on or before the date of purchase. Furthermore, the all appropriate inquiry must not have resulted in knowledge of the contamination. If it does, then such person did "know" or "had reason to know" of contamination and would not be eligible for the innocent landowner defense. See Appendix XI for the other necessary requirements that are beyond the scope of this practice.

institutional controls (/C)—a legal or administrative restriction (for example, "deed restrictions," restrictive covenants, easements, or zoning) on the use of, or access to, a siteor facility to (1) reduce or eliminate potential exposure to hazardous substances or petroleum products in the soil or ground water on the property, or (2) to prevent activities that could interfere with the effectiveness of a response action, in order to ensure maintenance of a condition of no significant risk to public health or the environment.. An institutional control is a type of Activity and Use Limitation (AUL).

*interviews*—those portions of this practice that are contained in Section 10 and I I thereof and address questions to be asked of past and present owners, *operators*, and *occupants* of the *property* and questions to be asked of local government officials.

**key site manager**—the person identified by the *owner or operator* of a property as having good knowledge of the uses and physical characteristics of the *property*. See 10.5.1.

**landfill**—a place, location, tract of land, area, or premises used for the disposal of solid wastes as defined by state solid waste regulations. The term is synonymous with the term *solid* waste *disposal* site and is also known as a garbage dump, trash dump, or similar term.

Landowner Liability Protections (LLPs)—landowner liability protections under CERCLA; these protections include the bona fide prospective purchaser liability protection, contiguous property owner liability protection, and innocent landowner defense from CERCLA liability. See 42 U.S.C. §§9601(95)(A), 9601(40), 9607(b), 9607(q), 9607(r).

**local government agencies**—those agencies of municipal or county government having jurisdiction over the *property*. Municipal and county government agencies include but are not limited to cities, parishes, townships, and similar entities.

**local street directories**—directories published by private (or sometimes government) sources that show owner-ship, occupancy, and/or use of sites by reference to street addresses. Often *local street directories are* available at libraries, or historical societies, and/or local municipal offices. See 8.34.6 of this practice.

**LUST sites**—state lists of leaking *underground stor*age *tank* sites. RCRA gives EPA and states, under cooperative agreements with EPA, authority to clean up releases from UST systems or require *owners* and *operators* to do so. (42 U.S.C. §6991b).

*major occupants*—those tenants, subtenants, or other persons or entities each of which uses at least 40 % of the leasable area of *the property* or any anchor tenant when the property is a shopping center.

material safety data sheet (MSDS)—written or printed material concerning a hazardous substance which is prepared by chemical manufacturers, importers, and employers for hazardous chemicals pursuant to OSHA's Hazard Communication Standard, 29 C.F.R. §1910.1200.

material threat—a physically observable or obvious threat which is reasonably likely to lead to a release that, in the opinion of the environmental professional, is threatening and might result in impact to public health or the environment. An example might include an aboveground storage tank system that contains a hazardous substance and which shows evidence of damage. The damage would represent a material threat if it is deemed serious enough that it may cause or contribute to tank integrity failure with a release of contents to the environment.

Maximum contaminant level (MCL)—This Safe Drinking Water concept (and also used by many states as a groundwater cleanup criteria) refers to the limit on drinking water contamination that determines whether a supplier can deliver water from a specific source without treatment.

National Contingency Plan (NCP)—the National Oil and Hazardous Substances Pollution Contingency Plan, found at 40 C.F.R. Part 300, that is the EPA's blueprint on how hazardous substances are to be cleaned up pursuant to CERCLA

National Emissions Standard for Hazardous Air Pollutants (NESHAP)—(Federal Clean Air Act) This part of the Clean Air Act regulates emissions of hazardous air pollutants.

**No Further Remedial Action Planned (NFRAP)**—Facilities where there is NFRAP, as more particularly described under the Records Review section of this report.

**Notice of Violation (NOV)**—A notice of violation or similar citation issued to an entity, company or individual by a state or federal regulatory body indicating a violation of applicable rule or regulations has been identified.

National Pollutant Discharge Elimination System (NPDES)-(Clean Water Act) the federal permit system for discharges of polluted water.

**National Priorities List (NPL)**—list compiled by EPA pursuant to CERCLA 42 U.S.C. §9605(a)(8)(B) of properties with the highest priority for cleanup pursuant to EPA's Hazard Ranking System. See 40 C.F.R. Part 300.

**obvious**—that which is plain or evident; a condition or fact that could not be ignored or overlooked by a reasonable observer while visually or physically observing the *property*.

occupants—those tenants, subtenants, or other per-sons or entities using the property or a portion of the property.

**operator**—the person responsible for the overall operation of a facility.

other historical sources—any source or sources other

than those designated in 8.3.4.1 through 8.3.4.8 that are credible to a reasonable person and that identify past uses of the *property*. The term includes, but is not limited to: miscellaneous maps, newspaper archives, internet sites, community organizations, local libraries, historical societies, current *owners* or occupants of neighboring properties, and records in the files and/or personal knowledge of the *property owner* and/or occupants. See 8.3.4.9.

owner—generally the fee owner of record of the property.

**Presumed Asbestos-Containing Material (PACM)**—A material that is suspected of containing or presumed to contain asbestos but which has not been analyzed to confirm the presence or absence of asbestos.

Polychlorinated Biphenyl (PCB)—A halogenated organic compound commonly in the form of a viscous liquid or resin, a flowing yellow oil, or a waxy solid. This compound was historically used as dielectric fluid in electrical equipment (such as electrical transformers and capacitors, electrical ballasts, hydraulic and heat transfer fluids), and for numerous heat and fire sensitive applications. PCB was preferred due to its durability, stability (even at high temperatures), good chemical resistance, low volatility, flammability, and conductivity. PCBs, however, do not break down in the environment and are classified by the EPA as a suspected carcinogen. 1978 regulations, under the Toxic Substances Control Act, prohibit manufacturing of PCB-containing equipment: however, some of this equipment may still be in use today.

picoCuries per Liter of Air (pCi/l)—Unit of measurement for Radon and similar radioactive materials.

petroleum exclusion-the exclusion from CERCLA liability provided in 42 U.S.C. §9601(14), as interpreted by the courts and EPA: "The term (hazardous substance) does not include petroleum, including crude oil or any fraction thereof which is not otherwise specifically listed or designated as a hazardous substance under subparagraphs (A) through (F) of this paragraph, and the term does not include natural gas, natural gas liquids, liquefied natural gas, or synthetic gas usable for fuel (or mixtures of natural gas and such synthetic gas)."

petroleum products—those substances included within the meaning of the petroleum exclusion to CERCLA, 42 U.S.C. §9601(14), as interpreted by the courts and EPA, that is: petroleum, including crude oil or any fraction thereof which is not otherwise specifically listed or designated as a hazardous substance under Subparagraphs (A) through (F) of 42 U.S.C. § 9601(14), natural gas, natural gas liquids, liquefied natural gas, and synthetic gas usable for fuel (or mixtures of natural gas and such synthetic gas). (The word fraction refers to certain distillates of crude oil, including gasoline, kerosine, diesel oil, jet fuels, and fuel oil, pursuant to Standard Definitions of Petroleum Statistics?)

petroleum storage tank (PST)—An AST or UST that contains a petroleum product.

**Phase / Environmental Site Assessment**—the process described in this practice.

**physical setting sources**—sources that provide information about the geologic, hydrogeologic, hydrologic, or topographic characteristics of a property. See 8.2.3.

pits, ponds, or lagoons—man-made or natural depressions in a ground surface that are likely to hold liquids or sludge containing hazardous substances or petroleum

products. The likelihood of such liquids or sludge being present is determined by evidence of factors associated with the pit, pond, or lagoon, including, but not limited to, discolored water, distressed vegetation, or the presence of an obvious wastewater discharge.

**Polarized Light Microscopy (PLM)**—see ACM section fo the report, if included in the scope of services)

*practically reviewable*—information that is *practically* reviewable means that the information is provided by the source in a manner and in a form that, upon examination, yields information relevant to the property without the need for extraordinary analysis of irrelevant data. The form of the information shall be such that the user can review the records for a limited geographic area. Records that cannot be feasibly retrieved by reference to the location of the property or a geographic area in which the property is located are not generally practically reviewable. Most databases of public records are practically reviewable if they can be obtained from the source agency by the county, city, zip code, or other geographic area of the facilities listed in the record system. Records that are sorted, filed, organized, or maintained by the source agency only chronologically are not generally practically reviewable. Listings in publicly available records which do not have adequate address information to be located geographically are not generally considered practically reviewable. For large databases with numerous records (such as RCRA hazardous waste generators and registered underground storage tanks), the records are not practically reviewable unless they can be obtained from the source agency in the smaller geographic area of zip codes. Even when information is provided by zip code for some large databases, it is common for an unmanageable number of sites to be identified within a given zip code. In these cases, it is not necessary to review the impact of all of the sites that are likely to be listed in any given zip code because that information would not be practically reviewable. In other words, when so much data is generated that it cannot be feasibly reviewed for its impact on the  $p^{ro}p^{erl}y$ , it is not practically reviewable.

**property**—the real *property* that is the subject of the *environmental site assessment* described in this practice. Real *proper*ty includes buildings and other fixtures and improvements located on the *proper*ty and affixed to the land.

**property tax files**—the files kept for property tax purposes by the local jurisdiction where the property is located and may include records of past ownership, appraisals, maps, sketches, photos, or other information that is reasonably ascertainable and pertaining to the property. See 8.34.3.

**publicly available**—information that is *publicly available* means that the source of the information allows access to the information by anyone upon request.

**Radon**—A radioactive gas resulting from radioactive decay of naturally-occurring radioactive materials in rocks and soils containing uranium, granite, shale, phosphate, and pitchblende. Radon concentrations are measured in picoCuries per liter of air. Exposure to elevated levels of radon creates a risk of lung cancer; this risk generally increases as the level of radon and the duration of exposure increases. Outdoors, radon is diluted to such low concentrations that it usually does not present a health concern. However, radon can accumulate in building basements or similar enclosed spaces to levels that can pose a risk to human health. Indoor radon concentrations depend primarily upon the building's construction, design and the concentration of radon in the

underlying soil and groundwater. The EPA recommended annual average indoor "action level" concentration for residential structures is 4.0 pCi/l.

Resource Conservation and Recovery Act (RCRA)—Federal act regulating solid and hazardous wastes from point of generation to time of disposal ('cradle to grave"). 42 U.S.C. 6901 et seq.

RCRA CORRACTS/TSDs—The USEPA maintains a database of RCRA facilities associated with treatment, storage, and disposal (TSD) of hazardous materials, which are undergoing "corrective action". A "corrective action" order is issued when there is a release of hazardous waste or constituents into the environment from a RCRA facility.

RCRA Non-CORRACTS/TSDs—The RCRA Non-CORRACTS/TSD Database is a compilation by the USEPA of facilities that report storage, transportation, treatment, or disposal of hazardous waste. Unlike the RCRA CORRACTS/TSD database, the RCRA Non-CORRACTS/TSD database does not include RCRA facilities where corrective action is required.

**RCRA** generators—those persons or entities that generate hazardous wastes, as defined and regulated by RCRA.

**RCRA generators list**—list kept by EPA of those persons or entities that generate *hazardous wastes* as defined and regulated by RCRA.

**RCRA TSD facilities**—those facilities on which treatment, storage, and/or disposal of *hazardous wastes* takes place, as defined and regulated by RCRA.

**RCRA TSD facilities list**—list kept by EPA of those facilities on which treatment, storage, and/or disposal of hazardous wastes takes place, as defined and regulated by RCRA.

**RCRA Violators List—RAATS**. RCRA Administrative Actions Taken. RAATS information is now contained in the RCRIS database and includes records of administrative enforcement actions against facilities for noncompliance.

Resource Conservation and Recovery Information System (RCRIS)—as defined in the Records Review section of this report.

**reasonably ascertainable**—information that is (1) *publicly available*, (2) obtainable from its source within reasonable time and cost constraints, and (3) *practically reviewable* 

recognized environmental conditions (REC)—the presence or likely presence of any hazardous substances or petroleum products on a property under conditions that indicate an existing release, a past release, or a material threat of a release of any hazardous substances or petroleum products to human health or the environment and that generally would not be the subject of an enforcement action if brought to the attention of appropriate governmental agencies. hazardous substances or petroleum products even under conditions in compliance with laws. The term is not intended to include de minimis conditions that generally do not present a water, or surface water of the property. The term includes into structures on the properly or into the ground, ground threat

**solvent**—a chemical compound that is capable of dissolving another substance and may itself be a hazardous substance,

Conditions determined to be de minimis are not *recognized environmental conditions*.

recorded land title records—records of historical fee ownership, which may include leases, land contracts, and AULs on or of the property recorded in the place where land title records are, by law or custom, recorded for the local jurisdiction in which the property is located. (Often such records are kept by a municipal or county recorder or clerk.) Such records may be obtained from title companies or directly from the local government agency. Information about the title to the property that is recorded in a U.S. district court or any place other than where land title records am, by law or custom, recorded for the local jurisdiction in which the property is located, are not considered part of recorded land title records. See 8.3.4.4.

records of emergency release notifications EPCRA—(42 U.S.C. §I 1004)—requires operators of facilities to notify their local emergency planning committee (as defined in EPCRA) and state emergency response commission (as defined in EPCRA) of any release beyond the facility's boundary of any reportable quantity of any extremely hazardous substance. Often the local fire department is the local emergency planning committee. Records of such notifications are "Records of Emergency Release Notifications" (42 U.S.C. 11004).

**records review**—that part that is contained in Section 8 of this practice addresses which records shall or may be reviewed.

**report**—the written report prepared by the *environmental* professional and constituting part of a "Phase 1 Environmental Site Assessment," as required by this practice

State "CERCLIS" List (SCL)—(see SPL/State Priority List, below)

**Site reconnaissance**—that part that is contained in Section 9 of this practice and addresses what should be done in connection with the *site visit*. The *site* reconnaissance includes, but is not limited to, the site visit done in connection with such a Phase I Environmental Site Assessment.

**site visit**—the visit to the *property* during which observations are made constituting the *site reconnaissance* section of this practice.

**solid waste disposal site**—a place, location, tract of land, area, or premises used for the disposal of solid wastes as defined by state solid waste regulations. The term is synonymous with the term *landfill* and is also known as a garbage dump, trash dump, or similar term.

**Solid Waste Facility List (SWF)**—A Vista Information Solutions, Inc. database of solid waste facilities listed by state.

**Solid Waste Facility/Landfill (SWLF)**—The IEPA maintains a database of sites located within Illinois. The database information may include the facility name, class, operation type, area, estimated operational life, and owner.

used in a number of manufacturing/industrial processes including but not limited to the manufacture of paints and coatings for industrial and household purposes, equipment clean-up, and surface degreasing in metal fabricating industries.

Spill Prevention, Control and Countermeasures (SPCC)—SPCC plans are required under federal law (Clean

Water Act and Oil Pollution Act) for any facility storing petroleum in tanks and/or containers of 55-gallons or more that when taken in aggregate exceed 1,320 gallons. SPCC plans are also required for facilities with underground petroleum storage tanks with capacities of over 42,000 gallons. Many states have similar spill prevention programs, which may have additional requirements.

State Hazardous Waste Sites (SHWS)—The IEPA maintains a database of state equivalent CERCLIS facilities in the State of Illinois. This may or may not already be on the federal CERCLIS list. Priority sites planned for cleanup using state funds (state equivalent of superfund) are identified along with sites where cleanup will be paid for by potentially responsible parties.

State Priority List (SPL)—State list of confirmed sties having contamination in which the state is actively involved in clean up activities or is actively pursuing potentially responsible parties for clean up. Sometimes referred to as State "CERCLIS" List.

**standard environmental record sources**—those records specified in 8.2.1.

**standard historical sources**—those sources of information about the history of uses *of property* specified in 8.3.4.

**standard physical setting source**—a current USGS 7.5 Minute Topographic Map (if any) showing the area on which the property is located. See 8.2.3.

standard practice—the activities set forth in this practice.

**standard sources**—sources of environmental, physical setting, or historical records specified in Section 8 of this practice.

**state registered USTs**—state lists of *underg*round storage tanks required to be registered under Subtitle I, Section 9002 of RCRA.

**sump**—a pit, cistern, cesspool, or similar receptacle where liquids drain, collect, or are stored.

**TSD facility**—treatment, storage, or disposal facility (see RCRA TSD facilities).

**Toxic Release Inventory (TRI)**—Routine EPA report on releases of toxic chemicals to the environment based upon information submitted by entities subject to reporting under the Emergency Planning and Community Right to Know Act.

**Toxic Substances Control Act (TSCA)**—A federal law regulating manufacture, import, processing and distribution of chemical substances not specifically regulated by other federal laws (such as asbestos, PCBs, lead-based paint and radon). 15 U.S.C 2601 et seq.

**underground injection**--the emplacement or discharge of fluids into the subsurface by means of a well, improved sinkhole, *sewage* drain hole, subsurface fluid distribution system or other system, or groundwater point source.

underground storage tank (UST)—any tank, including underground piping connected to the tank, that is or has been used to contain hazardous substances or petroleum products and the volume of which is 10 % or more beneath the surface of the ground.

**user**—the party seeking to use Practice E 1527 to complete an environmental *site assessment* of the *property. A* user may include, without limitation, a potential purchaser of *property*, a potential tenant of *property*, an *owner of property*, a lender, or a *property* manager. The user has specific obligations for completing a successful application of this practice as outlined in Section 6.

**USGS 7.5 Minute Topographic Map**—the map (if any) available from or produced by the United States Geological Survey, entitled "USGS 7.5 Minute Topographic Map," and showing the *property*.

visually and/or physically observed—during a site visit pursuant to this practice, this term means observations made by vision while walking through a property and the structures located on it and observations made by the sense of smell, particularly observations of noxious or foul odors. The term "walking through" is not meant to imply that disabled persons who cannot physically walk may not conduct a site visit; they may do so by the means at their disposal for moving through the property and the structures located on it.

wastewater—water that (I) is or has been used in an industrial or manufacturing process, (2) conveys or has conveyed sewage, or (3) is directly related to manufacturing, processing, or raw materials storage areas at an industrial plant. Wastewater does not include water originating on or passing through or adjacent to a site, such as stormwater flows, that has not been used in industrial or manufacturing processes, has not been combined with sewage, or is not directly related to manufacturing, processing, or raw materials storage areas at an industrial plant.

Wetlands—Areas that are typically saturated with surface or groundwater that create an environment supportive of wetland vegetation (i.e., swamps, marshes, bogs). The Corps of Engineers Wetlands Delineation Manual (Technical Report Y-87-1) defines wetlands as areas inundated or saturated by surface or groundwater at a frequency and duration sufficient to support, and that under normal circumstances do support, a prevalence of vegetation typically adapted for life in saturated soil conditions. For an area to be considered a jurisdictional wetland, it must meet the following criteria: more than 50 percent of the dominant plant species must be categorized as Obligate, Facultative Wetland, or Facultative on lists of plant species that occur in wetlands; the soil must be hydric; and, wetland hydrology must be present. The federal Clean Water Act which regulates "waters of the US," also regulates wetlands, a program jointly administered by the USACE and the EPA. Waters of the U.S. are defined as: (1) waters used in interstate or foreign commerce, including all waters subject to the ebb and flow of tides; (2) all interstate waters including interstate wetlands; (3) all other waters such as intrastate lakes, rivers, streams (including intermittent streams), mudflats, sandflats, wetlands, sloughs, prairie potholes, wet meadows, playa lakes, or natural ponds, etc., which the use, degradation, or destruction could affect interstate/foreign commerce; (4) all impoundments of waters otherwise defined as waters of the U.S., (5) tributaries of waters identified in 1 through 4 above; (6) the territorial seas; and (7) wetlands adjacent to waters identified in 1 through 6 above. Only the USACE has the authority to make a final wetlands jurisdictional determination.

**zoning/land use records**—those records of the local government in which the *proper*ty is located indicating the uses permitted by the local government in particular zones

within its jurisdiction. The records may consist of maps and/or written records. They are often located in the planning department of a municipality or county. See 8.3.4.8.

#### Acronyms:

AULs—Activity and Use Limitations.

AHERA—Asbestos Hazard Emergency Response Act

**BGS**—Below Ground Surface

**CERCLA**—Comprehensive Environmental Response, Compensation and Liability Act of 1980 (as amended, 42 U.S.C. §§9601 *et seq.*).

**CERCLIS**—Comprehensive Environmental Response, Compensation and Liability Information System (maintained by EPA).

CFR—Code of Federal Regulations.

**CORRACTS**—facilities subject to Corrective Action under RCRA.

**DOT**—U.S. Department of Transportation

**EPA**—United States Environmental Protection Agency.

**EPCRA**—Emergency Planning and Community Right to Know Act ((also known as SARA Title E0, 42 U.S.C. §§11001-11050 et seq.).

**ERNS**—emergency response notification system. 3.3.9 *ESA*—Environmental Site Assessment (different than an environmental *compliance audit*, 3.2.27).

**FOIA**—U.S. Freedom of Information Act (5 U.S.C. §552 as amended by Public Law No. 104-231, 110 Stet.). 3.3.11 *FR*—Federal Register.

ICs—Institutional Controls.

**LLP**—Landowner Liability Protections under the Brownfields Amendments

LUST—Leaking Underground Storage Tank.

MSDS-Material Safety Data Sheet.

NCP-National Contingency Plan.

**NFRAP**—former CERCLIS sites where no further remedial action is planned under CERCLA.

NPDES—National Pollutant Discharge Elimination System.

NPL—National Priorities List.

**OSHA**—Occupational Safety and Health Administration

PCBs—polychlorinated biphenyls.

**PRP**—Potentially Responsible Party (pursuant to CERCLA 42 U.S.C. §9607(a)).

**RCRA**—Resource Conservation and Recovery Act (as amended, 42 U.S.C.§§6901 et seq.).

**SARA**—Superfund Amendments and Reauthorization Act of 1986 (amendment to CERCLA).

TPH—Total Petoleum Hydrocarbons

TSDF—hazardous waste treatment, storage or disposal facility.

USACE—United States Army Corps of Engineers

USC—United States Code.

USGS-United States Geological Survey.

**USNRCS**—United States Department of Agriculture-Natural Resource Conservation Service

**UST**—Underground Storage Tank.

VCP-Voluntary Cleanup Program

VOC-Volatile Organic Compound

#### Significance and Use

Uses—This practice is intended for use on a voluntary basis by parties who wish to assess the environmental condition of commercial real estate taking into account commonly known and reasonably ascertainable information. While use of this practice is intended to constitute all appropriate inquiry for purposes of the LLPs, it is not intended that its use be limited to that purpose. This practice is intended primarily as an approach to conducting an inquiry designed to identify recognized environmental conditions in connection with a property. No implication is intended that a person must use this practice in order to be deemed to have conducted inquiry in a commercially prudent or reasonable manner in any particular transaction. Nevertheless, this practice is intended to reflect a commercially prudent and reasonable inquiry. (See Section 1.6.)